


1. American convoy at anchor in Kuluk Bay, Adak, assembling for the invasion of Japanese-held Kiska Island. ca. August, 1943.

Courtesy, National Archives




2. A portion of the vast encampment established on Adak for the bombing and invasion of the Japanese-held islands of Kiska and Attu in the Aleutians. The army airfield lies beyond the hangar. 1943.

Courtesy, Elmendorf Air Force Base, Alaska



3. Two of three immense army reserve depot warehouses at Sweeper Cove, Adak, built in 1943-44 for a possible invasion of Japan's Home Islands from the north.




6. Zeto Point, Adak. Ruins of World War II joint harbor entrance control post, gun emplacements, and quonset huts may still be found on this cape, north of Kuluk Bay. This area is severely restricted today because of classified installations.



8. Deteriorated aircraft hangar at the World War II naval air station on Adak--one of only two structures still standing at the former station. This general area today is the site of several classified installations.



9. Andrew Lake was a part of the World War II naval air station on Adak. It was used by naval flying boats and seaplanes. The boat house dates from the war and is still used by the Navy for recreational boating purposes.



Standing in the cut for the HECP and looking up.

8 4 8 F

BRU

May 83



QUONSETS AT ZETO POINT ADAK (gospried regard Row from the Count) 8 4 8 F Jug 83



ADAK ZETO POINT Standing in the cut which housed the HECP.

848E

m Orig 83



ADAK QUONSETS AT ZETO POINT (Sandword side of the point)

8 4 **8 F**

n Aug 83



ADAK ZETO POINT Redping down into the cut where the I + ECP stood.

8 4 8 F

Son

183



Sweeper Cove warehouse - close-up of siding

ca. winter 185-186



Adak anti-submarine net, Finger Bax ca. Winter '85-'86



Adak Mt, Moffett quanset hut with bey window addition

(2, winter '85-'86