Renotification/80 Amendments

UNITED STATES DEPARTMENT OF THE INTERIOR NATIONAL PARK SERVICE

INVENTORY -- NOMINATION FORM

NATIONAL REGISTER OF HISTORIC PLACES

- X

FOR NPS USE ONLY

RECEIVED JAN 15 1982

DATE ENTERED FEB | 1 1982

 .	SEEIN	ISTRUCTIONS IN HOW T TYPE ALL ENTRIES ('S			
1	NAME	THE ALL LIVINGS (CONTRETE ATTERCA	BLE SECTIONS				
		No.	2.					
		•						
	Hose House AND/OR COMMON	/ 110						
	01d Hose Ho							
	LOCATION							
	STREET & NUMBER							
	119 E ast Co	lumbia St reet		NOT FOR PUBLICATION				
	CITY, TOWN				CONGRESSIONAL DISTRICT			
	<u>Evansville</u>		VICINITY OF	Eighth (Joel De				
	state Indiana	(CODE 013	county Vanderburgh	CODE 163			
	CLASSIFICA			Tanacroungii	100			
	CATEGORY	OWNERSHIP	STATUS	DDE	SENT HOE			
	DISTRICT	PUBLIC	_OCCUPIED	AGRICULTURE	SENT USE MUSEUM			
	X.BUILDING(S)	XPRIVATE	X UNOCCUPIED	X COMMERCIAL	MOSEUM PARK			
	STRUCTURE	BOTH	WORK IN PROGRESS	EDUCATIONAL	PRIVATE RESIDENC			
	SITE	PUBLIC ACQUISITION	ACCESSIBLE	ENTERTAINMEN				
	OBJECT	IN PROCESS	YES: RESTRICTED	GOVERNMENT	SCIENTIFIC			
•	•••	BEING CONSIDERED	YES: UNRESTRICTED	INDUSTRIAL	TRANSPORTATION			
	•		X _{NO}	MILITARY	OTHER:			
	OWNER OF	OWNER OF PROPERTY						
	NAME							
	John Cave							
	STREET & NUMBER	otanidla Daad						
	CITY. TOWN	atzville Road		STATE				
	Evansville		VICINITY OF	Indiana				
		OF LEGAL DESCR	IPTION					
ı	COURTHOUSE.							
	REGISTRY OF DEEDS, ET	^{rc.} Vanderburgh Cou	unty Recorder's Of	ffice				
	STREET & NUMBER	vanue: sar gr. ee.						
	•	City-County Adr	ministration Build	ding				
	CITY, TOWN			STATE				
		Evansville		Indiana				
6	REPRESENT	TATION IN EXIST	ING SURVEYS					
	- TÎTLE							
	Non	ie.						
	DATE							
			FEDERAL	STATECOUNTYLOCA	L			
	DEPOSITORY FOR SURVEY RECORDS							
	CITY, TOWN			STATE				
	CITT, TOVAIN			SIAIE				

CONDITION

CHECK ONE

CHECK ONE

__EXCELLENT

__DETERIORATED

__UNALTERED X_ALTERED

X_ORIGINAL SITE

__GOOD

__RUINS
__UNEXPOSED

__ORIGINAL SITE
__MOVED DATE_

DESCRIBE THE PRESENT AND ORIGINAL (IF KNOWN) PHYSICAL APPEARANCE

DESCRIPTION

Hose House #10, situated on the southwest corner of Heidelbach Avenue and East Columbia Street, was completed by the Ohio Valley Planding Mill Company in December 1888, according to plans prepared by local architect Frank J. Schlotter. For eighty-nine years it served as base for fire fighting operations in the densely populated section of the city just north of the central business district. In December 1977, operations were moved directly across the street into the newly completed Fire Station #10 on the northwest corner of Heidelbach and Columbia. Since then the old house has stood vacant, with ownership passing via auction in October 1978 from the City of Evansville to a private individual.

Old #10 fire house is a rectangular two story building of red brick laid in common bond courses measuring roughly thirty-six feet by sixty feet. A pitched roof, with recently applied asbestos shingles over the old seamed terne covering, forms front and rear gables. The front of the building faces East Columbia Street and it is here that architectural detail of an Italianate theme is concentrated. Two round-arched fire apparatus openings, their curves accentuated by galvanized iron drip moldings with keystones (and more recently by paint), provide a basis for a symmetrical plan. Above, on the dormitory story balancing each opening, is a set of smaller paired windows within a brick frame highlighted by a blind segmental arch and a smaller keystone. A round attic vent, centered within the gable, and galvanized iron eaves, brackets and roof cornice (enclosing the gutter) complete the facade. The actual doors are recessed, a safety feature for outward-opening doors where front walls are flush with the sidewalk.

Although the basic exterior appearance of the old building seems to have been little disturbed over the past nine decades, there have been concessions to progress. Years ago the central pier of the arched openings was replaced with an "I" beam support in order to accommodate the larger modern engines. Similarly only vestiges remain of two features which figured prominently in operations of earlier days. Still straddling the roof ridge at the front of the building is the platform for the bell tower. With the installation of a city-wide alarm system, in about 1913, the bell which once heralded the out-break of a fire rang the next twenty years only to toll the death of a fireman. In 1936, structural instability forced the removal of both the tower and the bell.

Like other fire houses built during the days of horse-drawn apparatus, Hose House #10 had storage space for hay. The hay room was in the second story at the rear. Although converted to a small window now, the exterior opening for loading hay is clearly delineated on the east wall by remaining stone lintel and sill as well as by brick infill. Above, protruding from the eaves, still intact, is the hook and beam assembly used for hoisting hay. The interior spaces are divided into an apparatus room on the first floor with sleeping quarters on the second floor. An attic runs the length of the building. The two brass poles were removed when the building was vacated, but grooves to enable the horses to get traction remain in the concrete floor.

PERIOD	AF	REAS OF SIGNIFICANCE CH	IECK AND JUSTIFY BELOW	
PREHISTORIC	ARCHEOLOGY-PREHISTORIC	COMMUNITY PLANNING	LANDSCAPE ARCHITECTURE	RELIGION
1400-1499	ARCHEOLOGY-HISTORIC	CONSERVATION	LAW	SCIENCE
1500-1599	AGRICULTURE	ECONOMICS	LITERATURE	SCULPTURE
1600-1699	XARCHITECTURE	EDUCATION	MILITARY	SOCIAL/HUMANITARIAN
1700-1799	ART	ENGINEERING	MUSIC	THEATER
<u>X</u> _1800-1899	COMMERCE	EXPLORATION/SETTLEMENT	PHILOSOPHY	TRANSPORTATION
1900-	COMMUNICATIONS	_INDUSTRY	X POLITICS/GOVERNMENT	OTHER (SPECIFY)
		INVENTION	angered the garage	
. 199	the I digwest and gateria	Linear Control		
				* / # 3

STATEMENT OF SIGNIFICANCE

1888

SPECIFIC DATES

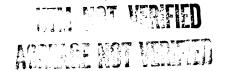
BUILDER/ARCHITECT Ohio Valley Planing Mill Company/ Frank J. Schlotter. Architect

When built in 1888, the double-bay Hose House #10 was an important addition to the fire fighting capabilities of the Evansville Fire Department. The station was a base of operations for protecting the northern part of the growing 6th Ward, the majority of which was becoming densely settled and frame-built. Hose House #10 was also a vital link in the chain of fire houses encircling the downtown district, then the principal commercial, warehouse and industrial center of the city. (See attached map.)

The Hose House is a significant document of the evolution of Evansville's fire house architecture. The first major work of local architect Frank J. Schlotter (1864-1943; see Alhambra Theatre, National Register, October 1979), Hose House #10 marks the departure in Evansville's public architecture from plain utilitarianism. Prior to Number 10, the city's fire stations lack stylistic associations and pretenses.

9 MAJOR BIBLIOGRAPHICAL REFERENCES

SEE CONTINUATION SHEET.

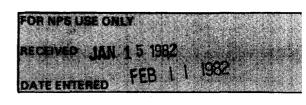


GPQ 921-803

10 GEOGRAPHICAL DATA									
	PROPERTY Less than one ac	2re	1	24 222					
QUADRANGLE NAME	Evansville South		QUADRANGLE SCALE 1:	24,000					
A 1.6 4 5.07 ZONE EASTING	7.1.0 4.2 0.4 0.4 0 NORTHING	B ZONE EAS	STING NORTHING						
EL L		FLI L	لبليا لبيانا						
G		н[] [_]	「食養養化」(食食工物は10.1 I						
VERBAL BOUNDARY	DESCRIPTION		ar C	iveners					
SEE CONTINUATIO	NASHEET (47.4%).	3+		नार्केड रेप्टर					
LIST ALL STATES	S AND COUNTIES FOR PROPERTI	ES OVERLAPPING S	TATE OR COUNTY BOUNDA	RIES					
STATE	CODE	COUNTY		CODE					
STATE	CODE	COUNTY		CODE					
ORGANIZATION Department of M STREET & NUMBER Civic Center Co	d and Douglas L. Stern detropolitan Development mplex Room 314	. 8	DATE 29 October 197 TELEPHONE (812) 426-5487	79					
city or town Evansville			STATE Indiana						
2100	RIC PRESERVATION EVALUATED SIGNIFICANCE OF T STATE	THIS PROPERTY WIT	ERTIFICATION	Andrews of the state of the sta					
As the designated State Historic Preservation Officer for the National Historic Preservation Act of 1966 (Public Law 89-665), I hereby nominate this property for inclusion in the National Register and certify that it has been evaluated according to the criteria and procedures set forth by the National Park Service. STATE HISTORIC PRESERVATION OFFICER SIGNATURE									
TITLE Indiana Stat	ce Historic Preservation	officer	DATE 12-23-8	0					
I HEREBY CERTIFY THAT LILIAN ATTEST CHIEF OF REGISTRA	THIS PROPERTY IS INCLUDED IN	NTHENATIONAL RI Entered in th National Regi	is	1/80					
			, -						

UNITED STATES DEPARTMENT OF THE INTERIOR NATIONAL PARK SERVICE

NATIONAL REGISTER OF HISTORIC PLACES INVENTORY -- NOMINATION FORM



CONTINUATION SHEET

ITEM NUMBER 9

PAGE 2

Government Documents:

Evansville, Indiana. Annual Reports, 1909, 1920

Evansville, Indiana. <u>Council Minutes</u>, 9 June 1860, 5 December 1887, 6 August 1888, 20 August 1888, 27 August 1888, 3 December 1888, 17 December 1888, 4 February 1889

Vanderburgh County, Indiana, Recorder. <u>Deed Indexes and Records</u>.

Newspapers:

"Fire Apparatus All-Motorized." Evansville Courier, 6 February 1921.

"General City News - Hose House #10." Evansville Daily Journal, 4 December 1888.

"March of Progress Brings Doom to Old Bells at 10 Hose Houses." Evansville Courier, 9 August 1936

Other Sources:


Evansville City Directories, 1858+.

Gilkey, Thomas. Evansville Fire Department, Retired. Evansville, Indiana. Interview, 28 June 1979.

Reflections Upon A Century Of Architecture. Junior League of Evansville, Inc., 1977.

UNITED STATES DEPARTMENT OF THE INTERIOR NATIONAL PARK SERVICE

NATIONAL REGISTER OF HISTORIC PLACES INVENTORY -- NOMINATION FORM



CONTINUATION SHEET

ITEM NUMBER

10 PAGE 2

Verbal Boundary Description

Old Hose House #10 is situated on Lots 10 and 11 of the Heidelbach and Elsas Enlargement to the City of Evansville (1866). It is bounded on the east by North Heidelbach Avenue; on the north by East Columbia Street; on the west by the property line between Lots 9 and 10 of the Heidelbach and Elsas Enlargement; and, on the south by the alley that runs east-west between East Delaware Street and East Columbia Street.

