NATIONAL REGISTER OF HISTORIC PLACES INVENTORY -- NOMINATION FORM

FOR NPS USE ONLY

RECEIVED MAY 7 1982

DATE ENTERED JUN 3 1982

OFF I	NOTELICATIONS IN COM	70 004401 575 4147	ZONAL DE	210752 50246	
SEEI	NSTRUCTIONS IN <i>HOW</i> TYPE ALL ENTRIES				i
1 NAME					
HISTORIC	À				* <u>-</u> -
N/A			e-	-	
AND/OR COMMON					
Divisio	on Street Historic	District	· ·	·.	
2 LOCATION	1 Roughly boundary		an an	d Black K	Pork Aves
STREET & NUMBER	State and A	oappent Sto.,		CT25	ر
See Item 2	page 1		N/A_no	T FOR PUBLICATION	
CITY, TOWN	757 / A			NGRESSIONAL DISTRI	CT ·
Bridgeport	N/A	VICINITY OF CODE	Fourth	DUNTY	CODE
Connecticut) () () () () () () () () () (09	Fairfi		001
3 CLASSIFIC	ATION				
A				•~	
CATEGORY	OWNERSHIP	STATUS		PRESI	ENT USE
<u>X</u> DISTRICT	PUBLIC	 MOCCUPIED		AGRICULTURE	MUSEŲM
BUILDING(S)	PRIVATE	XUNOCCUPIED		XCOMMERCIAL	PARK
STRUCTURE	Жвотн	WORK IN PROGRESS	3	EDUCATIONAL	**PRIVATE RESIDENC
SITE	PUBLIC ACQUISITION	ACCESSIBLE	.*	ENTERTAINMENT	RELIGIOUS
OBJECT	IN PROCESS	YES: RESTRICTED		GOVERNMENT	SCIENTIFIC
· · · · · · · · · · · · · · · · · · ·	BEING CONSIDERED	YES: UNRESTRICTED)	INDUSTRIAL	TRANSPORTATION
	N/A	X.NO		MILITARY - ,,	OTHER:
4 OWNER OF	FPROPERTY		•	· · · · ·	•
NAME				:	
	see attached list	;	٠	tre in the	i e i
STREET & NUMBER					
	$\mathbf{u} = \mathbf{u}$	e			2 5
CITY, TOWN	" . N/A	And the state of t		STATE	
	" " N/A	_ VICINITY OF		11 .	
5 LOCATION	I OF LEGAL DESCI	RIPTION			
COURTHOUSE,	•				-
REGISTRY OF DEEDS,	ETC. Bridgeport T	orm: Clamb			
STREET & NUMBER	DITUE EDOID I	OWN OTELY	·	· · · · · · · · · · · · · · · · · · ·	
	45 Lyon Terr	are			• • •
CITY, TOWN	47 27 7 711 2011			STATE	
	Bridgeport		Connect	cicut	
6 REPRESEN	TATION IN EXIST	ING SURVEY			
TITLE	·				
	ter of Historic P] n n n g			*.
DATE	cer or biscourt L	Laces			
1980		FEDERA	L XSTATE	_COUNTY _LOCAL	
DEPOSITORY FOR					
SURVEY RECORDS	Connecticut History	orical Commiss	sion		
CITY, TOWN	TT . 0		_	STATE	
	Hartford		Connect	i cut	_

NATIONAL REGISTER OF HISTORIC PLACES INVENTORY -- NOMINATION FORM

FOR HCRS USE ONLY
RECEIVED
DATE ENTERED

CONTINUATION SHEET

ITEM NUMBER 2

PAGE 7

Street and Number:

BLACK ROCK AVENUE: 78-80, 86-8, 91-5, 100-06, 103, 109-17, 114-16, 128, 129, 137, 140, 145-9, 150, 159, 160-2, 165-7, 170-2, 180-2, 190, 194-8, 210, 220, 228, 240, 241, 244-50, 249-51, 252-8, 257-9, 263-5, 264, 272-4, 273-5, 285, 289, 297, 303.

COTTAGE STREET: 33, 40-2, 41-3, 50, 51-3, 60, 63-5, 67-9, 70, 76, 85, 86, 89-91, 94-6, 102, 103-5, 113-15, 114, 121-5, 122, 144, 147, 156, 157, 162, 167, 172, 173-5, 182, 185, 186-8, 190, 193-5, 202, 206, 209, 212-14, 215, 220-2, 223-5, 226-8.

COUSE STREET: 40

HANOVER STREET: 29, 33-43, 47, 52-4, 58, 59-61, 68, 69-71, 84, 85, 89-91, 94, 96, 99, 102-6, 114-16, 144-6, 148-50, 156-8, 163-9, 164, 171, 172, 181-3, 182-4, 193-5.

LEWIS STREET: 33, 41, 44, 54, 61-3, 64, 67, 72-8, 81-9, 82-4, 92, 95, 98, 99-103, 104-10, 113, 114, 117-23, 125, 141, 145-7, 153-5, 160, 161-3, 164-70, 167-9, 176-8, 179-81, 183-7, 184-90, 193-5, 198-200, 201-3, 208, 209, 217, 218, 227, 228, 230, 231-3, 234-6, 239-41, 251-5.

PARK AVENUE: 751, 762-70, 778, 789, 798, 814, 824-6, 858-60, 866-72.


PROSPECT STREET: 290, 298, 354, 392.

SEELEY STREET: 1-3, 8-10, 14-20, 15-17, 23, 70-6, 81, 83-5, 86-8, 116-18.

WEST AVENUE: 218, 231, 234-6, 239, 246-52, 251-3, 273-9, 276, 284-6, 289, 294, 299-301, 304-6, 317.

WEST LIBERTY STREET: 99, 102-4, 161, 166-8, 167-73, 179, 186, 194.

NATIONAL REGISTER OF HISTORIC PLACES INVENTORY -- NOMINATION FORM



CONTINUATION SHEET


ITEM NUMBER 1.

PAGE 7

78-80 Black Rock Avenue 88 Black Rock Avenue 95 Black Rock Avenue 100-06 Black Rock Avenue 103 Black Rock Avenue 109-17 Black Rock Avenue 114-16 Black Rock Avenue 128 Black Rock Avenue 129 Black Rock Avenue 137 Black Rock Avenue 140 Black Rock Avenue 145-9 Black Rock Avenue 150 Black Rock Avenue 159 Black Rock Avenue 160-2 Black Rock Avenue 165-7 Black Rock Avenue 170-2 Black Rock Avenue 180-2 Black Rock Avenue 190 Black Rock Avenue 194-8 Black Rock Avenue 204-6 Black Rock Avenue

Elsie R. Roscoe 78 Black Rock Avenue Eloisa D. Fagundo 88 Black Rock Avenue Anthony J. Kowalski 31 Crescent Drive Devon, CT. Jean C. Ryan 385 Sport Hill Road Easton, CT. Tito & Lydia Rivera 116 Black Rock Avenue Emilia Owsiejko; John & Felicja Mozdzer 117 Black Rock Avenue Virgie Wilson 114 Black Rock Avenue Earl & Madeline Mastri 189 Glendale Avenue Good Shepherd Christian Church Inc. 725 Hancock Avenue George & Lucille Cauthen 137 Black Rock Avenue Earl & Madeline Mastri 189 Glendale Avenue Bertha Jellerson 145 Black Rock Avenue Sotirios Gerasimopoulos 150 Black Rock Avenue William Stodolski 159 Black Rock Avenue John & Mary Malindretos 3 Manor Lane Easton, CT. Annie L. Bracey 167 Black Rock Avenue John & Virginia Brackert 654 Fairfield Woods Road Fairfield, CT A. Mario & Louise Antignani 384 Katona Drive Fairfield, CT. Margarita Navedo & Nereida Morell 190 Black Rock Avenue Antonio & Dora Berrios 194 Black Rock Avenue First Conn. Small Business Investment Co 177 State Street

NATIONAL REGISTER OF HISTORIC PLACES INVENTORY -- NOMINATION FORM




CONTINUATION SHEET	ITEM NUMBER 4 PAGE 2		
210 Black Rock Avenue	James & Gladys Ebron		
220 Black Rock Avenue	210 Black Rock Avenue Gerald & Josephine Kehoe		
225 Black Rock Avenue	220 Black Rock Avenue Jerome Cooper		
228 Black Rock Avenue	52 Russ Road Trumbull, CT. Daniel & Margaret McCarthy 228 Black Rock Avenue		
240 Black Rock Avenue	Aaron & Ruth Whitman 120 Dixon Street		
241 Black Rock Avenue	Patrick & Teresa Jones 241 Black Rock Avenue		
244-50 Black Rock Avenue	Luz & Elsie Rosado 244 Black Rock Avenue		
249-51 Black Rock Avenue	Harold & Joyce Wooding 16 Normandy Road Trumbull, CT.		
252-8 Black Rock Avenue	Meyer Zwerdling & Selma Kronisch 41A Patricia Road		
257-9 Black Rock Avenue	Jose & Sonia Torres 257 Black Rock Avenue		
263-5 Black Rock Avenue	Heberto & Dinora Pedron; Vincento & Emma delValle 263 Black Rock Avenue		
264 Black Rock Avenue	Jose & Nancy Gonzalez 264 Black Rock Avenue		
270-2 Black Rock Avenue	Nemesio & Julia Figueroa 270 Black Rock Avenue		
273-5 Black Rock Avenue	Pedro & Concepcion Torres 273 Black Rock Avenue		
285 Black Rock Avenue	Janina & Frank Malesky 285 Black Rock Avenue		
289 Black Rock Avenue	Gloria DelVecchio etals. Ann Drive Bethany, CT.		
297 Black Rock Avenue	Ramon & Nicolasa Malave 297 Black Rock Avenue		
303 Black Rock Avenue	Robert & Lizzie Lindsay 1219 Reservoir Avenue		
33 Cottage Street	Paul R. Picard 33 Cottage Street		
40 Cottage Street	John & Helen Hancock 40 Cottage Street		
41-3 Cottage Street	Joseph & Harriet Quint		


41 Cottage Street



CONTINUATION SHEET	ITEM NUMBER 4 PAGE 3
42 Cottage Street	Hysem, Muharrem & Skender Mullai
42 0000age 501 cc0	42 Cottage Street
50 Cottage Street	Pablo & Elisa Fernandez & Felfin Santiago
	50 Cottage Street
51 Cottage Street	Leonides & Damaria Reyes & Ismael Nieves
,	51 Cottage Street
53 Cottage Street	Alexander J. Mortimer
	53 Cottage Street
60 Cottage Street	Americo & Gladys Lopez
<u> </u>	60 Cottage Street
63-5 Cottage Street	Jose & Anna Teixeira
	63 Cottage Street
67-9 Cottage Street	Irene & Mary Curtis
	67 Cottage Street
70 Cottage Street	Maria DeSousa
, and a second s	70 Cottage Street
76 Cottage Street	Manuel & Elvira Teixeira
12 202 203	76 Cottage Street
85 Cottage Street	Alfonso & Roberta Harrington
	85 Cottage Street
86 Cottage Street	Antonio & Albertina Moutinho
	86 Cottage Street
89 Cottage Street	Pinke y Mendes
	89 Cottage Street
94 Cottage Street	Creighton Bokine
74 0000 mg 0 1000	284 Dayton Road Trumbull, CT.
96 Cottage Street	Robert Pervier
70 0000age 501000	96 Cottage Street
102 Cottage Street	Antonio & Albertina Moutinho
102 0000age 501ee0	86 Cottage Street
103-5 Cottage Street	Sylvia K. Niedelman
10)-7 0000age buice0	699 West Jackson Avenue
113 Cottage Street	Flora K. Siemon
11) 0000age 501ec0	113 Cottage Street
114 Cottage Street	Antonio & Albertina Moutinho
TIM OOCCASE DOLEED	86 Cottage Street
121-5 Cottage Street	James V. Young
TELED COULAGE Dureet	123 Cottage Street
122 Cottomo Stroot	Antonio & Albertina Moutinho
122 Cottage Street	
711 Onttona Charat	86 Cottage Street
144 Cottage Street	George & Julia Laviolette 144 Cottage Street
717 Cattaga Streat	Shearon & Thelma Dudley
147 Cottage Street	
	147 Cottage Street



156 Cottage Street 157 Cottage Street 158 Cottage Street 159 Cottage Street 159 Cottage Street 159 Cottage Street 159 Cottage Street 150 Cottage Street 150 Cottage Street 150 Cottage Street 151 Cottage Street 152 Cottage Street 153 Cottage Street 154 Cottage Street 155 Cottage Street 155 Cottage Street 156 Cottage Street 157 Cottage Street 157 Cottage Street 157 Cottage Street 158 Cottage Street 159 Cottage Street 150 Cottage Street 150 Cottage Street 151 Cottage Street 152 Cottage Street 153 Cottage Street 155 Cottage Street 156 Cottage Street 157 Cottage Street 157 Cottage Street 158 Cottage Street 159 Cottage Street 150 Cottage S	CONTINUATION SHEET	ITEM NUMBER 4 PAGE 4
156 Cottage Street 162 Cottage Street 162 Cottage Street 163 Cottage Street 164 Eddiberto & Idalia Avila 157 Cottage Street 165 Cottage Street 166 Cottage Street 167 Cottage Street 168 Cottage Street 169 Cottage Street 170 Cottage Street 171 Cottage Street 172 Cottage Street 173 Cottage Street 174 Cottage Street 175 Cottage Street 176 Cottage Street 177 Cottage Street 177 Cottage Street 178 Cottage Street 179	156 Cottage Street	Edith M. Curran etals.
Edilberto & Idalia Avila 157 Cottage Street 162 Cottage Street 163 Cottage Street 164 Cottage Street 165 Cottage Street 165 Cottage Street 172 Cottage Street 172 Cottage Street 173 Cottage Street 184 Cottage Street 185 Cottage Street 185 Cottage Street 186 Cottage Street 187 Cottage Street 186 Cottage Street 186 Cottage Street 186 Cottage Street 187 Cottage Street 188 Cottage Street 189 Cottage Street 190 Cottage Street 190 Cottage Street 191 Cottage Street 192 Cottage Street 193 Hanover Street 193 Hanover Street 194 Cottage Street 195 Cottage Street 196 Cottage Street 197 Cottage Street 198 Cottage Street 199 Cottage Street 199 Cottage Street 190 Cot		
162 Cottage Street 167 Cottage Street 168 Cottage Street 172 Cottage Street 173 Cottage Street 173 Street 173 Cottage Street 174 Cottage Street 175 Cottage Street 175 Cottage Street 176 Cottage Street 177 Cottage Street 177 Cottage Street 178 Cottage Street 180 Cottage Street 181 Cottage Street 181 Cottage Street 182 Cottage Street 183 Cottage Street 184 Cottage Street 185 Cottage Street 186 Cottage Street 186 Cottage Street 186 Cottage Street 186 Cottage Street 187 Cottage Street 188 Cottage Street 189 Cottage Street 190 Cottage Street 190 Cottage Street 191 Cottage Street 192 Cottage Street 193 Cottage Street 193 Cottage Street 194 Cottage Street 195 Bulkley Drive Fairfield, CT. 196 Bulkley Drive Fairfield, CT. 197 Cottage Street 198 Cottage Street 199 Cottage Street 190 Co	157 Cottage Street	Edilberto & Idalia Avila
162 Cottage Street 167 Cottage Street 168 Cottage Street 172 Cottage Street 173 Cottage Street 173 Street 173 Cottage Street 174 Cottage Street 175 Cottage Street 175 Cottage Street 176 Cottage Street 177 Cottage Street 177 Cottage Street 178 Cottage Street 180 Cottage Street 181 Cottage Street 181 Cottage Street 182 Cottage Street 183 Cottage Street 184 Cottage Street 185 Cottage Street 186 Cottage Street 186 Cottage Street 186 Cottage Street 186 Cottage Street 187 Cottage Street 188 Cottage Street 189 Cottage Street 190 Cottage Street 190 Cottage Street 191 Cottage Street 192 Cottage Street 193 Cottage Street 193 Cottage Street 194 Cottage Street 195 Bulkley Drive Fairfield, CT. 196 Bulkley Drive Fairfield, CT. 197 Cottage Street 198 Cottage Street 199 Cottage Street 190 Co		157 Cottage Street
Evangeline & Daniel Askew 167 Cottage Street 172 Cottage Street Bernard & Veronica Minalga 172 Cottage Street Esteban Jiminez 173-5 Cottage Street 182 Cottage Street 185 Cottage Street 186-8 Cottage Street 186-8 Cottage Street 190 Cottage Street 193-5 Cottage Street 193-6 Cottage Street 193-7 Cottage Street 193-8 Cottage Street 193-9 Cottage Street 193-5 Cottage Street 193-5 Cottage Street 193-5 Cottage Street 193-5 Cottage Street 193-6 Cottage Street 193-7 Cottage Street 193-8 Cottage Street 193-9 Cottage Street 193-5 Cottage Street 193-5 Cottage Street 193-6 Cottage Street 193-7 Cottage Street 193-8 Cottage Street 193-9 Cottage Street 193-10 Sulkley Drive Fairfield, CT. 195 Cottage Street 196 Cottage Street 197 Cottage Street 198 Cottage Street 199 Cottage Street	162 Cottage Street	Edward & Wanda Mattison
167 Cottage Street Bernard & Veronica Minalga 172 Cottage Street 173-5 Cottage Street 182 Cottage Street 185 Cottage Street 185 Cottage Street 186-8 Cottage Street 190 Cottage Street 193 Hanover Street 193 Hanover Street 194 Cottage Street 195 Cottage Street 196 Cottage Street 197 Cottage Street 198 Cottage Street 199 Cottage Street 199 Cottage Street 190 Cottage Street 190 Cottage Street 190 Cottage Street 191 Cottage Street 192 Cottage Street 193-5 Cottage Street 194 Cottage Street 195 Cottage Street 196 Cottage Street 197 Cottage Street 198 Cottage Street 199 Cottage Street 199 Cottage Street 190 Cottage Street	3/8 0	162 Cottage Street
172 Cottage Street 173-5 Cottage Street 182 Cottage Street 185 Cottage Street 186-8 Cottage Street 190 Cottage Street 193-5 Cottage Street 193-5 Cottage Street 193 Hanover Street 193-5 Cottage Street 190 Cottage Stre	107 Cottage Street	
173-5 Cottage Street 173-5 Cottage Street 182 Cottage Street 185 Cottage Street 185 Cottage Street 186-8 Cottage Street 190 Cottage Street 190 Cottage Street 193-5 Cottage Street 193-6 Cottage Street 193-7 Cottage Street 193-8 Cottage Street 193-9 Cottage Street 193-5 Cottage Street 193-5 Cottage Street 193-5 Cottage Street 193-6 Cottage Street 193-7 Cottage Street 193-8 Cottage Street 193-9 Cott	172 Cattaga Stroat	
173-5 Cottage Street 182 Cottage Street 185 Cottage Street 186-8 Cottage Street 190 Cottage Street 193 Hanover Street 193 Hanover Street 190 Cottage Street 193-5 Cottage Street 202 Cottage Street 204 Cottage Street 205 Cottage Street 206 Cottage Street 207 Cottage Street 208 Cottage Street 209 Cottage Street 200 Cottage Street 200 Cottage Street 201 Cottage Street 201 Cottage Street 202 Cottage Street 203-5 Cottage Street 203-5 Cottage Street 204 Couse Street 205 Cottage Street 206 Cottage Street 207 Cottage Street 208 Cottage Street 209 Cottage Street 200	1/2 Coccage Dolleet	
182 Cottage Street 185 Cottage Street 186-8 Cottage Street 186-8 Cottage Street 190 Cottage Street 193 Hanover Street 190 Cottage Street 193-5 Cottage Street 193-5 Cottage Street 202 Cottage Street 204 Cottage Street 205 Cottage Street 206 Cottage Street 207 Cottage Street 208 Cottage Street 209 Cottage Street 212-14 Cottage Street 215 Cottage Street 226-2 Cottage Street 227-5 Cottage Street 228 Cottage Street 229 Hanover Street 240 Couse Street 25 Hanover Street 26 Hanover Street 27 Hanover Street 28 Hanover Street 29 Hanover Street 28 Kurty Oster etals.	173-5 Cottage Street	
182 Cottage Street 185 Cottage Street 186-8 Cottage Street 190 Cottage Street 193 Hanover Street 193 Hanover Street 186-8 Cottage Street 193 Hanover Street 194 Redney Michaud 195 Rodney Michaud 196 Cottage Street 197 Hanover Street 198 Hanover Street 199 Cottage Street 199 Cottage Street 199 Cottage Street 199 Cottage Street 190	2// / 2002 201 200	±
193 Hanover Street Luis & Mary Avila 185 Cottage Street 186-8 Cottage Street 190 Cottage Street 193-5 Cottage Street 193-5 Cottage Street 202 Cottage Street 202 Cottage Street 204 Cottage Street 205 Cottage Street 205 Cottage Street 206 Cottage Street 207 Cottage Street 208 Cottage Street 209 Cottage Street 215 Cottage Street 220-2 Cottage Street 220-2 Cottage Street 220-2 Cottage Street 220-2 Cottage Street 220-3 Cottage Street 220 Cottage Street 220 Cottage Street 220 Cottage Street 221 Cottage Street 222 Cottage Street 223-5 Cottage Street 223-5 Cottage Street 224 Cottage Street 225 Cottage Street 226 Cottage Street 227 Cottage Street 228 Cottage Street 229 Hanover Street 229 Hanover Street 23-5 Kurt Oster etals.	182 Cottage Street	
Luis & Mary Avila 185 Cottage Street 186-8 Cottage Street 190 Cottage Street 190 Cottage Street 193-5 Cottage Street 193-5 Cottage Street 202 Cottage Street 204 Cottage Street 205 Cottage Street 206 Cottage Street 207 Cottage Street 208 Cottage Street 209 Cottage Street 200-2 Cottage Street 200-2 Cottage Street 200-2 Cottage Street 200-3 Cottage Street 200-4 Cottage Street 200-5 Cottage Street 200-6 Cottage Street 200-7 Cottage Street 200-8 Cottage Street 200-8 Cottage Street 200-8 Cottage Street 200 Couse Street 200 Cottage Street 200 Couse Street	C	
Felicia Carroll & Rodney Michaud 193 Hanover Street 190 Cottage Street Luis & Gladys Jiminez 190 Cottage Street Hysen, Skender & Muharem Mullai 42 Cottage Street Cottage	185 Cottage Street	
193 Hanover Street Luis & Gladys Jiminez 190 Cottage Street 193-5 Cottage Street Hysen, Skender & Muharem Mullai 42 Cottage Street Cladys McMahon 202 Cottage Street Rathryn A. Ostrosky 150 Bulkley Drive Fairfield, CT. 209 Cottage Street Lionel & Kathryn A. Ostrosky 150 Bulkley Drive Fairfield, CT. 209 Cottage Street Kathryn A. Ostrosky 150 Bulkley Drive Fairfield, CT. 209 Cottage Street Kathryn A. Ostrosky 150 Bulkley Drive Fairfield, CT. 215 Cottage Street Kathryn A. Ostrosky 150 Bulkley Drive Fairfield, CT. Hildur & Anthony Almassy 215 Cottage Street Elena Villegas 222 Cottage Street Lionel & Chanel Ouellette 780 Iranistan Avenue Ceorge & Shirley Farmassony 228 Cottage Street 40 Couse Street Edwin & Anna Mejias 40 Couse Street Edwin & Anna Mejias 40 Couse Street Edwin & Street		185 Cottage Street
190 Cottage Street 193-5 Cottage Street 193-5 Cottage Street 193-5 Cottage Street 202 Cottage Street 204 Cottage Street 205 Cottage Street 206 Cottage Street 207 Cottage Street 208 Cottage Street 209 Cottage Street 200 Cottage Street 200 Cottage Street 200 Cottage Street 200 Cottage Street 201 Cottage Street 201 Cottage Street 202 Cottage Street 203-5 Cottage Street 203-5 Cottage Street 204 Cottage Street 205 Cottage Street 206 Cottage Street 207 Cottage Street 208 Cottage Street 209 Cottage Street 209 Cottage Street 200 Cottage Stre	186-8 Cottage Street	
193-5 Cottage Street 193-5 Cottage Street Hysen, Skender & Muharem Mullai 42 Cottage Street Gladys McMahon 202 Cottage Street Kathryn A. Ostrosky 150 Bulkley Drive Fairfield, CT. 209 Cottage Street Joseph & Sandra Dubak 209 Cottage Street Kathryn A. Ostrosky 150 Bulkley Drive Fairfield, CT. 215 Cottage Street Kathryn A. Ostrosky 150 Bulkley Drive Fairfield, CT. Hildur & Anthony Almassy 215 Cottage Street Hildur & Anthony Almassy 215 Cottage Street Elena Villegas 222 Cottage Street Lionel & Chanel Ouellette 780 Iranistan Avenue George & Shirley Farmassony 228 Cottage Street 40 Couse Street Edwin & Anna Mejias 40 Couse Street Kurt Oster etals.	700 0	
Hysen, Skender & Muharem Mullai 42 Cottage Street Cladys McMahon 202 Cottage Street Cottage Stre	190 Cottage Street	
42 Cottage Street 202 Cottage Street 206 Cottage Street 207 Cottage Street 208 Cottage Street 209 Cottage Street 200 Cot	102 F Cottomo Street	190 Cottage Street
202 Cottage Street 206 Cottage Street 207 Cottage Street 208 Cottage Street 209 Cottage Street 200 Cottage Street	193-5 Coccage Street	
202 Cottage Street 206 Cottage Street Kathryn A. Ostrosky 150 Bulkley Drive Fairfield, CT. 209 Cottage Street Joseph & Sandra Dubak 209 Cottage Street Kathryn A. Ostrosky 150 Bulkley Drive Fairfield, CT. Hildur & Anthony Almassy 215 Cottage Street Hildur & Anthony Almassy 215 Cottage Street Elena Villegas 222 Cottage Street Lionel & Chanel Ouellette 780 Iranistan Avenue Ceorge & Shirley Farmassony 228 Cottage Street 40 Couse Street Edwin & Anna Mejias 40 Couse Street Kurt Oster etals.	202 Cottage Street	
206 Cottage Street 209 Cottage Street 212-14 Cottage Street 212-14 Cottage Street 215 Cottage Street 220-2 Cottage Street 223-5 Cottage Street 226-8 Cottage Street 256-8 Cottage Street 266-8 Cottage Street 277 Couse Street 287 Couse Street 29 Hanover Street 288 Cottage Street 29 Hanover Street 29 Hanover Street Kathryn A. Ostrosky 150 Bulkley Drive Fairfield, CT. Hildur & Anthony Almassy 215 Cottage Street Elena Villegas 222 Cottage Street Lionel & Chanel Ouellette 780 Iranistan Avenue 288 Cottage Street Edwin & Anna Mejias 40 Couse Street Edwin & Anna Mejias 40 Couse Street Kurt Oster etals.		
209 Cottage Street 212-14 Cottage Street 212-14 Cottage Street 215 Cottage Street 220-2 Cottage Street 220-2 Cottage Street 221-2 Cottage Street 222-3 Cottage Street 223-5 Cottage Street 226-8 Cottage Street 226-8 Cottage Street 227-8 Cottage Street 228 Cottage Street 229 Hanover Street 250 Bulkley Drive Fairfield, CT. 260 Bulkley Drive Fairfield, CT. 260 Bulkley Drive Fairfield, CT. 260 Bulkley Drive Fairfield, CT. 270 Bulkley Drive Fairfield, CT.	206 Cottage Street	
Joseph & Sandra Dubak 209 Cottage Street Rathryn A. Ostrosky 150 Bulkley Drive Fairfield, CT. Hildur & Anthony Almassy 215 Cottage Street Elena Villegas 222 Cottage Street Lionel & Chanel Ouellette 780 Iranistan Avenue 26-8 Cottage Street George & Shirley Farmassony 228 Cottage Street 40 Couse Street Edwin & Anna Mejias 40 Couse Street Kurt Oster etals.		
212-14 Cottage Street 215 Cottage Street 216 Cottage Street 217 Cottage Street 220-2 Cottage Street 220-2 Cottage Street 2218 Cottage Street 222 Cottage Street 223-5 Cottage Street 223-5 Cottage Street 224 Cottage Street 225-8 Cottage Street 226-8 Cottage Street 226-8 Cottage Street 227 Cottage Street 228 Cottage Street 228 Cottage Street 228 Cottage Street 239 Hanover Street 240 Couse Street 250 Hanover Street 260 Kathryn A. Ostrosky 150 Bulkley Drive Fairfield, CT. Hildur & Anthony Almassy 215 Cottage Street Elena Villegas 222 Cottage Street 226-8 Cottage Street 227 Cottage Street 228 Cottage Street 228 Cottage Street 238 Cottage Street 240 Couse Street 250 Hanover Street 260 Kurt Oster etals.	209 Cottage Street	
215 Cottage Street 215 Cottage Street 220-2 Cottage Street 223-5 Cottage Street 226-8 Cottage Street 40 Couse Street 29 Hanover Street Lionel & Anthony Almassy 215 Cottage Street Lionel & Chanel Ouellette 780 Iranistan Avenue George & Shirley Farmassony 228 Cottage Street Edwin & Anna Mejias 40 Couse Street Kurt Oster etals.		
215 Cottage Street 220-2 Cottage Street 220-2 Cottage Street 223-5 Cottage Street 223-5 Cottage Street 226-8 Cottage Street 40 Couse Street 29 Hanover Street Hildur & Anthony Almassy 215 Cottage Street Elena Villegas 222 Cottage Street Lionel & Chanel Ouellette 780 Iranistan Avenue George & Shirley Farmassony 228 Cottage Street Edwin & Anna Mejias 40 Couse Street Kurt Oster etals.	212-14 Cottage Street	Kathryn A. Ostrosky
220-2 Cottage Street 220-2 Cottage Street 223-5 Cottage Street 223-5 Cottage Street 226-8 Cottage Street 40 Couse Street 29 Hanover Street 215 Cottage Street Elena Villegas 222 Cottage Street Lionel & Chanel Ouellette 780 Iranistan Avenue George & Shirley Farmassony 228 Cottage Street Edwin & Anna Mejias 40 Couse Street Kurt Oster etals.	275 Cabbons Church	
220-2 Cottage Street 223-5 Cottage Street Lionel & Chanel Ouellette 780 Iranistan Avenue 226-8 Cottage Street George & Shirley Farmassony 228 Cottage Street 40 Couse Street Edwin & Anna Mejias 40 Couse Street Rurt Oster etals.	21) Cottage Street	
222 Cottage Street Lionel & Chanel Ouellette 780 Iranistan Avenue 226-8 Cottage Street George & Shirley Farmassony 228 Cottage Street 40 Couse Street Edwin & Anna Mejias 40 Couse Street 29 Hanover Street Kurt Oster etals.	220-2 Cottage Street	Elana Villagae
223-5 Cottage Street Lionel & Chanel Ouellette 780 Iranistan Avenue 226-8 Cottage Street George & Shirley Farmassony 228 Cottage Street Edwin & Anna Mejias 40 Couse Street Rurt Oster etals.	220-2 0000ago 501000	
780 Iranistan Avenue George & Shirley Farmassony 228 Cottage Street 40 Couse Street Edwin & Anna Mejias 40 Couse Street 29 Hanover Street Kurt Oster etals.	223-5 Cottage Street	Lionel & Chanel Ouellette
226-8 Cottage Street George & Shirley Farmassony 228 Cottage Street 40 Couse Street Edwin & Anna Mejias 40 Couse Street 29 Hanover Street Kurt Oster etals.		
40 Couse Street Edwin & Anna Mejias 40 Couse Street 29 Hanover Street Kurt Oster etals.	226-8 Cottage Street	George & Shirley Farmassony
40 Couse Street 29 Hanover Street Kurt Oster etals.		
29 Hanover Street Kurt Oster etals.	40 Couse Street	
	20 Harris Gharris	
408 valley Road Fairlield, CT.	ky manover Street	
		400 varrey Road Farriterd, CT.




CONTINUATION SHEET	ITEM NUMBER 4 PAGE 5
33-43 Hanover Street	Rose Riley etals.
	33 Hanover Street
47 Hanover Street	Robert T. Neary
52-4 Hanover Street	47 Hanover Street Santiago & Carmen Merced
58 Hanover Street	52 Hanover Street John & Ann Betar 1909 Fairfield Beach Road Fairfield, CT
59-61 Hanover Street	Peter Maresco 1 Lorraine Street
68 Hanover Street	Charles & Lola Campbell 68 Hanover Street
69-71 Hanover Street	Jesus & Genoviva Fernandez 69 Hanover Street
77-9 Hanover Street	Margaret Pipitone Est. (Betty Kahn, cons 107 Lamplighter Lane Fairfield, CT.
84 Hanover Street	Amelia F. Machalowski 84 Hanover Street
85 Hanover Street	Barrington & Alonzaitta Erskine 85 Hanover Street
89-91 Hanover Street	John Dakai 77 High Ridge Road Fairfield, CT.
94-6 Hanover Street	Santos & Mercedes Rodriguez 96 Hanover Street
99 Hanover Street	Jose & Zaida Vega; Angelica Sanchez 99 Hanover Street
102-6 Hanover Street	Thelma L. Boone 106 Hanover Street
114-16 Hanover Street	Wing & Jean Lee 114 Hanover Street
138 Hanover Street	Robert A. Sisk 945 Main Street Room 819
144 Hanover Street	George & Claire Saparito 146 Hanover Street
148 Hanover Street	Gilberto & Catalina Rivera
156-8 Hanover Street	150 Hanover Street Margarita Medina-Rodriguez
163-9 Hanover Street	156 Hanover Street James Kinsella etals.
164 Hanover Street	163 Hanover Street Felicia Carroll & Rodney J. Michaud 193 Hanover Street

CONTINUATION SHEET

UNITED STATES DEPARTMENT OF THE INTERIOR NATIONAL PARK SERVICE

NATIONAL REGISTER OF HISTORIC PLACES INVENTORY -- NOMINATION FORM




PAGE 6

CONTINUATION STILLS	Trem Hombert 4 Page 6
171 Hanover Street	Felicia Carroll & Rodney J. Michaud
.	193 Hanover Street
172 Hanover Street	Joseph & Josephine Piazza
3 d 3 o 11.	36 Heppenstall Drive
181-3 Hanover Street	Josephine Colonari
100 / Homeson Charact	146 Madison Avenue
182-4 Hanover Street	Samuel & Helga Rainey
193-5 Hanover Street	184 Hanover Street
Typey handver bureeu	Sylvester & Felicia Carroll 193 Hanover Street
21 Lewis Street	The 725 Park Avenue Corp.
	725 Park Avenue
33 Lewis Street	Agnes M. McDonald
	33 Lewis Street
41 Lewis Street	Arthur & Eunice Cauthen
	41 Lewis Street
44 Lewis Street	Carrie Miller
	44 Lewis Street
51 Lewis Street	The 725 Park Avenue Corp.
F1 T A G	725 Park Avenue
54 Lewis Street	Rafael & Carmen Rodriguez
67 2 7	54 Lewis Street
61-3 Lewis Street	Rosario C. Santana
64 Lewis Street	61 Lewis Street
od newra pereer	Alfred & Lydia Rodriguez
67 Lewis Street	64 Lewis Street
O' HCMIP DOLEGO	Richard & Marie Brown 170 Wiebe Avenue Stratford
72-8 Lewis Street	Andres & Haydee Sanchez
, 2 3 20125 201000	72 Lewis Street
77 Lewis Street	Grace N. Prezioso
	44 Griswold Avenue Trumbull, CT.
81-9 Lewis Street	Martin Haller
	2636 Old Black Rock Tnpk. Fairfield, CT.
82-4 Lewis Street	Bobby Colbert & Linda Sykes
	82 Lewis Street
92 Lewis Street	Carlos & Deisy Medina
	92 Lewis Street
95 Lewis Street	Park City Housing & Development Corp.
OR Torrige Street	525 Water Street
98 Lewis Street	James P. Dillon
99-103 Lewis Street	98 Lewis Street
JA-TON TEMTS OFLEGE	Anthony P. Durant

2376 East Main Street

ITEM NUMBER 1



CONTINUATION SHEET	ITEM NUMBER 4 PAGE 7
104-10 Lewis Street	Gonzalo Matias
	114 Lewis Street
113 Lewis Street	John P. McGoldrick
	113 Lewis Street
114 Lewis Street	Gonzalo Matias
117-23 Lewis Street	ll4 Lewis Street Angelo & Gene Memoli
	2533 East Main Street
125 Lewis Street	Angelo & Gene Memoli 2533 East Main Street
141 Lewis Street	Francisco & Justa Adorno
115 Towns Ctmost	141 Lewis Street
145 Lewis Street	Juan & Maria Reyes
153-5 Lewis Street	147 Lewis Street Juan & Sarah Ortiz
1))) 10W10 001 000	155 Lewis Street
160 Lewis Street	George P. Farley
	160 Lewis Street
161-3 Lewis Street	Anthony & Cora LaLuna
74 70 7 4 7	163 Lewis Street
164-70 Lewis Street	Elizabeth Broughton & James L. Condon
167-9 Lewis Street	164 Lewis Street
TO/-3 Demis Douger	Domingo & Patricia Gonzalez
176-8 Lewis Street	169 Lewis Street Paul Chowane c
	178 Lewis Street
179-81 Lewis Street	People's Savings Bank of Bridgeport
	899 Main Street
183 Lewis Street	Martin & Sophie Radomski
701 00 7	47 Morningside Drive Easton, CT.
184-90 Lewis Street	Bessie & Thomas Moran
193-5 Lewis Street	432 Soundview Avenue Stratford, CT.
199-9 Dewis Street	Martin & Sophie Radomski
198-200 Lewis Street	47 Morningside Drive Easton, CT. Ilona Balla
	1795 North Avenue
201-3 Lewis Street	Walter & Elizabeth Renko
	203 Lewis Street
208 Lewis Street	Carlos & Josefa Rivera
000 T	208 Lewis Street
209 Lewis Street	Elizabeth M. McFadden
217 Touris Street	209 Lewis Street
217 Lewis Street	Josephine Siconolfi etals.
	217 Lewis Street




CONTINUATION SHEET	ITEM NUMBER 4 PAGE 8
218 Lewis Street	Chester & Margaret Bolbotowski
	218 Lewis Street
227 Lewis Street	Daisy E. Wilkes
and source	227 Lewis Street
228 Lewis Street	Carrie M. Pettway
	228 Lewis Street
230 Lewis Street	Agostinho Rodrigues
	230 Lewis Street
231 Lewis Street	Lillian Snyder
	231 Lewis Street
233 Lewis Street	Solomon & Meredith Holly
	944 Iranistan Avenue
234-6 Lewis Street	Raymon Toraya etals.
	234 Lewis Street
239 Lewis Street	Selma Kronisch
	41A Particia Road
247-55 Lewis Street	Meyer Zwerdling & Selma Kronisch
751 Domis Aronno	41A Patricia Road The 725 Park Avenue Corp.
751 Park Avenue	725 Park Avenue corp.
752 Park Avenue	Bridgeport Protestant Widows' Aid Soc.
//2 Tark Avenue	354 Prospect Street
762-70 Park Avenue	Albert E. Ekstrom
/00= / 0 1 dl 11 11 011 d0	379 Algonquin Road Fairfield, CT.
763 Park Avenue	Carl I. Caserta etals.
, , , , , , , , , , , , , , , , , , , ,	164 Elliott Street Stratford, CT.
778 Park Avenue	Belle B. Windt
	778 Park Avenu e
789 Park Avenue	Julia Csapo
	789 Park Avenue
798 Park Avenue	Charles J. Dougiello
A	798 Park Avenue
805 Park Avenue	George Lewin etals.
43. 5. 1. 4	255 Stoneleigh Square Fairfield, CT.
814 Park Avenue	Susan M. Burroughs
day 6 Dawle Assessed	814 Park Avenue
824-6 Park Avenue	Amelia Liacopoulos etals.
820 Pank Avanue	824 Park Avenue George Lewin etals.
829 Park Avenue	255 Stoneleigh Square Fairfield, CT.
838 Park Avenue	YMCA of Greater Bridgeport Inc.
oyo rark hvenae	651 State Street

81 Seeley Street

UNITED STATES DEPARTMENT OF THE INTERIOR NATIONAL PARK SERVICE

NATIONAL REGISTER OF HISTORIC PLACES INVENTORY -- NOMINATION FORM



CONTINUATION SHEET	ITEM NUMBER & PAGE 9
849 Park Avenue	George Lewin etals. 255 Stoneleigh Square Fairfield, CT.
852-8 Park Avenue	YMCA of Greater Bridgeport Inc. 651 State Street
858-72 Park Avenue	William Chanaca Jr. 456 Tunxis Hill Road Fairfield, CT.
290 Prospect Street	Robert & Patricia Boudreau 290 Prospect Street
298 Prospect Street	Sally R. Zinovenko 298 Prospect Street
354 Prospect Street	Bridgeport Protestant Widows' Aid Soc. 354 Prospect Street
392 Prospect Street	University of Bridgeport 219 Park Avenue
1-3 Seeley Street	Mary & Martin Monahan 1 Seeley Street
8-10 Seeley Street	Peter Passalacqua 130 Lewis Street
14-20 Seeley Street	Herculano & Luzia Amaral 14 Seeley Street
15-17 Seeley Street	Antonio & Margarida Varandas 15 Seeley Street
23 Seeley Street	Ernest F. Nash 23 Seeley Street
70-6 Seeley Street	Louis & Nuria Nunez 560 Black Rock Turnpike Fairfield, CT.

Gracinda Teixeira


81 Seeley Street

Manuel & Elvira Teixeira 83-5 Seeley Street 76 Cottage Street Sarah L. Chandler 86-8 Seeley Street 86 Seeley Street Hazel Baker 116-18 Seeley Street 116 Seeley Street Blesi & Eva Stoccatore 218 West Avenue 218 West Avenue Edward J. Csapo 231 West Avenue 2724 Main Street Marko Vangelli & Craig Bokine 234-6 West Avenue 284 Dayton Road Trumbull, CT.

239 West Avenue

Jose & Maria Delgado
239 West Avenue

246 West Avenue Marko Vangelli & Craig Bokine 284 Dayton Road Trumbull, CT.



CONTINUATION SHEET	ITEM NUMBER 4 PAGE 10
250-2 West Avenue	Santiago & Eva Canales
251-3 West Avenue	90A Yaremich Drive Anna Wyszynski 251 West Avenue
273 West Avenue	Louise Frementitis 273 West Avenue
276 West Avenue	Ernest Capozzi 125 Pearsall Place
279 West Avenue	Raymond L. Milyo 58 Stoneleigh Road Trumbull, CT.
284-6 West Avenue	Jose & Grisel Ortiz 284 West Avenue
289 West Avenue	Anthony Maresco 36 Chatham Terrace
294 West Avenue	City of Bridgeport (Housing Site Devel- opment Agency)
299-301 West Avenue	45 Lyon Terrace Willis I. McLean 42 Ridgeview Avenue Trumbull, CT.
3•4-6 West Avenue	Steve Tanky 789 Park Avenue
317 West Avenue	Bryant & Clara Miles 317 West Avenue
99 West Liberty Street	Joseph R. Miletta 99 West Liberty Street
102 West Liberty Street	Manuel & Amelia Echevarria 102 West Liberty Street
104 West Liberty Street	William & Ingrid Paris 30 White Oak Road Trumbull, CT.
161 West Liberty Street	Dorothy Taylor & William Samela 161 West Liberty Street
166-8 West Liberty Street	Arvid A. Ericson 25 Concord Street Fairfield, CT.
167-73 West Liberty Street	John & Julia Alves 167 West Liberty Street
178-80 West Liberty Street	YMCA of Greater Bridgeport Inc. 651 State Street
179 West Liberty Street	Charles & Ann Dougiello 798 Park Avenue
186 West Liberty Street	Charles & Ann Dougiello 798 Park Avenue
187 West Liberty Street	Charles & Ann Dougiello 798 Park Avenue
194 West Liberty Street	Charles & Ann Dougiello 798 Park Avenue

CONDITION .

CHECK ONE

CHECK ONE

XEXCELLENT.

__DETERIORATED

__UNEXPOSED

__RUINS

XUNALTERED

XORIGINAL SITE

XGOOD W. C X FAIR

XALTERED

DATE_varies XMOVED.

DESCRIBE THE PRESENT AND ORIGINAL (IF KNOWN) PHYSICAL APPEARANCE

The Division Street National Register District is a 200-building Victorian residential neighborhood located on 12 city blocks immediately west of downtown Bridgeport. It is laid out in a general east/west direction parallel to the Connecticut Turnpike and the New Haven line railroad tracks, both located a short distance to the south. The east boundary of the district is formed by the Route 25 Expressway, a raised highway which forms a barrier between the residential neighborhood and the Lafayette Plaza Renewal Area of downtown, which was rebuilt in the 1960s. To the north is a commercial strip fronting on State Street, constructed for the most part in the early 20th century along a streetcar route. South of the district is an industrial area along the railroad tracks. Also to the south, Park City Hospital, the Park Avenue Restorative Health Care Center, and Roosevelt School, all non-relating structures built in the 1960s and later, have been omitted from the district. To the west, the primary street axis changes at Iranistan Avenue from east/west to north/ south, and the character of the buildings changes as well from late-Victorian single-family and double houses to early-20th-century flat-style two-families. The district boundary, then, includes all buildings fronting on the east/west streets while deleting all those from Iranistan Avenue west.

The district includes examples of nearly all phases of Victorian architectural development that found expression in the City of Bridgeport, from early immigrants' housing on the fringes of the built-up area to the grand high-style mansions of the industrial aristocracy. There are single, double and row houses built of both wood frame and brick. The following is a description of the three major developmental themes found in the neighborhood:

1. Early workers' housing--The first streets to be built upon in the Division Street neighborhood were Hanover Street and Black Rock Avenue, as well as a small portion of Lewis Street Located as they were outside the city limits² and adjacent to a cemetery, these streets attracted lower income workers and newly-arrived immigrants. Houses are generally simple late-Greek Revival structures, typically 2½-stories high with either front or side-gable roofs, having little pretense to architectural sophistication (Photo 4). Constructed entirely of wood frame, these include example of both single- and double-house types.

¹⁰ne house from this period also stands at 317 West Avenue. Older houses apparently also stood on Park Avenue, but were removed as the neighborhood was upgraded in the 1870s and '80s.

²Bridgeport annexed the area west of Park Avenue from Fairfield in 1870.

NATIONAL REGISTER OF HISTORIC PLACES INVENTORY -- NOMINATION FORM

FOR HCRS USE ONLY
RECEIVED
DATE ENTERED

CONTINUATION SHEET

ITEM NUMBER 7

PAGE 2

- 2. Post-Civil War mansions--Attracted by the last desirable open land within what was the city limits, wealthy families turned the west side of West Avenue into a showplace of mid-Victorian design by 1870. The single and double houses are generally built with a "French roof", but Italianate and Victorian Gothic styles are also represented. The east side of the street developed some 20 years later with the same scale in adaptations of the Queen Anne style (Photos 1 and 3). Park Avenue, the city's ceremonial thoroughfare to Seaside Park, retains two examples of postbellum Second Empire architecture, but the majority of its houses are built in the Victorian Gothic and Queen Anne styles of the later 1870s and '80s (Photo 2).
- 3. Barnum-Sherwood Development-At the geographical center of the district is a development of workers' cottages laid out in 1874 by P.T. Barnum and his partner David W. Sherwood. Built from the designs of the architectural firm Palliser, Palliser & Co., these houses line Lewis and Cottage Streets and are also represented on Hanover and Seeley Streets and Park and Black Rock Avenues. They include both single- and double-house types in the Italianate, Victorian Gothic and Queen Anne styles (Photos 5,6,7,8). They are set back uniform distances from the roadways and form disciplined streetscapes unified by their massing, cornice heights, and the rhythms of porches, gables, towers and bays. Stylistically, the individual components of the development conform to the description Michael Tomlan made in his introduction to Palliser's Late Victorian Architecture: "decidedly vertical proportioning, all the more pronounced for their simplified gothic detailing and thinly enframed, grouped Queen Anne sash." Most have square or octagonal front bay windows, verandas with elaborate sawn-wood ornamentation, narrow-width clapboarding (frequently in combination with novelty wood shingles) and gothic cross-pieces in the attic gables.

In addition to the above housing categories, there are two institutional buildings of note within the district. The Sterling Widows' Home (1884; Henry A. Lambert, architect) and the Y.M.C.A. Dormitory (1917) are both four-story brick structures that occupy the north side of Prospect Street between Park and West Avenues.

³Watkins Glen. New York: American Life Study Foundation, 1978. P. iv.

FHR-8-300A (11/78)

UNITED STATES DEPARTMENT OF THE INTERIOR HERITAGE CONSERVATION AND RECREATION SERVICE

NATIONAL REGISTER OF HISTORIC PLACES INVENTORY -- NOMINATION FORM

FOR HCRS USE ONLY
RECEIVED
DATE ENTERED

CONTINUATION SHEET

ITEM NUMBER 7

PAGE 3


The district as a whole has suffered remarkably few detrimental inroads in the present century despite its vulnerable downtown location. Aside from Park Avenue, which has recently seen three of its best houses demolished, the neighborhood has been bypassed by both commercial and high-density residential developments. Its buildings have undergone the vicissitudes of lost landscaping and wood detail and the application of artificial siding. They maintain the scale and ambiance of their 19th-century origins, however, and a sufficient number remain in virtually pristine condition to suggest the lost character which might easily be restored.

The streetscapes vary widely in character, although all are presently troubled to some extent by a lack of adequate or sympathetic maintenance. Park and West Avenues constitute the surviving remnant of an upper-class district that once extended east to Broad Street. The remainder of this neighborhood was demolished in the mid-1960s in the city's Urban Renewal program. These structures are primarily in use today as apartments or rooming houses. The rest of the district's dwellings are occupied for the most part by the working people for which they were originally constructed and continue to serve their intended purpose.

Following is an inventory of the district's buildings. Houses attributed to the firm of Palliser, Palliser & Co. are on the basis of distinct similarity to designs published in their pattern books (design numbers denoted in individual listings), documentary evidence (newspaper accounts, etc.) and comparison with known Palliser works in other areas of Bridgeport. Also, George Palliser is once referred to as "the architect" of the entire Barnum-Sherwood development (Bridgeport Standard 18 December 1874; see also ibid. 23 January 1875).

Located on the west side of the street between Lewis and Hanover Streets, their sites remain vacant.

NATIONAL REGISTER OF HISTORIC PLACES INVENTORY -- NOMINATION FORM



CONTINUATION SHEET

ITEM NUMBER 7

PAGE 1

INVENTORY OF BUILDINGS

- 78-80 BLACK ROCK AVENUE--Italianate, c. 1855, 2 stories plus attic, hip roof, side entrance, aluminum siding.
- 86-8 BLACK ROCK AVENUE--Greek Revival double house, c. 1850, 2 stories plus attic, side gable roof, center entrance, asbestos siding.
- 91-5 BLACK ROCK AVENUE--Italianate tenement, c. 1880, 3 stories, flat roof, side entrance, clapboarded.
- 100-06 BLACK ROCK AVENUE--Greek Revival double house, c. 1850, 2 stories plus attic, side gable roof, center entrance, wood shingle siding.
- 103 BLACK ROCK AVENUE--Italianate, c. 1880, 2 stories plus attic, flat roof, side entrance, aluminum siding.
- 109-17 BLACK ROCK AVENUE--Italianate, c. 1880, 2 stories plus attic, flat roof, side entrance, clapboarded.
- 114-16 BLACK ROCK AVENUE--Italianate double house, c. 1880, 2 stories plus attic, flat roof, center entrance, asbestos siding.
- 128 BLACK ROCK AVENUE--Italianate, c. 1870, 2 stories plus attic, front gable roof, side entrance, clapboarded.
- PARK CITY APARTMENTS (NC), 129 Black Rock Avenue--Modern, c. 1965, 3 stories, flat roof, brick.
- 137 BLACK ROCK AVENUE--Italianate, c. 1880, 2 stories plus attic, flat roof, side entrance, asbestos siding.
- 140 BLACK ROCK AVENUE--Italianate, c. 1855, 2 stories plus attic, hip roof, side entrance, clapboarded.
- 145-9 BLACK ROCK AVENUE--Victorian Gothic, c. 1875, 2 stories plus attic, front gable roof, flank entrance, clapboarded. Palliser, Palliser & Co., probable architects (similar to Design No. 1 in Model Homes for the People).
- 150 BLACK ROCK AVENUE--Italianate, c. 1880, 2 stories plus attic, flat roof, side entrance, asbestos siding.

NATIONAL REGISTER OF HISTORIC PLACES INVENTORY -- NOMINATION FORM

FOR HCRS USE ONLY
RECEIVED
DATE ENTERED

CONTINUATION SHEET

ITEM NUMBER 7

- 159 BLACK ROCK AVENUE--Victorian Gothic, c. 1880, 2 stories plus attic, front & side gable roof, side entrance, asbestos siding.
- 160-2 BLACK ROCK AVENUE--Victorian Gothic double house, c. 1880, 2 stories plus attic, hip roof, center entrance, asphalt siding.
- 165-7 BLACK ROCK AVENUE -- Italianate double house, c. 1880, 2 stories plus attic, flat roof, center entrance, aluminum siding.
- 170-2 BLACK ROCK AVENUE--Second Empire double house, c. 1875, l2 stories, mansard roof, center entrance, asphalt siding. Palliser, Palliser & Co., probable architects (similar to Design No. 42 in Model Homes for the People).
- 180-2 BLACK ROCK AVENUE--Victorian Gothic double house, c. 1875, 2 stories plus attic, side gable roof, center entrance, asphalt siding. Palliser, Palliser & Co., probable architects (similar to Design No. 36 in Model Homes for the People).
- 190 BLACK ROCK AVENUE--Italianate/Victorian Gothic, c. 1875, 2 stories plus attic, front gable roof, side entrance, asphalt siding.
- 194-8 BLACK ROCK AVENUE -- Queen Anne two-family, c. 1895, 2 stories plus attic, front & side gable roof, flank entrances, asbestos siding.
- 210 BLACK ROCK AVENUE--Victorian Gothic, c. 1875, 2 stories plus attic, front & side gable roof, flank entrance, asbestos siding. Palliser, Palliser & Co., probable architects (similar to Design No. 1 in Model Homes for the People).
- 220 BLACK ROCK AVENUE -- Queen Anne, c. 1895, 2 stories plus attic, front & side gable roof, side entrance, asphalt siding.
- 228 BLACK ROCK AVENUE -- Victorian Gothic, c. 1880, 2 stories plus attic, front gable roof, side entrance, asphalt siding.
- 240 BLACK ROCK AVENUE--Victorian Gothic, c. 1875, 2 stories plus attic, front & side gable roof, flank entrance, asphalt & asbestos siding. Palliser, Palliser & Co., probable architects (similar to Design No. 1 in Model Homes for the People).

NATIONAL REGISTER OF HISTORIC PLACES INVENTORY -- NOMINATION FORM

FOR NPS	ISE ONLY		
RECEIVED			
DATE ENT	ERED		100

CONTINUATION SHEET

ITEM NUMBER 7

- 241 BLACK ROCK AVENUE--Victorian Gothic, c. 1880, 12 stories, front & side gable roof, flank entrance, aluminum siding.
- 244-50 BLACK ROCK AVENUE -- Italianate double house, c. 1875, 2 stories plus attic, flat roof, flank entrances, asphalt siding.
- 249-51 BLACK ROCK AVENUE--Queen Anne double house, c. 1880, 2 stories plus attic, side gable roof, center entrance, asphalt siding.
- 252-8 BLACK ROCK AVENUE--Four-family, c. 1925, 2 stories plus attic, front gable roof, center entrance, clapboarded.
- 257-9 BLACK ROCK AVENUE--Queen Anne, c. 1890, 2 stories plus attic, front gable roof, side entrance, clapboarded.
- 263-5 BLACK ROCK AVENUE--Queen Anne, c. 1885, 2 stories plus attic, front & side gable roof, side entrance, asbestos siding.
- 264 BLACK ROCK AVENUE--Queen Anne, c. 1895, 2 stories plus attic, side gable roof, side entrance, aluminum siding.
- 272-4 BLACK ROCK AVENUE--Two-family, c. 1900, 2 stories plus attic, front & side gable roof, side entrance, clapboarded.
- 273-5 BLACK ROCK AVENUE--Queen Anne, c. 1880, 2 stories plus attic, front & side gable roof, side entrance, aluminum siding.
- 285 BLACK ROCK AVENUE -- Two-family, c. 1900, 2 stories plus attic, front & side gable roof, side entrance, aluminum siding.
- 289 BLACK ROCK AVENUE -- Queen Anne, c. 1895, 2 stories plus attic, side gable roof, side entrance, clapboarded.
- 297 BLACK ROCK AVENUE -- Queen Anne, c. 1895, 2 stories plus attic, side gable roof, side entrance, asphalt siding.
- 303 BLACK ROCK AVENUE--Queen Anne, c. 1895, 2 stories plus attic, side gable roof, side entrance, asphalt siding.

NATIONAL REGISTER OF HISTORIC PLACES INVENTORY -- NOMINATION FORM


FOR NPS	USE ONLY	
RECEIVE		
	The state of	er America
DATE EN	TERED	

CONTINUATION SHEET

ITEM NUMBER 7 PAGE 7

- 33 COTTAGE STREET -- Victorian Gothic, c. 1875, 12 stories, side gable roof, center entrance, clapboarded.
- 40-2 COTTAGE STREET--Italianate double house, c. 1875, 2½ stories, flat roof, center entrance, clapboarded.
- 41-3 COTTAGE STREET--Victorian Gothic, c. 1875, 2 stories plus attic, hip roof, center entrance, clapboarded.
- 50 COTTAGE STREET -- Victorian Gothic, c. 1875, 2 stories plus attic, hip roof, side entrance, asbestos siding.
- 51-3 COTTAGE STREET -- Victorian Gothic double house, c. 1875, 2 stories plus attic, side gable roof, center entrance, clapboarded.
- 60 COTTAGE STREET--Victorian Gothic, c. 1875, 1½ stories, front & side gable roof, side entrance, aluminum siding.
- 63-5 COTTAGE STREET--Victorian Gothic, 1876, 2 stories plus attic, front & side gable roof, side entrance, asphalt & asbestos siding. Palliser, Palliser & Co., architects (illustrated as Design No. 23 in Model Homes for the People).
- 67-9 COTTAGE STREET -- Queen Anne double house, c. 1880, 2 stories plus attic, hip roof, center entrance, clapboarded.
- 70 COTTAGE STREET -- Victorian Gothic, c. 1875, 12 stories, front & side gable roof, side entrance, clapboarded.
- 76 COTTAGE STREET -- Victorian Gothic, c. 1875, 12 stories, front & side gable roof, side entrance, clapboarded.
- 85 COTTAGE STREET--Victorian Gothic, c. 1875, 2 stories plus attic, hip roof, side entrance, aluminum siding.

NATIONAL REGISTER OF HISTORIC PLACES INVENTORY -- NOMINATION FORM



CONTINUATION SHEET

ITEM NUMBER 7

PAGE &

- 86 COTTAGE STREET--Victorian Gothic, c. 1875, 12 stories, front & side gable roof, side entrance, asbestos siding.
- 89-91 COTTAGE STREET--Queen Anne, 1893, 2 stories plus attic, hip roof, side entrance, asbestos siding.
- 94-6 COTTAGE STREET--Victorian Gothic double house, c. 1875, 2 stories plus attic, side gable roof, center entrance, asbestos siding.
- 102 COTTAGE STREET--Victorian Gothic, 1875, 2 stories plus attic, front & side gable roof, side entrance, asphalt siding. Palliser, Palliser & Co., architects (illustrated as Design No. 7, "Model Gothic Cottage" in Model Homes for the People).
- 103-5 COTTAGE STREET--Victorian Gothic double house, c. 1875, 2 stories plus attic, hip roof, center entrance, aluminum siding.
- 113-15 COTTAGE STREET--Victorian Gothic double house, c. 1875, 12 stories, side gable roof, center entrance, aluminum siding.
- 114 COTTAGE STREET--Victorian Gothic, c. 1875, 2 stories plus attic, front & side gable roof, side entrance, wood shingle siding. Palliser, Palliser & Co., architects (identical to 102 Cottage Street--see above
- 121-5 COTTAGE STREET--Queen Anne (3-unit row house), c. 1880, 2 stories plus attic, hip roof, side entrances, wood shingle siding.
- 122 COTTAGE STREET--Queen Anne, c. 1880, 2 stories plus attic, front & side gable roof, side entrance, aluminum siding.
- 144 COTTAGE STREET--Queen Anne, c. 1880, 2 stories plus attic, hip roof, side entrance, asbestos siding.
- 147 COTTAGE STREET--Queen Anne, c. 1885, 2 stories plus attic, front & side gable roof, side entrance, clapboarded.

NATIONAL REGISTER OF HISTORIC PLACES INVENTORY -- NOMINATION FORM




CONTINUATION SHEET

ITEM NUMBER 7

PAGE Q

- 156 COTTAGE STREET--Victorian Gothic, c. 1875, 2 stories plus attic, front & side gable roof, side entrance, clapboarded. Palliser, Palliser & Co., architects (illustrated as Design No. 11 in Model Homes for the People).
- 157 COTTAGE STREET--Queen Anne, c. 1880, 2 stories plus attic, front & side gable roof, side entrance, asbestos siding.
- 162 COTTAGE STREET--Victorian Gothic, 1875, 2 stories plus attic, front & side gable roof, flank entrance, aluminum siding. Palliser, Palliser & Co., architects (illustrated as Design No. 1 in Model Homes for the People; this house, together with numbers 172, 182 and 190 Cottage Street are probably the "four cottages" built from this design by P.T. Barnum and David W. Sherwood mentioned in the description).
- 167 COTTAGE STREET--Victorian Gothic, c. 1875, 2 stories plus attic, hip roof, flank entrance, aluminum siding.
- 172 COTTAGE STREET--Victorian Gothic, 1875, 2 stories plus attic, front & side gable roof, flank entrance, wood shingle siding. Palliser, Palliser & Co., architects (see 162 Cottage Street above).
- 173-5 COTTAGE STREET--Victorian Gothic double house, c. 1875, 2 stories plus attic, front gable roof, center entrance, clapboarded front with asphalt side walls.
- 182 COTTAGE STREET--Victorian Gothic, 1875, 2 stories plus attic, front & side gable roof, flank entrance, asbestos siding. Palliser, Palliser & Co., architects (see 162 Cottage Street above).
- 185 COTTAGE STREET--Victorian Gothic, c. 1875, 2 stories plus attic, front gable roof, side entrance, aluminum siding.
- 186-8 COTTAGE STREET--Queen Anne two-family, c. 1895, 2 stories plus attic, front & side gable roof, side entrance, asphalt siding.
- 190 COTTAGE STREET--Victorian Gothic, 1875, 2 stories plus attic, front & side gable roof, flank entrance, wood shingle siding. Palliser, Palliser & Co., architects (see 162 Cottage Street above).

NATIONAL REGISTER OF HISTORIC PLACES INVENTORY -- NOMINATION FORM



CONTINUATION SHEET

ITEM NUMBER 7

- 193-5 COTTAGE STREET--Queen Anne double house, c. 1880, 2 stories plus attic, hip roof, center entrance, asbestos siding.
- 202 COTTAGE STREET--Queen Anne, c. 1895, 2 stories plus attic, front gable roof, side entrance, clapboarded.
- 206 COTTAGE STREET--Queen Anne, c. 1895, 2 stories plus attic, front & side gable roof, side entrance, clapboarded.
- 209 COTTAGE STREET--Italianate, c. 1875, 2 stories plus attic, front & side gable roof, side entrance, aluminum siding.
- 212-14 COTTAGE STREET--Queen Anne, c. 1895, 2 stories plus attic, hip roof, side entrance, clapboard & wood shingle siding.
- 215 COTTAGE STREET--Victorian Gothic, c. 1875, $1\frac{1}{2}$ stories, hip roof, side entrance, aluminum siding.
- 220-2 COTTAGE STREET--Queen Anne, c. 1895, 2 stories plus attic, front & side gable roof, side entrance, clapboard & wood shingle siding.
- 223-5 COTTAGE STREET--Queen Anne, c. 1895, 2 stories plus attic, hip roof, side entrance, asbestos siding.
- 226-8 COTTAGE STREET--Queen Anne, c. 1895, 2 stories plus attic, hip roof, side entrance, clapboarded.
- 40 COUSE STREET--Queen Anne, c. 1890, 2 stories plus attic, front gable roof, side entrance, asbestos siding.
- DR. CHARLES M. SPRAGUE HOUSE, 29 Hanover Street--"Dutch Colonial", 1914, 2 stories plus attic, side gable gambrel roof, center entrance, clapboard & wood shingle siding. Built for a physician.
- HALL BLOCK, 33-43 Hanover Street--Italianate/Victorian Gothic (paired double houses), 1882, 2 stories plus attic, side gable roof, center entrances, clapboarded. Palliser, Palliser & Co., probable architects built as income property by Orlando B. Hall.
- 47 HANOVER STREET--Italianate, c. 1875, 2 stories plus attic, front gable roof, side entrance, clapboarded. Moved to its present location from the site of the United Congregational Church.

NATIONAL REGISTER OF HISTORIC PLACES INVENTORY -- NOMINATION FORM

FOR HCRS USE ONLY
RECEIVED
DATE ENTERED

CONTINUATION SHEET

ITEM NUMBER 7

- 52-4 HANOVER STREET--Two-family, 1901, 2 stories plus attic, front gable roof, side entrance, asbestos siding.
- THOMAS REED HOUSE, 58 Hanover Street--Greek Revival, 1862-4, 2 stories plus attic, front gable roof, side entrance, asbestos siding. Built for a blacksmith.
- 59-61 HANOVER STREET--Four-family, 1924, 2 stories plus attic, front gable roof, center entrance, asbestos siding.
- JOHN B. KIRTLAND HOUSE, 68 Hanover Street--Italianate, 1857-61 (apparently remodeled c. 1880), 2 stories plus attic, flat roof, side entrance, clapboarded. Built for a courier.
- JOHN McNAMERA HOUSE, 69-71 Hanover Street--Greek Revival, 1862-4, 2 stories plus attic, side gable roof, side entrance, asbestos siding. Built for a laborer.
- HENRY HUSS HOUSE, 84 Hanover Street--Italianate, 1862-4 (possibly an early19th-century house moved here and remodeled with its gable roof raised)
 2 stories plus attic, hip roof, center entrance, asbestos siding.
 Built (or remodeled) for a tanner.
- PATRICK McNAMEE HOUSE, 85 Hanover Street--Greek Revival, 1862-4, 2 stories plus attic, side gable roof, center entrance, asbestos siding. Built for a laborer.
- MICHAEL COLLIGAN HOUSE, 89-91 Hanover Street--Greek Revival double house, 1862-4, 2 stories plus attic, side gable roof, center entrance, asbestos siding. Built for a laborer.
- WILLIAM GROSSER HOUSE, 94 Hanover Street--Greek Revival, 1857-61, 12 stories, front gable roof, side entrance, asbestos siding. Built for an optician.
- 96 HANOVER STREET -- Italianate, c. 1880, 2 stories plus attic, front gable roof, side entrance, clapboarded.
- PETER MULLIGAN HOUSE, 99 Hanover Street--Victorian Gothic, 1857-61, 2 stories plus attic, side gable roof, center entr ance, aluminum siding. Built for a switchman.
- 102-6 HANOVER STREET--Second Empire double house, c. 1875, la stories. mansard roof, side entrances, aluminum siding. B uilt as income property for P.T. Barnum.

NATIONAL REGISTER OF HISTORIC PLACES INVENTORY -- NOMINATION FORM


FOR NPS	USE ONL		
RECEIVED		3.7%	
NE CEIVED			
DATE ENT	ERED		

CONTINUATION SHEET

ITEM NUMBER 7

- 114-16 HANOVER STREET--Victorian Gothic, c. 1875, 2 stories plus attic, side gable roof, center entrance, asbestos siding. Built as income property by P.T. Barnum.
- 144-6 HANOVER STREET--Two-family, 1917, 2 stories plus attic, front gable roof, side entrance, asbestos siding.
- 148-50 HANOVER STREET--Two-family, 1917, 2 stories plus attic, front gable roof, side entrance, clapboarded.
- 156-8 HANOVER STREET (NC)--Converted storefront, 1917, 1 story, flat roof, center entrance, asbestos siding.
- 163-9 HANOVER STREET--Italianate (3-unit row house), c. 1880, 2 stories, flat roof, side entrances, asphalt siding. Built as income property by P.T. Barnum.
- WILLIAM S. PENNOYER HOUSE, 164 Hanover Street--Queen Anne, 1887, 2 stories plus attic, front gable roof, side entrance, asphalt siding. Built for a carpenter.
- JOHN H. PROVOST HOUSE, 171 Hanover Street--Victorian Gothic, 1885, 2 stories plus attic, front gable roof, side entrance, asbestos siding. Built for a carpenter.
- 172 HANOVER STREET--Italianate, c. 1870, 2 stories plus attic, front gable roof, side entrance, asbestos siding. Built as income property by P.T. Barnum.
- ELIZABETH DONNING HOUSE, 181-3 Hanover Street--Italianate double house, 1887, 2 stories plus attic, flat roof, center entrance, clapboarded.
- 182-4 HANOVER STREET--Italianate, c. 1870, 2 stories, monitor roof, center entrance, asbestos siding. Built as income property by P.T. Barnum.
- J. COONEY HOUSE, 193-5 Hanover Street--Victorian Gothic double house, c. 1880, 2 stories plus attic, front gable roof, center entrance, asbestos siding.
- 33 LEWIS STREET--Victorian Gothic, c. 1875, 2 stories plus attic, front & side gable roof, side entrance, asphalt & asbestos siding.

NATIONAL REGISTER OF HISTORIC PLACES INVENTORY -- NOMINATION FORM



CONTINUATION SHEET

ITEM NUMBER 7

- 41 LEWIS STREET--Italianate, c. 1875, 2 stories plus attic, flat roof, side entrance, asbestos siding.
- 44 LEWIS STREET--Victorian Gothic, c. 1875, 2 stories plus attic, hip roof, side entrance, clapboarded.
- 54 LEWIS STREET--Victorian Gothic, c. 1875, 2 stories plus attic, side gable roof, center entrance, aluminum siding.
- 61-3 LEWIS STREET--Victorian Gothic, c. 1875, 2 stories plus attic, front gable roof, side entrance, asbestos siding.
- 64 LEWIS STREET--Italianate, c. 1875, 2½ stories, flat roof, center entrance, clapboarded.
- 67 LEWIS STREET--Victorian Gothic, c. 1875, 2 stories plus attic, front gable roof, side entrance, clapboarded.
- 72-8 LEWIS STREET--Victorian Gothic double house, c. 1875, 2 stories plus attic, front & side gable roof, flank entrances, asbestos siding.
- 81-9 LEWIS STREET--Italianate double house, c. 1875, 2 stories plus attic, flat roof, flank entrances, asbestos siding.
- 82-4 LEWIS STREET--Victorian Gothic double house, c. 1875, 2 stories plus attic, front gable roof, flank entrances, clapboarded.
- 92 LEWIS STREET--Victorian Gothic, c. 1875, 2 stories plus attic, front & side gable roof, flank entrance, asbestos siding. Palliser, Palliser & Co., probable architects (similar to Design No. 1 in Model Homes for the People).
- 95 LEWIS STREET--Italianate, c. 1870, 2 stories plus attic over high basement, front gable roof, side entrance, clapboarded.
- 98 LEWIS STREET--Victorian Gothic, c. 1875, 2 stories plus attic, front & side gable roof, flank entrance, wood shingle siding.

NATIONAL REGISTER OF HISTORIC PLACES INVENTORY -- NOMINATION FORM


FOR NPS USE C	INITY	
	A CONTRACTOR OF THE CONTRACTOR	Section 1997 and the second
	"我们是我们的一个人,我们们还是	第二級医療機能 はんべいけ
	THE PROPERTY OF THE PARTY OF TH	Marie Marie Park Tale
RECEIVED	A Company of the Comp	
	The second second second	
	建筑 医神经 建物管	THE RESERVE THE STATE OF
Commence of the second		
A A WELL PRINCIPAL PRINCIP	的复数 医胸膜 医腺炎 电	
DATE ENTERED		

CONTINUATION SHEET

ITEM NUMBER 7

- 99-103 LEWIS STREET--Italianate double house, c. 1870, 2 stories plus attic, side gable roof, center entrance, clapboarded.
- 104-10 LEWIS STREET--Victorian Gothic double house, c. 1875, 2 stories plus attic, front gable roof, flank entrances, aluminum siding.
- 113 LEWIS STREET--Greek Revival, c. 1860, 12 stories, front gable roof, flank entrance, asbestos siding.
- 114 LEWIS STREET--Queen Anne two-family, c. 1900, 2 stories plus attic, front & side gable roof, side entrance, asbestos siding.
- 117-23 LEWIS STREET--Greek Revival, c. 1860, $1\frac{1}{2}$ stories over high basement, side gable roof, center entrance, wood shingle siding.
- 125 LEWIS STREET (NC)--Two-family with storefront, c. 1900, 2½ stories, front & side gable roof, side entrance, asbestos siding. Dissimilar setback to remainder of block; out of scale with surrounding structures
- 141 LEWIS STREET--Greek Revival, c. 1860, 2 stories plus attic, front gable roof, center entrance, asbestos siding.
- 145-7 LEWIS STREET--Italianate, c. 1875, 2 stories plus attic, flat roof, center entrance, aluminum siding.
- 153-5 LEWIS STREET (NC)--"Triple Decker", c. 1915, 3 stories, flat roof, side entrance, asbestos siding. Out of scale with surroundings.
- 160 LEWIS STREET--Queen Anne, c. 1880, 2 stories plus attic, front gable roof, side entrance, asbestos siding.
- 161-3 LEWIS STREET--Two-family, c. 1900, 2 stories plus attic, front gable roof, side entrance, clapboarded.
- 164-70 LEWIS STREET--Victorian Gothic double house, c. 1875, 2 stories plus attic, front & side gable roof, flank entrances, asbestos siding.
- 167-9 LEWIS STREET--Queen Anne two-family, c. 1895, 2 stories plus attic, front gable roof, side entrance, aluminum siding.
- 176-8 LEWIS STREET--Victorian Gothic double house, c. 1875, 2 stories plus attic, front gable roof, center entrance, asphalt siding.

NATIONAL REGISTER OF HISTORIC PLACES INVENTORY -- NOMINATION FORM



CONTINUATION SHEET

ITEM NUMBER 7

- 179-81 LEWIS STREET (NC)--"Annbar Apartments", Modern, c. 1970, 2 stories plus attic, front gable roof, flank entrance, brick with wood shake siding.
- 183-7 LEWIS STREET--Italianate double house, c. 1875, 2 stories plus attic over high basement, front and side gable roof, side entrances, clapboarded. West portion possibly an earlier (Federal/Greek Revival) house moved here and remodeled.
- 184-90 LEWIS STREET--Victorian Gothic double house, c. 1875, 2 stories plus attic, front & side gable roof, flank entrances, asphalt siding.
- 193-5 LEWIS STREET--Victorian Gothic, c. 1880, 2 stories plus attic, front & side gable roof, side entrance, asphalt siding.
- 198-200 LEWIS STREET--Italianate double house, c. 1880, 2 stories plus attic, flat roof, center entrance, clapboarded. Palliser, Palliser & Co., probable architects (similar to Design No. 43 in Model Homes for the People).
- 201-3 LEWIS STREET--Italianate, c. 1875, 2 stories plus attic, front gable roof, side entrance, asbestos siding.
- 208 LEWIS STREET--Victorian Gothic, c. 1880, 2 stories plus attic, front & side gable roof, center entrance, clapboarded.
- 209 LEWIS STREET--Italianate, c. 1875, 2 stories plus attic, front gable roof, side entrance, asbestos siding.
- 217 LEWIS STREET--Italianate, c. 1875, 2 stories plus attic, front gable roof, side entrance, asbestos siding.
- 218 LEWIS STREET--Victorian Gothic, c. 1880, 2 stories plus attic, front & side gable roof, center entrance, asbestos siding.
- 227 LEWIS STREET--Italianate, c. 1875, 2 stories plus attic, front gable roof, side entrance, clapboarded.
- 228 LEWIS STREET--Queen Anne, c. 1895, 2 stories plus attic, front & side gable roof, side entrance, aluminum siding.

NATIONAL REGISTER OF HISTORIC PLACES INVENTORY -- NOMINATION FORM

FOR HCRS USE ONLY
RECEIVED
DATE ENTERED


CONTINUATION SHEET

ITEM NUMBER 7

- 230 LEWIS STREET -- Queen Anne, c. 1895, 2 stories plus attic, front & side gable roof, side entrance, clapboarded.
- 231-3 LEWIS STREET--Victorian Gothic/Second Empire, c. 1875, 2 stories, mansard roof, center entrance, asphalt siding.
- 234-6 LEWIS STREET--Queen Anne two-family, c. 1895, 2 stories plus attic, front & side gable roof, side entrance, clapboarded.
- 239-41 LEWIS STREET--Four-family, c. 1910, 2 stories plus attic, hip roof, center entrance, clapboard & wood shingle siding.
- 251-5 LEWIS STREET--Two-family, c. 1925, 2 stories plus attic, front & side gable roof, side entrance, clapboarded.
- CHESTER RUSSELL HOUSE, 751 Park Avenue--Second Empire, 1871, 2½ stories, mansard roof, center entrance, asbestos siding. Built for a bakery owner; Abram Skaats, architect.
- WILLIAM L. HORR HOUSE, 762-70 Park Avenue--Second Empire double house, 1870.

 2½ stories, mansard roof, flank entrances, clapboarded. Built for an insurance agent; Abram Skaats, architect (first advertised for sale in the Bridgeport Standard 19 November 1870).
- C.H. McNEIL HOUSE, 778 Park Avenue--Victorian Gothic, 1869, 2 stories plus attic, truncated front & side gable roof, side entrance, clapboarded. Built for a fruit dealer; Abram Skaats, architect.
- "PALLISER'S CENTENNIAL VILLA", 789 Park Avenue--Victorian Gothic, 1876, 2 stories plus attic, hip roof, center entrance, clapboarded. Rear carriage barn illustrated in Model Homes for the People as Design No. 41. Built for Elliott A. Upson, secretary and treasurer of the Naugatuck Valley Ice Company; Palliser, Palliser & Co., architects--plans for this house were distributed nationally by the firm in the late 1870s.
- C.S. CANFIELD HOUSE, 798 Park Avenue -- Victorian Gothic, 1830, 2 stories plus attic, hip roof, side entrance, aluminum siding. First floor facade entirely rebuilt 1960s. Built for a lawyer.
- L.B. SILLIMAN HOUSE, 814 Park Avenue--Queen Anne, 1886, 2 stories plus attic, front & side gable roof, side entrance, clapboarded. Built for an oil dealer.

NATIONAL REGISTER OF HISTORIC PLACES INVENTORY -- NOMINATION FORM



CONTINUATION SHEET

ITEM NUMBER 7

- GEORGE E. PIERCE HOUSE, 824-6 Park Avenue-Shingle Style double house, 1892, 2½ stories, side gable roof, center entrance, wood shingle siding.
- LAVINIA L. PARMLY BLOCK, 858-60 Park Avenue-Queen Anne, 1886, 2 stories plus attic, hip roof, side entrance, brick with terra cotta trim (wood shingled third story). Built as income property; William H. Worsam, architect.
- HENRY S. SANFORD BLOCK, 866-72 Park Avenue--Queen Anne/Gothic (3-unit row house), 1886, 2 stories plus attic, hip roof, side entrances, brick with terra cotta trim (wood shingle third story now covered with aluminum siding). Built as income property for a lawyer; William H. Worsam, architect.
- EDWARD DENNIS HOUSE, 290 Prospect Street--Queen Anne, 1895, 2 stories plus attic, front gable roof, side entrance, clapboarded. Built for a watchman.
- MRS. FREDERICK J. LOCKWOOD HOUSE, 298 Prospect Street--Queen Anne, 1893, 2 stories plus attic, front gable roof, side entrance, clapboard and wood shingle siding. Charles Beardsley, architect.
- STERLING WIDOWS' HOME, 354 Prospect Street--Queen Anne, 1884, 32 stories, hip roof, side entrances, brick. Henry A. Lambert, architect.
- Y.M.C.A. DORMITORY, 392 Prospect Street--Colonial Revival, 1917, 4 stories, flat roof, side entrances, brick.
- 1-3 SEELEY STREET--Italianate (3-unit row house), c. 1885, 2 stories, flat roof, side entrances, asphalt siding.
- 8-10 SEELEY STREET (NC) -- Four-family, apparantly early 20th century (heavily remodeled mid-20th century), 2 stories, flat roof, wood shingle siding.
- 14-20 SEELEY STREET--Queen Anne double house, c. 1890, 2 stories plus attic, hip roof, center entrance, aluminum siding.
- 15-17 SEELEY STREET--Victorian Gothic double house, c. 1875, 2 stories plus attic, front & side gable roof, flank entrances, asbestos siding.

NATIONAL REGISTER OF HISTORIC PLACES INVENTORY -- NOMINATION FORM

FOR HCRS USE ONLY
RECEIVED
DATE ENTERED

CONTINUATION SHEET

ITEM NUMBER 7

- 23 SEELEY STREET--Victorian Gothic, c. 1875, 2 stories plus attic, front & side gable roof, flank entrance, asbestos siding.
- 70-6 SEELEY STREET--Four-family, c. 1910, 2 stories plus attic, hip roof, center entrance, asbestos siding.
- 81 SEELEY STREET--Italianate, c. 1875, 2 stories plus attic, front gable roof, side entrance, asbestos siding.
- 83-5 SEELEY STREET--Italianate, c. 1875, 2 stories plus attic (raised over high brick basement story early 20th century), front gable roof, side entrance, asbestos siding.
- 86-8 SEELEY STREET--Queen Anne two-family, c. 1895, 2 stories plus attic, front & side gable roof, side entrances, asbestos siding.
- 116-18 SEELEY STREET--Queen Anne two-family, c. 1895, 2 stories plus attic, front & side gable roof, side entrance, first story brick with aluminum siding over wood frame above.
- DR. HENRY BLODGETT HOUSE, 218 West Avenue--Queen Anne, 1894, 2 stories plus attic, hip roof, side entrance, aluminum siding. Built for a physician.
- J.B. WILSON HOUSE, 231 West Avenue--Second Empire, 1872, 2 stories plus attic, mansard roof, side entrance, aluminum siding. Built for a saddle and harness manufacturer; Abram Skaats, architect.
- 234-6 WEST AVENUE--Queen Anne, 1887, 2 stories plus attic, side gable roof, center entrance, wood shingle siding. Built as income property for Frederick J. Lockwood; Charles T. Beardsley, architect.
- JOHN H. BOUCHTON HOUSE, 239 West Avenue--Second Empire, 1868, 2 stories plus attic, mansard roof, side entrance, asbestos siding. Built for a lawyer; Abram Skaats, architect, Charles Beers & Co., builders (see <u>Bridgeport Standard</u> 30 January 1869).
- FREDERICK J. LOCKWOOD HOUSE, 246-52 West Avenue--Queen Anne, 1884 (south portion added c. 1890), 2½ stories, hip roof, center entrance, brick with terra cotta detail (third story wood-shingled). Built for a broker; Henry A. Lambert, architect.

NATIONAL REGISTER OF HISTORIC PLACES INVENTORY -- NOMINATION FORM

FOR HCRS USE ONLY
RECEIVED
DATE ENTERED

CONTINUATION SHEET

ITEM NUMBER 7

- 251-3 WEST AVENUE--Italianate double house, 1866, 2 stories plus attic over high basement, flat roof, center entrance, asbestos siding. Built as income property by Edmund Hawley, president of the First National Bank.
- 273-9 WEST AVENUE--Victorian Gothic double house, 1870, 2 stories plus attic, front gable roof, flank entrances, asbestos siding. Built for William M. Courter, machinist (south half) and R.D. Bissett, saddle and harness manufacturer (north half).
- FREDERICK W. READ HOUSE, 276 West Avenue--Shingle Style, 1892, 2 stories plus attic, front & side gable roof, side entrance, wood shingle siding. Built for the treasurer of the Read Carpet Company.
- FRED C. WHIPPLE HOUSE, 284-6 West Avenue--Queen Anne, 1897, 2 stories plus attic, side gable roof, side entrance, clapboard and asphalt shingle siding. Built for an insurance agent.
- WILLIAM TRUBEE HOUSE, 289 West Avenue--Victorian Gothic, 1870, 2 stories plus attic, hip roof, center entrance, asbestos siding. Built for a builder (his obituary in the <u>Bridgeport Standard</u> of 2 February 1881 stated "He has superintended the erection of a great many buildings, the most important of which was the residence of Mr. Legrand Lockwood at Norwalk, which was several years in building and cost \$1,000,000. He was also Mr. Barnum's right hand man in the erection of Iranistan").
- HARVEY HUBBELL HOUSE, 294 West Avenue--Queen Anne, 1897, 2 stories plus attic, side gable roof, side entrance, aluminum siding. Built for the president of the Harvey Hubbell Manufacturing Company.
- 299-301 WEST AVENUE--Second Empire double house, 1868, 2½ stories, mansard roof, center entrance, asphalt siding. Built for Rev. A.M. Hopper, pastor of the First Baptist Church (south half) and Andrew E. Nash, antique dealer (north half); Abram Skaats, architect.
- 304-6 WEST AVENUE--Italianate double house, 1867, 2 stories plus attic, flat roof, center entrance, asbestos siding; notable board-and-batten rear carriage barn. Built for Burr Curtis, carpenter (south half) and I.F. Moore, paper box manufacturer (north half).
- CHARLES BEERS HOUSE, 317 West Avenue--Italianate, 1857-61, 2 stories plus attic, flat roof, side entrance, clapboarded. Built for a builder.

FOR HCRS USE ONLY RECEIVED DATE ENTERED

NATIONAL REGISTER OF HISTORIC PLACES INVENTORY -- NOMINATION FORM

CONTINUATION SHEET

ITEM NUMBER 7

PAGE 20

- MINOTT MUNSON HOUSE, 99 West Liberty Street--Queen Anne, 1899, 2 stories plus attic, hip roof, side entrance, asbestos siding. Built for a boat builder.
- W.G. LEWIS HOUSE, 102-4 West Liberty Street--Queen Anne, 1884, 2 stories plus attic, hip roof, center entrance, clapboarded. Built for a grocer.
- WILLIAM H. WRIGHT HOUSE, 161 West Liberty Street--Queen Anne, 1898, 2 stories plus attic, hip roof, side entrance, asphalt siding. Built for the superintendent of the Howland Dry Goods Company.
- 166-8 WEST LIBERTY STREET--Queen Anne double house, 1899, 2 stories plus attic, hip roof, center entrance, asbestos siding. Built for Charles L. Banks M.D. (east half) and Casper D. Wallace, superintendent and treasurer of the Union Typewriter Company (west half).
- RICHARD & SIEMON ELDRIDGE HOUSE, 167-73 West Liberty Street--Italianate, 1869, 2 stories plus attic, flat roof, side entrances, aluminum siding. Built for two sign painters.
- ZENAS WHITNEY HOUSE, 179 West Liberty Street--Italianate, 1871, 2 stories plus attic over high basement, front gable roof, side entrance, asphalt siding. Built for a patternmaker.
- STEPHEN P. CHASE-JOSEPH LUSTIG HOUSE, 186 West Liberty Street--Queen Anne 2-family, 1894, 2 stories plus attic, front & side gable roof, side entrance, asbestos siding.
- ISAAC T. BANKS HOUSE, 194 West Liberty Street--Queen Anne, 1895, 2 stories plus attic, front gable roof, side entrance, clapboard & wood shingle siding. Built for a livery stable owner.

Note: buildings listed are contributory unless marked NC.

PERIOD	AF	REAS OF SIGNIFICANCE CH	ECK AND JUSTIFY BELOW	,
PREHISTORIC 1400-1499	ARCHEOLOGY-PREHISTORIC	COMMUNITY PLANNINGCONSERVATION	LANDSCAPE ARCHITECTURE LAW	RELIGIONSCIENCE
1500-1599 1600-1699	AGRICULTURE XARCHITECTURE	ECONOMICSEDUCATIONENGINEERING	LITERATUREMILITARYMUSIC	SCULPTURESOCIAL/HUMANITARIANTHEATER
1700-1799 X_1800-1899 X_1900-	ARTCOMMERCECOMMUNICATIONS	EXPLORATION/SETTLEMENTINDUSTRY	PHILOSOPHYPOLITICS/GOVERNMENT	TRANSPORTATIONOTHER (SPECIFY)
Crite	eria A, B and C	INVENTION		

BUILDER/ARCHITECT

c. 1850--1925

ATEMENT OF SIGNIFICANCE

BUILDER/ARCHITECT

Pallisor, Pallisor & Co. an others

The Division Street National Register District constitutes one of Bridgeport's two largest remaining 19th-century neighborhoods (the other is the East Bridgeport National Register District). Its individual houses rank as some of the most highly developed examples of Victorian architecture in the city, and taken as an aggregate they give a feeling of the diversity of 19th-century urban life that is unparalleled anywhere in the community west of downtown. Unlike the East Bridgeport neighborhood, in which housing was integrated with businesses and factories, Division Street was almost totally residential in character, its different classes of housing strictly segregated by street.

The Division Street district takes its name from the old name for Park Avenue, which divided Bridgeport and Fairfield prior to the 1870 annexation. The name was also used colloquially for the Bridgeport and Stratfield Burial Ground, which formerly occupied much of the land to the west of this thorpughfare.

The district's buildings demonstrate the patterns of Bridgeport's growth in the second half of the last century. For descriptive purposes they are separated into three historical divisions that correspond to their architectural categories:

L. Early workers' housing -- This was located almost entirely to the west of Park Avenue. Black Rock Avenue, projected at one time as a major highway across the West End salt marshes to the village of Black Rock located $2\frac{1}{2}$ piles distant, was in existence prior to 1850. Its inhabitants listed in the first Bridgeport City Directory (1855) were mostly employed as carpeners and their houses reveal the status of that occupation in the antebellum period -- they are smaller than most Bridgeport dwellings which survive from this time, but show an attentiveness to detail that is often lacking in more retentious structures. Hanover Street first appeared in the 1862 City Directory (the previous edition was issued in 1857) populated almost entirely by Germans and Irish. Most of the Irish occupied small (4 room average) welling units and were employed as laborers, but the Germans appear to ave entered the ranks of the city's professionals by this time and were iving in somewhat more opulent (8 to 10 room) houses, albeit still far removed from the city's Yankee aristocracy's precincts surrounding Golden Hill. These two streets, and particularly the latter, are perhaps the fines collection of pre-Civil War workers' housing left in the city outside of East Bridgeport. Although they may be individually lacking in great architectural distinction, they are among the last vestiges of an important era

NATIONAL REGISTER OF HISTORIC PLACES INVENTORY -- NOMINATION FORM

FOR HCRS USE ONLY
RECEIVED
DATE ENTERED

CONTINUATION SHEET

ITEM NUMBER

PAGE 2

in the ethnic development of the city and are the only significant concentrations of Greek Revival urban dwellings in the city's center.

2. Post Civil War mansions -- The 50-acre square bounded by Broad and State Streets and Park and South Avenues was Bridgeport's principal residential neighborhood in the early years of its development (c. 1835-70). Beginning at Broad Street on the east with its Federal and Greek Revival structures, the houses of this area progressed stylistically as they approached Park Avenue on the west, the furthest extremity from the business center. The roughly 10-acre section that was not demolished by Urban Renewal in the 1960s was the last phase of this development, built up in the late 1860s (an 1869 newspaper article states "The ground in that locality is being fast covered over with fine residences"2; one that appeared a few months afterwards adds "Many people prefer to build within the limits of the city when they build a residence for themselves, where they can avail themselves of the priviledges and benefits of a good municipal government...we shall soon expect to see all the unoccupied lots east of Division Street covered by fine houses"3). Today only Washington Park in East Bridgeport compares with this area as an intact example of a mid-Victorian suburb in Bridgeport. Many of its houses were designed by Abram Skaats, architect for the city's elite in the late 1860s and early '70s (Skaats was listed in <u>City Directories</u> of the period residing within the district on "Park Avenue near West Liberty Street", although the exact location of his residence has not been determined). Skaats was similarly responsible for much of the appearance of Washington Park. Charles Beers, a builder who lived in the house at 317 West Avenue, appears to have had a prominent role in the construction of many of these dwellings. Original residents included several prominent manufacturers as well as merchants, bankers and attorneys (see Building Inventory, Item 7 pp. 16-20).

Barnum-Sherwood Development--Perhaps even more significant from an architectural standpoint than the postbellum mansions are the workers' cottages developed by P.T. Barnum and David W. Sherwood on the site of the Bridge-

²Bridgeport <u>Standard</u> 17 Nov. 1869

³<u>Ibid</u>. 3 Mar. 1870

⁴See article concerning John H. Boughton House, <u>Ibid</u>. 30 Jan, 1869; also obituary of Charles Beers 12 Jan. 1891

NATIONAL REGISTER OF HISTORIC PLACES INVENTORY -- NOMINATION FORM

FOR HCRS USE ONLY
RECEIVED
DATE ENTERED

CONTINUATION SHEET

ITEM NUMBER

PAGE

port and Stratfield Burial Ground. Designed by the firm of Palliser, Palliser & Co., they represent what is probably the first major effort of that firm and constitute what may well be the largest remaining stand of

their early work.

The "Division Street Cemetery" was laid out in 1818 to replace the 17th-century Stratfield Burial Ground on Briarwood Avenue, by then located an inconvenient distance from the town center and nearly filled to its limits. Active interrment at Division Street lasted until the 1860s, when it was in turn superceeded by the rural Mountain Grove Cemetery. Division Street's graves were removed to Mountain Grove in the fall of 1873, and the land was subsequently taken over by Barnum and Sherwood. A perusal of the Bridgeport Standard from this period reveals an unusual silence on the part of that newspaper in reporting the event. Aside from three legal notices (published 19 April, 2 July and 28 August 1873) the subject is almost entirely ignored.

However, an article entitled "Daughters of '76 Disturbed" that appeared in the New York Sunday World on 7 June 1897 (some 6 years after Barnum's death) describes in detail the events surrounding the removal of the graves. It accuses Barnum of getting himself elected to the Connecticut General Assembly and "cleverly (working) through the Legislature a bill whereby he was given the right to remove the dead buried in the old cemetery". Barnum retained a retired butcher to superintend the operation, and was severely called to account by local citizens for the haphazard manner in which it was carried out. Coffins were carted through the streets in broad daylight, and, as the World story alleges, headstones were reerected "wherever it suited the convenience of the workmen". In addition, the article notes that "two or three" plot owners threatened to sue Barnum if their parents' graves were disturbed. Barnum then was elected Mayor of Bridgeport, and "got a bill through the Common Council whereby Cottage Street was...laid out" through the middle of these graves and the city, rather than Barnum became liable.

What the World report dismisses as the "75 cottages" that were "rushed up" by Barnum stand today as possibly Bridgeport's most significant contribution to the development of American Victorian architecture. George and Charles Palliser, the architects of the Barnum-Sherwood development, were English-born, settling in Bridgeport in 1873. Here they began publication of a notable series of design books, starting with Model Homes for the People in 1876. This book, which includes a number of the Barnum-Sherwood cottages among its 48 plans, is credited with establishing the

NATIONAL REGISTER OF HISTORIC PLACES **INVENTORY -- NOMINATION FORM**

FOR HCRS USE ONLY RECEIVED DATE ENTERED

CONTINUATION SHEET

ITEM NUMBER & PAGE /

practise of mail order architecture in America⁵ (see Item 8 page 5). In his introduction to a reprint of a compendium of the Pallisers' works,6 Michael Tomlan states "If any one firm in American architectural history might be cited as contributing the most to the democratization of late 19th century domestic ideas, that firm must surely be Palliser, Palliser & Co. ... (They) were among the foremost disseminators of architectural designs

The Pallisers were by far the most prolific of Bridgeport architectura firms between the mid-1870s and the time of their removal to New York in 1882. They designed hundreds of houses across the city, specializing in duplex and multi-unit tenements as well as small single houses which workingmen could afford. The remainder of their work in the city, however, is widely scattered, with few significant concentrations in any one neighborhood . Also, since the Barnum-Sherwood development was apparently their earliest major effort, it exhibits a good deal of creativity and experimentation which seem to be lacking in later years as the firm developed set formulas for their designs. The Division Street district, then stands as the greatest monument in their adopted city to these outstanding Victorian architects.

P.T. Barnum also had a hand in trying to upgrade Hanover Street as a desirable adjunct to his development to the south. A story in the <u>Bridge</u> port <u>Standard</u> of 29 March 1882 notes the widening and straightening of the roadway and the remodeling of older dwellings. It adds "Hanover Street will in a very short time be as neat and desirable for residences as Cottage and Seeley Streets".


The contributions of P.T. Barnum and the Pallisers combined with its representative store of 19th-century architecture make the Division Street district an area of first-rate importance to Bridgeport.

⁵Tomlan, Michael A. Introduction to the reprint of Model Homes for the People (Watkins Glen, New York, 1978).

Late Victorian Architecture by Palliser, Palliser & Co. (Watkins Glen, N.Y., 1978).

One notable exception is a 24-building development built by the Pallisers themselves in the South End, along Austin and Gregory Streets between Myrtle and Park Avenues (1883). Two workers' villages which may have been done by the Pallisers, although this has not yet been documented. are the William Bishop Development in the South End (1881) and "Bassickville" in the West End (1882)

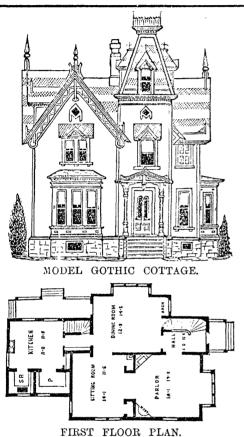
NATIONAL REGISTER OF HISTORIC PLACES INVENTORY -- NOMINATION FORM



CONTINUATION SHEET

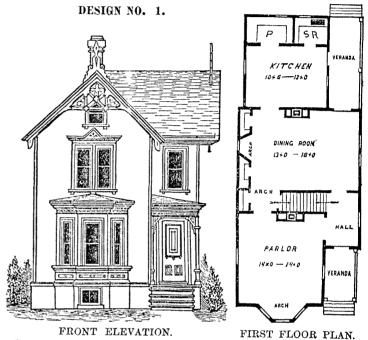
ITEM NUMBER

PAGE #



Full set of lithographed plans of Model Gothic Cottage, consisting of front, side and rear elevations, floor and roof plans, to a scale of one-eighth of an inch to the foot, sent to any address, on receipt of 50 cents. This house can be built for about \$3,000, and to builders or any one who contemplates the erection of a two or three thousand dollar house, they are worth at least \$50.00 and will furnish them valuable information. The design has been carried out in a cottage erected by Hon. P. T. Barnum and D. W. Sherwood, Esq., of this city, and is one of the prettily designed cottages which will always attract attention. Never before has there been offered to the public such a set of plans for so small an amount.

102 Cottage Street (see Photo 7)



Cottage house 21x48; 1st floor, parlor, dining room, kitchen, pantry, sink room and 3 closets; 2d floor, 3 chambers and 4 closets. Four of these cottages built by Hon. P. T. Barnum and D. W. Sherwood, Esq., this city, and one by J. Bird, Esq., at Woodside, N. J., cost \$2,400.

Plans and specifications, \$15.

See Photo 5, left side, for example

Typical Palliser designs taken from Model Homes for the People

9 MAJOR BIBLIOGRAPHICAL REFERENCES News clipping file, Historical Collections, Bri Palliser, George and Charles: Model Homes and (Reprinted) Watkins Glen, New York: Ameri 1978.	dgeport Public Library. Model Homes for the People can Life Study Foundation,
Bridgeport <u>City Directories</u> , 18551930. Scofield, H.G. <u>Atlas of the City of Bridgeport</u>	, 1876.
10 GEOGRAPHICAL DATA	
ACREAGE OF NOMINATED PROPERTY 39 QUADRANGLE NAME Bridgeport	QUADRANGLE SCALE 7.5 minute
UTM REFERENCES	
ZONE EASTING NORTHING ZONE EAS	TI 3 BO LUST SIGNATURE OF THE STATE OF THE S
واعا الاعتام المتونواونواونيا المتونوا الاستاما المتاما المتا	المامية المنافية المن
GI18 6651081810 415518181710 HLIJI	
VERBAL BOUNDARY DESCRIPTION The Division Street National Register District City of Bridgeport bounded by the line shown on map.	includes the area in the the accompanying sketch
LIST ALL STATES AND COUNTIES FOR PROPERTIES OVERLAPPING ST	ATE OR COUNTY BOUNDARIES
STATE CODE COUNTY	CODE
N/A N/A N/A STATE CODE COUNTY	N/A CODE
N/A N/A N/A	N/A
11 FORM PREPARED BY NAME / TITLE	
- Charles W. Brilvitch Consultan	t. DATE
Bridgeport Architecture Conservancy January 1	979 TELEPHONE
128 Walnut Street 203/336-5	المراب والمرابع المرابع
Bridgeport. Connectic	
12 STATE HISTORIC PRESERVATION OFFICER C	ERTIFICATION
THE EVALUATED SIGNIFICANCE OF THIS PROPERTY WITH	HIN THE STATE IS:
NATIONAL STATE X	LOCAL
As the designated State Historic Preservation Officer for the National Historic Preservation of the National Historic Preservation in the National Register and certify the criteria and procedures set forth by the National Park Service.	
STATE HISTORIC PRESERVATION OFFICER SIGNATURE Of MY IN	finnes
TITLE Director, Connecticut Historical Commission	DATE March 1, 1982
FOR NPS USE ONLY I HEREBY CERTIFY THAT THIS PROPERTY IS INCLUDED IN THE NATIONAL RE	GISTER
Entered in the	DATE 6/3/82
KEEPER OF THE NATIONAL REGISTER AMEST:	DATE
CHIEF OF REGISTRATION	

FOR HCRS USE ONLY RECEIVED DATE ENTERED

NATIONAL REGISTER OF HISTORIC PLACES INVENTORY -- NOMINATION FORM

CONTINUATION SHEET

ITEM NUMBER TO

PAGE 7

The Division Street National Register District includes the area in the City of Bridgeport bounded as follows:

Beginning at a point of intersection of the east street line of Park Avenue and the north property line of land now or formerly of William Chanaca Jr.:

Thence easterly for a distance of 69 feet, more or less, to a point of intersection with the west property line of land now or formerly of the Young Men's Christian Association of Greater Bridgeport Inc.;

Thence southerly for a distance of 55.83 feet, more or less, to a point of intersection with the north property line of land now or formerly of William Chanaca Jr.;

Thence easterly for a distance of 81.21 feet, more or less, to a point of intersection with the west property line of land now or formerly of the Young Men's Christian Association of Greater Bridgeport Inc.;

Thence southerly for a distance of 70 feet, more or less, to a point of intersection with the north property line of land now or formerly of the Young Men's Christian Association of Greater Bridgeport Inc.;

Thence easterly for a distance of 81.50 feet, more or less, to a point of intersection with the west property line of land now or formerly of Bryant & Clara Miles;

Thence northerly for a distance of 20 feet, more or less, to a point of intersection with the south property line of land now or formerly of the Russell Realty Co. Inc.;

Thence easterly for a distance of 269 feet, more or less, to a point of intersection with the east street line of West Avenue;

Thence southerly for a distance of 70 feet, more or less, to a point of intersection with the north property line of land now or formerly of Steve Tanky;

Thence easterly for a distance of 138 feet, more or less, to a point of intersection with the west property line of land now or formerly of the State of Connecticut;

NATIONAL REGISTER OF HISTORIC PLACES INVENTORY -- NOMINATION FORM

FOR HCRS USE ONLY
RECEIVED
DATE ENTERED

CONTINUATION SHEET

ITEM NUMBER 10

PAGE 2

Thence southerly for a distance of 93.42 feet, more or less, to a point of intersection with the north property line of land now or formerly of Manuel & Amelia Echevarria;

Thence easterly for a distance of 14.75 feet, more or less, to a point of intersection with the west property line of land now or formerly of the State of Connecticut;

Thence southerly for a distance of 158.5 feet, more or less, to a point of intersection with the south street line of West Liberty Street;

Thence easterly for a distance of 17 feet, more or less, to a point of intersection with the east property line of land now or formerly of Joseph R. Miletta;

Thence southerly for a distance of 84.50 feet, more or less, to a point of intersection with the north property line of land now or formerly of the State of Connecticut;

Thence westerly for a distance of 33 feet, more or less, to a point of intersection with the east property line of land now or formerly of Marko Vangelli & Craig Bokine;

Thence southerly for a distance of 50 feet, more or less, to a point of intersection with the north property line of land now or formerly of Robert & Patricia Boudreau;

Thence easterly for a distance of 32.50 feet, more or less, to a point of intersection with the west property line of land now or formerly of the State of Connecticut;

Thence southerly for a distance of 100 feet, more or less, to a point of intersection with the north street line of Prospect Street;

Thence westerly for a distance of 586.73 feet, more or less, to a point of intersection with the east street line of Park Avenue;

Thence northerly for a distance of 59.53 feet, more or less, to a point of intersection with the north property line of land now or formerly of the University of Bridgeport;

Thence westerly for a distance of 224.4 feet, more or less, to a point of intersection with the west property line of land now or formerly of the 725 Park Avenue Corp.;

NATIONAL REGISTER OF HISTORIC PLACES INVENTORY -- NOMINATION FORM

FOR HCRS USE ONLY
RECEIVED
DATE ENTERED

CONTINUATION SHEET

ITEM NUMBER 10 PAGE

Thence northerly for a distance of 15 feet, more or less, to a point of intersection with the south property line of land now or formerly of Arthur & Eunice Cauthen;

Thence westerly for a distance of 109.47 feet, more or less, to a point of intersection with the west property line of land now or formerly of the 725 Park Avenue Corp.;

Thence northerly for a distance of 14.08 feet, more or less, to a point of intersection with the south property line of land now or formerly of Rosario C. Santana;

Thence westerly for a distance of 63.83 feet, more or less, to a point of intersection with the east property line of land now or formerly of Grace N. Prezioso;

Thence southerly for a distance of 43.80 feet, more or less, to a point of intersection with the south property line of land now or formerly of Grace N. Prezioso;

Thence westerly for a distance of 48.07 feet, more or less, to a point of intersection with the east property line of land now or formerly of Martin Haller;

Thence southerly for a distance of 178.19 feet, more or less, to a point of intersection with the south street line of Black Rock Avenue;

Thence westerly for a distance of 50 feet, more or less, to a point of intersection with the west property line of land now or formerly of Anthony J. Kowalski;

Thence southerly for a distance of 125.19 feet, more or less, to a point of intersection with the south property line of land now or formerly of Anthony J. Kowalski;

Thence westerly for a distance of 89.1 feet, more or less, to a point of intersection with the east property line of land now or formerly of Emilia Owsiejko etals.;

Thence southerly for a distance of 70.38 feet, more or less, to a point of intersection with the south property line of land now or formerly of Emilia Owsiejko etals.;

NATIONAL REGISTER OF HISTORIC PLACES INVENTORY -- NOMINATION FORM

FOR HCRS USE ONLY
RECEIVED
DATE ENTERED

CONTINUATION SHEET

ITEM NUMBER 7.0

PAGE 4

Thence southwesterly for a distance of 75.2 feet, more or less, to a point of intersection with the west property line of land now or formerly of Emilia Owsiejko etals.;

Thence northerly for a distance of 33.8 feet, more or less, to a point of intersection with the south property line of land now or formerly of the Good Shepherd Christian Church Inc.;

Thence westerly for a distance of 50.8 feet, more or less, to a point of intersection with the west property line of land now or formerly of the Good Shepherd Christian Church Inc.;

Thence northerly for a distance of 76 feet, more or less, to a point of intersection with the south property line of land now or formerly of George & Lucille Cauthen;

Thence westerly for a distance of 47 feet, more or less, to a point of intersection with the east property line of land now or formerly of Bertha Jellerson;

Thence southerly for a distance of 24.49 feet, more or less, to a point of intersection with the south property line of land now or formerly of Bertha Jellerson;

Thence westerly for a distance of 50.05 feet, more or less, to a point of intersection with the east property line of land now or formerly of Edwin & Anna Mejias;

Thence southerly for a distance of 17.21 feet, more or less, to a point of intersection with the south property line of land now or formerly of Edwin & Anna Mejias;

Thence westerly for a distance of 91 feet, more or less, to a point of intersection with the east street line of Couse Street;

Thence northerly for a distance of 145.14 feet, more or less, to a point of intersection with the south street line of Black Rock Avenue;

Thence westerly for a distance of 332.02 feet, more or less, to a point of intersection with the east property line of land now or formerly of Patrick & Tereas Jones:

NATIONAL REGISTER OF HISTORIC PLACES INVENTORY -- NOMINATION FORM



CONTINUATION SHEET

ITEM NUMBER 10 PAGE 5

Thence southerly for a distance of 110.98 feet, more or less, to a point of intersection with the south property line of land now or formerly of Patrick & Teresa Jones;

Thence westerly for a distance of 384.93 feet, more or less, to a point of intersection with the east street line of Iranistan Avenue;

Thence northeasterly for a distance of 118.62 feet, more or less, to a point of intersection with the north street line of Black Rock Avenue;

Thence easterly for a distance of 124.25 feet, more or less, to a point of intersection with the west property line of land now or formerly of Nemesio & Julia Figueroa;

Thence northerly for a distance of 108.40 feet, more or less, to a point of intersection with the north property line of land now or formerly of Nemesio & Julia Figueroa;

Thence easterly for a distance of 77.87 feet, more or less, to a point of intersection with the west property line of land now or formerly of Meyer Zwerdling & Selma Kronisch;

Thence northerly for a distance of 40 feet, more or less, to a point of intersection with the north property line of land now or formerly of Meyer Zwerdiling & Selma Kronisch;

Thence easterly for a distance of 13 feet, more or less, to a point of intersection with the west property line of land now or formerly of Meyer Zwerdling & Selma Kronisch;

Thence northerly for a distance of 166 feet, more or less, to a point of intersection with the north street line of Lewis Street;

Thence easterly for a distance of 70 feet, more or less, to a point of intersection with the west property line of land now or formerly of Raymon Toraya etals.;

Thence northeasterly for a distance of 85 feet, more or less, to a point of intersection with the north property line of land now or formerly of Raymon Toraya etals.;

Thence easterly for a distance of 30 feet, more or less, to a point of intersection with the west property line of land now or formerly of Agostinho Rodrigues:

NATIONAL REGISTER OF HISTORIC PLACES INVENTORY -- NOMINATION FORM



CONTINUATION SHEET

ITEM NUMBER 10

PAGE 6

Thence northerly for a distance of 50 feet, more or less, to a point of intersection with the north property line of land now or formerly of Agostinho Rodrigues;

Thence easterly for a distance of 13 feet, more or less, to a point of intersection with the west property line of land now or formerly of Lionel & Chanel Ouellette;

Thence northerly for a distance of lll.97 feet, more or less, to a point of intersection with the south street line of Cottage Street;

Thence westerly for a distance of 64.86 feet, more or less, to a point of intersection with the east street line of Iranistan Avenue;

Thence northeasterly for a distance of 159.98 feet, more or less, to a point of intersection with the north property line of land now or formerly of George & Shirley Farmassony;

Thence easterly for a distance of 132.37 feet, more or less, to a point of intersection with the west property line of land now or formerly of Sylvester & Felicia Carroll;

Thence northerly for a distance of 135.41 feet, more or less, to a point of intersection with the north street line of Hanover Street;

Thence easterly for a distance of 30 feet, more or less, to a point of intersection with the west property line of land now or formerly of Samuel & Helga Rainey;

Thence northerly for a distance of 113.32 feet, more or less, to a point of intersection with the south line of the Pentway;

Thence easterly for a distance of 329.10 feet, more or less, to a point of intersection with the east street line of Seeley Street;

Thence northerly for a distance of 37 feet, more or less, to a point of intersection with the north property line of land now or formerly of Hazel Baker:

Thence easterly for a distance of 115 feet, more or less, to a point of intersection with the east property line of land now or formerly of Hazel Baker:

Form No. 10-300a (Rev. 10-74)

UNITED STATES DEPARTMENT OF THE INTERIOR NATIONAL PARK SERVICE

NATIONAL REGISTER OF HISTORIC PLACES INVENTORY -- NOMINATION FORM



CONTINUATION SHEET

ITEM NUMBER 10

PAGE 7.

Thence southeasterly for a distance of 237.85 feet, more or less, to a point of intersection with the east property line of land now or formerly of Santialo & Carmen Merced;

Thence southerly for a distance of 69.46 feet, more or less, to a point of intersection with the north street line of Hanover Street;

Thence easterly for a distance of 325.94 feet, more or less, to a point of intersection with the east street line of Park Avenue;

Thence northerly for a distance of 60 feet, more or less, to a point of intersection with the north property line of land now or formerly of William Chanaca Jr.