

FARWELL BARN (JACOBSON BARN) MANSFIELD, TOLLAND COUNTY, CT PHOTOGRAPH 1 OF 14



FARWELL BARN (JACOBSON BARN) MANSFIELD, TOLLAND COUNTY, CT PHOTOGRAPH 2 OF 14



FARWELL BARN (JACOBSON BARN) MANSFIELD, TOLLAND COUNTY, CT PHOTOGRAPH 3 OF 14



FARWELL BARN (JACOBSON BARN) MANSFIELD, TOLLAND COUNTY, CT PHOTO GRAPH 4 OF 14



FARWELL BARN (JACOBSON BARN) MANSFIELD, TOLLAND COUNTY, CT PHOTOGRAPH 5 OF 14



FARWELL BARN (JACOBSON BARN) MANSFIELD, TOLLAND COUNTY, CT PHOTOGRAPH 6 OF 14



FARWELL BARN (TACOBSON BARN) MANSFIELD, TOLLAND COUNTY, CT PHOTOGRAPH 7 OF 14



FARWELL BARN (JACOBSON BARN) MANSFIELD, TOLLAND COUNTY, CT PHOTO GRAPH 8 OF 14



FARWELL BARN (JACOBSON BARN) MANSFIELD, TO WAND COUNTY, CT PHOTO GRAPH 9 OF 14



FARWELL BARN (JACOBSON BARN) MANSFIELD, TOLLAND COUNTY, CT PHOTOGRAPH 10 OF 14



FARWELL BARN (JACOBSON BARN) MANSFIELD, TOLLAND COUNTY, CT PHOTO GRAPH II OF 14



FARWELL BARN (JACOBSON BARN) MANSFIELD, TOLLAND COUNTY, CT PHOTOGRAPH 12 OF 14




FARWELL BARN (JACOBSON BARN) MANSFIELD, TOLLAND COUNTY, CT PHOTOGRAPH 13 OF 14



FARWELL BARN (JACOBSON BARN) MANSFIELD, TOLLAND COUNTY, CT PHOTOGRAPH 14 OF 14


## Shadow Exhibit Map



Area north of North Horse Barn Hill from which some portion of the Farwell Barn is Visible Yellow Shading: Area of visibility Blue outline: Area of original site proposed for inclusion in Nomination.



## 1934 Acrial Shrey Map



## Photo Exhibit A

- 1-4. Views west along northern acreage to barn, proceeding from lesser rise to crest. Distances correlate to Kellogg Dairy Barn at left.
- 5. View west from upper Kellogg driveway. Coops remaining from International Egg-Laying Competition are at left.











## Photo Exhibit B

- 1. View east from the Farwell Barn, showing northern acreage past the crest east of the barn to the tree line of the lesser rise near midpoint of acreage.
- 2. The same view as seen from Route 195, slightly more to the south.





## Photo Exhibit C (keved to agricultural campus map)

3-4. Views south to Horsebarn Hill and bordering farm buildings.

- 1. View west from Route 195 South. The poultry buildings on the right date from the 1930s and are on the southern portion of the Farwell home farm.
- View from Horsebarn Hill north showing the Farwell Barn and the historic acreage.









- . Photo Exhibit D (keyed to USGS map)
  - 1-3. Sequential views on Route 195 South approaching the university. Note the green tarp of the barn and the University of Connecticut sign.
  - View west from W Lot, UConn's largest surface parking facility. Horsebarn Hill Road is directly across Route 195.
  - View east from the Kellogg Dairy Barn parking lot. Many visitors come to this
  - barn. Coops remaining from International Egg-Laying Competition are at left.
  - 6. View northeast on Route 195 North, departing UConn.
  - View from Agricultural Biotechnology Laboratory. View across Mirror Lake, a favorite spot on campus, showing barn in background. 8.
  - 9 View from UConn's south entrance on Route 195. Barn is in background.






































school fields and farm buildings to Farwell Barn. (scanned version only).