996

United States Department of the Interior

National Park Service

National Register of Historic Places Registration Form



This form is for use in nominating or requesting determinations for individual properties and districts. See instructions in National Register Bulletin, *How to Complete the National Register of Historic Places Registration Form.* If any item does not apply to the property being documented, enter "N/A" for "not applicable." For functions, architectural classification, materials, and areas of significance, enter only categories and subcategories from the instructions. Place additional certification comments, entries, and narrative items on continuation sheets if needed (NPS Form 10-900a).

1. Name of Property		
historic name Original Little League Field		
other names/site number Original League Field; Carl E. Stotz Field		
2. Location		
street & number 1695 West Fourth Street	N/A	not for publication
city or town Williamsport	N/A	vicinity
state PA code PA county Lycoming code 081	zip cod	e <u>17701</u>
3. State/Federal Agency Certification		
As the designated authority under the National Historic Preservation Act, as amended,		
I hereby certify that this nomination request for determination of eligibility meets the docregistering properties in the National Register of Historic Places and meets the procedure set forth in 36 CFR Part 60.		
In my opinion, the property meets does not meet the National Register Criteria. I considered significant at the following level(s) of significance:	recomme	end that this property be
X nationalstatewidelocal		
Onchea X Ha Donald 10/8/2014		
Signature of certifying official/Title Date	_	
Pennsylvania Historical & Museum Commission State or Federal agency/bureau or Tribal Government		
In my opinion, the property meets does not meet the National Register criteria.		
Signature of commenting official Date	-	
X-		
Title State or Federal agency/bureau or Tribal Go	vernment	
4. National Park Service Certification		
I hereby cartify that this property is:		
entered in the National Register determined eligible for the Na	ational Reg	ster
determined not eligible for the National Register removed from the National R	egister	
Opther (explain:)		
Vatrice Andres 12/3/2014		
Signature of the Keeper Date of Action		

Architectural Classification

(Enter categories from instructions.)

No Style

United States Department of the Interior National Park Service / National Register of Historic Places Registration Form Lycoming County, PA Original Little League Field County and State Name of Property 5. Classification **Ownership of Property Category of Property Number of Resources within Property** (Check as many boxes as apply.) (Check only one box.) (Do not include previously listed resources in the count.) Contributing Noncontributing private building(s) 2 0 buildings public - Local district 0 0 sites 9 1 public - State site structures public - Federal 0 0 structure objects 11 1 **Total** object Name of related multiple property listing Number of contributing resources previously (Enter "N/A" if property is not part of a multiple property listing) listed in the National Register N/A 0 6. Function or Use **Historic Functions Current Functions** (Enter categories from instructions.) (Enter categories from instructions.) Recreation & Culture/sports facility Recreation & Culture/sports facility Recreation & Culture/museum 7. Description

Materials

roof:

other:

(Enter categories from instructions.)

foundation: Concrete

walls: Stone and cement

Asphalt

_	
,	

United States Department of the Interior National Park Service / National Register of Historic Places Registration Form

Original Little League Field

Name of Property

Lycoming County, PA County and State

Narrative Description

Summary Paragraph

Original Little League Field, located on the south side of West Fourth Street in the City of Williamsport, Lycoming County, Pennsylvania, is a baseball field complex surrounded by a city park, a working-class neighborhood, and a flood control levee. The first playing field was defined in 1938, and the ball park was constructed incrementally between 1942 and 1951. Original Little League Field is located within the much larger (35-acre) Max M. Brown Memorial Park. Original Little League Field occupies about 1.14 acres and includes appurtenances of a baseball park, which includes; a diamond, bleachers, field house, dugouts, and fencing. The resource count consists of; 2 contributing buildings, 9 contributing structures, and 1 noncontributing structure. Original Little League Field retains all seven aspects of integrity. A distinguishing feature of the setting was, and still is, the presence of the flood protection levee which functions as a natural grandstand to accommodate the thousands of fans for the Little League National Tournament that evolved into the Little League World Series.

Narrative Expanded

Original Little League Field is a baseball field complex located in the southern section of the City of Williamsport's 35acre Max M. Brown Memorial Park. The Park is defined as (Lycoming County) tax parcel 70-013-302, with Original Little League Field defined as a subsection of this tax parcel. Original Little League Field is located at 1695 West Fourth Street in Williamsport and is bounded on the north by State Route 2014 (West Fourth Street), and on the south by the Williamsport Flood Protection Levee (Levee) that lies adjacent to Lycoming Creek. To its east and west lie additional ball fields.

In 1942, the immediate setting surrounding Original Little League Field consisted of open fields to its east and west, the Levee to its south, and the majority of Max Brown Memorial Park to its north. The current neighborhood surrounding both Original Little League Field and the remainder of Max Brown Memorial Park includes working class homes and industrial facilities. Much of the industry has relocated, but the working class homes are very much a flashback to the late 1940s and early 1950s. Yet, the integrity of the Original Little League Field remains largely unchanged since its inception over 72 years ago. To the west of Original Little League Field is another baseball field used for skills development for younger players. Laid out in 1944-1945, this skills development site supported the Morning League. A T-Ball field was added to the east of Original Little League Field between 1994 and 1995. None of these changes have compromised the integrity of Original Little League Field. Memorial Park is also the site of historic Bowman Field—the second oldest active minor league park in the United States of America and the home of the Williamsport Crosscutters a short season "Single A" franchise of the Philadelphia Phillies starting with the Williamsport Grays. Minor League teams have played ball at Bowman Field since 1926. Memorial Park has since added a swimming pool and playground on the north side of West Fourth Street.

Original Little League Field is laid out as a standard baseball field, except that the dimensions are two-thirds of the distance between the bases of major league fields. The field is placed in a low-lying flat between West Fourth Street and the Levee along Lycoming Creek. 1 The field is oriented southeast away from West Fourth Street, with a stone field house/museum that forms an axial pivot of the field, and the third base line axis parallels West Fourth Street. The field house is located behind the backstop. The ground slopes downward from West Fourth Avenue, so that the playing field

The land upon which the levee was constructed is owned by the City of Williamsport. The levee itself was designed and constructed by the U.S. Army Corps of Engineers in 1942. The ongoing operation and maintenance is the responsibility of the City of Williamsport.

United States Department of the Interior National Park Service / National Register of Historic Places Registration Form

Original Little League Field

Name of Property

Lycoming County, PA
County and State

surface is approximately 10-feet below the street level. Constructed on this slope, the field house is banked with the West Fourth Street elevation showing only one storey with the playing field elevation showing two full storeys. A concrete sidewalk runs along the west side of the field house from the street and along the first base line behind the bleachers. Across the sidewalk directly west of the field house is the original announcer's box/scorekeeper's shed. The playing field is surrounded by cyclone fencing running along first base line, around the backstop, and along third base line, separating the field from the bleachers and general spectator areas. Dugouts are located about mid-point along first and third base lines and have additional protective cyclone screening. Along the first base line axis there are two small bleachers that are located between home plate and first base; one is a small five-row metal stand and the other a larger metal twelve-row stand. The batter's cage (c. 1980) is located at the far end of the bleachers. Behind the bleachers on the other side of the sidewalk is the concession stand and picnic pavilion. (The pavilion is a modern construction serving the Little League field and the adjacent field to the west and is not included in the boundary.) Along the third base line axis there are broad concrete steps that extend from the field house to about third base; these steps hold park benches during the playing season. A wooden home run fence arcing from the foul pole on the base lines mark the perimeter of the playing area of the outfield. This home run fence extends along the foot of the slope of the Levee along the southern edge of the field. A one-storey cement block building, located at the foul pole along the third base line axis, is used to store field maintenance equipment.

In 1942, the field consisted of the Levee along the Lycoming Creek, a two-storey concrete block building along West Fourth Avenue, and the playing field. (See Figures 2 and 3) The Levee was completed by the U. S. Army Corps of Engineers (Corps) in 1942, just before Carl Edwin Stotz received permission from both the Corps and the Williamsport City Council to use the location. The Levee provided a natural grandstand with seating capacity for several thousand spectators. The lower level of the concrete block building was used by the Little League teams to store equipment and the upper level had public restrooms for visitors to the Max M. Brown Park. The playing field included; the backstop, a ball diamond with 60-foot base paths, pitcher's mound, and home plate/batter's box. When Carl E. Stotz first chose the location, it was adjacent to a set of cement steps leading down into the park area from West Fourth Street. A pair of two-storey banked cement block buildings containing public restrooms flanked the steps. A 1938 photo shows the experimental playing field oriented toward the southwest with the home plate backing up to the cement block buildings (See Figure 2). When Stotz laid out the 1942 field, he changed the orientation of the field toward the southeast. Thus, the left side of the outfield was the location where Carl E. Stotz experimented in 1938 with the dimensions for a little league diamond.

The following year, the wooden home run fence was constructed from foul pole to foul pole. It was made of ordinary pine planks at a height of 3.5 feet and spanning a length of 270 feet, the dimensions from home plate to the outfield fence are 160-feet along the first base line and 185-feet along the third base line. It was constructed with help from the County of Lycoming. Sponsor advertisements hang on the outfield (home run) fence, which are annually re-established. A 20-foot steel flagpole with the date inscribed "1943" was installed just outside the home run fence at its farthest point from home plate. The original wood scoreboard with hooks for manually hanging metal numbers was erected in 1943. The scorekeeper's shed was constructed adjacent to the backstop and included; a writing table, a sound system that included a record turntable, a microphone, and an amplifier. In 1948, the scorekeeper's shed was relocated to a location adjacent and slightly west of the field house (see Photograph no. 18). By 1945, electric cabling was laid underground to the centerfield scoreboard so that light bulbs could be installed to signal balls/strikes/outs and support a new sound system. Both the light bulbs and sound speakers were controlled from the scorekeeper's shed, which is located next to the backstop. Due to its deteriorated condition, the wood scoreboard was replaced by a metal scoreboard in 1993.

In 1945, metal bleachers were installed along the first baseline. They were expanded and extended along the first base line in the early 1950s, but scaled back in size following the departure of the World Series tournament in late 1958. Along the third base line, wood and metal-framed benches were also installed. From that point to the left field foul

United States Department of the Interior National Park Service / National Register of Historic Places Registration Form

Original Little League Field

Name of Property

Lycoming County, PA

County and State

pole, wood bleachers were also originally constructed using scrap materials from the neighboring Bowman Field baseball park. These recycled wood bleachers were simply moved across Memorial Park from Bowman Field to the new Original Little League Field. For World Series events, additional wooden bleachers were erected along the first base and third base lines from the dugout all the way into right and left field, respectfully. After the World Series was concluded, the temporary wooden bleachers were removed. In 1948, when the field house was constructed, the bleachers along the third base line were removed. Broad concrete steps were included as part of the field house construction, running down from the sidewalk along West Fourth Street. The steps extended between the field house and third base, and during the playing season the park benches provided seating (see Photograph no. 14). A wooden canopy covered the area until the World Series moved from the field in 1958.

In 1945, in order to enhance the feeling of professional baseball, home and visiting team dugouts with concrete floors and internal drainage were constructed slightly below field level ("sunken") to allow fans who are seated behind the dugouts an unobstructed view of the playing field. An 8-foot high, metal chain link fence was installed from the backstop to the respective dugouts (protecting fans from foul balls). The fence also defined the batter's cage. In 1946, the left and right field sideline fences (approximately 3.5 feet high) were extended from dugouts to the home run fence, thus enclosing the field. In the mid-1970s, a permanent protective fence was installed between the dugouts and the playing field for added safety of players from foul balls.

In 1948-1949, a permanent field house, which housed a press box, office, equipment rooms, and bathrooms were constructed behind the home plate. The concession stand was the last building added to the field (see Photograph no. 17). It was constructed in 1951 to the west of the first base line. Food and beverages were sold at the stand, which was one of the means to help offset the costs of hosting a World Series tournament. Between 1947 and 1951, a make-shift tent had been erected during the annual tournament to serve food and beverages. Permission to use a space adjacent to the field for such a purpose, was granted during a meeting between the Max M. Brown family and Carl E. Stotz in 1946.

Resource Inventory

- Williamsport Flood Protection levee (c. 1942) within the nominated boundary. One contributing structure.
 Used by spectators as outfield stadium seating, the levee exists today as it did in the period of significance.
 (Photograph nos. 5 and 9)
- Little League playing field (1942). One contributing structure. Material for home plate and the batter's box is a sand-loam mixture; the rest of the bases path is clay. The same materials mix is present today. (Photograph nos. 1 and 2)
- Storage bunker (c. 1942). One contributing building. Originally a two-storey cement block building banked along the sidewalk on West Fourth Avenue. In the 1960s, the top storey containing public restrooms was removed.
- Home run outfield fence (1943). One contributing structure. Constructed of pine slats, paint and materials have been refreshed over time. (Photograph nos. 6, 7, 8, and 9)
- Scorekeeper's shed (1943). One contributing structure. A 7x15 foot plank wood building with an opening in the upper half of the long wall of the building. (Photograph nos. 18 and 19)
- Dugouts (1945). Two contributing structures. Reinforced concrete. In the mid-1970s, a permanent protective
 fence was installed between the dugout and the playing field for added safety of players from foul balls. The
 fence is an uncounted landscape feature. (Photograph nos. 10 and 15)
- Bleachers (1945/1946). Two contributing structures. (Photograph nos. 3, 10, and 11)

United States Department of the Interior National Park Service / National Register of Historic Places Registration Form

Original Little League Field

Name of Property

Lycoming County, PA
County and State

- Field house. (1948-1949). One contributing building. Two and a half storey, banked, cement block building with a Perma-Stone veneer finish and a flat-topped hipped roof with a decorative lattice railing along the ridge. The entry elevation along West Fourth Avenue has a center door with a simple Colonial Revival surround, flanked by two small metal six-light casement windows; shallow cement steps lead to the entry. A sloped cement sidewalk on the west side of the building and tiered cement steps on the east side of the building lead down to the playing field. A second storey cement slab balcony extends across the rear width of the building. (Photograph nos. 1 and 2)
- Concession stand (1951). One contributing structure. 16 foot x 28 foot wood and concrete block building was constructed to the west of the first base line. (Photograph no. 17)
- Batting Cage (1970). One noncontributing structure. Metal poles and nylon netting. (Photograph no. 13)
- Scoreboard (1993). Uncounted landscape feature. Metal. Replaced the original deteriorated wooden scoreboard and is placed in the same location. (Photograph no. 5)
- Fencing (1945, 1993). Uncounted landscape features. The metal chain link fencing enclosing the field and forming the protective screen for the dugouts are considered uncounted landscape features.
- Flagpole (1943). Uncounted landscape feature. Steel, twenty feet height; inscribed with the date 1943. (Photograph nos. 8 and 9)

Integrity

Original Little League Field retains all seven aspects of integrity. All features within the nominated area date to the period of significance (1942 to1958). Some of the contributing resources such as the bleachers have been repaired or replaced with safer, more maintainable material; some of the bleachers no longer extant were temporary structures only used during the World Series. There has been no alteration to the playing field or field house. These two resources appear today as they did when constructed by Stotz and his volunteers seven decades ago. Modifications to the Little League complex have been minor and do not affect any of the aspects of integrity.

The <u>location</u> remains the same as the date it was first constructed in 1942. Except for the addition of a Minor League baseball field and T-Ball field to the west and east of the nominated site, respectively, the <u>setting</u> is identical—preserved in large measure, due to the long term lease arrangement with the City of Williamsport—it still remains a designated part of the City's Max M. Brown Memorial Park. The "blue collar-working class" neighborhood that is located northeast of the park remains largely unchanged over the past seven decades.

The <u>design</u> of the field in terms of dimensions and layout are true to the original construction over 72 years ago—field house, scorekeeper's shed, dugouts are all original. The fence from the backstop to the outfield along both base paths has been brought closer to the playing field in order to better protect players and fans from line-drive foul balls.

<u>Materials</u> for the field, such as the sandy loam clay soil mixture for the pitcher's mound and the batter's box, continue to reflect the mixture first used over seven decades ago. Alterations to the original structures primarily include the normal maintenance and repair of sections of the wooden fence, scoreboard, bleachers, and batting cage netting.

<u>Workmanship</u> of the site reflects the attention to historic preservation. Given its setting in Max Brown Memorial Park, Original Little League Field offers the same <u>feeling</u> today to fans and players alike as when it was first constructed. Original Little League Field retains integrity of <u>association</u>. Today, the field is used by the "Original League" and supports baseball games for youth in the same manner as when the first pitch was thrown in the summer of 1942. The elements of the site are integrally related to, and associated with, each other. Together, these elements continue to reflect the creation and construction of the facility known in 1942 as Original Little League Field.

United States Department of the Interior National Park Service / National Register of Historic Places Registration Form

National Park Service / National Register of Historic Places Reg	gistration I
Original Little League Field	
Name of Property	

Lycoming County, PA
County and State

8. Stat	ement of Significance	
(Mark "x	rable National Register Criteria " in one or more boxes for the criteria qualifying the property onal Register listing.)	Areas of Significance (Enter categories from instructions.)
X A	Property is associated with events that have made a significant contribution to the broad patterns of our history.	Entertainment/Recreation
В	Property is associated with the lives of persons significant in our past.	
С	Property embodies the distinctive characteristics of a type, period, or method of construction or represents the work of a master, or possesses high	Davied of Significance
artistic values, or represents a significant and distinguishable entity whose components lack individual distinction.	Period of Significance 1942 – 1958	
D	Property has yielded, or is likely to yield, information important in prehistory or history.	Significant Dates N/A
	a Considerations " in all the boxes that apply.)	
Prope	ty is:	Significant Person
A	Owned by a religious institution or used for religious purposes.	(Complete only if Criterion B is marked above.) N/A
В	removed from its original location.	
c	a birthplace or grave.	Cultural Affiliation
D	a cemetery.	N/A
E	a reconstructed building, object, or structure.	
F	a commemorative property.	Architect/Builder Stotz, Carl E.
G	less than 50 years old or achieving significance within the past 50 years.	McCloskey, William F. "Mac"

United States Department of the Interior National Park Service / National Register of Historic Places Registration Form

Original Little League Field

Name of Property

Lycoming County, PA
County and State

Period of Significance

The period of significance begins in 1942 when Carl E. Stotz constructed the first Little League baseball field at this location. The period of significance ends in 1958 when the Little League World Series, which was held every August at this site, moved to a larger venue (Lamade Stadium) in the Borough of South Williamsport.

Statement of Significance Summary Paragraph (Provide a summary paragraph that includes level of significance and applicable criteria.)

Original Little League Field is nationally significant under Criterion A in the area of Recreation/Entertainment for association with the creation and early development of Little League baseball. At this location during the summer of 1938, the official dimensions of the Little League playing field were determined. From 1939 through 1941, Carl E. Stotz moved his little league teams from one vacant and available lot to another—always in the vicinity of the nominated site. In 1942, Original Little League Field was established and became home to this 9-12 year old baseball for boys organization. Upon this field, the first National Little League Tournament (1947) was held, as well as, the first Little League World Series (1950). Through 1958, Original Little League Field continued to serve as the official playing field for the Little League World Series.

Little League owed its survival to its guiding philosophy of inclusion and its ability to embrace change. It owed its success to its ability to merge a popular sport with structured rules that fostered a sense of responsibility and fair play. At one time, Little League was described as one of the "greatest remedies for juvenile delinquency ever discovered." At its core, Little League was about helping young boys to learn how to play the game of baseball. But, in a much broader sense, Little League was also about building relationships. Perhaps Stotz said it best when he proclaimed that Little League "makes dads of fathers." By 1958, the end of the Period of Significance, Little League had grown from one league with three Williamsport teams to nearly 5,000 leagues around the globe, and the Little League World Series had become an important youth sports event receiving international coverage and attention.

Narrative Statement of Significance (Provide at least one paragraph for each area of significance.)

Creation of Little League

Little League and Original Little League Field is the fulfillment of a vision born in the mind of Carl E. Stotz, the founder of Little League baseball. During a game of pitch and catch with his two young nephews in mid-summer 1938, Stotz tripped over a lilac bush in his back yard causing him to recollect a commitment he had made to himself during his youth—to "create a baseball team for boys, complete with uniforms and equipment... (and)...play on a real field." At the age of 28, Stotz renewed that commitment with a promise to his nephews to make his dream, his vision a reality. The professional Baseball Team—the Williamsport Greys—had clearly created a culture for the sport within and around the city. Youngsters too poor to purchase a ticket to enter Bowman Field to see the Williamsport Grays play, would peer through knot holes in the outfield fence. The passion of these youngsters for baseball was insatiable. Stotz simply wanted to build upon the local baseball appetite and provide an opportunity for young boys to learn, play, and enjoy the sport we call the "national pastime."

His nephews recruited neighborhood boys to become part of a ball team, which Stotz then took to an area in nearby Max M. Brown Memorial Park—the site that later became Original Little League Field. At that location, Stotz placed newspapers, folded into the shape of bases, and experimented with the size and scale of a field suitable for boys. He found that a 60-foot base path gave an equal opportunity for a batter to safely reach first base as it offered an infielder to throw the runner out. Other dimensions, such as the distance from home plate to the rubber on the pitcher's mound, were adjusted or scaled to meet the skill level and physical capabilities of 9 to 12 year old boys. Games were capped at

United States Department of the Interior National Park Service / National Register of Historic Places Registration Form

Original Little League Field

Name of Property

Lycoming County, PA

County and State

6 innings and other rules of play were established. Design of the field and support buildings and structures were conducted under the watchful eye of Carl E. Stotz with assistance primarily from Mac McCloskey, a member of the Founders Group – the first generation of Little League volunteers.

Stotz pursued an "all-volunteer" philosophy and was largely successful due to his tenacity and perseverance. From 1938 to late spring 1939, Stotz visited 56 Williamsport-area companies seeking sponsors for this boys' baseball program with negative results. Pushing forward, he was able to finally secure the support of three companies who sponsored three teams: Lycoming Dairy, Lundy Lumber, and Jumbo Pretzel. Clothed in uniforms bearing the sponsoring company's name, the young boys commenced play on "6 June 1939 and Little League baseball was born."

It should be noted that Little League was not the first youth baseball organization. The Khoury Youth Baseball League in Ohio, for instance, got its start ca. 1932. Other youth leagues included local Sunday school leagues and Industrial leagues scattered throughout the country. These were separate and distinct entities with no discernible unifying set of rules and organization. None had the significant national and international impact that Little League, and the game established at Original Little League Field had.

Carl E. Stotz first approached Williamsport City Council in 1938 seeking permission to construct a baseball field in the southern section of Max M. Brown Memorial Park, but was turned down since some of the site was being used as a mobilization location for the new flood protection levee being constructed along Lycoming Creek. Between 1939 and 1941, Stotz's Little League teams rotated or moved from one vacant lot to another in the neighboring community. These were transient sites that worked for a season, but were not suitable for the long-run. In late 1941, Stotz was informed of the need to vacate their current field – a site owned by Lycoming Engine's manufacturing plant which was expanding the plant as a ramp up to WWII. Again, Stotz revisited the southern section of Max M. Brown Memorial Park since the flood protection levee had been recently completed. "The generally flat plot (he) had in mind lay about six feet below (the level of) West Fourth Street, the City's main east-west highway. It was nestled between the street and the 20-foot high dike to the south...the site being more desirable than the one we were being forced to vacate....It was a site surrounded by stately maples and American elm trees." A few of these trees still remain today.

In early 1942, the land for Original Little League Field was made available to Carl E. Stotz by a vote from the Williamsport City Council. Nine years later (1951), City Council adopted Ordinance 2290 which added Article 913 to the Codified Ordinance of the City. This Article provided "exclusive use of the field for play and tournaments by Original Little League, Inc." thus rendering the site as the permanent home of the Original Little League. The property for the nominated site continues to be under the ownership of the City of Williamsport. The Williamsport Flood Protection Levee is owned by the City of Williamsport. The Corps constructed the levee as part of the recently constructed Lycoming Creek tie-back area of the new West Branch Susquehanna River levee system in early 1942.

Built during WW II and a half decade beyond, materials used for construction of the Original Little League Field were scarce and volunteer labor was the guiding principle; improvements were made during the autumn or "off season" following each summer. Jacob Lehn, a parent of one of the players, built a portable electronic scoreboard. Bob Stout, a Williamsport Technical Institute student, set up an amplifier system. Volunteers built the field house, dugouts, and seating. William F. "Mac" McCloskey, a personal friend of Stotz, was instrumental in designing the playing field and developing the rules of Little League with Carl Stotz. He was scorekeeper and announcer for more than twenty-seven years, and he built the remote controlled baseball scoreboard for the field (see Figure 1).

Beyond the challenge of finding and developing a baseball field suitable for Little League, the next overwhelming problem to solve was the need to scale or downsize all baseball equipment (except the baseball, itself) to meet the physical attributes of young boys. Since Little League was developed as a "neighborhood experience," it was only

United States Department of the Interior National Park Service / National Register of Historic Places Registration Form

Original Little League Field

Name of Property

Lycoming County, PA

County and State

natural that residential boundaries for each league were established predicated upon the location of the neighborhood school. Little League also established requirements for age eligibility (9-12), team size, even the name—Little League, the phrase being coined as early as 1940.

Growth of Little League

Stotz and McCloskey created scaled detailed drawings of the playing field which, in turn, became the "blueprint" for the thousands of Original Little League Fields built across America and in countries around the world. The field dimensions and design complemented the set of standardized rules and policies so that each little league was governed consistently. These two items—the field design and playing rules/policies—were the critical elements to the development of a national league organization. The Little League World Series provided the spectacle and publicity that attracted attention from the general public and media. (See Figures 9 and 10)

By 1946, Little League was beginning to receive international attention. Back in America, the *Williamsport Sun* reported that "leagues patterned after Stotz's brainchild are springing up." ² But it was the next year, 1947, that was labeled as the "Great Turning Point" for the game. Little League decided to hold a tournament in late August to determine a champion of all 17 leagues within Little League. (See Figure 4) Twelve leagues agreed to participate. Each league provided a team roster that included the locally selected all-stars from that league (or, alternatively, its league champion). Over 2,500 fans watched the Maynard Midget League win the first national tournament. At first, the tournament was documented in newsreels; in 1953 CBS aired the tournament in its first national broadcast. More than 12,000 fans attended the 1958 World Series games. The need to accommodate the growing number of teams, fans, and associated facilities for the World Series event motivated the relocation of the World Series, itself, in 1959 to a much larger expanse of land (50 plus acres) in the nearby Borough of South Williamsport.

Due to its rapid growth and the increasing national interest, Little League elected to incorporate and did so in late 1949. At its first meeting, the Little League Board elected Carl E. Stotz as Board President and Little League Commissioner. In 1955, the Board of Directors of Little League Inc. under its new Chairman, Peter McGovern, clashed with Stotz on a number of topics. Sadly, differences of philosophy became irreconcilable. Carl Stotz left the Little League Board. In an out-of-court settlement in 1956, Stotz and Little League Inc. agreed that:

- Little League Inc. Headquarters and the World Series Tournament would forever remain in Williamsport, PA.
- Carl E. Stotz would be recognized as Little League's founder.
- Volunteers (district delegates) at the local level would make, amend, and repeal playing rules for local leagues.

Modern Little League

When first conceived, Little League was intended strictly for young boys. Over the past 70 plus years, Little League has expanded in size and complexity, but has remained bed-rocked in the guiding principles Stotz established: character, courage, and loyalty. The success of Little League as an organization over the decades can be directly related to its

² The phrase "Original" entered the lexicon after 1943, in order to distinguish the first Little League from the growing number of leagues that were being chartered or franchised across the country. The name, Original Little League, was memorialized in the legal incorporation papers that were filed on the organization's behalf in 1949 in the state of New York. In 1958, the nominated property was renamed as Original League Field and later in 1974 renamed Carl E. Stotz Field. While the field has experienced three name changes, it has always been regarded as the "Birthplace of Little League." Little League is the only sports program in America granted a federal charter—Public Law 88-378. Signed by President Lyndon B. Johnson on July 16, 1964, Little League was granted a Congressional Charter of Federal Incorporation.

United States Department of the Interior National Park Service / National Register of Historic Places Registration Form

Original Little League Field

Name of Property

Lycoming County, PA

County and State

philosophy of inclusion. Beginning in 1974, girls could compete for a position on a boys little league team. An entire array of girls' soft ball leagues has been developed. A co-ed youngsters program – called Tee-Ball—was instituted in 1970 to teach the fundamentals of hitting and fielding. "Morning league" (ages 6-9) for skills development founded its roots in the mid-1940s. Beginning in 1961, junior league (ages 13-14), senior league (ages 15-16) and big league (ages 17-18) was added. In 1989, Little League also established its "challenger division" for physically and mentally challenged youngsters and today provides an athletic experience for more than 30,000 children. Sexual orientation, race, religion, economic status, family composition, etc. are deemed private and personal to the individual ball player; intolerance of these differences is considered unacceptable by Little League, Inc.

The most significant dimension of Little League is that it is the oldest youth sports organization to embrace all of the following distinguishing elements. Equally relevant is the central role that Little League has played and continues to have in the lives of families across the globe. For many of the multi-million youth players, their entire family is engaged in some capacity or another—either on the field of play or in a number of support roles. Baseball—the proverbial American Pastime—integrated into the lives of youngsters, continues to provide a gathering point where adults, children, values, work ethic, physical fitness, and competitive achievement are meshed together uniquely and very successfully.

- It's an all-volunteer-driven youth sports organization
- Around the world athletic leagues operate locally, but are governed by a standard set of rules and policies
- Local volunteers have a say in the running of the international organization by helping to establish and review rules
- Geographic boundaries for leagues were established to promote a level of competitive fairness
- Championed racial integration into youth baseball at a time when the nation was segregated and racially divided
- It's the largest youth athletic organization in the world today
- It maintains its fidelity to its core principles: character, courage, and loyalty

What made Original Little League Field such a special venue for watching ball games was the grassy-hill grand stand that bordered the right and center field fences. Offering a grassy seat to thousands of baseball fans, the levee slope at Original Little League Field was an important part of the Levee completed by the Corps in the 1942 timeframe. Much of the earth used in the construction of that Williamsport levee system was excavated from a mountain side in the Borough of South Williamsport. The terrain bowl created by this earth excavation activity in that Borough, in fact, had formed a natural building platform for the construction of the new, larger Little League Stadium.

Every August, the Original League hosts a local baseball tournament, named after Mac McCloskey, to enable Little League teams from throughout this region to experience the heritage and thrill of playing on the field where it all began. For the past several decades, the field has been maintained by the Original League board members who provide weekly, and sometimes daily, attention to the field complex.

In 2014, Little League has well over 7,000 chartered or franchised leagues spanning the globe. Through competitive post-season tournaments, the top sixteen teams—eight from the USA and eight from other countries—travel to South Williamsport in late August to play head-to-head six-inning games to determine an international champion, a U.S. champion, and a world champion. Little League World series is played at Howard Lamade Stadium and Volunteer Stadium in South Williamsport drawing a spectator crowd in excess of 150,000 each year and a world-wide viewing audience through the ESPN and ABC networks. (See Figures 16 and 17)

Comparisons

United States Department of the Interior
National Park Service / National Register of Historic Places Registration Form

Original Little League Field
Name of Property

Lycoming County, PA
County and State

Since there is no other Original Little League Field, comparisons are not possible. All Little League franchises conform to the Little League rules and all Little League playing fields, as well as equipment, and all countries conform to the Little League dimensions established at Original Little League Field. Support facilities may vary depending on the local league but the dimensions of the playing field are universal (see Figures 11 through 15).

9. Major Bibliographical References

Bibliography (Cite the books, articles, and other sources used in preparing this form.)

http://www.pennpilot.psu.edu accessed June 2, 2014.

- Aero Service Corporation. USDA Agricultural Adjustment Administration, Northeast Division. August 5, 1939, aqe-18-95.
- Keystone Aerial Surveys, Inc. USDA Agricultural Stabilization and Conservation Services. October 4, 1969, aqe-2kk-256.
- Pennsylvania Aerial Surveys, Inc. USDA Commodity Stabilization Service. May 9, 1959, age-7w-27.

Kelly, William, R. Interview with Gary Parks, Executive Director and Scott Sagar, Curator of Collections (both from the Lycoming County Historical Society), April 25, 2014. Notes in possession of the preparer.

Kelly, William R. Interview with Karen Stotz Myers (daughter of Little League founder, Carl E. Stotz), December 6, 2013. Notes in possession of preparer.

Kelly, William R. Interview with Bertram Haag (last surviving member and chairman of the Founders Group), May 20, 2014. Notes in possession of the preparer.

Lycoming County. Aerial photograph AQE-9F-13 taken August 2, 1951.

Stotz, Carl, as told to Kenneth D. Loss. *A Promise Kept, The Story of the Founding of Little League Baseball.* Jersey Shore, PA: Zebrowski Historical Services Publishing Company, 1992.

Van Auken, Lance and Robin Van Suken. *Play Ball! The Story of Little League Baseball*. University Park, Pennsylvania: The Pennsylvania State University Press, 2001.

Previous documentation on file (NPS):	Primary location of additional data:
preliminary determination of individual listing (36 CFR 67 h	
requested)	Other State agency
previously listed in the National Register	Federal agency
previously determined eligible by the National Register	Local government
designated a National Historic Landmark	University
recorded by Historic American Buildings Survey #	x Other
recorded by Historic American Engineering Record #	Little League Museum & Original League Name of repository: \(\text{vrchives}\), \(\text{Williamsport}\), \(\text{Pennsylvania}\)
recorded by Historic American Landscape Survey #	
Historic Resources Survey Number (if assigned): _N	NA

United States Department of the Interior National Park Service / National Register of Historic Places Registration Form

Original Little League Field

Name of Property

Lycoming County, PA
County and State

10. Geographical Data

Acreage of Property 1.1 acres

UTM References

Northing: Latitude: 41.240399
Easting: Longitude: -77.044300

Elevation: 520

Verbal Boundary Description (Describe the boundaries of the property.)

The boundary is delineated on the enclosed boundary map drawn to scale of 1inch = 35 feet.

Boundary Justification (Explain why the boundaries were selected.)

The boundary includes all land and buildings/features historically associated with Original Little League Field. The north face of the Williamsport Flood Protection Levee within the nominated boundary was historically used as a grandstand for spectators.

11. Form Prepared By			
name/title	William R. Kelly		
organization	County of Lycoming	date	
street & number	48 West Third Street	telephone <u>570-320-2130</u>	
city or town	Williamsport	state PA zip code 17701	
e-mail	bkelly@lyco.org		

Additional Documentation

Submit the following items with the completed form:

Maps: A USGS map (7.5 or 15 minute series) indicating the property's location.

A **Sketch map** for historic districts and properties having large acreage or numerous resources. Key all photographs to this map.

- Continuation Sheets
- Additional items: (Check with the SHPO or FPO for any additional items.)

United States Department of the Interior National Park Service / National Register of Historic Places Registration Form

Original Little League Field Lycoming County, PA County and State

Name of Property

Photographs:

Submit clear and descriptive photographs. The size of each image must be 1600x1200 pixels at 300 ppi (pixels per inch) or larger. Key all photographs to the sketch map.

Name of Property: Original Little League Field

City or Vicinity: Williamsport

County: Lycoming County State: Pennsylvania

Photographer: William Kelly and Bonnie Wilkinson Mark

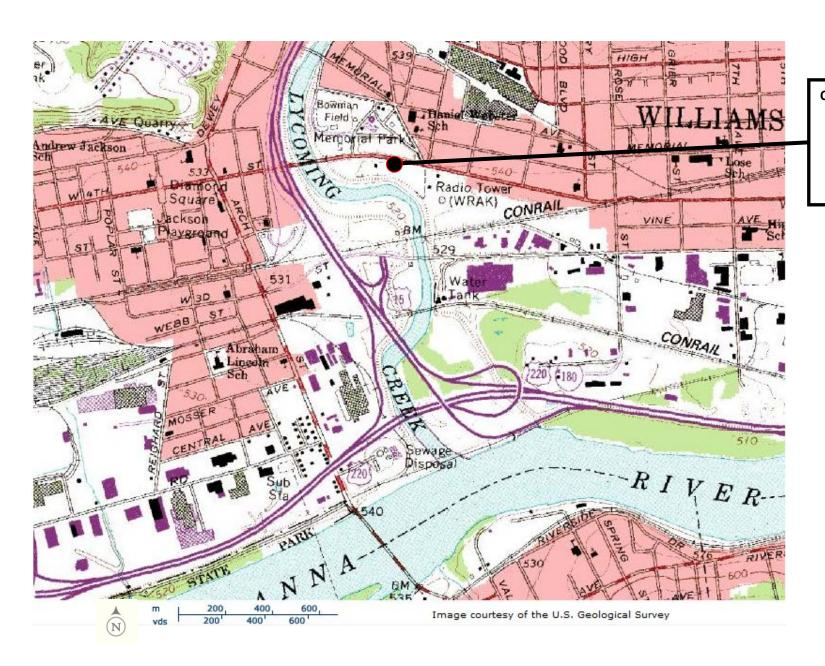
Date Photographed: November 2013 and May 2014

Description of Photograph(s) and number:

- 1. Looking at the south elevation of the Field House
- 2. Looking north from levee to south elevation of the Field House
- Looking north towards the first base dugout
- 4. Looking east towards outfield
- 5. From bleachers looking east towards the levee
- 6. From levee at right field looking northeast towards left field
- 7. From the levee looking northeast
- 8. From the levee looking northeast
- 9. Outfield looking southwest
- 10. From left field looking west towards right field. Bleachers are behind first base.
- 11. From levee looking northwest.
- 12. First base line bleachers looking south
- 13. Pitching and batting cages
- 14. Third base line benches
- 15. Visitor's dugout along third base line
- 16. From first line bleachers looking northeast towards visitor's dugout and third base line.
- 17. Concession stand
- 18. Scorekeeper's shed
- 19. Interior of scorekeepers shed
- 20. Signage
- 21. Interior of the top floor of the Field House

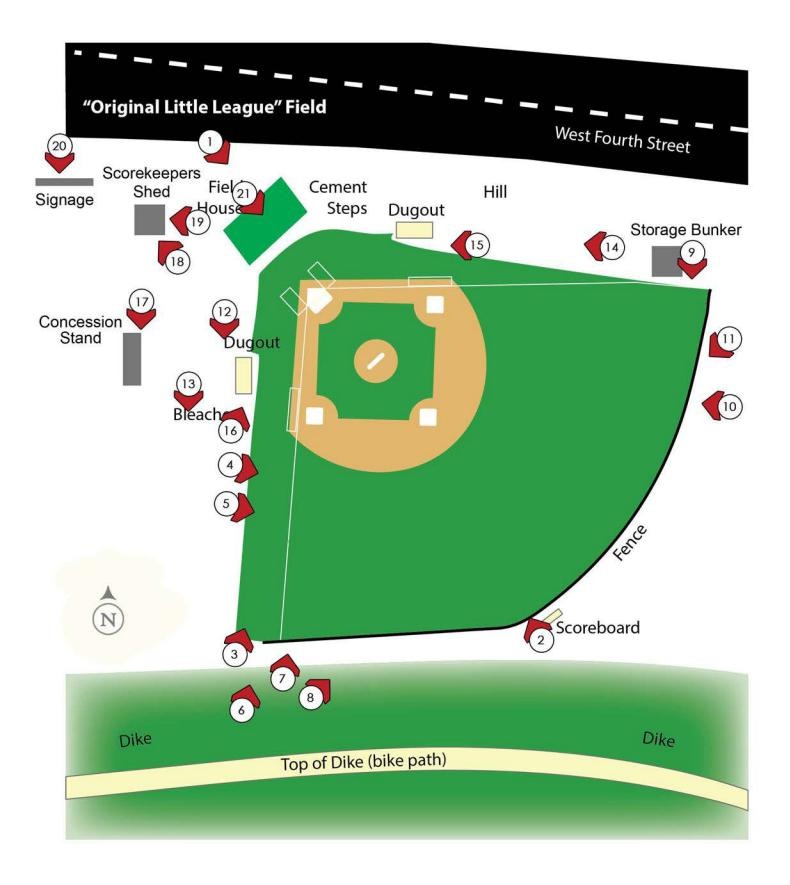
Paperwork Reduction Act Statement: This information is being collected for applications to the National Register of Historic Places to nominate properties for listing or determine eligibility for listing, to list properties, and to amend existing listings. Response to this required to obtain a benefit in accordance with the National Historic Preservation Act, as amended (16 U.S.C.460 et seq.).

Estimated Burden Statement: Public reporting burden for this form is estimated to average 18 hours per response including time for reviewing instructions, gathering and maintaining data, and completing and reviewing the form. Direct comments regarding this burden estimate or any aspect of this form to the Office of Planning and Performance Management. U.S. Dept. of the Interior, 1849 C. Street, NW, Washington, DC.



Original Little League Field Williamsport Lycoming County

Lat: 41.240400 Long: -77.044252 Original Little League Field 1695 West Fourth Street Williamsport Lycoming County, Pennsylvania



NPS Form 10-900-a (Rev. 8/2002) OMB No. 1024-0018

United States Department of the Interior National Park Service

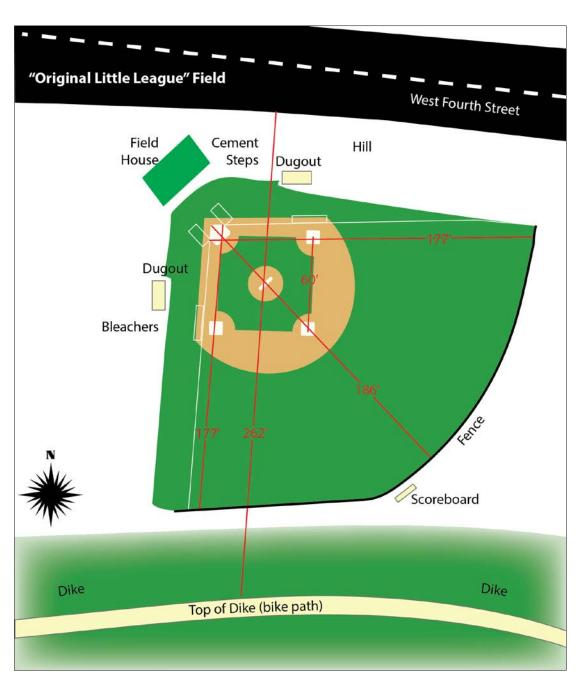
National Register of Historic Places Continuation Sheet

Section number <u>Additional documentation</u>

Original Little League Field Williamsport Lycoming County, PA

Page ____1

(Expires 5-31-2012)



Map 1 - Sketch Map, NTS.

OMB No. 1024-0018

(Expires 5-31-2012)

Page

United States Department of the Interior National Park Service

National Register of Historic Places Continuation Sheet

Section number Additional documentation

Original Little League Field Williamsport Lycoming County, PA

W4TH ST Field House West Fourth Street Cement Steps Dugout Storage Bunker Concession Stand Pavilion Wooden Outfield Fence Nominated Area Score Board **Batting Cage** Lycoming Creek Flood Protection Levee Original Little League Field
(Known today as Carl E. Stotz Field) Birthplace of Little League & Little League World Series 1 inch = 50 feet Williamsport, PA

Map 2 - Features of Original Little League Field, 2014, Lycoming County Planning and Community Development Department

OMB No. 1024-0018

United States Department of the Interior National Park Service

National Register of Historic Places Continuation Sheet

Section number Additional documentation

(Expires 5-31-2012)

Original Little League Field Williamsport Lycoming County, PA

Page 3



Map 3 - Existing Aerial, 2014, Lycoming County Planning and Community Development Department

OMB No. 1024-0018

United States Department of the Interior National Park Service

National Register of Historic Places Continuation Sheet

Section number <u>Additional documentation</u>

Original Little League Field Williamsport Lycoming County, PA

Page 4

(Expires 5-31-2012)



Map 4- 1939 aerial, www.pennpilot.psu.edu

– Site

- Site of Original Little League Field

OMB No. 1024-0018

United States Department of the Interior National Park Service


National Register of Historic Places Continuation Sheet

Section number <u>Additional documentation</u>

Original Little League Field Williamsport Lycoming County, PA

Page _____5

(Expires 5-31-2012)



Map 5 - 1951 aerial, Lycoming County

Site of Original Little League Field

OMB No. 1024-0018

United States Department of the Interior National Park Service

National Register of Historic Places Continuation Sheet

Section number <u>Additional documentation</u>

Original Little League Field Williamsport

Lycoming County, PA

Page _____6

(Expires 5-31-2012)



Map 6 - 1959 Aerial, www.pennpilot.psu.edu

- Site of Original Little League Field

OMB No. 1024-0018

United States Department of the Interior National Park Service

National Register of Historic Places Continuation Sheet

Section number <u>Additional documentation</u>

(Expires 5-31-2012)

Original Little League Field Williamsport Lycoming County, PA

Page _____7___



Map 7 - 1969 Aerial, <u>www.pennpilot.psu.edu</u>

Site of Original Little League Field

OMB No. 1024-0018

(Expires 5-31-2012)

United States Department of the Interior National Park Service

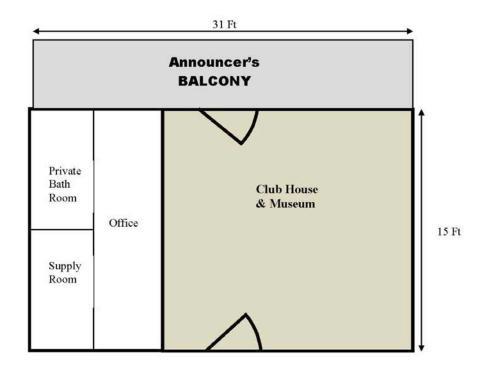
Williamsport Lycoming County, PA

Original Little League Field

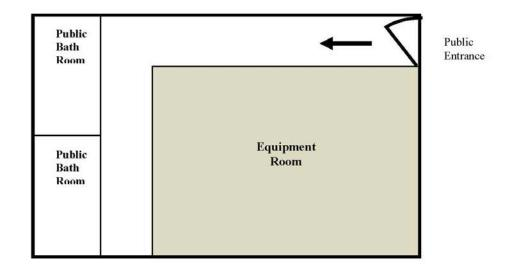
National Register of Historic Places Continuation Sheet

Section number Additional documentation

Page _____8



Top Floor (above) and Bottom Floor (below)



Floor plan 1 - Top and bottom sketch floor plans of Original League Building, NTS

National Park Service

NPS Form 10-900-a (Rev. 8/2002) OMB No. 1024-0018

United States Department of the Interior National Park Service

Original Little League Field Williamsport Lycoming County, PA

(Expires 5-31-2012)

National Register of Historic Places Continuation Sheet

Section number Additional documentation Page 9

Timeline

- 1938 Original Little League Field dimensions established at nominated site location
- 1939 First Little League game played—League has 3 teams: Lycoming Dairy, Lundy Lumber, Jumbo Pretzel
- 1940 Second League Formed
- 1942 First permanent field established for Little League baseball—Original Little League Field constructed
- 1946 Little League expands to 12 leagues—all in Pennsylvania
- 1947 First National Tournament played—New Jersey league is first league external to PA
- 1948 Little League expands to 94 leagues Saturday Evening Post and News Reel featured Original Little League Field and Little League baseball to the American public
- 1949 Little League expands to 307 leagues across the USA—Little League incorporated in the State of New York
- 1951 Little League expands to 776 leagues—Canada forms first non-USA league
- 1952 First non-US team (Montreal, Canada) participated in the World Series tournament
- 1953 Little League World Series (LLWS) is televised
- 1954 Little League expands to 3,300 leagues
- 1955 Lawsuit filed between Carl Stotz and Little League Incorporated (out of court settlement required Little League to remain forever in Williamsport)
- 1955 Cy Young visits LLWS—Little League played in all 48 states
- 1956 Stotz and Little League Inc. part ways Little League expands to more than 4,000 leagues
- 1957 First non-US team to win the LL World Series (Monterrey, Mexico)
- 1958 Monterrey Mexico wins consecutive LLWS last Little League World Series played on Original Little League Field—event moved to new stadium in Borough of South Williamsport for 1959 and onward
- 1974 The Nominated Site is dedicated and renamed as Carl E. Stotz Field

United States Department of the Interior

National Park Service

NPS Form 10-900-a (Rev. 8/2002) OMB No. 1024-0018

United States Department of the Interior National Park Service

National Register of Historic Places Continuation Sheet

Original Little League Field Williamsport

(Expires 5-31-2012)

Lycoming County, PA

Section number Additional documentation 10 Page

World Series Games Played on Original Little League Field

1947 - USA--Maynard Midgets--- Williamsport, Pa.*

1948 - USA-- Lock Haven, Pa.*

1949 - USA-- Hammonton, N.J.*

1950 – USA-- National (Houston, Texas)

1951 - USA-- Stamford, Conn.

1952 - USA-- National (Norwalk, Conn.)

1953 - USA-- Southside (Birmingham, Ala.)

1954 – USA-- National (Schenectady, N.Y.)

1955 – USA-- Morrisville, Pa.

1956 – USA-- Roswell Lions Hondo (Roswell, N.M.)

1957 - Mexico-- Monterrey, Mexico

1958 - Mexico-- Monterrey, Mexico

OMB No. 1024-0018

United States Department of the Interior National Park Service

National Register of Historic Places Continuation Sheet

Section number Additional documentation

Original Little League Fiel
Williamsport
Lycoming County PA

Page _____11

(Expires 5-31-2012)

The Men Who Built the Original Little League Field



Figure 1 - The photo above shows Original Little League personnel in 1947, the year of the first National Tournament. Back row—2nd from left is Carl E. Stotz. Kneeling—4th from left is Bert Haag. 1947, Karen Stotz Myers, *Little League Baseball and Softball*.

OMB No. 1024-0018

(Expires 5-31-2012)

Original Little League Field

Lycoming County, PA

Williamsport

United States Department of the Interior National Park Service

National Register of Historic Places Continuation Sheet

Section number <u>Additional documentation</u>

Page

The Early Years—1938



Figure 2- Location where Carl Stotz experimented with the dimensions for the little league he wanted to create. September 4, 1938, *Lycoming County Historical Society*.

OMB No. 1024-0018

United States Department of the Interior National Park Service

National Register of Historic Places Continuation Sheet

Section number Additional documentation

Original Little League Field Williamsport Lycoming County, PA

Page 13

(Expires 5-31-2012)

The Early Years—1943




Figure 3 - The above photo depicts the original facility constructed by Stotz and his Original Little League members'. The backstop was replaced about six years later with a two-story field house, but the scorekeeper's shed was part of the landscape for the remainder of that decade. The scorekeeper used a specially designed control box to remotely signal balls, strikes and outs. The scorekeeper's shed is still preserved on the grounds of the Original Little League Field. The City required that the shed be dismantled and stored after each baseball season. See Photograph 18. Circa 1943, *Little League Baseball and Softball*.

National Park Service

NPS Form 10-900-a (Rev. 8/2002) OMB No. 1024-0018

United States Department of the Interior National Park Service

National Register of Historic Places Continuation Sheet

Section number Additional documentation

Original Little League Field Williamsport Lycoming County, PA

Page 14

(Expires 5-31-2012)

Original Little League Field—the First National Tournament - 1947




Figure 4 - Original Little League Field hosted its first National Tournament in August 1947. Evident in the above photo is the backstop, scorekeepers shed, sunken dugouts, stands, playing field, "homerun" fence and flagpole. 1947, Putsee Vannucci, *Little League Baseball and Softball*.

OMB No. 1024-0018

United States Department of the Interior
National Park Service

National Register of Historic Places Continuation Sheet

Section number <u>Additional documentation</u>

Original Little League Field Williamsport Lycoming County, PA

Page _____15

(Expires 5-31-2012)

Original Little League's New Field House in 1949




Figure 5 – New Field House, 1949, Little League Baseball and Softball.

OMB No. 1024-0018

United States Department of the Interior National Park Service

National Register of Historic Places Continuation Sheet

Section number Additional documentation

Original Little League Field Williamsport Lycoming County, PA

Page 16

(Expires 5-31-2012)

Original Little League Field— World Series Game from the early 1950s




Figure 6 - The playing field viewed from right center field (looking northwest) showing a World Series game in progress. Note the large flagpole that was installed in 1943. August 1951, *Lycoming County Historical Society*

OMB No. 1024-0018

Original Little League Field Williamsport

Lycoming County, PA

United States Department of the Interior National Park Service

National Register of Historic Places Continuation Sheet

Section number Additional documentation

Page _____17___

(Expires 5-31-2012)



Figure 7 – This image depicts a better perspective regarding how extensively the levee was used during the World Series by Little League fans. Circa 1954, http://www.littleleague.org/learn/museum/pop/2012/pop12lloriginalfield.htm

OMB No. 1024-0018

United States Department of the Interior
National Park Service

Original Little League Field
Williamsport
Lycoming County, PA

National Register of Historic Places Continuation Sheet

Section number Additional documentation

Page _____18

(Expires 5-31-2012)



Figure 8 – View from the Levee towards home plate. The U.S. Army Corps of Engineers flood protection levee had a large impact during the World Series event. August, 1955, *Lycoming County Historical Society*.

OMB No. 1024-0018

(Expires 5-31-2012)

Original Little League Field

Lycoming County, PA

Williamsport

United States Department of the Interior National Park Service

National Register of Historic Places Continuation Sheet

Section number <u>Additional documentation</u>

Page

Entrance Parade in mid 1950s




Figure 9 - The entrance parade at the beginning of the World Series. Circa 1957, *Putsee Vannucci*, and the *Little League Baseball and Softball*.

OMB No. 1024-0018

United States Department of the Interior National Park Service

National Register of Historic Places Continuation Sheet

Section number <u>Additional documentation</u>

Original Little League Field Williamsport Lycoming County, PA

Page 20

(Expires 5-31-2012)

The Entrance Ceremony



Figure 10 – 1952, Lycoming County Historical Society

National Park Service NPS Form 10-900-a (Rev. 8/2002)

OMB No. 1024-0018

United States Department of the InteriorNational Park Service

National Register of Historic Places Continuation Sheet

Section number Additional documentation

Original Little League Field Williamsport Lycoming County, PA

Page 21

(Expires 5-31-2012)

Typical Neighborhood Little League Field



Figure 11 - The grass roots of Little League are found in the thousands of small neighborhood fields such as the Loyalsock (c. 1978), Pennsylvania Field—while the playing site, itself, may have moved within a community, these leagues often have legacies dating 50 to 60 years. May 2014, *William Kelly*



Figure 12 - The Loyalsock Field, May 2014, William Kelly

National Park Service NPS Form 10-900-a (Rev. 8/2002

NPS Form 10-900-a (Rev. 8/2002) OMB No. 1024-0018

United States Department of the InteriorNational Park Service

National Register of Historic Places Continuation Sheet

Section number Additional documentation

Original Little League Field Williamsport Lycoming County, PA

Page 22

(Expires 5-31-2012)

Little League Regional Championship Fields



Figure 13 – Regional Championships are played at 16 different facilities around the globe. This field is the Leon J. Breen Field in Bristol CT, site of the Eastern Regional Championships. May 2014, *Little League Baseball and Softball*.



Figure 14 - Warner Robbins, Georgia Field, site of the Southeast Regional Championships, May 2014, *Little League Baseball and Softball*

National Park Service

NPS Form 10-900-a (Rev. 8/2002) OMB No. 1024-0018

United States Department of the InteriorNational Park Service

National Register of Historic Places Continuation Sheet

Section number <u>Additional documentation</u>

Original Little League Field Williamsport Lycoming County, PA

Page	23

(Expires 5-31-2012)

International Regional Field



Figure 15 - Edward J. Piszek Stadium, Kutno, Poland, site of the European Regional Championships. May 2014, *Little League Baseball and Softball*.

National Park Service NPS Form 10-900-a (Rev. 8/2002)

OMB No. 1024-0018

United States Department of the Interior National Park Service

National Register of Historic Places Continuation Sheet

Section number Additional documentation

Original Little League Field Williamsport Lycoming County, PA

Page 24

(Expires 5-31-2012)

World Series Venue—South Williamsport



Figure 16 - Howard J Lamade Stadium opened in 1959. Over 414,000 fans visited the Little League World Series in 2012, August 2012, https://www.penetron.com/news-media/media-releases/view/Durability-of-Concrete




Figure 17 - Adjacent to Lamade Stadium in South Williamsport is Volunteer Stadium (above) which was opened in 2001 to accommodate the expanded 16-team World Series format. The Stadium seats about 5,000 fans. http://en.wikipedia.org/wiki/Little League Volunteer Stadium












































National Register of Historic Places Memo to File

Correspondence

The Correspondence consists of communications from (and possibly to) the nominating authority, notes from the staff of the National Register of Historic Places, and/or other material the National Register of Historic Places received associated with the property.

Correspondence may also include information from other sources, drafts of the nomination, letters of support or objection, memorandums, and ephemera which document the efforts to recognize the property.

UNITED STATES DEPARTMENT OF THE INTERIOR NATIONAL PARK SERVICE

NATIONAL REGISTER OF HISTORIC PLACES EVALUATION/RETURN SHEET

REQUESTED ACTION: NOMINATION
PROPERTY Original Little League Field NAME:
MULTIPLE . NAME:
STATE & COUNTY: PENNSYLVANIA, Lycoming
DATE RECEIVED: 10/17/14 DATE OF PENDING LIST: 11/12/14 DATE OF 16TH DAY: 11/28/14 DATE OF 45TH DAY: 12/03/14 DATE OF WEEKLY LIST:
REFERENCE NUMBER: 14000996
REASONS FOR REVIEW:
APPEAL: N DATA PROBLEM: N LANDSCAPE: N LESS THAN 50 YEARS: N OTHER: N PDIL: N PERIOD: N PROGRAM UNAPPROVED: N REQUEST: N SAMPLE: N SLR DRAFT: N NATIONAL: Y
COMMENT WAIVER: N ACCEPTRETURNREJECT _12/3/2014 DATE
ABSTRACT/SUMMARY COMMENTS:
Nationally Significant.
RECOM./CRITERIA Accept A
REVIEWER Fatrick Andres DISCIPLINE Historian
TELEPHONE DATE 12/3/2014
DOCUMENTATION see attached comments Y/N see attached SLR Y/N
If a nomination is returned to the nominating authority, the nomination is no longer under consideration by the NPS.

PLANNING AND COMMUNITY DEVELOPMENT

Commissioners:

Jeff C. Wheeland, Chairperson Ernest P. Larson, Vice Chairperson Tony R. Mussare, Secretary

Location: Executive Plaza 330 Pine Street Williamsport Pennsylvania 17701



"Building Partnerships"

Kurt Hausammann, Jr., AICP, Director

Voice: (570) 320-2130 Fax: (570) 320-2135 www.lyco.org

Mailing Address: 48 West Third Street Williamsport Pennsylvania 17701

1 With 1 - 402 (805) 1 =

November 25, 2014

National Register for Historic Places
National Park Service
1849 C St, NW.,MS 2280
Washington, DC 20240

DEC - 5 2014

NAT. REGISTER OF HISTORIC PLACES
NATIONAL PARK SERVICE

RE: Original Little League Field, 1695 W. 4th St. Williamsport, 14000996

Lycoming County, PA

Nomination for National Register

To Whom it May Concern:

ADES STORES OF PRINCE

I fully support the above-referenced property for designation under the National Register for Historic Places.

produced spectron of the

Little League Baseball has been an integral part of the nation's history since it was founded by Carl Stotz of Williamsport PA back in 1938. Williamsport is recognized world-wide as the home of Little League Baseball which is showcased each August with national and international teams competing during the two week playoffs.

Therefore, given the world-wide significance of Little League Baseball, it is very fitting to designate the original site of Little League as part of the National Register.

Sincerely,

Mark Murawski

Lycoming County Transportation Planner

Address: 48 West Third Street, Williamsport, PA 17701

mul

Phone No. (570) 320-2138

Email address: mmurawski@lyco.org

1100

Lycoming County Planning Commission
48 West Third Street

MAILED@196 DS2E69 11282014 16603/

11/27/2014

PRSR

\$00.469

Williamsport, PA 17701-6536

Forwarding Service Requested

200

ZIP 17701 041L11246414

National Register for Historic Places National Park Service 1849 C St, NW., MS 2280 Washington, DC 20240

IAHRSMP 20240

ուհվեկինակիրորի իրկել - Ոլեւսուկի - Ալևիս ին - Ալ

SENATOR GENE YAW 23RD SENATORIAL DISTRICT

SENATE BOX 203023
HARRISBURG, PA 17120-3023
(717) 787-3280
FAX (717) 772-0575

1 ELIZABETH STREET, SUITE 13 TOWANDA, PA 18848 (570) 265-7448 FAX (570) 268-4313

330 PINE STREET, SUITE 204 WILLIAMSPORT, PA 17701 (570) 322-6457 FAX (570) 327-3703 TOLL FREE (800) 443-5772

www.senatorgeneyaw.com



Senate of Pennsulvania

COMMITTEES

ENVIRONMENTAL RESOURCES & ENERGY
CHAIRMAN

URBAN AFFAIRS & HOUSING
VICE CHAIRMAN

AGRICULTURE & RURAL AFFAIRS

JUDICIARY LABOR & INDUSTRY

LAW & JUSTICE

RULES & EXECUTIVE NOMINATIONS

THE CENTER FOR RURAL PENNSYLVANIA
CHAIRMAN

JOINT LEGISLATIVE AIR & WATER POLLUTION CONTROL COMMITTEE

May 23, 2014

Andrea McDonald Division Chief, Preservation Services Bureau for Historic Preservation 400 North Street, 2nd Floor Harrisburg, PA 17120-0093

Dear Ms. McDonald:



It is a personal pleasure to strongly endorse the County of Lycoming's nomination of the Birthplace of Little League Baseball for listing in the National Register of Historic Places as an individual property. There are millions of Little League fans around the globe who have heard about and have viewed a Little League World Series game sometime over the past seventy years. I am proud to help promote this nomination since it is located in the heart of the 23rd Senatorial District.

The birthplace of Little League is a national treasure. I applaud Lycoming County for preparing the nomination package and advancing it to Pennsylvania Historical and Museum Commission (PHMC) and, hopefully, onto the Keeper of the National Register in Washington DC. The Original Little League Field in Williamsport is the site that helped launch what has grown to be the largest youth sports organization in the world.

Most importantly, this site has maintained an integrity and fidelity to the baseball field built by Carl Stotz, Little League founder, and his volunteer group back in 1942. The site is also the location where the first three National Little League tournaments, as well as the first nine Little League World Series tournaments, were played.

I respectfully request PHMC render a favorable review of this nomination package and expedite it forward to the U.S. Department of the Interior for their approval later this year.

Sincerely,

GENE YAW SENATOR

PLANNING AND COMMUNITY DEVELOPMENT

Commissioners: Jeff C. Wheeland, Chairman Ernest P. Larson, Vice Chairman Tony R. Mussare, Secretary

Location: Executive Plaza 330 Pine Street Williamsport Pennsylvania 17701



Kurt Hausammann, Jr., AICP, Director

Voice: (570) 320-2130 Fax: (570) 320-2135 e-mail: lycoplan@lyco.org

Mailing Address: 48 West Third Street Williamsport Pennsylvania 17701

June 3, 2014

Mr. Ben Fedor, P.E.
Chief, Engineering Section
Department of the Army
Baltimore District, U.S. Army Corps of Engineers
P.O. Box 1715
Baltimore, MD 21203-1715

Dear Mr. Fedor:

In coordination with the City of Williamsport, the County of Lycoming is nominating the Birthplace of Little League Baseball for listing in the National Register of Historic Places. Located at 1695 West Fourth Street in Williamsport, this site was known as Original Little League Field during the period of significance--1942 through 1958. The site is bounded on the south by the earthen levee of the Williamsport Flood Protection Project -- actually the tieback structure that abuts lower Lycoming Creek. A map of the nominated site and the area is attached.

This field hosted the first three National Tournaments of Little League Baseball (1947-1949) as well as the first nine Little League World Series contests. The flood protection levee bordering right and center field served as a natural grandstand for all of these games.

This year marks the 75th anniversary of the founding of Little League Baseball—the largest youth sports organization in the world. Bearing that in mind, the County of Lycoming has prepared a nomination package for submission to the Department of the Interior for national registration. If approved, this historic field and the section of the levee that abuts its outfield fence would be recognized as a special place.

The field was first made possible in 1942 when the United States Army Corps of Engineers (US ACE) provided Carl E. Stotz--founder of Little League--permission to use the site. Today, the County of Lycoming respectfully seeks US ACE concurrence with our proposed national registration of this site.

Karen Stotz Myers 225 Grampian Blvd, Williamsport, Pennsylvania 17701

June 6th, 2014

Andrea McDonald Bureau of Historic Preservation 400 North Street—Second Floor Harrisburg, Pennsylvania 17120

Dear Ms. McDonald:

As the daughter of Carl E Stotz—founder of Little League, I want to let you know that I have personally reviewed the County of Lycoming's nomination package and would like to provide my endorsement for that body of work.

My dad had the vision and certainly the perseverance to create a baseball program scaled to the size of young boys between 9 and 12 years of age. In fact, in 1938 he experimented with field dimensions on a section of Max Brown Memorial Park that is today located within the nominated site location.

In 1942, my father and a group of community volunteers constructed the first permanent home for his little league program. Known at that time as Original Little League Field, I recall spending many summer days at this ball field. It is hard to believe that the baseball events inaugurated at this site have developed into a youth sports program far beyond what any of us ever considered possible.

From my perspective this site has been exceptionally well maintained and would be an outstanding addition to the national register of historic places. On behalf of our family, I would strongly encourage Pennsylvania Historic Museum Commission to expedite its review of the nomination package. I hope this package can then be approved by the Keeper of the National Register later this Fall.

Sincerely.

Karen Stotz Myers



DEPARTMENT OF THE ARMY BALTIMORE DISTRICT, U.S. ARMY CORPS OF ENGINEERS P.O. BOX 1715 BALTIMORE, MD 21203-1715

July 11, 2014

Engineering Division

Mr. William R. Kelly
Deputy Director
Lycoming County Planning & Community Development
48 West Third Street
Williamsport, Pennsylvania 17701

Ref: Tracking Number PA-FY14-014

Nomination for the Birthplace of Little League Baseball for listing in the United States Department of Interior's National Register of Historic Places

Dear Mr. Kelly:

This letter is in response to your correspondence dated June 3, 2014. Your letter requested approval to nominate a portion of the federally authorized, locally maintained levee, into the United States Department of Interior's National Register of Historic Places as associated with the Original Little League Field near Williamsport, Pennsylvania.

The U.S. Army Corps of Engineers (USACE), Baltimore District, has no objection to this proposed nomination subject to the following comments.

- a. No objection is given for the nomination of the project described in your letter dated June 3, 2014. However, it is noted that the Willamsport Flood Risk Management project is presently enrolled in the USACE Rehabilitation Program. The levee will need to be maintained in accordance with applicable levee safety criteria now and in the future to remain eligible for assistance in this program.
- b. This action has been assigned the following tracking number: PA-FY14-014. Please include this number on all future correspondence.

Thank you for the opportunity to review the proposal to nominate a portion of the federally authorized, locally maintained levee, into the United States Department of Interior's National Register of Historic Places as associated with the Original Little

City of Williamsport Economic & Community Development Office

September 03, 2014

Andrea McDonald Division Chief, Preservation Services Bureau for Historic Preservation 400 North Street—2nd Floor Harrisburg, PA 17120-0093

Dear Ms. McDonald:

As the City of Williamsport's Historic Preservation Officer and Certified Local Government contact, I confirm that I have been extensively involved in the County of Lycoming's National Register Nomination package for the Birthplace of Little League, located at 1695 West Fourth Street in Williamsport, Pennsylvania.

As you may know, Williamsport City Council has passed a resolution of support for the nomination. The Williamsport Historical Architectural Review Board has also voiced its support. All concerned request a positive recommendation of the County's nomination package.

Please contact me with any questions at 570-327-7513.

Sincerely,

Mary Rucinski

Mary Rucinski Assistant Director Community Development

245 West Fourth Street, Williamsport, PA 17701 Telephone: (570) 327-7511 ~ Fax: (570)-327-7509

City of Williamsport Economic & Community Development Office

September 03, 2014

Andrea McDonald Division Chief, Preservation Services Bureau for Historic Preservation 400 North Street—2nd Floor Harrisburg, PA 17120-0093

Dear Ms. McDonald:

As the City of Williamsport's Historic Preservation Officer and Certified Local Government contact, I confirm that I have been extensively involved in the County of Lycoming's National Register Nomination package for the Birthplace of Little League, located at 1695 West Fourth Street in Williamsport, Pennsylvania.

As you may know, Williamsport City Council has passed a resolution of support for the nomination. The Williamsport Historical Architectural Review Board has also voiced its support. All concerned request a positive recommendation of the County's nomination package.

Please contact me with any questions at 570-327-7513.

Sincerely,

Mary Rucinski

Mary Rucinski Assistant Director Community Development





October 8, 2014

Carol Shull, Keeper National Register of Historic Places National Park Service, US Department of Interior 1201 "I" (Eye) Street, NW, 8th Floor Washington D.C. 20005

Re: National Register Nomination

Dear Ms Shull:

The following National Register nomination is being submitted for your review:

1. **Original Little League Field**, Lycoming Co., PA. Enclosed please find a signed first page, a CD containing the true and correct copy of the nomination, and a DVD with tif images.

The proposed action for each of the above nominations is listing in the National Register. Our staff and Board fully support each nomination. If you have any questions regarding the nominations please contact me at 717-783-9918 or damaher@pa.gov. Thank you for your consideration of these properties.

Sincerely,

David R. Maher

National Register Reviewer/Central Region

enc.

Historic Preservation Services
Commonwealth Keystone Building
400 North Street
Harrisburg, PA 17120–0093
www.phmc.state.pa.us
The Commonwealth's Official History Agency