

16,4	VO -OI.	2:
S		
Z	1. NA	ME

E

UNITED STATES DEPARTMENT OF THE INTERIOR NATIONAL PARK SERVICE

NATIONAL REGISTER OF HISTORIC PLACES

STATE	
Delaware	
COUNTY	
Sussex	
FOR NPS USE ONL	.Υ
ENTRY NUMBER	DATE
APR 1 3 1972	

PROPERTY PHOTOGRAPH FORM		FOR NPS USE ONLY	
(Type all entries - attach to or enclose with photograph)		ENTRY NUMBER	DATE
		APR 1 3 1972	
NAME .			
common: Old Christ Church			
and/or historic: "Old Lightwood"			
LOCATION		100	
STREET AND NUMBER:			
Junction of County Roads #465 and	d 465A, on	S. bank of Chipman	s Pon
CITY OR TOWN:	Territoria		
Laurel	A Commence of the		
STATE: C	ODE COUNTY:		CODE
Delaware 1	0 Sussex	ζ	005
PHOTO REFERENCE			
PHOTO CREDIT: Robert J. Bennett		T. I.	7/
DATE OF PHOTO: April 1971	ET LEVEL TO THE STATE OF THE ST		1/4
NEGATIVE FILED AT:		(S) = 351V	EU
Mr. Robert J. Bennett, Bridgeville	, Delaware	RECEIV	110
IDENTIFICATION		7 2	9 m.
DESCRIBE VIEW, DIRECTION, ETC.		Mar	· IVA.
		1 -1 -	11)/ .
Interior view of box pews and	chancel fac	cing east. RE	GIS
		(E)	-
			1121




UNITED STATES DEPARTMENT OF THE INTERIOR NATIONAL PARK SERVICE

NATIONAL REGISTER OF HISTORIC PLACES

STATE	
Delaware	
COUNTY	
Sussex	
FOR NPS USE ONI	_Y
ENTRY NUMBER	DATE
APR 1 3 1972	

	PROPERTY PHOTOGRAPH FO) KM	FOR NPS USE ONLY	
	(Type all entries - attach to or enclose with photograph)		APR 1 3 1972	DATE
1. N	IAME .			
	COMMON: Old Christ Church			
	AND/ORHISTORIC: "Old Lightwood"			
2. L	OCATION			
	STREET AND NUMBER:			***************************************
	Junction of County Roads #465 a	nd 465A, on S	. bank of Chipmans	Pond
	CITY OR TOWN:			
	Laurel			
I	STATE: .	CODE COUNTY:		CODE
	Delaware	10 Sus	sex	005
3. P	HOTO REFERENCE		2 (16)	
	PHOTO CREDIT: Robert J. Bennett			1
E	DATE OF PHOTO: April 1971		RECEIVE	
- 1	NEGATIVE FILED AT:		THE	100/
	Mr. Robert J. Bennett, Bridgevil	lle, Delaware	m Nu 29 19	71
4	DENTIFICATION		- Na-	9
	DESCRIBE VIEW, DIRECTION, ETC.		al RECONA	El
			REGIS	1
- 1	Interior view of the barn	rel wanit cei	ling (A	10/



UNITED STATES DEPARTMENT OF THE INTERIOR NATIONAL PARK SERVICE

NATIONAL REGISTER OF HISTORIC PLACES PROPERTY PHOTOGRAPH FORM

STATE	
Delaware	
COUNTY	
Sussex	
FOR NPS USE ONL	.Υ
ENTRY NUMBER	DATE
APR 1 3 1972	

S	(Type all entries - attach to or enclose with photograph)		5712
	(1) pe an entres attach to or enerose with photograph)	APR 1 3 1972	
Z	1. NAME		
0	common: Old Christ Church		
_	AND/OR HISTORIC: "Old Lightwood"		
⊢	2. LOCATION		
ບໍ່	STREET AND NUMBER:		
-	Junction of County Roads #465 and 465A, on S.	bank of Chipmans	Pond
	CITY OR TOWN:		
∝	Laurel		
	STATE: CODE COUNTY:		CODE
S	Delaware 10 Susse	ex S Prost	005
z	3. PHOTO REFERENCE	155 N. 302/VF1	7 🚺
	рното скеріт: Robert J. Bennett	29 10	8
	DATE OF PHOTO: April 1971	NA 7 197	1
ш	NEGATIVE FILED AT:	REC. ON	(50)
ш	Mr. Robert J. Bennett, Bridgeville, Delaware	19/5	
2	4 IDENTIFICATION	- X/2>	W
	DESCRIBE VIEW, DIRECTION, ETC.	SILLIA	/

View of solid plank shutters showing wrought iron way.



ArS Number



UNITED STATES DEPARTMENT OF THE INTERIOR NATIONAL PARK SERVICE

NATIONAL REGISTER OF HISTORIC PLACES

PROPERTY PHOTOGRAPH FORM

"Old Lightwood"

(Type all entries - attach to or enclose with photograph)

STATE Delaware COUNTY Sussex FOR NPS USE ONLY

ENTRY NUMBER	DATE
APR 1 3 1972	

COMMON: Old Christ Church AND/OR HISTORIC:

1. NAME

S Z

0

U

 \supset

2

S

Z

ш

ш.

2. LOCATION STREET AND NUMBER:

> Junction of County Roads #465 and 465A, on S. bank of Chipmans Pond CITY OR TOWN.

Laurel STATE:

Delaware

10 Sussex

CODE

COUNTY:

CODE 005

3. PHOTO REFERENCE PHOTO CREDIT:

Robert J. Bennett

DATE OF PHOTO: April 1971

NEGATIVE FILED AT:

Mr. Robert J. Bennett, Bridgeville, Delaware


4 IDENTIFICATION

DESCRIBE VIEW, DIRECTION, ETC.

Exterior view facing northeast.

NU 29 1971 NATION

REGIS



DE-6

UNITED STATES DEPARTMENT OF THE INTERIOR NATIONAL PARK SERVICE

NATIONAL REGISTER OF HISTORIC PLACES

PROPERTY PHOTOGRAPH FORM

Delaware

COUNTY

Sussex

FOR NPS USE ONLY

ENTRY NUMBER


DATE

APR 1 3 1972

(Type all entries - attach to or enclose with photogra	aph) ENTRY NUMBER	DATE
	APR 1 3 1972	·
1. NAME		
COMMON: Old Christ Church		
AND/OR HISTORIC: "Old Lightwood"		
2. LOCATION		
STREET AND NUMBER:		
Junction of County Roads #465 and 465A,	on S bank of Chinnens	Don J
CITY OR TOWN:	on 5. Dank of Chipmans	Pond
Laurel Vic.		14
STATE: CODE COUN	NTY:	CODE
Delaware 10 S	Sussex	005
. PHOTO REFERENCE		
PHOTO CREDIT: Robert J. Bennett		Insu
DATE OF PHOTO: April 1971		1/
NEGATIVE FILED AT:	(3)	-0
Mr. Robert J. Bennett, Bridgeville, Delaw	ware RFC	EINFU
4. IDENTIFICATION	18	00 1971

DESCRIBE VIEW, DIRECTION, ETC.

View of the pulpit and lectern facing northeast.



DE FLOUTIS

Form 10-301 (July 1969)

UNITED STATES DEPARTMENT OF THE INTERIOR NATIONAL PARK SERVICE

NATIONAL REGISTER OF HISTORIC PLACES PROPERTY MAP FORM

(Type all entries - attach to or enclose with map)

STATE	
Delaware	
COUNTY	
Sussex	
FOR NPS USE ON	ILY
ENTRY NUMBER	DATE
ann 1 9 1079	

I. NAME	APR 1 3 1972
1. NAME	
COMMON: Old Christ Church	
AND/OR HISTORIC: "Old Lightwood"	
2. LOCATION	
STREET AND NUM BER:	
Junction of County Roads #465 and 465A, on	S. bank of Chipmans Pond
CITY OR TOWN:	
Laurel	
STATE: CODE COUNTY:	: A\ 15// cop
Delaware 10 Sus	
3. MAP REFERENCE	(S) A (C) 3
SOURCE:	1 War
USGS, Laurel, Delaware 7.5 minute serie	es N V Soll
SCALE: 1=24,000	PA 1/2 50
DATE: 1955	12 9/0V
4. REQUIREMENTS	\\\\\\\\\\\\\\\\\\\\\\\\\\\\\\\\\\\\\\
TO BE INCLUDED ON ALL MAPS	CITY TIGHT
1. Property broundaries where required.	1111101
2. North arrow.	
3. Latitude and longitude reference.	