OMB No. 1024-0018

National Park Service

National Register of Historic Places Registration Form

This form is for use in nominating or requesting determinations for individual properties and districts. See instructions in National Register Bulletin, *How to Complete the National Register of Historic Places Registration Form.* If any item does not apply to the property being documented, enter "N/A" for "not applicable." For functions, architectural classification, materials, and areas of significance, enter only categories and subcategories from the instructions.

1. Name of Property		
Historic name: Tioga Mills		
Other names/site number: <u>NA</u> Name of related multiple property listing: <u>NA</u>		
Thumbourness manage property manage <u>and</u>		
2. Location		
Street & number: 3475 Collins Street, also known as	•	
City or town: Philadelphia State: PA County: Pl	<u>hiladelphia</u>	
Not For Publication: <u>NA</u> Vicinity: <u>NA</u>		
3. State/Federal Agency Certification	·····	
As the designated authority under the National Histo	ric Preservation Act, as amended,	
I hereby certify that this <u>X</u> nomination <u>request for documentation standards for registering properties in meets the procedural and professional requirements of the procedural and professional requirements.</u>	the National Register of Historic Places and	
In my opinion, the property X meets does not recommend that this property be considered significanationalstatewide X_local Applicable Na	ant at the following level(s) of significance:	
adolesattabound	6/14/2021	
Signature of certifying official	Date	
Deputy SHPO/Pennsylvania Historical & Museu	ım Commission	
Title/State or Federal agency/bureau or Tribal Govern	nment	
In my opinion, the property meets does	not meet the National Register criteria.	
Signature of commenting official:	Date	
Title/State or Federal agency/bureau or Tribal Govern	nment	
4. National Park Service Certification		
I hereby certify that this property is:		
X entered in the National Register		
determined eligible for the National Register		
determined not eligible for the National Register		
removed from the National Register other (explain:)		
one (Apiani.)		
Lisa Deline	8/4/2021	
Signature of the Keeper	Date of Action	

United States Department of the Interior National Park Service / National Register of Historic Places Registration Form NPS Form 10-900 OMB No. 1024-0018 |Tioga Mills Philadelphia County, PA Name of Property County and State Classification

5. Classification	
Ownership of Property	
Private:	X
Public – Local	
Public – State	
Public – Federal	
Category of Property	
Building(s)	X
District	
Site	
Structure	
Object	
Number of Resources within Property	

Contributing	Noncontribu	ıtıng
<u>5</u>	<u>0</u>	buildings
<u>0</u>	<u>0</u>	sites
<u>0</u>	<u>0</u>	structures
<u>0</u>	<u>0</u>	objects
<u>5</u>	<u>0</u>	Total

Number of contributing resources previously listed in the National Register: 0

6. Function or Use

Historic Functions

INDUSTRY/PROCESSING/EXTRACTION – Manufacturing Facility (Yarn)

Current Functions

INDUSTRY/PROCESSING/EXTRACTION – Warehouse

7. Description

Architectural Classification: NA

Materials: Brick

Narrative Description

Summary Paragraph

Tioga Mills is located at the southeast corner of East Tioga Street and Collins Street in the Harrowgate neighborhood of North Philadelphia. The complex contains five resources, all of which are contributing. The most prominent resources are two large, five- and four-story brick mill buildings constructed in 1886 and between 1892-1900, respectively. These two buildings (Mill #1 and Mill #2) are located along the east side of the site, parallel to an elevated rail line: the former Philadelphia and Trenton Branch of the Pennsylvania Railroad, which is now owned by CSX and used as a freight railroad. The remainder of the complex consists primarily of onestory brick buildings dating to c.1900, including the former Office building fronting on Tioga Street, and a one-story Garage building fronting on Collins Street. A two-story brick warehouse, built in 1919, anchors the northwest corner of the site. As seen in the historic maps (see Figures C and D), these buildings historically were independent, and formed a U shape around the perimeter of the site. They were eventually connected when the open space between the buildings was infilled with one-story additions during the 1950s and later. This infill is not character defining and the various infill segments are not counted as independent resources, but rather are treated as additions to the Garage building. Portions of the complex are currently under multiple separate ownerships. The south end of the site contains a gravel surface and is currently used for parking (the grass, trees, and other vegetation seen in the aerial photos below have since been cleared). A chain-link fence surrounds the parking area on the west, south, and east sides. There are also concrete sidewalks on the north and west sides of the property, some of which double as loading or work areas for the garage bays.





Figure A: Current Aerial Views, looking southeast (left) and northeast (right) - Google, 2019.

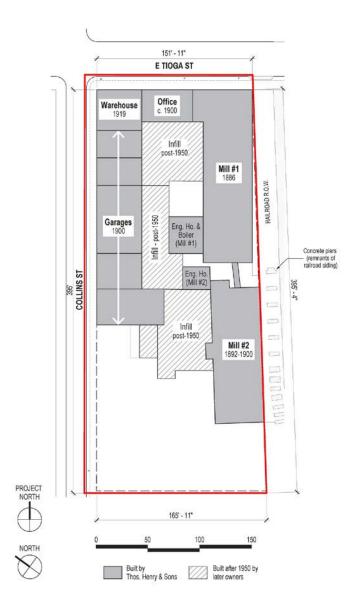


Figure B: Existing Site Plan with Building Dates and National Register Boundary.

Narrative Description

Setting and Additional Site Features

Although Tioga Mills is typical of the surrounding area in its industrial use – many industrial properties, including some that were historically textile related, are located to the east and north – it stands out due to its height. Most of the nearby, surviving industrial sites are relatively low-slung and typically do not exceed two or three stories, compared to the five-story height of Mill #1 at Tioga Mills. The Tioga Mills complex is also significantly taller than the blocks of two-story rowhouses that appear predominantly to the west, although a group also appears north of Tioga Street and east of the railroad. Most of these

rowhouses were built around the same time as Mill #1. Some vacant lots, which historically were occupied by other industrial buildings, do appear throughout the neighborhood, including one just south of Tioga Mills (the former site of the Reed Electric Company, a complex that was eventually acquired by Thomas Henry & Sons in 1920 and demolished in 1980). The demolition of these historic sites has not substantially impacted the historical character of the area.

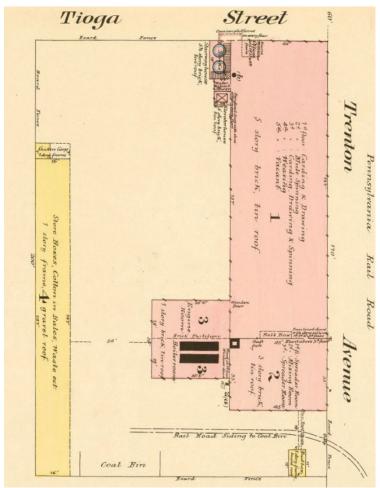


Figure C – Hexamer General Surveys, No. 2084, Tioga Mills (1886). Plan view. The original at-grade railroad siding, removed after the railroad was elevated around 1909, is depicted just south of Mill #1.

A fire insurance survey from 1886 (Figure C) indicates that a railroad siding from the adjacent Philadelphia and Trenton Branch once entered the site just south of Mill #1. This siding existed at least until 1901, as indicated by a historic map published that year. Around 1909, the at-grade railroad was elevated and the siding was removed, as evidenced by the 1920 Sanborn map (Figure D). No remnants of the at-grade siding remain today. The concrete piers adjacent to the east elevation of Mill #2 (as seen in Photo 16) appear to be remnants of a later siding that served the Tioga Mills once the railroad was elevated; however, there is no evidence of how goods would have been loaded onto or unloaded from the rail cars. The concrete piers are located on the railroad right-of-way and therefore are not part of the 3475 Collins Street property. Because the siding is not fully intact (the rails are partially missing, as are many

of the ties), and because there is no evidence of how it interacted with the mill complex, it has been excluded from the NRN boundary.

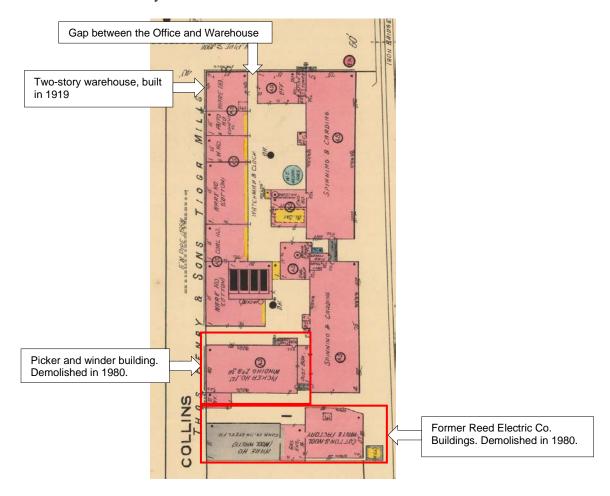


Figure D: Sanborn Fire Insurance Map, 1920. As shown here, there was historically a gap between the Office building and Warehouse, which was probably infilled shortly after this map was published in 1920. Additionally, the map shows no evidence of a rail siding, suggesting that the siding that once existed was removed when the adjacent railroad was elevated (rail sidings are typically depicted on Sanborn maps when they exist).

Mill #1, 1886 - Contributing

Located at the northeast corner of the site, Mill #1 is a five-story, red brick mill with six bays on the north elevation (facing Tioga Street), seventeen bays on the east and west elevations, and five bays on the south elevation. As shown in Figure C, the two southernmost bays were originally three stories tall, and were expanded around 1900 to five stories. The building, currently vacant, is typical of industrial architecture in Philadelphia during the late nineteenth century in its spare, vernacular style, heavy timber structure with brick exterior walls, corbeled brick cornice, and low gabled roof (Photos 1-3).





Photo 1 (left): East and north elevations of Mill #1, view southwest. **Photo 2** (right): North elevation of Mill #1, view south.

At the northwest corner of the building, there is a rectangular fire stair tower that rises well above the peak of the gabled roof (Photos 2 and 3). On all four elevations, nearly all bays (exceptions are explained below) have a consistent fenestration pattern of segmental arched window openings. Most of the openings are covered with metal panels on the exterior side or have been infilled with concrete block, however many of the original twelve-over-twelve, double-hung wood windows still remain and are visible on the interior (Photos 1-4).





Photo 3 (left): North and west elevations of Mill #1 and the abutting Office building, view southeast.

Photo 4 (right): East elevation of Mill #1, view north. The open space to the right is part of the railroad right-of-way and is excluded from the National Register boundary. This area is accessible from 3475 Collins Street through an easement agreement. (As shown in Figure B, above, the east elevations of Mills #1 and #2 are at or nearly at the property line.)

On the north elevation, which is six bays wide, there are original wood loft doors on each floor in the bay directly below the peak of the gabled roof, with similar doors located in the southernmost bay on the west elevation (Photos 1-3). The two westernmost bays on the north elevation contain paneled wood doors that open from the fire stair tower onto iron fire balconies that were installed in 1890 on the second through fifth floors (Photos 1-3). Period advertisements suggest the stair tower historically supported a water tank.



Photo 5: Bridges between Mill #1 (right) and Mill #2 (left), view west.

The west elevation is sixteen bays long. The first floor is largely not visible due to the construction of the one-story infill additions in the former courtyard during the 1950s and later (as explained in greater detail below, the infill is considered part of the Garage building). At the south end of the west elevation there is a one-story brick engine house and boiler room, which was originally built as part of and is internally connected to Mill #1. The engine house and boiler room extends into the former courtyard space and is not counted as a separate resource, but rather, as it is so integrated with Mill #1, is considered part of that resource. A square brick smokestack is built into (flush with) the west elevation of the Mill, and rises above the roof between the second and third window bays from the south. Although there is still a small open courtyard space north of the engine house and boiler room (not accessible at the time of survey), this section of the building is otherwise enveloped by the post-1950, one-story infill additions and therefore is not visible from the exterior except within the currently inaccessible courtyard space.

The south elevation is five bays wide. In the second bay from the east, wood framed bridges, which are clad in corrugated metal (possibly the original cladding material) and contain what appear to be original double-hung wood windows, connect the south elevation of Mill #1 to Mill #2 at the second, fourth, and fifth floors (Photo 5). The one-level bridge at the second floor was built with Mill #2 in 1892 and the two-level bridge at the fourth and fifth floors was built when those floors were added to Mill #2 in 1900. The bridges therefore are considered character-defining (though uncounted) features but are in very poor structural condition.

The east elevation is seventeen bays long. Unlike the other three elevations, there are few distinguishing features on this side apart from a wood stair (approximately 20-30 years old) that leads down from the fourth bay from the south to ground level, graffiti over the first floor windows, and a painted sign over the three northernmost bays on the fifth floor. The sign was painted by a later tenant the 1970s or 1980s.





Photo 6 (left): First floor of Mill #1, view southeast. This view shows an area of partial replacement of the diagonally laid wood floors. All other materials, including the brick walls and heavy timber columns and beams are original (it is unknown when any of the walls and ceilings were painted). The original twelve-over-twelve windows are also visible in this view.

Photo 7 (right): Third floor of Mill #1, view southwest. All materials in this view, including the diagonally laid wood floors, brick walls and heavy timber columns and beams are original). The original twelve-over-twelve windows and a period freight elevator door are visible in this view at right.



Photo 8: Third floor of Mill #1. In this space, the floors have been covered with a gypsum concrete surface. All other materials and structural features are original.

On the interior, the building is largely open in plan, containing mostly diagonally laid wood floors (some limited areas have been replaced with straight wood floors, or have been covered), heavy timber columns and painted beams on the first through fourth floors, painted heavy timber roof trusses on the fifth floor, and painted brick perimeter walls (Photos 6-8, 10-14). It is unknown when the brick walls and heavy timber structural features were painted. An original U-return wood stair is located in the stair tower at the northwest corner of the building (Photo 9). Just south of the stair, there is a freight elevator, which is

accessed via sliding metal doors on each floor. On the south wall on the second, fourth and fifth floors there are segmental arched openings into the bridges between Mill #1 and Mill #2 (Photo 12). The openings contain sliding metal fire doors. In some locations, metal pendant fixtures, which are electrical and appear to date from the early to mid-twentieth century, still hang from the ceiling (Photo 12).

Access into the engine house and boiler room portion of Mill #1 was not possible at the time of survey.





Photo 9 (left): Stair at the northeast corner of Mill #1, fourth floor, view south. This stair is original to Mill #1. **Photo 10** (right): Fourth floor of Mill #1, view northeast. The wood floors, brick walls and heavy timber beams in this view are all original.





Photo 11 (left): Fourth floor of Mill #1, view northeast. In this view and in Photos 12-14, the wood floors, brick walls and heavy timber columns and beams are all original.

Photo 12 (right): Fourth floor of Mill #1, view southwest. This view shows the arched openings into the bridges between Mill #1 and Mill #2. The openings contain period metal fire doors on each floor as seen in this image.



Photo 13: Fifth floor of Mill #1.



Photo 14: Fifth floor of Mill #1.

Mill #2, 1892-1900 – Contributing

Located just south of Mill #1, Mill #2 is a four-story, red brick mill building with five bays on the north elevation and thirteen bays on the east and west elevations. The building, currently vacant except on the first floor where an audiovisual business stores its equipment, is similar in form and material treatment to Mill #1, but is slightly shorter and wider than its predecessor. Built with only two stories in 1892, a third and fourth floor were added in 1900.

On the east, north, and west elevations, nearly all bays contain segmental arched window openings (Photos 15-18). Most of the openings are covered with metal panels on the exterior side, and some have been infilled with concrete block; however, many of the original nine-over-nine, double-hung wood windows still remain and are visible on the interior. There are no windows on the south elevation, which consists of a blank brick wall (Photo 17). At the north end of the west elevation, a one-story brick engine house extends into the former courtyard space but is now enveloped by the one-story infill additions that were built during the 1950s and later (each mill building had its own engine house). The engine house was built with Mill #2, to which it is internally connected, and is not counted as a separate resource. Above the first floor, the west elevation contains original wood loft doors on each floor in the third bay from the north and in the southernmost bay (Photos 17 and 18). The doors are similar to those in Mill #1. In the center of the west elevation, there is a rectangular tower that historically contained bathrooms and supported a water tank on top (Photos 17 and 18).

|Tioga Mills

Name of Property

Philadelphia County, PA

County and State





Photo 15 (left): North and east elevations of Mill #2, view south.

Photo 16 (right): East elevation of Mill #2, view south. The concrete piers at left are part of the former railroad siding located on the railroad right of way, no longer retain functional evidence of use by the mill buildings, and are excluded from the National Register boundary.





Photo 17 (left): West and south elevations of Mill #2, view northeast.

Photo 18 (right): West elevation of Mill #2, view east. The one-story, concrete block section with loading dock in the foreground is part of the post-1950s infill additions to the Garage building.

|Tioga Mills

Philadelphia County, PA
County and State



Name of Property



Photo 19 (left): First floor of Mill #2, view south. This space is the only area of either Mill #1 or Mill #2 that is actively used, currently as storage space for an audiovisual business.

Photo 20 (right): Second floor of Mill #2, view north. The wood floors, brick walls and heavy timber columns and beams in this view are all original.





Photo 21 (left): Second floor of Mill #2, loft door on east elevation. As shown in this view, limited areas of the original diagonal wood floors have been patched with plywood and other materials. All other materials, such as the brick walls and heavy timber columns and ceiling, are original.

Photo 22 (right): Bridge between Mill #1 and Mill #2, third floor. The original six-over-six, double-hung wood windows are visible in this view.

On the interior, the building is largely open in plan, containing concrete floors on the first floor with mostly diagonally laid wood floors on the upper levels (covered in some areas), cast iron columns on the first floor, exposed heavy timber columns on the second and third floors, exposed heavy timber beams on the first through third floors, exposed heavy timber roof trusses on the fourth floor, and painted brick perimeter walls (Photos 19-25, 27). The brick walls are mostly painted; however, it is unknown when this change occurred. On the north wall on the second, fourth and fifth floors there are segmental arched openings into the bridges between Mill #1 and Mill #2. The openings are accessed via sliding metal fire doors (visible from within the fourth-floor bridge in Photo 25). In some locations, metal pendant fixtures,

which area electrical and appear to date from the early to mid-twentieth century, still hang from the ceiling (Photo 21).

On the first floor, which is currently being used by an audiovisual business as storage for their equipment, a portion of the space has been walled off with sheetrocked partitions (Photo 19). An original U-return wood stair is located at the northwest corner of the building, providing access between all floors (Photo 26). Just south of the stair, there is a freight elevator.






Photo 25 (left): Bridge between Mill #1 and Mill #2, fourth floor, view south. The original six-over-six, double-hung wood windows are visible in this view.

Photo 26 (right): Stair at the northwest corner of Mill #2, fourth floor, view west. This stair is original to Mill #2.



Photo 27: Fourth floor of Mill #2, view south, showing the recent reinforcement of the original roof trusses, however no other substantial changes have been made to the historic interior. Parts of the original wood floors are covered by plywood at left.



Photo 28: North elevation of the Office building, view south. The two westernmost bays (far right) were not part of the original building and were likely added shortly after 1920.

Office, c.1900 - Contributing

Located to the west of Mill #1 and facing Tioga Street, the Office is a one-story, painted brick building with a painted metal cornice above a corbeled brick band (Photo 28). (Although the building now has a flat roof, according to period advertisements (Figure E), at one point it had a gabled roof.) Only the north elevation, which faces Tioga Street, is visible; all other elevations abut adjacent buildings or infill additions. The building is nine bays wide, with six of the bays containing six-over-six, double-hung vinyl replacement windows with painted concrete infill panels below. Two of the bays contain replacement, hollow metal doors while the ninth bay is covered with metal panels and electric meters. According to the period advertisement referenced above (Figure E) and a 1920 Sanborn Map (Figure D) the two westernmost bays were not part of the original building. These two bays were added later, and the matching brickwork and cornice suggests this happened not long after 1920. The interior was not accessible at the time of survey; however, the building is currently being used as workshops and studios for artists and small businesses. As shown in the 1920 Sanborn map (Figure D), the Office and Mill #1 were at some point connected on the interior. As the connection was physically limited and not permanent, the resources are counted independently.



2100ic Millio

OFFICE AND MILLS, TRENTON AVE., TIOGA AND COLLINS STS.

Figure E: Detail from a period advertisement, showing the gap between the Office and Warehouse Buildings along Tioga Street. *Textile World*, December 1918.

Garage, 1900 - Contributing

Located parallel to Mill #1, the Garage building is a one-story brick building with numerous roll-down metal garage doors that open onto Collins Street (Photo 29). The interiors were not accessible at the time of survey; however, the building is currently being used as workshops and studios for artists and small businesses. According to the 1920 Sanborn map (Figure D), the Garage building historically contained a number of individual spaces that were separated by party walls and were not internally connected. These spaces were used for the storage of diverse materials or items, including raw cotton, coal, and automobiles. The period advertisement referenced above (Figure E) appears to show a row of windows on the Collins Street elevation rather than large garage openings. Although little evidence of these openings remains, it is possible that at the time the ad was published in 1918, the garage openings were located on the east side of the building, facing what was then the open center of the site. If so, it was only with the construction of the later infill additions in the 1950s that the garage openings were relocated, or reoriented, to the Collins Street side.



Photo 29: West elevation of the Garage building, view southeast. It appears, this elevation once contained smaller openings with windows rather than the garage doors that exist today (the doors were likely installed after 1950). As

the sidewalks in this area likely served as an extension of the loading areas or were within work areas, they are included within the National Register boundary.

Warehouse, 1919 - Contributing

Located at the northwest corner of the property, the Warehouse is a two-story brick building reflecting the Georgian Revival style (Photos 30-32). The brick is painted on the first floor. On the north elevation, there is a hollow metal door with a single light arched transom and a number of double-hung, vinyl replacement windows on the first floor. On the second floor, there two large arched openings containing pairs of double-hung metal replacement windows with single light transoms and a concrete keystone. These openings are located between much smaller one-over-one, double-hung metal replacement windows with splayed concrete lintels. On the west elevation, there are a number of infilled window openings on the first floor as well as two double-hung vinyl replacement windows. The second floor contains irregularly arranged double-hung metal replacement windows, two with splayed concrete lintels. Above the second-floor windows on the north and west elevations, there is band of stucco where the metal cornice was historically located (the cornice remains intact only on the east elevation). Above the stucco band and cornice, there is a brick parapet with a smaller, secondary metal cornice on the north, east and west elevations. The building has a very low gabled roof that is not visible from the street. There are no internal connections between the Warehouse and the Garage building to the south; however, one opening between the Warehouse and the Office building to the east was created when the latter was extended westward after 1920. The Warehouse is counted as an independent resource.



Photo 30: North elevation of the Warehouse, and the abutting Office. The stucco band above the second floor windows was historically the location of a cornice as seen in Figure E.



Photo 31: North and west elevations of the Warehouse, showing adjacent resources of the Tioga Mills complex.



Photo 32: The Warehouse and garages, view southeast, from the Tioga-Collins Street corner.

<u>Infill Construction and Overall Integrity</u>

In the 1950s through the 1980s, later owners gradually filled in the former courtyard space in the center of the complex with one-story, steel framed additions This post-period infill is in keeping with the industrial history and character of the complex. These spaces, which are inconsistent in plan, were extensions to the individual spaces in the Garage building (around this time, the garage doors, which had most likely faced the courtyard originally, were relocated to the Collins Street side). While it is not possible to determine precisely how these spaces functioned under later tenants, they appear to have continued in their historic use as loading areas and warehouses. While it is possible that openings between the individual garage spaces existed after 1950, today such openings exist only between the southernmost space and Mill #2 (the southernmost addition and the first floor of Mill #2 are used by the audiovisual business mentioned above). The infill additions post-date the period of significance and are not character-defining.

Overall, Tioga Mills retains integrity. In particular, the design and materials remain largely intact and the workmanship, expressed in a consistent architectural character, is of good quality. More specifically, both the overall form and the defining industrial characteristics of the complex remain, especially regarding the critical mill buildings, including exterior brick walls, regular window openings, characteristic hoists and loft doors, diagonally laid wood floors, heavy timber and cast iron columns, and heavy timber beams and roof trusses. While the original windows in Mills #1 and #2 are mostly concealed on the exterior, many of them remain and are visible on the interior of the building. The original openings for the Office and Warehouse remain discernible despite replacement materials. Therefore, the historic fenestration patterns remain largely intact across the complex. The quality, placement and condition of the construction materials, as well as the complex's vernacular architectural style and form are both highly characteristic of the period and also all remain wholly intact. Although the machinery was removed long ago, the overall spatial arrangements, volumes and heavy timber structural system remain. While Mills #1 and #2 are currently largely vacant, their original manufacturing function is clearly conveyed.

The complex appears much the same as it does in an image used in various Thomas Henry & Sons advertisements between the late 1910s and early 1920s (Figure E). This image depicts water tanks on top

United States Department of the Interior
National Park Service / National Register of Historic Places Registration Form
NPS Form 10-900
OMB No. 1024-0018

Tioga Mills	Philadelphia County, PA
Name of Property	County and State

of the stair towers on the west elevations of Mills #1 and #2 (later removed), signage on the Warehouse (later removed), a gap of two bays between the Office and Warehouse that was later infilled, and punched window openings rather than the existing garage doors on the west elevation of the Garage building. These minor changes have little impact on the overall integrity of the complex, which remains easily identifiable as a late-nineteenth and early-twentieth century industrial site and would be easily recognized by former workers.

The image used in the advertisements also includes a three-story, approximately 50' by 90' picker and winding building that extended from the west elevation of Mill #2 to Collins Street as shown in plan in the 1920 Sanborn map (Figure D). Built by Thomas Henry & Sons around 1900, this building was demolished in 1980, as was a small group of one- to three-story buildings at the south end of the site, also shown in the 1920 Sanborn map (these buildings are not seen in the advertisements because they are blocked from view by the picker and winder building). Built by the Reed Electric Company around 1900, the buildings were leased by Thomas Henry & Sons around 1920 for the processing of cotton and wool waste materials, a tertiary function in the overall yarn manufacturing process. The company acquired the buildings from the Reed Electric Company in 1923, only three years before Tioga Mills closed and Thomas Henry & Sons moved to Nashville; therefore, they were never essential to the company's operations. The absence of the buildings at the south end of the property has no meaningful impact on its integrity.

Despite the loss of the buildings at the south end of the site, the remaining buildings more than adequately convey the significance of Thomas Henry & Sons and its Tioga Mills operation. The existing mill buildings, due to their vast size and height, would have dominated the property even before the 1980 demolitions took place. With its still-imposing presence in the surrounding neighborhood, the site's current form and appearance would be unmistakable to former employees. The two oldest and largest surviving buildings – Mills #1 and #2 – represent the component of the yarn manufacturing process, spinning, for which Tioga Mills was principally known.

The location and setting of the building have remained largely intact since the last major phase of construction in 1919 and the concurrent residential and industrial development that occurred around the property. The feeling and associations of the building, reinforced by the remaining rail line along the east side of the building, are intact. Although the equipment, furnishings and people have long since departed, the exterior appearance, and the Mill buildings' interior finishes and voluminous spaces effectively relay the sense of place and the notable industrial history of a once prominent manufacturer.

ioga Mills	Philadelphia County, PA
ame of Property	County and State
8. Statement of Significance	
Applicable National Register Criteria	
A. Property is associated with events that have made a patterns of our history.	a significant contribution to the broad
B. Property is associated with the lives of persons sign	nificant in our past.
C. Property embodies the distinctive characteristics of construction or represents the work of a master, or represents a significant and distinguishable entity v distinction.	possesses high artistic values, or
D. Property has yielded, or is likely to yield, informati	on important in prehistory or history.
Criteria Considerations	
A. Owned by a religious institution or used for religio	us purposes
B. Removed from its original location	
C. A birthplace or grave	
D. A cemetery	
E. A reconstructed building, object, or structure	
F. A commemorative property	
G. Less than 50 years old or achieving significance wi	thin the past 50 years
Areas of Significance: <u>INDUSTRY</u>	
Period of Significance: <u>1886-1926</u>	
Significant Dates: N/A	
Significant Person: N/A	
Cultural Affiliation: N/A	

Architect/Builder: N/A

NPS Form 10-900	OMB No. 1024-0018	
Tioga Mills		Philadelphia County, PA
Name of Property		County and State

Statement of Significance Summary Paragraph

National Park Service / National Register of Historic Places Registration Form

United States Department of the Interior

Tioga Mills, built by Thomas Henry & Sons, is significant under Criterion A in the area of Industry as it was a major producer of cotton yarns for Philadelphia's vast hosiery industry during the late nineteenth and early twentieth centuries. Important from its start in 1886, the mill was also significant later, after about 1910, as an example of an operation that successfully transitioned to new product lines, in this case specialized yarns for underwear, bathing suits, towels, and upholstery after the cotton hosiery industry began to decline. The Period of Significance begins in 1886, when the first and largest section of the mill, Mill #1, was completed, and ends in 1926, after Thomas Henry & Sons moved their operations to Nashville, Tennessee. The significance of Tioga Mills can be better understood within the historical context established by the Multiple Property Documentation Form (MPDF) "Industrial and Commercial Buildings Related to the Textile Industry in the Kensington Neighborhood of Philadelphia." Although located just outside of the formal northern boundary of the MPDF (Lehigh Avenue), the historical forces that gave shape to Kensington's vast textile industry during the nineteenth century were not strictly confined to that geographic area. Textile interests frequently spilled over into adjacent neighborhoods, especially Port Richmond and Harrowgate. While not nominated under the cover of the MPDF, that context was relevant in understanding the building and assessing the company's role within the Philadelphia textile industry.

Narrative Statement of Significance

Philadelphia's Hosiery and Hosiery Yarn Industries

In the late nineteenth century, textiles comprised the largest industry in Philadelphia, with most firms located in Kensington and the surrounding area, including adjacent Port Richmond and Harrowgate. Textile production in Philadelphia originally began in the eighteenth century as a cottage industry, but technological developments in the nineteenth century – particularly the introduction of steam powered looms and knitting machines beginning in the 1830s – prompted a shift from production in the home to production in large, purpose-built factories. The arrival of the railroad in the Kensington area around the same time also suddenly made the deliveries of raw materials and shipments of finished goods far easier. The concurrent growth of Philadelphia's immigrant population, particularly from textile centers in England and Ireland, brought a workforce experienced in textile production to Philadelphia. Finally, the Consolidation Act of 1854, which united the City of Philadelphia with outlying districts and boroughs into the new County of Philadelphia, brought political and economic order to Kensington and the surrounding area and spurred rapid industrial development. By 1860, large textile mills of all kinds had transformed the Kensington area into one of Philadelphia's most important manufacturing districts.

Philadelphia's vast textile industry could be broken down into numerous sectors, including woven goods, carpets, and knit goods. Although carpets represented the largest sector of the Philadelphia textile trade by the 1870s – the city was by far the largest carpet manufacturing center in the United States until the turn of the century – hosiery, a knit good, gained steadily after the Civil War. Hosiery had long played a role in Philadelphia industry, having been first manufactured in the Germantown section of the city during the early eighteenth century. In 1839, one Germantown manufacturer, John Button of the "long famous" Germantown Hosiery Mills, opened the first hosiery mill in Kensington. Many followed, and by 1860

¹ Between about 1926 and 1946 the building was occupied by the Klein Stove Company. Klein Stove Company then relocated to Berks County, PA, and became the nationally known Caloric Stove Company. For the purposes of this nomination the period of significance for this property is limited by association with Thomas Henry & Sons. Klein Stove's association with this property has not been investigated, nor compared to its other properties.

United States Department of the Interior
National Park Service / National Register of Historic Places Registration Form
NPS Form 10-900

OMB No. 1024-0018

oga Mills	Philadelphia County, PA
Name of Property	County and State

Philadelphia was producing upwards of \$2,000,000 worth of hosiery annually. As the product grew in popularity and the number of hosiery mills increased, hosiery (in both cotton and wool) became the second largest sector of Philadelphia's textile industry, producing over \$14,000,000 worth of product in 1883.²

Specialization was the key characteristic that distinguished Philadelphia's textile mills from those found in other regions of the country, such as New England. Whereas New England's mills were typically massive, integrated plants that housed all aspects of production, Philadelphia's textile mills typically focused on the mastery of specific components in the overall production process.³ For example, in Philadelphia, a spinning mill might send out its yarn to a small dye shop for coloring before it was forwarded to a larger weaving or knitting mill to be made into carpeting or hosiery.⁴ Although some fully integrated mills operated in the city, most firms performed one highly specialized function in the overall process of manufacturing a particular textile product.⁵ The advantage of the Philadelphia system was that shops were established with minimal capital investment, and equipment was gradually acquired, factors conducive to ownership by immigrants or others with limited capital. Unlike in New England, textile mills in late 19th century Philadelphia generally sold their goods factory-direct, circumventing the national and regional agents.⁶

This was also the relationship between the cotton yarn spinning industry and the larger hosiery knitting industry. Although some later, larger companies ultimately did their own spinning in house, hosiery yarn manufacturing – in either cotton or wool – began as a wholly independent component and remained so for decades.⁷

History of Tioga Mills

It was into this burgeoning hosiery industry that Thomas Henry & Sons launched their business in 1884. Born in 1824 in England, Thomas Henry came to the United States in 1849 and lived for a time in nearby Gloucester City, New Jersey, prior to settling in Philadelphia. Little is known of Henry's activities between 1849 and 1870, when he first appears in a Philadelphia directory as a cotton merchant at 215 South Front Street. It was not until 1884 that he founded Thomas Henry & Sons with his sons James (1855-1930), Thomas, Jr. (1861-1921), and William G. (1874-1920). The company's spinning operation was initially located in Arrott's Mill, a tenant factory at Coral and East Boston Streets in Kensington,

² "Hosiery," *The Philadelphia Inquirer*, July 14, 1884; "Stockings for Everybody," *The Times* (Philadelphia), March 13, 1884; Lorin Bodget, *Census of Manufactures of Philadelphia* (Philadelphia: Dickson & Gilling, 1883), 157-158; Philip Scranton, *Work Sights: Industrial Philadelphia, 1890-1950* (Philadelphia: Temple University Press, 1986), 113; *Workshop of the World: A Selective Guide to the Industrial Archeology of Philadelphia by the Oliver Evans Chapter of the Society for Industrial Archeology* (Wallingford, PA: The Oliver Evans Press, 1990), 5-4, 5-5.

³ Philadelphia's specialized method for textile production is discussed at length in Philip Scranton, *Work Sights: Industrial Philadelphia, 1890-1950* (Philadelphia: Temple University Press, 1986).

⁴ Philip Scranton, Work Sights: Industrial Philadelphia, 1890-1950 (Philadelphia: Temple University Press, 1986): 7.

⁵ Philip Scranton, *Proprietary Capitalism: The Textile Manufacture at Philadelphia, 1800-1885* (Cambridge, MA: Cambridge University Press, 1989), 415-17. Scranton's last chapter, "Conclusion: Separate Establishments," contains a detailed discussion of the disparity between the Lowell and Philadelphia systems. Information on the textile industries of the counties surrounding Philadelphia is contained in his book, *Figured Tapestry: Production, Markets, and Power in Philadelphia Textiles, 1885-1941* (Cambridge, MA: Cambridge University Press, 1989).

⁶ As evident in the various period trade journals referenced herein.

⁷ The Rug and Carpet Industry of Philadelphia, 16.

⁸ Gopsill's Philadelphia Business Directory for 1870 (Philadelphia: James Gopsill, 1870).

United States Department of the Interior
National Park Service / National Register of Historic Places Registration Form
NPS Form 10-900

OMB No. 1024-0018

Tioga Mills	Philadelphia County, PA
Name of Property	County and State

about 1.5 miles to the southwest of where Tioga Mills would later be built. ⁹ Thomas Henry & Sons also maintained a showroom at 116-118 Arch Street in Old City, which was one of the most important commercial sections of the downtown area. ¹⁰

Presumably due to the growth of their business, and also to a series of fires that ravaged Arrott's Mill in 1885 and 1886, Thomas Henry & Sons embarked on the construction of their own mill in early 1886. The Henrys acquired the unoccupied plot of ground at the southeast corner of East Tioga and Waterloo Streets (renamed Collins Street in 1897) in February of that year, and construction of a new, five-story brick mill building began shortly after. This location was a strategic choice; situated adjacent to the booming textile district of Kensington, it would benefit from proximity to hundreds of other mills and the rail lines that benefitted them.

Although Harrowgate in the 1880s was, by comparison with nearby Kensington, not extensively developed, both residential and industrial development continued to push northward with every passing year. For example, the National Register-listed Henry Whitaker Sons 'Mill, another cotton yarn spinning operation (for carpeting, rather than hosiery), was built at the corner of Westmoreland and Emerald Streets, less than half a mile from Thomas Henry & Sons, in 1890. The Caledonian Dye Works, built across the street from but shortly after the Whitaker Mill, remains standing and in fact is still operational to this day. The Allegheny Worsted Mill, a sprawling complex at the corner of Westmoreland Street and Frankford Avenue, was begun around the turn of the twentieth century and expanded several times, although it was demolished several decades ago and replaced by a modern self-storage facility. An examination of the 1895 and 1910 Bromley atlases reveals at least a dozen other textile-related companies, including carpet and yarn mills in addition to several dye works. A number of these mills, as well as other contemporary industrial sites not related to textiles, remain standing today. ¹¹

⁹ "Fire in Kensington," *The Philadelphia Inquirer*, September 3, 1885. Arrott's Mill remains largely intact today. ¹⁰ The building at 116-118 Arch Street, located in the Old City Historic District (National Register and Philadelphia Register) remains virtually entirely intact today.

There may be potential for a historic district in the Harrowgate neighborhood, but not as it relates to solely industrial resources. The area was included in a much larger proposed Kensington/Allegheny Historic District that the Pennsylvania SHPO determined to be eligible for National Register listing in 1999. This predominantly residential district, which has over 4,700 properties with a period of significance of 1870-1920, includes supporting religious, commercial, industrial and institutional resources. It is beyond the scope of this nomination to determine if sufficient integrity remains throughout this vast, roughly 1.3 square mile area; however, it is possible that Harrowgate – the area bounded by Trenton Avenue to the east, Glenwood Avenue to the north, Kensington Avenue to the west, and Allegheny Avenue to the south – could be nominated as a standalone district. The largely residential character of this area, comprised of many blocks of dense, two-story rowhouses, remains largely intact, and several industrial sites (not all textile related) from within the period of significance do survive. However, Harrowgate alone encompasses well over 1,000 properties and any nomination of a district here would require a major undertaking. Additionally, while there are a number of surviving industrial sites in Harrowgate, they are scattered among the residential blocks and do not exist as a critical mass in any location, negating the possibility of a more limited, industrial-only historic district.



Figure 1: Looking south to Mill #1 in 1900 (Philadelphia Dept. of Records). This image shows the adjacent railroad at grade, prior to its elevation around 1909. Mill #2 also has yet to be expanded to four stories. The building in the foreground is a former Pennsylvania Railroad Depot, which was demolished when the railroad was elevated.

Because of the immense size of the new mill, Thomas Henry & Sons was still far too small to fill the entire five-story building, which was operational by the summer of 1886 (Figure 1). A Hexamer fire insurance survey (Figures 2 and 3) that year indicated that the company, with 30 employees, occupied only the first and second floors of Mill #1, with Joshua Madely, another manufacturer of cotton hosiery yarns, leasing the third floor, and Andrew G. Robinson, a carpet weaver, taking the fourth floor. The fifth floor was indicated as being vacant. As explained in greater detail in the MPDF "Industrial and Commercial Buildings Related to the Textile Industry in the Kensington Neighborhood of Philadelphia," this type of tenant arrangement – a mill built and partially occupied by one company, which leased the vacant spaces to other manufacturers – was common among Philadelphia's textile industry. This was especially the case for companies with ambitions toward future expansion.

The 1886 Hexamer survey provides some insight into the production process at Tioga Mills. Cotton bales would be delivered to the site by rail, utilizing a siding from the adjacent Philadelphia and Trenton Branch of the Pennsylvania Railroad (initially located at grade as seen in Figure 1, the line was elevated after 1900, likely around 1909). The raw material would then be stored in a one-story shed along the west side of the property (this structure was replaced by the current Garage building around 1900) and eventually moved into the building for carding, which took place on the first floor and was the process by which the raw fibers would be untangled, straightened and blended together in preparation for spinning. Carding machines were the heaviest equipment used in the spinning process, and therefore were generally located on the first floor of a spinning mill. Once the carding process was complete, the cotton would be moved upstairs to the second floor where it would be spun into yarn. Spinning machines, also known as mules in this case (another type, ring spinning machines, were not used in Tioga Mills), were lighter and were typically found on the upper floors. Once the spinning process was complete, the yarn would then be wound from the spindles onto reels. Reeled yarn constituted the finished product as it concerned Thomas

Henry & Sons. In keeping with the specialization that characterized the Philadelphia textile industry, the reeled yarns would then be dyed offsite by a separate company. It was only when the yarns were dyed and processed by the dye company that they would be ready for weaving by one of Kensington's numerous cotton hosiery manufacturers.

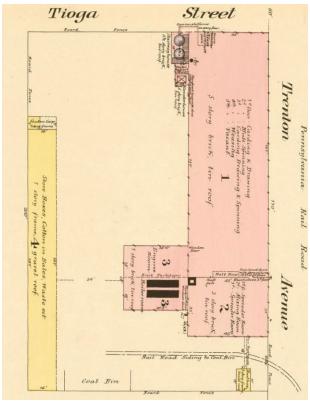


Figure 2 – Hexamer General Surveys, No. 2084, Tioga Mills (1886). Plan view. The original railroad siding, removed after the railroad was elevated around 1909, is depicted just south of Mill #1. The boiler house and engine room are also shown, indicating openings into the main mill building (for this reason, the boiler house and engine room are not counted as separate resources). The storage building indicated by the number "4" was later replaced by the existing Garage.

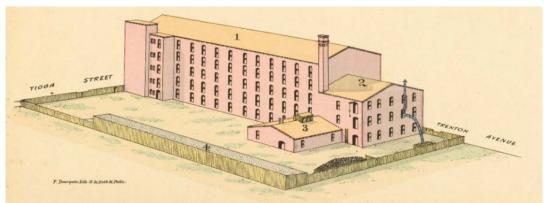


Figure 3 – Hexamer General Surveys, No. 2084, Tioga Mills (1886). 3D view, looking northeast at Mill #1 with its one-story engine house from Waterloo Street (later renamed Collins Street). As seen here, the two southernmost factory bays were originally only three stories tall, expanded around 1900 to five stories.

United States Department of the Interior
National Park Service / National Register of Historic Places Registration Form
NPS Form 10-900
OMB No. 1024-0018

Tioga Mills	Philadelphia County, PA
Name of Property	County and State

Although Thomas Henry & Sons started out small, the company experienced rapid growth virtually as soon as they commenced operations at Tioga Mills. An 1888 textile directory indicated that the company had 3,600 spindles working in their space in Tioga Mills, making the company, at least in terms of equipment, the third largest of seven manufacturers of cotton hosiery yarns in Philadelphia. The company was still far smaller than Robert Beatty & Company, which had 15,000 spindles in their mill at Coral and Letterly Streets in Kensington, but the second largest, William Tetlow, whose mill was located at 1729 North Philip Street in Kensington, was only slightly larger with its 4,309 spindles. The remaining four mills had between 1,900 and 2,500 spindles each. ¹²

Thomas Henry & Sons' streak of success continued into the early 1890s, leading to the construction of a new mill building, Mill #2, to the south of Mill #1 in 1892. A large, initially two-story structure (later expanded to four stories in 1900), Mill #2 provided space for Thomas Henry & Sons to expand their spinning operations. The company installed new machinery that brought their total number of spindles to 5,296, making Thomas Henry & Sons the second largest manufacturer of cotton hosiery yarns in Philadelphia, still behind Robert Beatty's 15,000 spindles. The construction of Mill #2 allowed the company to expand while still maintaining lucrative tenant spaces on the upper floors of Mill #1. In 1893, their tenants included Joseph Black & Sons, a cotton and woolen seamless hosiery manufacturer, as well as Robertson & Hall, ingrain carpet weavers. ¹³

In 1900, Thomas Henry died, leaving his son, William G. Henry, as the new head of the company. ¹⁴ Thomas Henry, Jr. had previously left the partnership, founding his own company in 1897, while James Henry, according to his 1930 obituary, remained a silent partner in the business. ¹⁵ During William G. Henry's tenure, Tioga Mills faced a period of significant transformation in the textile industry, particularly after 1910 as changing fashions and shifting cultural norms led to a long decline in the popularity of cotton hosiery, which was gradually overtaken by full-fashioned silk hosiery. ¹⁶ One 1915 U.S. Department of Commerce report on the hosiery industry indicated that "From a luxury a few years ago, the wearing of silk hosiery has become a common practice. The soft silky feeling that people enjoy so much, the modern craze for dancing, necessitating the wearing of pumps, the tendency of men and women to wear tight-fitting clothing and use low shoes all year round, have given a startling acceleration to silk-hosiery manufacturing." While cotton hosiery was still made in great amounts in Philadelphia due to its affordability, full-fashioned silk hosiery would remain the focus of the industry through the 1930s.

¹² Dockham's American Report and Directory of the Textile Manufacture and Dry Goods Trade, Eleventh Edition (Boston: C.A. Dockham, 1888), 170-180.

¹³ Philadelphia Real Estate Record and Builders' Guide, July 27, 1892; Dockham's American Report and Directory of the Textile Manufacture and Dry Goods Trade, Eleventh Edition (Boston: C.A. Dockham, 1893), 219-222.

¹⁴ Obituary for Thomas Henry, Sr., *The Philadelphia Inquirer*, June 13, 1900.

¹⁵ Notice of Dissolution of Partnership, Thomas Henry & Sons, *The Philadelphia Inquirer*, February 23, 1897; Obituary for James Henry, *The Philadelphia Inquirer*, February 2, 1930.

¹⁶ Full-fashioned hosiery was knitted in silk on a flat frame, allowing the stocking to be narrowed where necessary to create a permanently leg-shaped garment that would not lose its form over time. This was an improvement over cheaper seamless cotton hosiery, which was knitted on a rotary frame and cut to length. Although seamless hosiery was dried on a form to approximate the shape of a leg, the product would often revert to its true cylindrical form, resulting in a baggy appearance thereafter.

¹⁷ United States Department of Commerce, "The Hosiery Industry: Report on the Cost of Production of Hosiery in the United States" (Washington, D.C., 1915), 172; "Fifth Annual Report of the United States Tariff Commission, 1921 (Washington, D.C., 1921), 30-31.

Despite this fundamental shift in the textile industry and the death of the family patriarch, Thomas Henry & Sons continued to prosper. The company, perhaps sensing the coming changes, had begun to diversify its product line as early as the late 1890s, when one directory indicated that they were also producing cotton yarns for carpet weaving. The cotton ingrain carpet industry would also find itself in the throes of a decline after 1910 as consumers sought plusher, all-wool forms of carpeting, but Tioga Mills flourished by producing increasingly higher grades of cotton yarns for the knitting of lace, underwear, bathing suits, towels, upholstery and other textile goods. Many of the yarns produced in Tioga Mills after 1900 were combed rather than carded, a technique which resulted in yarns that were smoother, finer, and stronger than those typically produced for hosiery. More desirable types of cotton, particularly Egyptian and Peeler cotton, the latter being a popular variety from the Mississippi Delta region, were now favored by Thomas Henry & Sons according to various textile directories of the period.

While the cotton yarn manufacturing process had not fundamentally changed since Tioga Mills opened in the 1880s, the changes made by Thomas Henry & Sons after the turn of the twentieth century dramatically increased the size of the mill and the number of employees housed within. In 1900, the company built several major additions to Tioga Mills, which they now exclusively occupied (Figure 4). This work included two additional floors on top of Mill #2, bringing it to four stories, the construction of the one-story Office building fronting on Tioga Street, and the construction of the long, one-story Garage building containing mostly storage spaces for raw cotton and coal along what was previously Waterloo Street but was renamed Collins Street in 1897. A three-story picker and winder building, located west of Mill #2 and just south of the Garage building, was also built around 1900 (see Figures 4 and 5). This building, which was demolished in 1980, housed the processes by which raw cotton was prepared prior to carding and by which yarn, after spinning was complete, was wound onto reels. ¹⁸

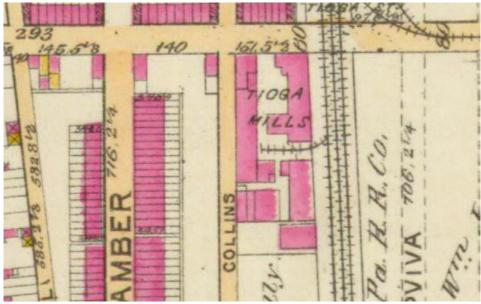


Figure 4 – Bromley Atlas of the City of Philadelphia, 1901. Note the rail siding between Mills #1 and #2.

With their post-1900 expansion, Thomas Henry & Sons had also finally caught up to their main competitor, Robert Beatty & Company. According to the 1901 edition of *The Blue Book* textile directory,

¹⁸ "The Latest News in Real Estate," *The Philadelphia Inquirer*, August 30, 1900.

both companies were operating with 17,000 mule spindles. Other competitors included the Delph Spinning Company, which had 13,248 spindles in their mill at East Clearfield Street between C Street and Rosehill Street in Kensington, and the Ontario Spinning Company, successors to William Tetlow, who had 6,000 spindles and remained in the mill at 1729 North Philip Street, also in Kensington. 19 In addition to expanding their line of cotton yarns and focusing on higher quality varieties, Thomas Henry & Sons began to manufacture yarns in wool. Initially produced in a separate mill at Hancock and Oxford Streets in Kensington, the company became particularly well-known for their "Henry Quality" special merinos, as advertised during the early twentieth century. ²⁰ In 1910, the Kensington mill was sold, at which point the company appears to have consolidated the wool varn spinning operation into Tioga Mills. 21 It is possible that this change accounted for, at least in part, the continued increase in the number of both employees and spindles in the mill. By 1916, one directory indicated that Thomas Henry & Sons then employed 300 women and men and had 30,000 spindles, a vast increase over the company's 30 employees and 3,600 spindles during the late 1880s. ²² It is also possible that the wide variety of raw materials now used in Tioga Mills - various types of cotton and now wool - required more spacious storage areas, resulting in the construction of a two-story warehouse at the northwest corner of the property in 1919 as shown in the 1920 Sanborn map (Figure 5).²³

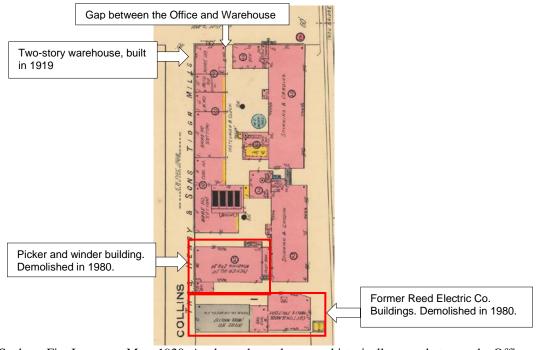


Figure 5 – Sanborn Fire Insurance Map, 1920. As shown here, there was historically a gap between the Office and Warehouse buildings, which was probably infilled shortly after this map was published in 1920. Additionally, the map shows no evidence of a rail siding, suggesting that the siding that once existed was removed when the adjacent railroad was elevated.

¹⁹ The Blue Book Textile Directory, Fourteenth Annual Edition, 1901-1902 (New York: Davison Publishing Company, 1901), 215-219.

²⁰ "Real Estate News," *The Philadelphia Inquirer*, January 25, 1900. The mill, formerly Thomas Dolan's Keystone Knitting Mills, was demolished in the 1970s.

²¹ "Uptown Factory Changes Owners," *The Philadelphia Inquirer*, January 21, 1910.

²² Textile World Journal, *The Official American Textile Directory*, 1916 (New York: Bragdon, Lord & Nagle, 1916), 280.

²³ Philadelphia Real Estate Record and Builders' Guide, July 30, 1919.

Thomas Henry & Sons remained under the control of the Henry family, with William G. Henry as president, through the early 1910s. In 1914, possibly as a result of the growing size and complexity of the business, the company was formally incorporated. Although William G. Henry remained with the company, serving as a vice president and head buyer, he no longer held the top leadership position. John M. Tallman became president and Henry C. Dodd became the general manager, overseeing day-to-day operations at Tioga Mills. ²⁴ After William Henry died in 1920, no members of the Henry family could be found among the company's top management. ²⁵



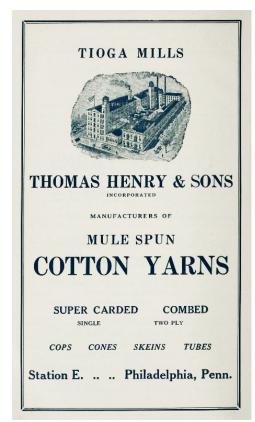


Figure 6 (left) – Advertisement in *Textile World*, December 1918.

Figure 7 (right) – *Advertisement in the Official American Textile Directory*, 1922. The image included in both ads depicts the site around 1918 and is a fairly accurate representation of the complex at that time. The changes that have occurred between 1918 and today are discussed above in the integrity assessment in Section 7.

Even as Thomas Henry & Sons ventured into the production of woolen yarns, the cotton variety appears to have remained the focus of production at Tioga Mills based on the prominence afforded this product in a series of advertisements from the period between 1918 and 1922 (Figures 6 and 7). More importantly, the ads suggest that the company intended to capture business from a highly diverse range of textile companies across a much broader geographic area than previously. Not only do the ads specify the types of yarn produced by the company, but also the wide variety of formats in which they were available – including cops, cones, skeins, tubes and cheeses – depending on the specific finished textile product and

²⁴ "Charters of Corporations During the Two Years Beginning June 1, 1913, and Ending May 31, 1915" (Harrisburg, PA, 1915), 150.

²⁵ Obituary for William G. Henry, *Evening Public Ledger*, June 28, 1920.

United States Department of the Interior
National Park Service / National Register of Historic Places Registration Form
NPS Form 10-900

OMB No. 1024-0018

oga Mills	Philadelphia County, PA
Name of Property	County and State

machinery for which they were intended. ²⁶ Placed by the company in *Textile World*, a standard industry publication with a national circulation, the ads reveal that Thomas Henry & Sons had set their sights far beyond Philadelphia. In fact, by 1921 and perhaps earlier, the company had brought on J.H. Lane & Company, cotton merchants of New York City, as their national distribution agents. One of the most prominent of such firms during the early twentieth century, J.H. Lane marketed and sold Henry yarns in both New York and Chicago. Thomas Henry & Sons also regularly participated in the annual Knit Goods Exposition of the National Association of Hosiery and Underwear Manufacturers, which drew buyers from around the country. ²⁷

Despite the unequivocal success of Thomas Henry & Sons after 1900, Northeastern spinning companies faced increasing competition from their Southern counterparts as the early twentieth century progressed. According to one source, "Cotton manufacture is irresistibly drawn to its raw material, and is also moved by consideration of labor abundance and docility as well as by climate; and power, both steam and hydroelectric," the latter having been a focus of industrial development in the Piedmont region of the south, in particular. Increasing transportation costs, caused by the higher coal prices and wages for railroad workers, also played in major role in the "mad rush southward." For many textile mills, therefore, it became cheaper to buy cotton yarns from spinning mills in the South rather than from those in Northern cities like Philadelphia. ²⁸

These fundamental shifts in the cotton industry led to the demise of several of Thomas Henry & Sons' competitors. In 1920, the Ontario Spinning Company sold its machinery to a firm in Japan as that country sought to develop its own textile industry. An official of the Ontario Spinning Company cited organized labor as the main reason why it was "impossible...to continue to operate" their mill, saying, "We have great difficulty in getting men and when we do get them they won't work. In Japan labor costs about 30 cents a day." And in 1921, both the Delph Spinning Company and Robert Beatty & Sons, the latter having long been one of the Henrys' largest rivals, sold their machinery at auction. An article in *Textile World* explained that "This fact is of great interest as it marks the gradual decreasing number of textile plants of this character in this section, which has become more largely devoted to the manufacture of finished products in the cotton industry, rather than the conversion of the raw material into yarns."

Even as their competitors shut down, Thomas Henry & Sons continued to expand. In 1920, the company occupied a small group of one- to three-story buildings on a site just south of Tioga Mills (Figure 5). Built by the Reed Electric Company as manufacturing space for electrical equipment and batteries around 1900, the buildings were leased by Thomas Henry & Sons to house the processing of cotton and wool waste materials that were byproducts of the manufacturing process. The company acquired the buildings from the Reed Electric Company in 1923.

While Thomas Henry & Sons appears to have remained in good financial standing during the early 1920s, the company soon faced their own tough decisions about their future. Despite the acquisition of the Reed

²⁶ A COP is a self-supporting package of yarn which does not have a core through its center; a CONE is a package of yarn wound on a conical tube; a SKEIN is a length of yarn bundled in a loose roll rather than put on a cone; a TUBE is a general term for a cylindrical core of wood or paper; and a CHEESE is a cylindrical package of yarn wound on a flangeless paper or wooden tube. These definitions are taken partially from www.textileglossary.com. ²⁷ "Philadelphia to be Mecca of Knit Goods Men," *Textiles* (April 1921), 11-13.

²⁸ Theodore M. Knappen, "Is the Industrial Centre Shifting to the West?", *The Magazine of Wall Street* (29 Jan 1924), 491.

²⁹ "Japan Buying Cotton Mills," *The Washington Herald*, March 29, 1920.

³⁰ "To Sell Philadelphia Mills," *Textile World* (9 Dec 1922), 51.

Tioga Mills	Philadelphia County, PA
Name of Property	County and State

Electric Company buildings in 1923, it became clear to the management that the company would not be able to maintain its success if it stayed in Philadelphia. In the spring of 1926, company President Tallman and General Manager Dodd, along with several other of the company's directors, put in motion a plan by which the entire operation would be moved to Nashville, Tennessee. Work on the new Nashville plant, which was to provide employment to between 350 and 400 people, began in July of 1926 and was completed by November of that year. Although the precise circumstances of the move are unknown, local reporting suggested that the Nashville Chamber of Commerce was instrumental in luring the company to the city. ³¹

Following the departure of Thomas Henry & Sons, Tioga Mills was acquired and occupied by the Klein Stove Company, which reorganized as the Caloric Stove Company and moved to Topton, Pennsylvania, in 1946. The building was subsequently sold to a James Callahan, who leased various sections of the building to both the Auerbach Chemical Company and Erno Products, a manufacturer of glassware, from the 1950s through the 1980s. It was during this time that several one-story structures were built on the site, infilling the former open courtyard space between the mills and the Garage building. The only other major change to the site during this period was the demolition of the small group of one- to three-story buildings south of Mill #2 and the Garages. As explained above, these buildings were built by the Reed Electric Company around 1900 and were leased by Thomas Henry & Sons around 1920 for the processing of cotton and wool waste materials, a tertiary function in the overall yarn manufacturing process. The company acquired the buildings from the Reed Electric Company in 1923, only three years before Tioga Mills closed down and Thomas Henry & Sons moved to Nashville. Because the buildings were not part of the original Tioga Mills complex and were occupied by Thomas Henry & Sons for only a brief period during their 40-year presence at Tioga and Collins Street, their loss has only a minimal impact on the integrity of the property. Since the 1980s, only the Office, Warehouse, and Garages have been used. They currently contain artists studios, small workshops, and other small businesses, while Mills #1 and #2 are nearly entirely vacant.

Comparable Manufacturers of Cotton Hosiery Yarns

Of Thomas Henry & Sons' three largest direct competitors, described in terms of employment statistics and equipment in greater detail above, only the mill of William Tetlow at 1729 North Philip Street (later the Ontario Spinning Company) has been demolished. The mill of Robert Beatty & Sons at 2446-68 Coral Street in Kensington was individually listed in the National Register in 2004 and shortly thereafter rehabilitated into housing. The five-story Beatty mill, built in 1886, is extremely similar in size and appearance to Mill #1 at Tioga Mills, but is significantly smaller than the overall Tioga Mills complex. The Delph Spinning Company, located on the north side of East Clearfield Street between C Street and Rosehill Street in Kensington, also remains standing but has been altered. The Delph mill is a large, twostory brick building and, though it is currently painted, contains exterior treatments similar to other nineteenth-century textile mills in the area. Like the Beatty mill, Delph is considerably smaller than the Tioga Mills complex (it is currently used as a self-storage facility). Other late nineteenth-century spinning mills do exist near Tioga Mills; however, they specialized in yarns for products other than hosiery. The best example is the mill of Henry Whitaker's Son's, located at 2000 East Westmoreland Street, less than half a mile due west of Tioga Mills. Although smaller in terms of equipment, employment, and physical size (only three stories tall), the Whitaker Mill was a prominent manufacturer of cotton yarns for carpeting. Henry Whitaker's Sons' was recently listed in the National Register.

³¹ "Officials of Textile Company and Part Visit Factory Site Here," *The Tennessean*, April 25, 1926; "Work Started on New Textile Mills," *The Nashville Banner*, March 26, 1926; "First Products of New Plant Displayed," *The Nashville Banner*, November 10, 1926.

Tioga Mills	Philadelphia County, PA
Name of Property	County and State

9. Major Bibliographical References

The Blue Book Textile Directory, Fourteenth Annual Edition, 1901-1902. New York: Davison Publishing Company, 1901.

Blodget, Lorin. Census of Manufactures of Philadelphia. hiladelphia: Dickson & Gilling, 1883

Dockham's American Report and Directory of the Textile Manufacture and Dry Goods Trade, Eleventh Edition. Boston: C.A. Dockham, 1888.

Gopsill's Philadelphia Business Directory for 1870. Philadelphia: James Gopsill, 1870.

Scranton, Philip. *Figured Tapestry: Production, Markets, and Power in Philadelphia Textiles, 1885-1941*. Cambridge, MA: Cambridge University Press, 1989.

Scranton, Philip. *Proprietary Capitalism: The Textile Manufacture at Philadelphia, 1800-1885*. Cambridge, MA: Cambridge University Press, 1989.

Scranton, Philip. Work Sights: Industrial Philadelphia, 1890-1950. Philadelphia: Temple University Press, 1986.

Textile World Journal. *The Official American Textile Directory, 1916.* New York: Bragdon, Lord & Nagle, 1916.

United States Department of Commerce. "Fifth Annual Report of the United States Tariff Commission, 1921 (Washington, D.C., 1921), 30-31.

United States Department of Commerce. "The Hosiery Industry: Report on the Cost of Production of Hosiery in the United States" (Washington, D.C., 1915).

Workshop of the World: A Selective Guide to the Industrial Archeology of Philadelphia by the Oliver Evans Chapter of the Society for Industrial Archeology. Wallingford, PA: The Oliver Evans Press, 1990.

Periodicals (Newspapers and Trade Journals)*:

Evening Public Ledger
Nashville Banner
Philadelphia Inquirer
Philadelphia Real Estate Record and Builders' Guide
The Tennessean
Textiles
Textile World
The Times (Philadelphia)
Washington Herald

^{*}see footnotes for specific citations

United States Department of the Interior
National Park Service / National Register of Historic Places Registration Form
NPS Form 10-900

OMB No. 1024-0018

Tioga Mills	Philadelphia County, PA
Name of Property	County and State
Previous documentation on file (NPS):	
\underline{X} preliminary determination of individual listing (36 CFR 67) has been reques	sted
previously listed in the National Register	
previously determined eligible by the National Register	
_designated a National Historic Landmark	
_recorded by Historic American Buildings Survey #	
_recorded by Historic American Engineering Record #	
_recorded by Historic American Landscape Survey #	
Primary location of additional data:	
_State Historic Preservation Office	
_Other State agency	
_Federal agency	
_Local government	
University	
_Other	
Name of repository:	
Historic Resources Survey Number (if assigned):	
10. Geographical Data	
Acreage of Property ~1.5 acres	
Latitude/Longitude Coordinates	
Datum if other than WGS84:	
Latitude: <u>39.995150</u> Longitude: <u>-75.102548</u>	

Verbal Boundary Description

The boundary of the property is shown in Figure B above and Figure 9 below.

Boundary Justification

The National Register Boundary corresponds to the historic parcel during the period of significance and includes the southern portion of the property that was originally owned by the Reed Electric Company but was acquired by Thomas Henry & Sons. All remaining buildings that were historically associated with Tioga Mills' operation at this location are included within the boundary. Adjacent structural components of the elevated rail siding, including the concrete piers visible in Photo 16, are not included within the boundary as they were never part of the Tioga Mills property and the remnant piers do not show how the siding entered the property and interacted with the complex. The open space between Mills #1 and 2 and the elevated rail line is part of the railway's right-of-way.

Form Prepared By

name/title: Kevin McMahon, Associate organization: Powers & Company, Inc.

street & number: 1315 Walnut Street, Suite 1717 city or town: Philadelphia state: PA zip code: 19107

e-mail: kevin@powersco.net telephone: (215) 636-0192 date: February, 2021

Additional Documentation

Submit the following items with the completed form:

- A USGS map or equivalent (7.5 or 15 minute series) indicating the property's location
- **Sketch map** for historic districts and properties having large acreage or numerous resources. Key all photographs to this map.
- Additional items: (Check with the SHPO, TPO, or FPO for any additional items.)

Photographs

Photo Log

Name of Property: Tioga Mills City or Vicinity: Philadelphia

County: Philadelphia State: PA

Photographer: Kevin McMahon Date Photographed: July 16, 2020

Photograph #	Description of Photograph
1.	East and north elevations of Mill #1, view southwest
2.	North elevation of Mill #1, view south
3.	North and west elevations of Mill #1, view southeast
4.	East elevation of Mill #1, view north
5.	Bridges between Mill #1 (right) and Mill #2 (left), view west
6.	First floor of Mill #1, view southeast
7.	Third floor of Mill #1, view southwest
8.	Third floor of Mill #1, view east.
9.	Stair at the northeast corner of Mill #1, fourth floor, view south.
10.	Fourth floor of Mill #1, view northeast.
11.	Fourth floor of Mill #1, view northeast.
12.	Fourth floor of Mill #1, view southwest.
13.	Fifth floor of Mill #1, view southeast.
14.	Fifth floor of Mill #1, view southeast.
15.	North and east elevations of Mill #2, view south.
16.	East elevation of Mill #2, view south.
17.	West and south elevations of Mill #2, view northeast.
18.	West elevation of Mill #2, view east.
19.	First floor of Mill #2, view south.

-	
20.	Second floor of Mill #2, view north.
21.	Second floor of Mill #2, loft door on east elevation, view east.
22.	Bridge between Mill #1 and Mill #2, third floor, view south.
23.	Third floor of Mill #2, view north
24.	Third floor of Mill #2, view north
25.	Bridge between Mill #1 and Mill #2, fourth floor, view south
26.	Stair at the northwest corner of Mill #2, fourth floor, view west
27.	Fourth floor of Mill #2, view south.
28.	North elevation of the Office building, view south.
29.	West elevation of the Garage building, view southeast.
30.	North elevation of the Warehouse, view south.
31.	North and west elevations of the Warehouse, view southeast.
32.	West elevation of the Warehouse, view southeast.

Index of Figures – Section 7

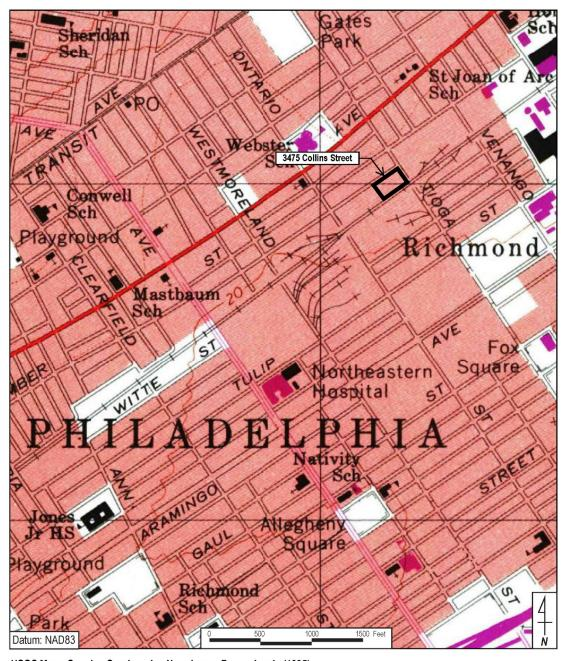
Figure #	Description of Figure
A	Current Aerial Views (Google, 2019)
В	Site Plan with National Register Boundary and Exterior Photo Key
С	Hexamer General Surveys, No. 2084, Tioga Mills (1886). Plan view.
D	Sanborn Fire Insurance Map, 1920.
Е	Image of Tioga Mills from a period advertisement.

Index of Figures – Section 8

Figure #	Description of Figure
1	Looking south to Mill #1 in 1900 (Philadelphia Dept. of Records).
2	Hexamer General Surveys, No. 2084, Tioga Mills (1886). Plan view.
3	Hexamer General Surveys, No. 2084, Tioga Mills (1886). 3D view.
4	Bromley Atlas of the City of Philadelphia, 1901.
5	Sanborn Fire Insurance Map, 1920.
6	Advertisement in Textile World, December 1918
7	Advertisement in the Official American Textile Directory, 1922
8	USGS Map – Camden Quadrangle, New Jersey-Pennsylvania (1995)
9	Site Plan with National Register Boundary and Exterior Photo Key
10	Mills #1 and #2, First Floor Plan with Photo Key.
11	Mills #1 and #2, Second Floor Plan with Photo Key.
12	Mills #1 and #2, Third Floor Plan with Photo Key.
13	Mills #1 and #2, Fourth Floor Plan with Photo Key.
14	Mill #1, Fifth Floor Plan with Photo Key.

Tioga Mills
Name of Property

Philadelphia County, PA
County and State



USGS Map - Camden Quadrangle - New Jersey-Pennsylvania (1995)

Tioga Mills 3475 Collins Street Philadelphia, Philadelphia County, PA Latitude, Longitude 39.995150, -75.102548

Figure 8 – USGS Map Excerpt

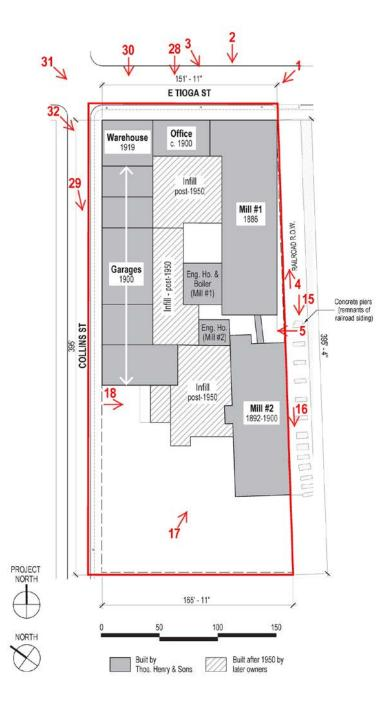


Figure 9 – Site Plan with National Register Boundary and Exterior Photo Key.

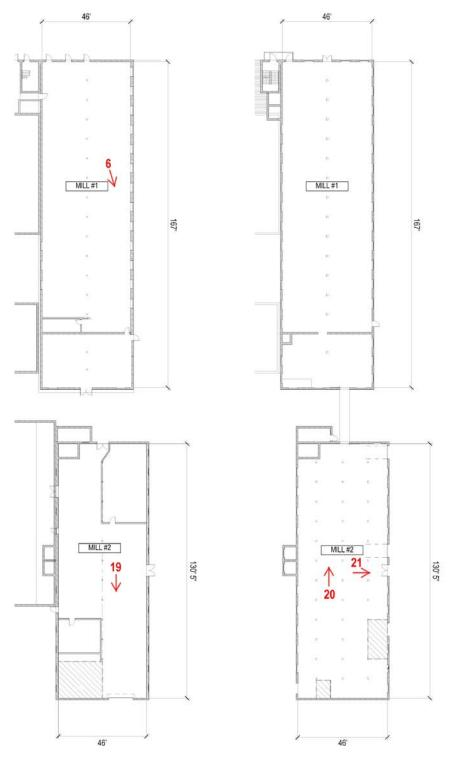


Figure 10 (left) – Mills #1 and #2, First Floor Plan with Photo Key. **Figure 11** (right) – Mills #1 and #2, Second Floor Plan with Photo Key.

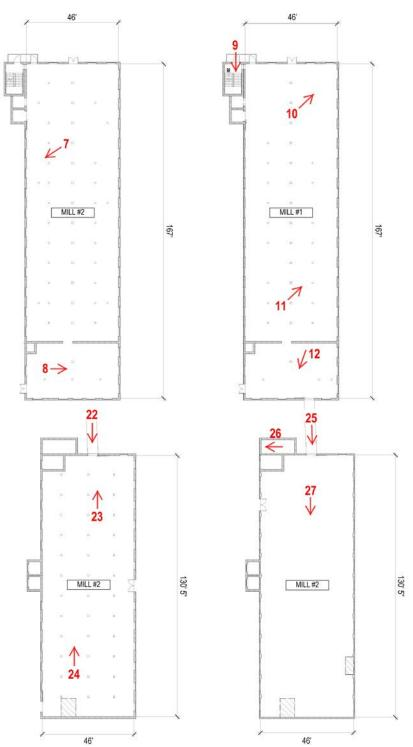


Figure 12 (left) – Mills #1 and #2, Third Floor Plan with Photo Key. **Figure 13** (right) – Mills #1 and #2, Fourth Floor Plan with Photo

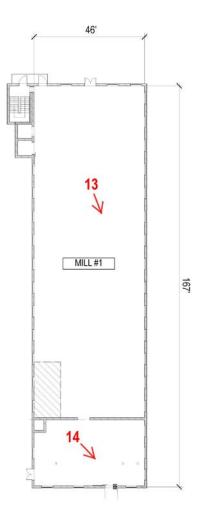


Figure 14 – Mill #1, Fifth Floor Plan with Photo Key.

Paperwork Reduction Act Statement: This information is being collected for applications to the National Register of Historic Places to nominate properties for listing or determine eligibility for listing, to list properties, and to amend existing listings. Response to this request is required to obtain a benefit in accordance with the National Historic Preservation Act, as amended (16 U.S.C.460 et seq.).

Estimated Burden Statement: Public reporting burden for this form is estimated to average 100 hours per response including time for reviewing instructions, gathering and maintaining data, and completing and reviewing the form. Direct comments regarding this burden estimate or any aspect of this form to the Office of Planning and Performance Management. U.S. Dept. of the Interior, 1849 C. Street, NW, Washington, DC.

UNITED STATES DEPARTMENT OF THE INTERIOR NATIONAL PARK SERVICE

NATIONAL REGISTER OF HISTORIC PLACES EVALUATION/RETURN SHEET

Requested Action:	Nomination					
Property Name:	Tioga Mills					
Multiple Name:						
State & County:	PENNSYLVANIA,	Philadelphia				
Date Rece 6/22/202		Pending List: Da 3/2021	ate of 16th Day: [7/23/2021	Date of 45th Day: 8/6/2021	Date of Weekly List: 8/6/2021	
Reference number:	SG100006783					
Nominator:	SHPO					
Reason For Review	:					
Appeal		X PDIL		Text/Data Issue		
SHPO Request		Landso	cape	Photo		
Waiver		National		Map/Boundary		
Resubmission		Mobile Resource		Period		
Other		TCP		Less than 50 years		
		CLG				
X Accept	Return	Rejec	et <u>8/4/2</u>	2021 Date		
Abstract/Summary Comments:	AOS: Industry; PO yarns for Philadelp			Mills was a major բ	producer of cotton	
Recommendation/ Criteria	NR Criterion A.					
Reviewer Lisa Deline			Discipline	Historian		
Telephone (202)354-2239			Date			
DOCUMENTATION	: see attached o	comments : No	see attached SL	.R : No		

If a nomination is returned to the nomination authority, the nomination is no longer under consideration by the National Park Service.

June 22, 2021

Joy Beasley, Keeper National Register of Historic Places National Park Service, US Department of Interior 1849 C Street, NW, Mail Stop 7228 Washington DC 20240

Re: Tioga Mills, Philadelphia, Pennsylvania

Dear Ms. Beasley:

Enclosed please find a pdf version of the true and correct National Register of Historic Places nomination for the above property, including signed first page. Letters of support and tif images will follow in the future. There were no objections received for this property.

The proposed action for this property is listing in the National Register. Our Historic Preservation Board supports the nomination.

If you have any questions regarding the nominations or our request for action, please contact Elizabeth Rairigh via erairigh@pa.gov. Thank you for your consideration of these submissions.

Sincerely,

Andrea L. MacDonald Director, PA SHPO

enc.

ALM/ebr