UNITED STATES DEPARTMENT OF THE INTERIOR NATIONAL PARK SERVICE

NATIONAL REGISTER OF HISTORIC PLACES INVENTORY -- NOMINATION FORM

	DA	TA	SH	IFF	Ť
OR NPS USE ONLY			01		-

RECEIVED MAY 2 3 1977

DATE ENTERED MAY 1 2 1978

NTA NAT		COMPLETE APPLICABL		1.2.2.
NAME	0 000 0 00 0 T		- ~	-
HISTORIC			1 200	
AND/OR COMMON		a start of the start of the	- C. L. C. 121	
1 - 1 - 1	Woodland Park Dis	trict	2.2	A. 2
LOCATION		and the second sec		
STREET & NUMBER			1 aniendel a	E Dale Ats
roughly b	muded by Marshe	ill'& Selly ares. ,	_NOT FOR PUBLICATION	
CITY, TOWN	Ct. D. 1	- · · ·	CONGRESSIONAL DIST	RICT
CTATE	St. Paul	VICINITY OF	4th COUNTY	CODE
STATE	Minnesota	22	Ramsey	123
CLASSIFIC	ATION	110 21	Sec. 20 Sec. 111 35	10 5 2
				in Ar
CATEGORY	OWNERSHIP	STATUS	PRES	ENTUSE
XDISTRICT	PUBLIC	OCCUPIED	AGRICULTURE	MUSEUM
BUILDING(S)	PRIVATE	_UNOCCUPIED	COMMERCIAL	PARK
STRUCTURE	Хвотн	XWORK IN PROGRESS	EDUCATIONAL	X PRIVATE RESIDEN
SITE	PUBLIC ACQUISITION	ACCESSIBLE	ENTERTAINMENT	
OBJECT	_IN PROCESS	_YES: RESTRICTED		
_0000001			GOVERNMENT	SCIENTIFIC
2 2 51	BEING CONSIDERED	YES: UNRESTRICTED NO	INDUSTRIAL	TRANSPORTATION
OWNER OF	PROPERTY	5 3		
NAME	a / 1 a / 5a	\$ A	1 3 1 5 FT	
	(Multiple list	of owners on file a	at Minnesota Histo	orical Society
STREET & NUMBER		0.111	1.01	
STREET & NUMBER	Building 25, Fort	Snelling		
STREET & NUMBER	Building 25, Fort	Snelling	STATE	
	Building 25, Fort	VICINITY OF	STATE Minnesot	a
CITY, TOWN	St. Paul	VICINITY OF		a
CITY, TOWN	1. A	VICINITY OF		a
CITY, TOWN	St. Paul		Minnesot	:a
CITY, TOWN LOCATION COURTHOUSE, REGISTRY OF DEEDS, E	St. Paul	VICINITY OF	Minnesot	:a
CITY, TOWN	St. Paul OF LEGAL DESCI	VICINITY OF RIPTION s - Ramsey County Co	Minnesot	:a
CITY, TOWN LOCATION COURTHOUSE, REGISTRY OF DEEDS,E STREET & NUMBER	St. Paul	VICINITY OF RIPTION s - Ramsey County Co	Minnesot ourthouse	a
CITY, TOWN LOCATION COURTHOUSE, REGISTRY OF DEEDS, E	St. Paul OF LEGAL DESCH TC. Registrar of Deed 15 West Kellogg B	VICINITY OF RIPTION s - Ramsey County Co	Minnesot	a
CITY, TOWN LOCATION COURTHOUSE, REGISTRY OF DEEDS,E STREET & NUMBER	St. Paul OF LEGAL DESCI	VICINITY OF RIPTION s - Ramsey County Co	Minnesot ourthouse	
CITY, TOWN LOCATION COURTHOUSE, REGISTRY OF DEEDS, E STREET & NUMBER CITY, TOWN	St. Paul OF LEGAL DESCH TC. Registrar of Deed 15 West Kellogg B St. Paul	VICINITY OF RIPTION s - Ramsey County Co Lvd.	Minnesot ourthouse STATE	
CITY, TOWN LOCATION COURTHOUSE, REGISTRY OF DEEDS, E STREET & NUMBER CITY, TOWN REPRESEN'	St. Paul OF LEGAL DESCH TC. Registrar of Deed 15 West Kellogg B	VICINITY OF RIPTION s - Ramsey County Co Lvd.	Minnesot ourthouse STATE	
CITY, TOWN LOCATION COURTHOUSE, REGISTRY OF DEEDS, E STREET & NUMBER CITY, TOWN	St. Paul OF LEGAL DESCH TC. Registrar of Deed 15 West Kellogg B St. Paul TATION IN EXIST	VICINITY OF RIPTION s - Ramsey County Co Lvd. TING SURVEYS	Minnesot ourthouse state Minnesot	:a
CITY, TOWN LOCATION COURTHOUSE, REGISTRY OF DEEDS, E STREET & NUMBER CITY, TOWN REPRESEN'	St. Paul OF LEGAL DESCH TC. Registrar of Deed 15 West Kellogg B St. Paul TATION IN EXIST	VICINITY OF RIPTION s - Ramsey County Co Lvd.	Minnesot ourthouse state Minnesot	ta
CITY, TOWN LOCATION COURTHOUSE, REGISTRY OF DEEDS, E STREET & NUMBER CITY, TOWN REPRESEN'	St. Paul OF LEGAL DESCH TC. Registrar of Deed 15 West Kellogg B St. Paul TATION IN EXIST Building the Futu	VICINITY OF RIPTION s - Ramsey County Co lvd. TING SURVEYS re From Our Past/Sta	Minnesot ourthouse STATE Minnesot	ta Sites Survey
CITY, TOWN LOCATION COURTHOUSE, REGISTRY OF DEEDS,E STREET & NUMBER CITY, TOWN REPRESEN' TITLE	St. Paul OF LEGAL DESCH TC. Registrar of Deed 15 West Kellogg B St. Paul TATION IN EXIST	VICINITY OF RIPTION s - Ramsey County Co lvd. TING SURVEYS re From Our Past/Sta	Minnesot ourthouse state Minnesot	ta Sites Survey
CITY, TOWN LOCATION COURTHOUSE, REGISTRY OF DEEDS,E STREET & NUMBER CITY, TOWN REPRESEN' TITLE	St. Paul OF LEGAL DESCH TC. Registrar of Deed 15 West Kellogg B St. Paul TATION IN EXIST Building the Futu 1975/1976-77	VICINITY OF RIPTION s - Ramsey County Co Lvd. TING SURVEYS re From Our Past/Sta _FEDERAL Xs	Minnesot ourthouse STATE Minnesot atewide Historic S	ta Sites Survey
CITY, TOWN LOCATION COURTHOUSE, REGISTRY OF DEEDS, E STREET & NUMBER CITY, TOWN REPRESEN' TITLE DATE	St. Paul OF LEGAL DESCH TC. Registrar of Deed 15 West Kellogg B St. Paul TATION IN EXIST Building the Futu 1975/1976-77	VICINITY OF RIPTION s - Ramsey County Co lvd. TING SURVEYS re From Our Past/Sta	Minnesot ourthouse STATE Minnesot atewide Historic S STATECOUNTYLOCAN	ites Survey nesota Histori
CITY, TOWN LOCATION COURTHOUSE, REGISTRY OF DEEDS, E STREET & NUMBER CITY, TOWN REPRESEN' TITLE DATE DEPOSITORY FOR	St. Paul OF LEGAL DESCH TC. Registrar of Deed 15 West Kellogg B St. Paul TATION IN EXIST Building the Futu 1975/1976-77	VICINITY OF RIPTION s - Ramsey County Co Lvd. TING SURVEYS re From Our Past/Sta _FEDERAL Xs	Minnesot ourthouse STATE Minnesot atewide Historic S	ites Survey nesota Historia

7' DESCRIPTION

DESCRIBE THE PRESENT AND ORIGINAL (IF KNOWN) PHYSICAL APPEARANCE

The Woodland Park District is located west of downtown St. Paul and just north of the Historic Hill District (listed in the National Register). It is roughly a rectangular area with boundaries at Dale Street to the west, Marshall Avenue to the north, and Arundel Street to the east. For the most part the southern boundary follows the southern property lines of residences south of Dayton Avenue. Near Kent Street, the boundary swings down to Selby Avenue to include four buildings. The major streets run east-west so that the majority of the buildings have a north-south axis.

The District is made up of 68 buildings constructed between 1880 and 1924. All but one of these is residential, the exception being the Dayton Avenue Presbyterian Church. Forty-eight percent of the extant buildings were built during the 1880s and only eight percent after 1910. Roughly thirty percent are either brick or stone with masonry bearing walls. The larger proportion, seventy percent, are of wood frame construction. Of these, sixty percent are sided in wood clapboard, twenty-four percent have been resided with asphalt or asbestos, and the remaining sixteen percent have been stuccoed. Twelve distinct styles can be recognized in the district, the predominant one being Queen Anne with more than one-fourth of the buildings in this category.

Marshall Avenue is a one-way street with traffic flow to the west. In 1971 houses on the north side of Marshall between Kent and Mackubin Streets were razed to make room for the construction of the Martin Luther King Center which now occupies the entire block. The Housing and Redevelopment Authority of St. Paul is presently planning to fill in the vacant lots on the north side of Marshall Avenue between Arundel Street and Mackubin Street with houses compatible with those across the street. The south side of Marshall Avenue between Dale and Arundel Streets remains residential with the majority of buildings constructed as single family dwellings.

Dayton Avenue is a one-way running east. The majority of buildings on this street were built as single family dwellings. There has recently been considerable interest in renovating and restoring structures along Dayton Avenue, especially at the node of Datyon Avenue and Kent Street.

Selby Avenue is a busy two-way thoroughfare with a high concentration of commercial buildings. The four buildings facing Selby which are included in the District are multiple-unit residential buildings.

The buildings in the Woodland Park District have been divided into four categories: (1) Pivotal buildings - those which are considered to be excellent examples of an architectural style between 1880 and 1910. (2) Supportive buildings - those which are contemporary in period and compatible in style but do not represent outstanding architecture. This category also includes buildings whose original integrity has been changed by alteration and/or or state of disrepair. (3) Non-contributive buildings - non-contemporary and not of similar size, mass, or materials. (4) Intrusion - a building which detracts from the overall historic character of the District.

UNITED STATES DEPARTMENT OF THE INTERIOR NATIONAL PARK SERVICE

NATIONAL REGISTER OF HISTORIC PLACES **INVENTORY -- NOMINATION FORM**

FOR NPS U	SE ON	LY
RECEIVED	MAY	2 3 1977
DATE ENTE	RED	MAY 1 2 1978

Woodland Park District

ITEM NUMBER 7 PAGE 1

CONTINUATION SHEE	т		ITEM NUMB	ER 7	PAGE	1	
Following is a	listing of	pivotal	buildings	within	the dis	trict:	
The Kenilworth:	223-225	Arundel	Street				
The Lansmere:	231-233	Arunde1	Street				
The Elmwood:	235-237	Arundel	Street		~		

These three nearly identical buildings were designed by Herman Kretz between 1894 and 1895 on the corner of Marshall Avenue and Arundel Street. They were designed as six-unit residences in the Richardsonian mode. Each has a rusticated front facade and and a three-storey wooden porch with columns and spindlework.

The Kenilworth is unique in having rounded corner bays rather than towers flanking the three-storey front porch. This building also differs from the others in the doorway detail where polished granite pilasters with carved sandstone capitals are found on each side of the entrance.

The rusticated front facade of the Lansmere features two rounded corner towers capped by a bracketted cornice with decorative frieze. The doorway to this building is situated under an arch which is supported by polished granite columns.

The Elmwood has two polygonal towers flanking the three-storey porch. In this building, polished granite columns support the entrance lintel.

Captain J.W. Jacobs House: 492 Marshall Avenue

This two and one half storey Queen Anne house was constructed in 1891 by J.H. Healy, a builder who specialized in catalogue designs. Half way up the side of the building runs a wide horizontal band of scalloped shingles. The shingle treatment is repeated in the front gable. The horseshoe shaped entrance portico supports an elaborately carved pediment. Curved brackets run under the eaves.

William Marshall House: 496 Marshall Avenue

This house immediately west of the Captain J.W. Jacobs House was also built in 1891 by J.H. Healy. Although not identical, the two houses share enough of the same detailing to be considered as twins. It is a Queen Anne of two and one half storeys which repeats the elevation of the Captain Jacobs House. Shingle banding can also be found in this building as can the shingled front gable. The most obvious repetition is the ornately carved pediment above the half-front porch. The house features a polygonal corner tower and a secondstorey spindlework portico. William Rainey Marshall was governor of Minnesota

> UNITED STATES DEPARTMENT OF THE INTERIOR NATIONAL PARK SERVICE

NATIONAL REGISTER OF HISTORIC PLACES INVENTORY -- NOMINATION FORM

FOR NPS U	SE ONLY
RECEIVED	MAY 2 3 1977
DATE ENTE	MAY 1 2 1978

	Woodland	Park District				
CONTINUATION SHEET		ITEM NUMBE	R 7	PAGE	2	

from 1866 to 1870. Prior to this he was in real estate and was the developer of Marshall Avenue as part of the Mackubin and Marshall's Addition to St. Paul in 1856. This house was built for him and was his last home in Minnesota before moving to California.

233-235 Mackubin Street, 237-239 Mackubin Street, 512-514 Marshall Avenue

These three Mission style buildings were built at the corner of Mackubin Street and Marshall Avenue between 1907 and 1908. They are of stucco with a polychrome banding of brick running around the base. Basically rectangular in plan, these two-unit buildings are identical except for the treatment of the front facades.

At 233-235 Mackubin Street, the two-storey enclosed front porch is punctuated by rectangular openings on both levels. A tile pent roof extends out from the front and sides of the lower level porch. The parapet and quatrefoil window reflect the Mission influence.

The building at 237-239 Mackubin Street has a two-storey enclosed porch with arched openings supported by squat columns on the first level. The floor of the second storey porch projects slightly outward to give the effect of a balcony. The columns employed here repeat the rhythm of the openings below. A parapet rises above the porch with a quatrefoil window.

At 512-514 Marshall Avenue, the two-storey front porch has rectangular openings on the first level with a tiled pent roof running the full length of the porch. Above is the second storey porch with arched openings. This building also has the Spanish Mission parapet with quatrefoil window.

D.W. Lawler House: 546 Marshall Avenue

Designed in 1889 by John H. Coxhead, this brick residence is an example of the Queen Anne style in its use of a variety of materials. It has a corner polygonal tower with windows linked by horizontal stone banding. The wooden front porch is broken into a one-storey section sheltering the entrance and a two-storey section with intricate spindlework. Scalloped shingles are found on the portico pediment and on the rounded front dormer. On the side of the building is a horseshoe shaped window at stairwell level. Daniel W. Lawler who built the house was mayor of St. Paul from 1908-1910.

> UNITED STATES DEPARTMENT OF THE INTERIOR NATIONAL PARK SERVICE

NATIONAL REGISTER OF HISTORIC PLACES INVENTORY -- NOMINATION FORM

FOR NPS USE ONLY	
MAY 2	3 1977
RECEIVED	
DATE ENTERED	MAY 1'2 1978

Woodland	Park District				
CONTINUATION SHEET	ITEM NUMBER	7	PAGE	3	

A: Bettingen House: 569 Marshall Avenue

This house was built in 1889 in the Queen Anne style. It features a corner tower with onion dome and finial. The tower is decorated with scalloped shingles and once rose above a first storey porch. Scalloped shingles can also be found in the front gable and in wide horizontal bands running along the sides of the building. A shell ornament is located above the middle gable window. The builder of this house, John H. Nickel, constructed a similar house immediately to the west.

L.J. Gates House: 573 Marshall Avenue

Built in 1889 by J.H. Nickel, this house reflects the same basic plan as the A. Bettingen House. It is a Queen Anne of two and one half storeys with a tower rising above the front porch. The tower is shingled and topped with an onion dome and finial. The projecting front gable is decorated with shingles and has a subsidiary gable with vertical siding and leaded glass windows.

F.T. Schroth House: 580 Marshall Avenue

The design of this Georgian Revival house built in 1909 is attributed to John Fischer. It is essentially a two and one half storey rectangular frame building faced in clapboard with a cross gable roof. The wrap-around porch has short fluted columns supported by square sandstone plinths. The gables are prominent and framed with heavy decorative modillions. Within the gables are Palladian windows. The original carriage barn is still extant.

Dayton Avenue Presbyterian Church: 217 Mackubin Street

The Dayton Avenue Presbyterian Church is located on the corner of Dayton Avenue and Mackubin Street. Designed in 1886 by Gilbert and Taylor, it is an excellent example of the Richardsonian style. It is built of rusticated sandstone in a cruciform plan with two cross gables and a corner tower. Entrance is through the stone archways of the two corner porticos. This arch pattern which consists of columns supporting a semi-circular arch is repeated in the openings of the bell tower. The tower has a copper capped spire and pinacles. The sanctuary of the church is unbroken by supporting pillars. It was designed to seat 850 people. The educational unit was added in 1911 after the plan was agreed to by Cass Gilbert. This addition incorporated half-timbering and the same rusticated sandstone as found in the church.

(see continuation sheet page 4)

UNITED STATES DEPARTMENT OF THE INTERIOR NATIONAL PARK SERVICE

NATIONAL REGISTER OF HISTORIC PLACES INVENTORY -- NOMINATION FORM

FOR NPS U	SE ONLY
RECEIVED	MAY 2 3 1977
DATE ENTE	RED MAY 1.2 1978

CONTINUATION SHEET	ITEM NUMBER 7	PAGE	4

J.W. Bishop House: 193 Mackubin Street

The Bishop House is the only example of the French Second Empire style in the District. It is located on the corner of Mackubin Street and Dayton Avenue. Although unrestored at this time and missing the original front porch, it still retains much of its original character. It is a two and one half storey frame building with mansard roof. Special features include carved front doors and stained glass in two of the bays. The window surrounds are ornately carved and include decorative friezes above the windows. Carved pediments top the dormers. The roof line is accented with bracketing and a decorative frieze. Also intact is the front section of the original limestone fence which once surrounded the property. Constructed in 1882, it is the oldest documented building in the District. It was built by General Judson Wade Bishop who fought with Ulysses S. Grant in the Battle of Missionary Ridge in 1863.

Woodland Terrace: 550-556 Dayton Avenue

This Richardsonian eclectic rowhouse was designed by B.J. Buechner in 1888 and has recently been restored. It is a three-storey brick building containing five units, one of which takes in the corner tower and faces onto Kent Street. The Dayton Avenue facade is given vertical emphasis by the use of recessed entrance ways and second storey porches. The building is noteworthy in its use of materials. Cast iron ornamentation decorates the many gables and cupolas, and the brickwork itself is patterned, especially at the third storey. Stone banding runs across the building and ties it together horizontally. The roof is of slate.

James W. Lusk House: 557 Dayton Avenue

This house designed by D.W. Milland is an excellently restored Stick style house. Built in 1884 the two and one half storey building is of irregular plan. The decoration is provided by banding which frames and links the windows horizontally. The wrap-around porch exhibits sawed ornamentation and latticework. Above the decorated porch pediment rises a second storey spindlework porch. The original carriage house is presently being restored.

Philip Reilly House: 565 Dayton Avenue

The Philip Reilly House, built prior to 1885, combines Italianate massing with Eastlake decoration. It has recently been restored and features a wraparound porch with spindlework and sawed ornamentation. Curved brackets decorate the eaves, and the front gable features a decorated bargeboard with a pendant truss. The truncated hip roof is topped by finials.

UNITED STATES DEPARTMENT OF THE INTERIOR NATIONAL PARK SERVICE

NATIONAL REGISTER OF HISTORIC PLACES INVENTORY -- NOMINATION FORM

FOR NPS USE ONLY	
RECEIVED MAY 2	3 1977
DATE ENTERED	MAY 1 2 1978

Woodland	Park	District	
----------	------	----------	--

CONTINUATION SHEET	ITEM NUMBER	7	PAGE	5	
		17			

Dayton Avenue Rowhouse: 568-574 Dayton Avenue

Designed in 1904 by Louis Lockwood, this two and one half storey fourunit brick rowhouse has recently been rehabilitated. It provides a good example of a rowhouse in the Georgian Revival mode. The building plan is symmetrical with two cross gables at either end of the roof and pedimented dormers in between. The cross gables feature broken pediments within which lie three round-headed windows accented by keystones. Stone lintels define the door and window openings.

Adolph Rank House: 606 Dayton Avenue

The Adolph Rank House was built prior to 1885 in the Stick style. The plan is irregular featuring a square tower with pyramidal roof. Horizontal and vertical banding emphasize the window areas, the gables, and the corners of the building. Diagonal stick can be found in the front and the side gables. Classical detailing is expressed in the decorative frieze on tower and porch as well as the porch columns and broken pediment of the front window.

Adolph Kalman House: 611 Dayton Avenue

This two and one half storey brick building was designed in the Richardsonian style in 1890 by William Thomas. Stone banding and lintels define the window areas. The porch features two archways. Patterned brickwork is found on the parapeted front gable and decorates the porch and bay. A three-storey side tower is capped by a conical roof. The house retains its original brick carriage house.

Selby Place: 551-553 Selby Avenue

This four-unit Stick style rowhouse exhibits a symmetrical plan. The centrally placed wooden porch is flanked on either side by a two-storey bay. The horizontal and vertical banding define the bays, gables and dormer, and also the corners of the building. The bracketing found under the eaves emphasizes the window placement. It is also used above the porch and lower bay windows. The building was constructed in 1887 and is now being restored.

Kent Square: 555 Selby Avenue

This 1885 brick Queen Anne has recently been restored. It is a double house which occupies a corner lot. The two facades facing the street feature spindlework porches, a two-storey corner bay with second storey porch, and bracketing under the eaves and across the gables. The gables themselves are decorated with scallopped shingles.

> UNITED STATES DEPARTMENT OF THE INTERIOR NATIONAL PARK SERVICE

NATIONAL REGISTER OF HISTORIC PLACES INVENTORY -- NOMINATION FORM

FOR NPS U	SE ONL	Y.	128			
RECEIVED	MAY	23	1977			
DATE ENTE	RED		MAY	12	1978	

Woodland	Park District		
CONTINUATION SHEET	ITEM NUMBER	7	PAGE 6

Trott/Birch House: 579-581 Selby Avenue

Designed by Herman Kretz and Company in 1890, this house is the only one in the District employing Chateauesque detailing. It is a double house of symmetrical plan. Executed in red brick, this building rises three and one half storeys and is capped by a steep truncated intersecting hip roof of slate. The verticality of the building is emphasized by the dormers which are placed directly above the windows of the lower floors. The finials of the dormer gables further suggest verticality. Basket-arch hood molds can be found over the first and third storey windows.

8 SIGNIFICANCE

PREHISTORIC ARCHEOLOGY-PREHISTORIC COMMUNITY PLANNING LANDSCAPE ARCHITECTURE RELIGION 1400-1499 ARCHEOLOGY-HISTORIC CONSERVATION LAW SCIENCE 1500-1599 AGRICULTURE ECONOMICS LITERATURE SCULPTUR 1600-1699 XARCHITECTURE EDUCATION MILITARY SOCIAL/HU 1700-1799 ART ENGINEERING MUSIC THEATER X1800-1899 COMMUNICATIONS INDUSTRY POLITICS/GOVERNMENT OTHER (SPI X1900- COMMUNICATIONS INVENTION	
PREHISTORIC ARCHEOLOGY-PREHISTORIC COMMUNITY PLANNING LANDSCAPE ARCHITECTURE RELIGION 1400-1499 ARCHEOLOGY-HISTORIC CONSERVATION LAW SCIENCE 1500-1599 AGRICULTURE ECONOMICS LITERATURE SCULPTURI 1600-1699 XARCHITECTURE EDUCATION MILITARY SOCIAL/HU 1700-1799 ART ENGINEERING MUSIC THEATER X1800-1899 COMMERCE EXPLORATION/SETTLEMENT PHILOSOPHY TRANSPOR	IFY)
PREHISTORIC ARCHEOLOGY-PREHISTORIC COMMUNITY PLANNING LANDSCAPE ARCHITECTURE RELIGION 1400-1499 ARCHEOLOGY-HISTORIC CONSERVATION LAW SCIENCE 1500-1599 AGRICULTURE ECONOMICS LITERATURE SCULPTURE 1600-1699 XARCHITECTURE EDUCATION MILITARY SOCIAL/HU 1700-1799 ART ENGINEERING MUSIC THEATER	ATION
PREHISTORIC ARCHEOLOGY-PREHISTORIC COMMUNITY PLANNING LANDSCAPE ARCHITECTURE RELIGION 1400-1499 ARCHEOLOGY-HISTORIC CONSERVATION LAW SCIENCE 1500-1599 AGRICULTURE ECONOMICS LITERATURE SCULPTURE	
PREHISTORICARCHEOLOGY-PREHISTORICCOMMUNITY PLANNINGLANDSCAPE ARCHITECTURERELIGION 1400-1499ARCHEOLOGY-HISTORICCONSERVATIONLAWSCIENCE	ANITARIAN
PREHISTORICARCHEOLOGY-PREHISTORICCOMMUNITY PLANNINGLANDSCAPE ARCHITECTURERELIGION	
AREAS OF SIGNIFICANCE - CHECK AND SUSTIFIT BELOW	
PERIOD AREAS OF SIGNIFICANCE CHECK AND JUSTIFY BELOW	

STATEMENT OF SIGNIFICANCE

The Woodland Park District is significant in its representation of the major architectural styles in vogue in Minnesota between 1880 and 1910. Twelve distinct styles can be recognized in the buildings of the District, some having been executed by prominent local architects and others by catalogue builders.

The Woodland Park District is made up of the Selby, McClung, and Vanmeter's Addition (1857) and portions of the Mackubin and Marshall's Addition (1855) and the Woodland Park Addition (1870). These first two additions were platted early in the history of the city of St. Paul when speculation in real estate was at its peak. This period was followed by the panic of 1857 and depressed real estate value. It was not until after the Civil War when the money market was easy and the railroads were being built that people began moving into the District in any numbers.

As the city of St. Paul grew, the population pushed up St. Anthony Hill, the river bluff upon which the District is located. Certain areas along the edge of the bluff, namely Summit Avenue, were considered very fashionable ever since Henry Rice, one of St. Paul's leading citizens, built his home there in 1870.

The eastern end of Dayton Avenue where it met Summit also attracted many prominent St. Paul families. It had had some notable residents even before the Civil War, but with the economic boom of the 1870s, many of the city's wealthy built large homes in the area. It was only a matter of time until the population expanded further westward, especially down Dayton Avenue. The Woodland Park Addition was bought at this time for \$9,000, platted and sold five months later for \$20,000.

Whereas the wealthy and prominent lived on or near Summit Avenue, the Woodland Park District attracted professional people, owners of small businesses, clerks, and skilled laborers. One of the first residents was Edward Webb, a lawyer who built at 482 Marshall Avenue in 1867 and lived there until 1890. The house has since been razed. John M. Carlson, the building contractor who built the second State Capitol, was another early resident of the area. In 1871 he built a home for himself at 486 Dayton Avenue which is no longer extant. He later built four other houses across the street on the north side of Dayton Avenue which are still standing.

(see continuation sheet - page 7)

9 MAJOR BIBLIOGRAPHICAL REFERENCES

see continuation sheet - page 8

GEOGRAPHICAL	DATA approx. 30 acr	es		
LITH DEFENSIONS	ontinuation sheet			
		BL LL ZONE EAS DL LL		
VERBAL BOUNDARY DESCR	RIPTION			
see continuation sheet	t - page 9			1 () () () () () () () () () (
4 <u>-</u>			1. 1	liter a
LIST ALL STATES AND	COUNTIES FOR PROPER	RTIES OVERLAPPING S	TATE OR COUNTY B	OUNDARIES
STATE	CODE	COUNTY		CODE
				CODE
NAME/TITLE Charles W. Nelson, Arc ORGANIZATION	chitectural Histor		DATE	ern^
FORM PREPARED NAME/TITLE Charles W. Nelson, Arc ORGANIZATION Minnesota Historical S	BY	ian/Peggy Lindoo	DATE 31 March	ern^
FORM PREPARED NAME/TITLE Charles W. Nelson, Arc ORGANIZATION	BY chitectural Histor Society/Old Town R	ian/Peggy Lindoo estoration, Inc.	DATE	ern 1977
FORM PREPARED NAME / TITLE Charles W. Nelson, Arc ORGANIZATION Minnesota Historical S STREET & NUMBER Building 25, Fort Snel CITY OR TOWN	BY chitectural Histor Society/Old Town R	ian/Peggy Lindoo estoration, Inc.	DATE 31 March TELEPHONE 612-726- STATE	ern 1977 1171
FORM PREPARED NAME/TITLE Charles W. Nelson, Arc ORGANIZATION Minnesota Historical S STREET & NUMBER Building 25, Fort Snel CITY OR TOWN St. Paul/St. Paul	BY <u>chitectural Histor</u> <u>Society/Old Town R</u> <u>lling/158 Farringt</u>	ian/Peggy Lindoo estoration, Inc. on Street	DATE 31 March TELEPHONE 612-726- STATE Minnesot	ern 1977 1171 a
FORM PREPARED NAME/TITLE Charles W. Nelson, Arc ORGANIZATION Minnesota Historical S STREET & NUMBER Building 25, Fort Snel CITY OR TOWN St. Paul/St. Paul STATE HISTORIC	BY <u>chitectural Histor</u> <u>Society/Old Town R</u> <u>lling/158 Farringt</u> PRESERVATIO	ian/Peggy Lindoo estoration, Inc. on Street	DATE 31 March TELEPHONE 612-726- STATE Minnesot CERTIFICATI	ern 1977 1171 a
FORM PREPARED NAME/TITLE Charles W. Nelson, Arc ORGANIZATION Minnesota Historical S STREET & NUMBER Building 25, Fort Snel CITY OR TOWN St. Paul/St. Paul STATE HISTORIC THE EVAL	BY Chitectural Histor Society/Old Town R Lling/158 Farringt PRESERVATIO UATED SIGNIFICANCE O	ian/Peggy Lindoo estoration, Inc. on Street ON OFFICER C FTHIS PROPERTY WIT	DATE 31 March TELEPHONE 612-726- STATE Minnesot CERTIFICATI THIN THE STATE IS:	ern 1977 1171 a
1 FORM PREPARED NAME/TITLE Charles W. Nelson, Arc ORGANIZATION Minnesota Historical S STREET & NUMBER Building 25, Fort Snel CITY OR TOWN St. Paul/St. Paul 2 STATE HISTORIC	BY Chitectural Histor Society/Old Town R Lling/158 Farringt PRESERVATIO UATED SIGNIFICANCE O	ian/Peggy Lindoo estoration, Inc. on Street	DATE 31 March TELEPHONE 612-726- STATE Minnesot CERTIFICATI	ern 1977 1171 a
1 FORM PREPARED NAME / TITLE Charles W. Nelson, Arc ORGANIZATION Minnesota Historical S STREET & NUMBER Building 25, Fort Snel CITY OR TOWN St. Paul/St. Paul 2 STATE HISTORIC THE EVAL	BY <u>chitectural Histor</u> <u>Society/Old Town R</u> <u>lling/158 Farringt</u> PRESERVATIO UATED SIGNIFICANCE O STA Preservation Officer for the r inclusion in the National	ian/Peggy Lindoo estoration, Inc. on Street ON OFFICER O F THIS PROPERTY WIT TE National Historic Preser Register and certify the	DATE 31 March TELEPHONE 612-726- STATE Minnesot CERTIFICATI THIN THE STATE IS: LOCAL X rvation Act of 1966 (F	ern 1977 1171 a ON
FORM PREPARED NAME / TITLE Charles W. Nelson, Arc ORGANIZATION Minnesota Historical S STREET & NUMBER Building 25, Fort Snel CITY OR TOWN St. Paul/St. Paul St. Paul/St. Paul STATE HISTORIC PRESERVATION OF	DBY Chitectural Histor Society/Old Town R Lling/158 Farringt PRESERVATIO UATED SIGNIFICANCE O STA Preservation Officer for the r inclusion in the National y the National Park Service FFICER SIGNATURE	ian/Peggy Lindoo estoration, Inc. on Street ON OFFICER O F THIS PROPERTY WIT TE National Historic Preser Register and certify the	DATE 31 March TELEPHONE 612-726- STATE Minnesot CERTIFICATI THIN THE STATE IS: LOCAL X rvation Act of 1966 (F	ern 1977 1171 a ON
FORM PREPARED NAME / TITLE Charles W. Nelson, Arc ORGANIZATION Minnesota Historical S STREET & NUMBER Building 25, Fort Snel CITY OR TOWN St. Paul/St. Paul St. Paul/St. Paul STATE HISTORIC PRESERVATION OF TITLE RUSSell W. Frice	DBY Chitectural Histor Society/Old Town R Lling/158 Farringt PRESERVATIO UATED SIGNIFICANCE O STA Preservation Officer for the rinclusion in the National y the National Park Service FFICER SIGNATURE Lay	ian/Peggy Lindoo estoration, Inc. on Street ON OFFICER O F THIS PROPERTY WIT TE National Historic Preser Register and certify the	DATE 31 March TELEPHONE 612-726- STATE Minnesot CERTIFICATI THIN THE STATE IS: LOCAL X rvation Act of 1966 (F	ern 1977 1171 a ON
FORM PREPARED NAME / TITLE Charles W. Nelson, Arc ORGANIZATION Minnesota Historical S STREET & NUMBER Building 25, Fort Snel CITY OR TOWN St. Paul/St. Paul St. Paul/St. Paul STATE HISTORIC PRESERVATION OF TITLE RUSSell W. Frice	DBY Chitectural Histor Society/Old Town R Lling/158 Farringt DRESERVATION UATED SIGNIFICANCE O STA Preservation Officer for the rinclusion in the National w the National Park Service FFICER SIGNATURE Lley Preservation Offi	ian/Peggy Lindoo estoration, Inc. on Street ON OFFICER O F THIS PROPERTY WIT TE National Historic Prese Register and certify the sell W	DATE 31 March TELEPHONE 612-726- STATE Minnesot CERTIFICATI THIN THE STATE IS: LOCAL X Trvation Act of 1966 (F at it has been evalua Truelle DATE	ern 1977 1171 a ON

UNITED STATES DEPARTMENT OF THE INTERIOR NATIONAL PARK SERVICE

NATIONAL REGISTER OF HISTORIC PLACES INVENTORY -- NOMINATION FORM

FOR NPS USE ONLY	
RECEIVED MAY 2	3 1977
DATE ENTERED	MAY 1 2 1978

Woodland Park District					
CONTINUATION SHEET	ITEM NUMBER	8	PAGE	7	

Another early property to be acquired in the District was the lot on the northwest corner of Mackubin Street and Dayton Avenue. This was purchased in 1871 by the Presbyterian Churches of St. Paul for the purpose of establishing a Mission Sunday School and Church on St. Anthony Hill. The church fathers had assumed correctly that the city would expand into this area and that there would be a need for a church. It was to be the first church of any denomination to be built on the Hill. A wooden structure was completed in 1873 and replaced in 1886 by the present sandstone structure.

In 1882 General Judson Wade Bishop acquired six lots and built a large home which still stands on the corner of Dayton Avenue and Mackubin Street. General Bishop, a veteran of the Civil War, engaged in railroad construction and later was the president of the St. Paul Trust Company. By 1885 when the Hopkins Insurance Atlas was printed, there were 44 residences within the District, 18 of which are still extant. This was the year that the District saw its greatest building boom.

Settlement and building in the area continued through the turn of the century, slowing during the Depression years of 1893-1897 and all but stopping in 1910 for lack of vacant land. The Great Depression of the 1930s changed the life style of many families in the District. Because of the financial situation, some people had to share their living space with other families and some houses stood vacant.

Following World War II there was an acute housing shortage, and many houses in the area were divided up into smaller units to accommodate the growing population of the city. Rapidly growing suburbs also attracted many people. These factors caused a rapid turnover of people and homes which resulted in an unstable community. Because a single family home suddenly became a cut up residence, people who had once known their neighbors no longer knew who lived next door.

During the 1950s and 60s, some large family houses were being abandoned because few people were interested or able to maintain them as single family residences. Some of the subdivided homes served as boarding houses or multiple-family dwellings. Organizations looking for community based centers purchased several large homes.

The introduction of urban renewal and the construction of Interstate 94 in the 1960s further changed the physical, social, and economic character of the area. It was in response to these conditions in the late 1960s and early 1970s that organizations within the general area were created for the purpose of restoring homes and stabilizing the area. Since 1975 alone, eleven buildings in the District have undergone restoration or rehabilitation.

UNITED STATES DEPARTMENT OF THE INTERIOR NATIONAL PARK SERVICE

NATIONAL REGISTER OF HISTORIC PLACES INVENTORY -- NOMINATION FORM

FOR NPS U	SE ONLY	
RECEIVED	MAY 2 3 1977	
DATE ENTE	RED WAY 1 2 1978	

Woodland Park District
CONTINUATION SHEET ITEM NUMBER 9 PAGE 8
Andrews, Christopher, C., ed. <u>History of St. Paul, Minnesota</u> , Syracuse, N.Y.: D. Mason, 1890.
Biographical Files, Northwest Architectural Archives, University of Minnesota, Minneapolis, Minnesota.
Bliss, Frank C., <u>St. Paul, Its Past and Present</u> , St. Paul; F.C. Bliss Publishing Co., 1888.
Building the Future from Our Past, St. Paul: Old Town Restoration, Inc., 1975.
Burnquist, Joseph A.A., ed. <u>Minnesota and Its People</u> , 4 vols., Chicago: S.J. Clarke Publishing Co., 1924.
Castle, Henry A., <u>History of St. Paul and Vicinity</u> , 3 vols., Chicago & New York: Lewis Publishing Co., 1912.
County Recorder, Ramsey Courty Courthouse, St. Paul, Minnesota.
The Dual City Blue Books, St. Paul, 1885-1910.
Hopkins, G.M., <u>Atlas of the City of St. Paul, Minnesota from Official Records and</u> <u>Private Plans</u> , Philadelphia: G.M. Hopkins Co., 1884.
Koeper, H.F., Historic St. Paul Buildings, St. Paul: St. Paul City Planning Board, 1964.
Little Sketches of Big Folks, St. Paul: R.L. Polk & Co., 1907.
Marquis, Albert N., ed. The Book of Minnesotans, Chicago: A.N. Marquis & Co., 1907.
Minnesota Manuscript Census Schedules, 1875, 1885, Ramsey County, in the Minnesota Historical Society, St. Paul
Pyle, J.G., ed. Picturesque St. Paul, St. Paul: Northwestern Photo Co., 1888.
Perry, Harriet, ed. <u>Dayton Avenue Presbyterian Church Centennial Celebration</u> , <u>1874-1974</u> , St. Paul: Dayton Avenue Presbyterian Church, 1974.
St. Paul Building Permits, 1882-1925. Community Services Department, Building Inspection, St. Paul City Hall, St. Paul, Minnesota.
St. Paul City Directories, St. Paul: 1863-1920.
Upham, Warren and Rose B. Dunlap, comp. "Minnesota Biographies, 1655-1912," <u>Minnesota Historical Society Collections</u> , vol. 14 (1912).
Williams, J. Fletcher, "A History of the City of St. Paul, and of the County of Ramsey, Minnesota," <u>Minnesota Historical Society Collections</u> , vol. 4 (1876).

> UNITED STATES DEPARTMENT OF THE INTERIOR NATIONAL PARK SERVICE

NATIONAL REGISTER OF HISTORIC PLACES INVENTORY -- NOMINATION FORM

FOR NPS U		
RECEIVED	MAY	2 3 1977
DATE ENTE	RED	MAY 1.2 1978

Woodland	Park District				
CONTINUATION SHEET	ITEM NUMBER	10	PAGE	9	

Beginning at the center line of the intersection of Arundel Street and Marshall Avenue; thence southerly along this center line to its intersection with the extension of the southerly lot line of 442 Dayton Avenue; thence westerly along this line to the easterly lot line of 182 Kent Street; thence southerly along this line to the intersection of its extension with the center line of Selby Avenue; thence westerly along the center line of Selby Avenue to its intersection with the extension of the westerly lot line of 579-81 Selby Avenue: thence northerly along this line to its intersection with the southerly lot line of 580 Dayton Avenue; thence westerly along the extension of this line to its intersection with the center line of Dale Street; thence northerly along the center line of Dale Street to its intersection with the extension of the center line of the alley between Dayton Avenue and Marshall Avenue; thence easterly along this line to the westerly lot line of 600 Marshall Avenue; thence northerly along this line to its intersection with the center line of Marshall Avenue; thence easterly along the center line of Marshall Avenue to its intersection with the extension of the westerly lot line of 573 Marshall Avenue; thence northerly along this line to its intersection with the northerly lot line of 573 Marshall Avenue; thence easterly to the intersection of the extension of this line with the center line of Kent Street; thence southerly along the center line of Kent Street to its intersection with the center line of Marshall Avenue; thence easterly along the center line of Marshall Avenue to the point of beginning.

UNITED STATES DEPARTMENT OF THE INTERIOR NATIONAL PARK SERVICE

NATIONAL REGISTER OF HISTORIC PLACES INVENTORY -- NOMINATION FORM

3 1977	
And the state of t	3 1977 MAY 1 2 1978

	Woodland	Park	District
--	----------	------	----------

CON	TINUATION SHEET	ITEM NUMBER	10	PAGE	10
A	15 / 490670 / 4977040				
В	15 / 490670 / 4976860				
С	15 / 490320 / 4976800				
D	15 / 490180 / 4976800				
E	15 / 490060 / 4976860				
F	15 / 490060 / 4976980				
G	15 / 490200 / 4977080				
н	15 / 490280 / 4977080				

Owners

- Hyman Sigal 972 West 7th Street St. Paul, Mn 55102
- Honnen & Weiss 707 Degree of Honor Building St. Paul, Mn 55101
- JMM, Inc 3297 Owasso Heights Road St. Paul, Mn 55112
- Ramsey Hill Properties 235-237 Arundel St. Paul, Mn 55102
- Howard Kleinman & The Laurel Company 6832 Columbus Avenue Minneapolis, Mn 55423
- People, Inc. 197 Kent St. Paul, Mn 55102
- Sunrise Creations, Inc. Forshay Tower, 12th Floor Minneapolis, Mn 55402
- Ms. Florence Cedarholm 569-571 Selby St. Paul, Mn 55102
- Mr. Henry Bott 1871 Lincoln St. Paul, Mn 55105
- Mr. N.B. Lancelot 193 MacKubin St. Paul, Mn 55104
- Ms. Winifred M. Stenson 218-220 MacKubin St. Paul, Mn 55103
- Delmar Ziebart & Greg Sedbrook 461 Holly Avenue St. Paul, Mn 55102
- Mr. Ernest Hauge 239 MacKubin St. Paul, Mn 55102
- Ms. Virginia Arrigoni 1898 Dayton Avenue St. Paul, Mn 55104

Property Location

475 Dayton

601 Dayton

611 Dayton 617 Dayton

235-237 Arundel

223-225 Arundel 231-233 Arundel

197 Kent

555 Selby

569-571 Selby

221 Mackubin

193 MacKubin

218-220 MacKubin

233-235 MacKubin

237-239 MacKubin

579-581 Selby

Owners

Mr. John F. Ryan 2389 Margaret Street South North St. Paul, Mn 55109

- Shattuch School Faribault, Minnesota 55021
- Mr. Clarence Lindeke 674 Smith Avenue St. Paul, Mn 55107
- Mr. Albert B. Johnson 492 Marshall Avenue St. Paul, Minnesota 55102
- Ms. Celia Lee 496 Marshall Avenue St. Paul, Mn 55102
- Mr. Ronald Collins 15 North 16th Street Mpls, Mn 55403
- Mr. Robert C. Johnson 520 Marshall St. Paul, Mn 55102
- Ms. Lucy Weber 528 Marshall St. Paul, Mn 55102
- Mr. Thomas McCormick 530 Marshall Avenue St. Paul, Mn 55118
- Mr. Reuben B. Peterson 534 Marshall St. Paul, Mn 55102

Ms. Monica Erier Steve Grochala 400 Minnesota Bldg 546 Marshall St. Paul, Mn 55101 St. Paul, Mn 55102

Mr. Lorne W. Bell 1907 Juliet St. Paul, Mn 55105

Marvin & Henrietta York 405 Hoyt Avenue St. Paul, Mn 55117 Property Location 460 Marshall

478 Marshall

486 Marshall

492 Marshall

496 Marshall

512-514 Marshall Avenue

520 Marshall

528 Marshall

530 Marshall

534 Marshall

546 Marshall

565 Marshall

566 Marshall

Owners

Mr. Richard J. Furlong 1456 Lincoln St. Paul, Mn 55105

Mr. Otto Adrian Christianson 51 Hackberry Hill Long Lake, Minnesota 55356

Orion & Rose Sveiven 580 Marshall Avenue St. Paul, Mn 55102

Mr. John A. Preston 584 Marshall St. Paul, Minnesota 55102

Ms. Emma M. Cuturia 600 Marshall Avenue St. Paul, Minnesota 55102

Virginia Street Properties, Inc. 121 Virginia Street St. Paul, Mn 55102

Victor & Inez Vik 2118 Midlothian Road St. Paul, Mn 55113

Carl & Eugene Pedro 770 East Viking Drive St. Paul, Mn 55117

Mr. Gary Messerich 201 Stanley Avenue South St. Paul, Mn 55107

Ms. Gloria Johnson 1921 Drew Avenue Mpls, Mn 55416

Hilding Kisch 472 Dayton St. Paul, Mn 55102

Mr. Craig Dahlstrom 481 Dayton St. Paul, Mn 55102

Ms. Maureen McAvey 485 Dayton St. Paul, Mn 55102 569 Marshall 573 Marshall

Property Location

580 Marshall

584 Marshall

600 Marshall

625 Marshall

442 Dayton

443 Dayton

450-452 Dayton

469 Dayton

472 Dayton

481 Dayton

485 Dayton

Owners

- Ms. Elma Schaver 497 Dayton St. Paul, Mn 55102
- Capital Contract Inc. 415 New York Building St. Paul, Mn 55101
- Josephine and Raymond Herbst 492 Dayton Avenue St. Paul, Mn 55102
- Mr. August Macey 496-498 Dayton 1810 MARSHALLAVE. St. Paul, Mn 55102
- Geneviere Arias 518 Dayton St. Paul, Mn 55102
- C.G. Rein Company 419 Commerce Building St. Paul, Minnesota 55101
- Mr. James Thomas 536 Dayton St. Paul, Mn 55102
 - Gale Smack 689 Laurel St. Paul, Mn 55104
- Damian Hillseth 549 Dayton St. Paul, Mn 55102
- Mr. John Rupp 121 Virginia Street St. Paul, Mn 55102
- Ms. Mabel Cochran 557 Dayton St. Paul, Mn 55102
- Richard Paul Foundation for Retarded Children 565 Dayton 565 Dayton St. Paul, Mn 55102
- Phillip Miller & Judith Sevada 568-574 Dayton St. Paul, Mn 55102

490 Dayton

Property Location

492 Dayton

487 Dayton

496-498 Dayton

518 Dayton

524 Dayton

536 Dayton

548 Dayton

549 Dayton

550-556 Dayton

557 Dayton

568-574 Dayton

4

Owners

Ms. Marjorie Toliver 590 Dayton St. Paul, Mn 55102

E. Wiblishaver, Attorney 810 Pioneer Building St. Paul, Mn 55101

Ms. Mary Chisolm 606 Dayton St. Paul, Mn 55102

Mr. George Blank 75 Mounds Blvd. St. Paul, Mn 53106

Mr. Stephen Barthold 614 Dayton St. Paul, Mn 55102

Lina Osborne 528 Dayton St. Paul, Mn 55102

Tyrone Burkett, Pastor Dayton Avenue Presbyterian Church 217 MacKubin St. Paul, Mn 55102

Mr. George A. Berglin 2963 North Victoria St. Paul, Mn 55113

A. Kamish Company 6010 Concord Blvd. East Inver Grove Heights, Mn 55075

Mr. John C. McLaughlin 633 Holly Avenue St. Paul, Mn 55104

Mr. John McAfee 541 Dayton St. Paul, Mn 55102

Walley and Martha Dubi 541 Dayton Avenue St. Paul, Mn 55102 590 Dayton

Property Location

580 Dayton

606 Dayton

587 Dayton

614 Dayton

528 Dayton

217 McKubin

461 Dayton

Lot 1, Block 2 of Woodland Park Addition

Lot 12, Block 2 of Selby, McClung & Vanmeter's Addition

541 Dayton

541 Dayton

Owners

Property Location

TZ 464 Dayton

44

4

5554

44456

6

Joseph & Sara Areand MR. DONALD FRITZ 464 Dayton 464 Dayton Ave St. Paul, Mn 55:02 ST. Paul, Mn 55:02

464-468 Dayton

Dawn & Cyril Knox 464 Dayton St. Paul, Mn 55102

594 Marshall

Mr. George E. Lewis 594 Marshall St. Paul, Mn 55102

Housing and Redevelopment Authority 55 East 5th Street St. Paul, Mn 55101

Richard L.	Brubacher
Commissione	r
Department	of Administration
State of Mi	nnesota
Administrat	ion Blvd., Room 208
St. Paul. M	innesota 55101

Craig Kercheal 55 4 555 Dayton St. Paul, Mn 55102

> Franz Hall 557 Dayton St. Paul, Mn 55102

Me. PAUL Goldberg 555 Selby ST. PAUL, Mn 55102

Courtney & Susan BRAZIL 551 Selby ST. PAUL, Mn 55102

70	Marshall	527 Dayton
74	Marshall	533 Dayton
82	Marshall	538 Dayton
52	Marshall	575 Dayton
74	Marshall	579 Dayton
92	Marshall	582 Dayton
44	Dayton	584 Dayton
62	Dayton	585 Dayton
82	Dayton	591 Dayton
95	Dayton	594 Dayton
95	Dayton	618 Dayton
00	Dayton	573 Selby
05	Dayton	Property east of
10	Dayton	462 Dayton

464-466 Marshall 476 Dayton

555 Dayton 554

557 Dayton

555 Selby (176 KeNP)

551 Selby

Selby, McClung & Vanmeter's

West 50 ft of East 60 ft of

(Ex El0 ft) Lot 31, Block 1

S 97.25 ft of W1 of Lot 32 S

North 63 ft of Lots 1, 2, 3

Ex E 30 ft Lot 5 and all of

and 4, Blk 1

Lot 6, Blk 1

Lot 13, Block 2

Lot 7, Block 2

97.25 ft of Lot 33, B1k 1

Lot 34, East 1/2 of Lot 32 &

487 Dayton George F.and Clara S Miller c/p Elma R. Schauer 487 Dayton Avenue

Housing and Redevelopment Authority 497 Dayton

235-37 Arunde1

460 Marshall 2165 Bittersweet Lane North St. Paul, 55109 c/o John F. Ryan (no Current Address)

Capitol Contracts Inc. 490 Dayton c/o Paul B. and Beatrice Clark 490 Dayton Avenue

3114 Glen Road, Newport 55055 c/o Robert E. and Cindy Kuschel 464 Dayton Avenue

Joseph J. and Sara Arcand Lot 8, Block 2 Cyril J and Dawn M Knox 468 Dayton Avenue

Gary J Messerich 201 Stanley West St. Paul, MN 55118 W 1 of Lot 3 and all of Lot 4

Woodland Park Addition

Lot 4, Block 4

Block 2

Lot 11, Blk 4

S 81 ft of Lot 10, Blk 4 176 Kent Paul W. Goldberg 457 Holly Avenue.

450-52 Dayton

551 & 555 Selby

528 Dayton

Lisa G. Osborne 706 Edmund Avenue

John R. Rupp/fee

1202 Foshey Tower Mpls, MN 55401

c/o Sunrise Creations Inc.

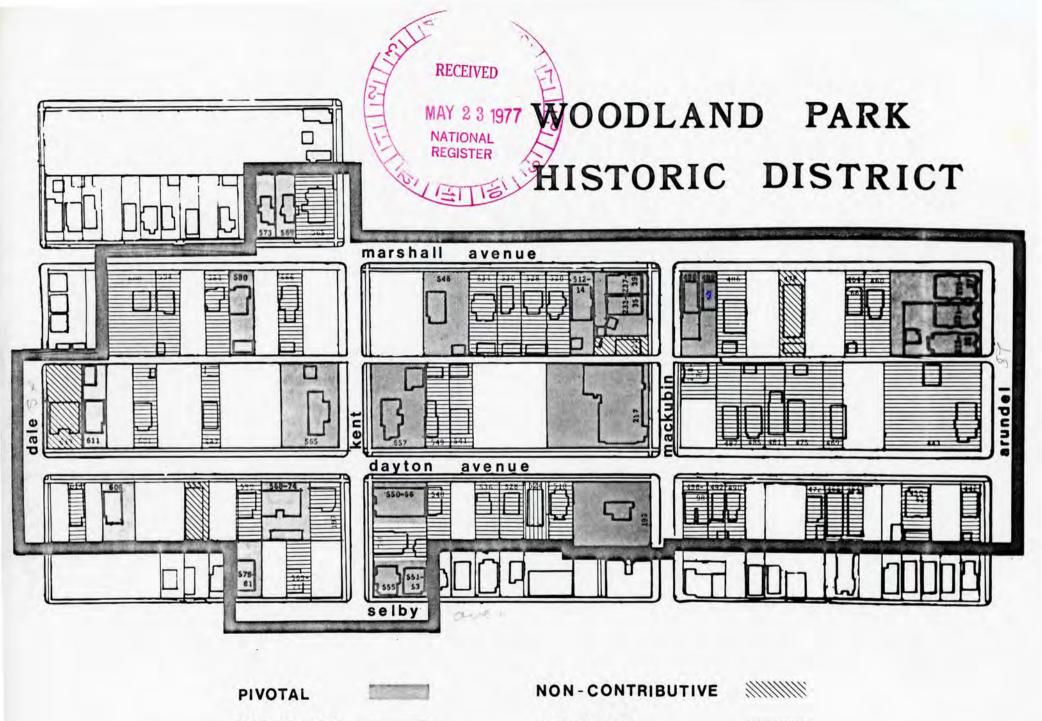
464 Dayton

468 Dayton

Donald F. Fritz

Una G. Jacobson

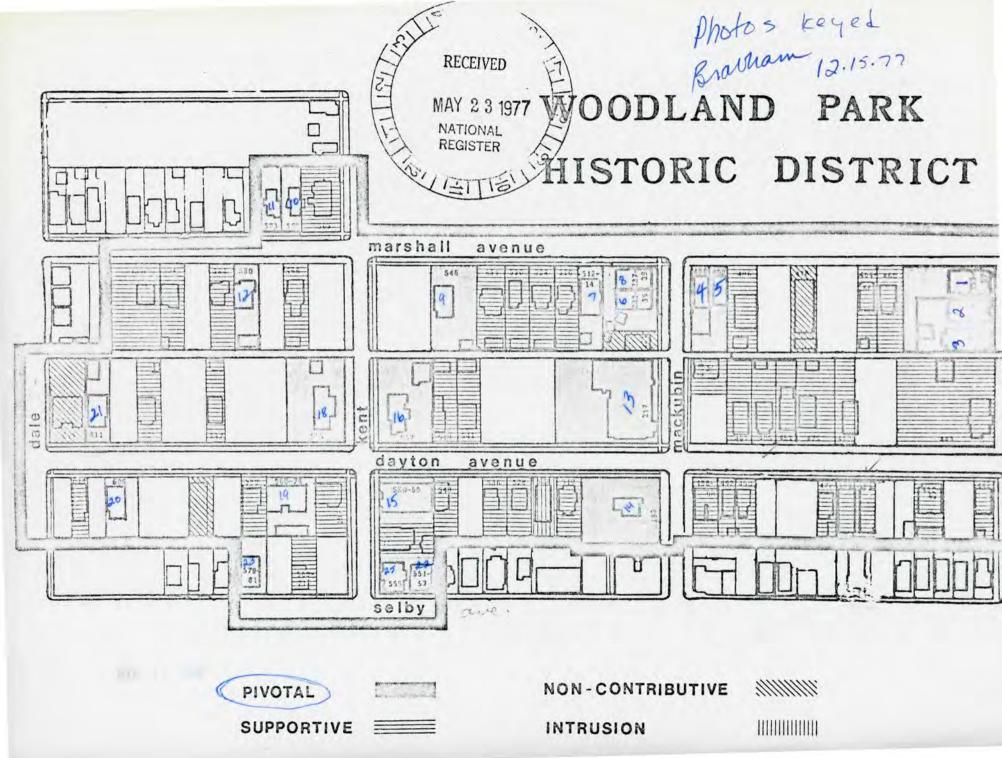
Dacotah Investments 600 Empire Bldg



SUPPORTIVE

INTRUSION

Do not film MAY 1 2 1978



01 100 Ċ 1.0 34 ol1 pj de. MAY 1 2 1978



Woodland Park Historic District 566 Marshall Avenue St. Paul, Minnesota MAY 12 1978 Peggy Lindoo 1977 Minnesota Historical Society 690 Cedar Street St. Paul, Minnesota NE perspective (Supportive Bldg.) 17A/86495-1

0 1978

FEB

No

REGISTER

RECEIVED

RAMSEY County

1 2 2 3

PROPERTY OF THE NATIONAL REGISTER

COMMENTAL METERS 「現代の語の」



Woodland Park Historic District 565 Marshall Avenue St. Paul, Minnesota NATIC: 151 Peggy Lindoo MAS 1977 Minnesota Historical Society 0 690 Cedar Street H St. Paul, Minnesota Z SE perspective (Supportive 1dg.) 16A/86495-1 Les Romsey County wil IN

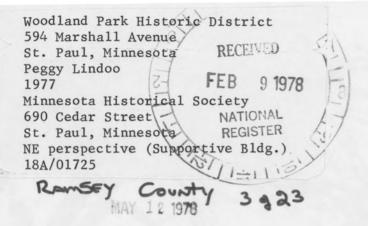
2 2 23

ONLY. SOLD WITHOUT WRITTEN PERMISSION. DUCED OR

60

86495





FROM THE COLLECTIONS OF THE MINNESOTA CARE SOCIETY THIS PHOTOS FOR REFERENCE USE TOMOUSE WATCHINGTON PERMISSION SOLD WATCHINGTON PERMISSION

2.24



Woodland Park Historic District 490 Dayton Avenue -11 St. Paul, Minnesota Peggy Lindoo MAY 1 2 1978 1977 Minnesota Historical Society Minnesota Historical Society 690 Cedar Street St. Paul, Minnesota NE perspective (SupportiverBldg,) 4 8A/01623 Romsey County NI

FROM THE COLLECTIONS OF THE MINNESCON CAL SOCIETY IS SHOT TO A STREAM SOCIETY ONLY IN THOUS WATTEN PERMISSION.



Woodland Park Historic District 487 Dayton Avenue St. Paul, Minnesota Peggy Lindoo MAY R 1978 1977 Minnesota Historical Society 7A/01623 4 RANGEY County 5 2

P:4

FROM THE COLLECTIONS OF THE MINNEY AND SOCIETY IS THE COLLECTIONS OF THE SOLD WITHOUT WALLEN PERMISSION.



Woodland Park Historic District 464-68 Dayton Avenue St. Paul, Minnesota MAY 1 2 1978 Peggy Lindoo Minnesota Historical Society 690 Cedar Street 9 197 690 Cedar Street St. Paul, Minnesota NW perspective (Supportive Bleg.) 1977 154/01623 FEB 15A/01623 REMSEY Count 60 NI

FROM THE COLLECTIONS OF THE MINISTSON A CONTENT SOCIETY THIS PROVIDE A CONTENT ONLY. IN A 14 CONTENT OF THE OF THE ONLY. IN A 14 CONTENT OF THE OF THE SOLD WITHOUT ALL PLANISSION.



Woodland Park Historic District 485 Dayton Avenue MAY 1 2 1978. St. Paul, Minnesota Peggy Lindoo 00 Minnesota Historical Society REGISTER 690 Cedar Street 0 St. Paul, Minnesota Lx. 1977 SE perspective (Supportive Fidg.) 9A/01623 Ramsey County

51623

FROM THE COLLECTIONS OF THE MINIESSOFA PSTCATCAL SOCIETY HIS PUETONS OF AS FORMERENCE U ONLY. IT MAY NOT AS REPRODUCED O SOLD WITHOUT WITH FAILURE PERMISSION



Woodland Park Historic District 478 Marshall Avenue St. Paul, Minnesota Peggy Lindoo 1977 Minnesota Historical Society 690 Cedar Street 9 1978 **NATIONAL REGISTER** St. Paul, Minnesota E NE perspective (Non-Contributive Bldg) 11A/86495-4 R 8 MAY 1 2 1978 Ramsey County No 011 S01 HH



Woodland Park Historic District 221 Mackubin Street St. Paul, Minnesota Peggy Lindoo 1977 Minnesota Historical Society REGISTER 9797 P 690 Cedar Street St. Paul, Minnesota SE perspective (Non-contributive Bldg.) 17A/86495-4 FEB 9 3 23

Nol

RAMSEY County

MAY 1 2 1978

PROPERTY OF THE NATIONAL REGISTER

FROM THE COLLECTIONS OF THE MINNESOTA INSTRUCTA SOCIETY INIS PHOTODICAL SECRET US ONLY, IT MAY FOR BE REPRODUCED OR SOLD WITHOUT WRITTEN PERMISSION

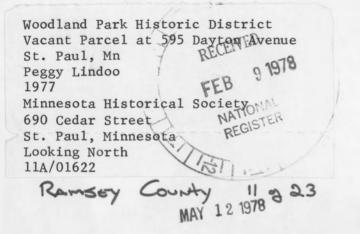


Woodland Park Historic District 524 Dayton Avenue St. Paul, Minnesota Peggy Lindoo 1977 Minnesota Historical Society REGISTER 690 Cedar Street EB NW perspective (Intrusion due to remodelling) 16/01624 16/01624 ini RAMSEY 12 1978 County

10 2 23

KOM THE COLLECT A SOCIET MINNESOTA HISTORICAL SOCIET IS PRODUCEDANCH IS FOR REFERENCE ONLY: IT MAY NOT BE REPRODUCED (SOLD WITHOUT WRITTEN PERMISSION





12.2

PROPERTY OF THE NATIONAL REGISTER

MINING THE COLLECTIONS OF THE MINING STREET SOCIETY THIS PLEASE SOCIETY ONLY. I SOLD WITHOUT WRITTEN PERMISSION.



Woodland Park Historic DistrictiveD Vacant parcel at 600 Dayton Avenue 1978 St. Paul, Minnesota Peggy Lindoo 1977 Minnesota Historical Society RE907Eedar Street, St. Paul, Minnesota 10A/01622 Looking South

12 9 23 MAY 1 2 1978

PROPERTY OF THE NATIONAL REGISTER

THE PERSON OF CONTONS OF CONTONES OF CONTO



Woodland Park Historic District Streetscape on Dale Street Gooking South from Dayton Avenue toward Selby Avenue, St. Paul Minnesota 1978 Peggy Lindoo MAY 12 1978 NATIONAL 1977 Minnesota Historical Society C690 Cedar S Street, St. Paul, Minnesota Looking South 4A/01622

California interior

13

13 7 23

PROPERTY OF THE NATIONAL REGISTER

FROM THE COLLECTIONS OF THE MINNESO SOCIETY THIS PHO ONLY. I SOLD WITHOUT WRITTEN PERMISSION.



Woodland Park Historic District Streetscape on Kent Street looking North from Marshall Avenue. Left side of street is in District. Right side of street is out of Dist. St. Paul, Minnesota Peggy Lindoo MAY 12 1978 1977 Minnesota Historical Society 690 Cedar Street St. Paul, Minnesota North 11A/86495-1

14 0 23

PROPERTY OF THE NATIONAL REGISTER

RECEIVED FEB 9 1978 NATIONAL REGISTER THIS PHO ONLY. IT MAY NOT BE REPRODUCED SOLD WITHOUT WRITTEN PERMISSION.



Woodland Park Historic District Streetscape on Selby Avenue looking west from Kent Street toward Dale St. Only the two bldgs on the right are included in the District. St. Paul, Minnesota Peggy Lindoo MAY 12 1978 1977 Minnesota Historical Society 690 Cedar Street St. Paul, Minnesota West 10/86495-3

15 923

PROPERTY OF THE NATIONAL REGISTER

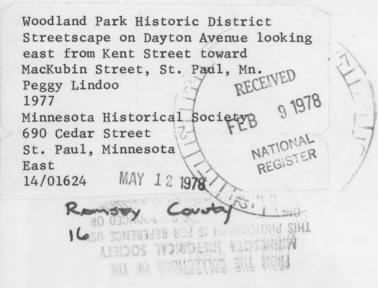
RECEIVED 2 1079 FEB FEB NATI REGISTER

10%

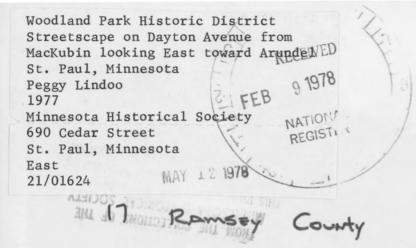
FROM THE MINIE SOLUTIONS OF THE MINIE SOLUTIONS OF THE SOLD WITHOUT WRITTEN PERMISSION.

86495-3

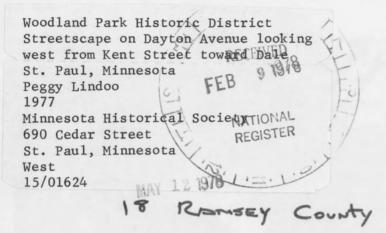















Woodland Park Historic District Streetscape on Dayton Avenue looking east from Dale Street toward Kent St. St. Paul, Minnesota Peggy Lindoo 1977 Minnesota Historical Society 690 Cedar Street St. Paul, Minnesota East 3A/01622 MAY 12 1978

19 Romsey County







Woodland Park Historic District Streetscape on Marshall Avenue looking west from Kent Street toward Dale Street, St. Paul, Minnesota Peggy Lindoo 1977 Minnesota Historical Society 690 Cedar Street St. Paul, Minnesota West 14A/86495-1

RAMSEY County 20

PROPERTY OF THE NATIONAL REGISTER



题初生 THIS IN GNLY. II SOLD WITHOUT WRITTEN PERMISSION.



Woodland Park District 2 Trott/Birch House 579-581 Selby Avenue St. Paul, Mn. Peggy Lindoo MAY 2 3 1977 3/1977 Minnesota Historical Society 690 Cedar Street, St. Paul South front, east side 01787/3

Rollisey County 21 \$30

PROPERTY OF THE NATIONAL REGISTER

FROM THE COLLECTIONS OF THE MINNESOTA HISTORICAL SOCIETY THIS PHOTOGRAPH IS FOR REFERENCE USE ONLY. IT MAY NOT BE REPRODUCED OR SOLD WITHOUT WRITTEN PERMISSION.



Woodland Park District 25 Kent Square 555 Selby Avenue St. Paul, Mn. Peggy Lindoo MAY 2 3 1977 3/1977 Minnesota Historical Society 690 Cedar Street, St. Paul South front, east side 01787/1

22 330 Romsey County

PROPERTY OF THE NATIONAL REGISTER

FROM THE COLLECTIONS OF THE MINNESOTA HISTORICAL SOCIETY THIS PHOTOGRAPH IS FOR REFERENCE USE ONLY. IT MAY NOT BE REPRODUCED OR SOLD WITHOUT WRITTEN PERMISSION.



Woodland Park District A. Bettingen House ¹⁶ 569 Marshall Avenue St. Paul, Minnesota Peggy Lindoo MAY 2 3 1977 3/1977 MAY 2 3 1977 Minnesota Historical Society 690 Cedar Street, St. Paul South front, east side 01787/5

22 RAM 12 1978 Country \$30

PROPERTY OF THE NATIONAL REGISTER

FROM THE COLLECTIONS OF THE MINNESOTA INSTGRIGAL SOCIETY THIS PHOTOGRAPH IS FOR REFERENCE USE ONLY. IT MAY NOT BE REPRODUCED OR SOLD WITHOUT WRITTEN PERMISSION:



Woodland Park District D.W. Lawler House 546 Marshall Avenue St. Paul, Mn. Peggy Lindoo MAY 1 2 1978 1977 MAY 1 2 1978 Minnesota Historical Society 690 Cedar Street, St. Paul North front, west side -01787/17 MAY 2 3 1977

23 RAMSEY County 0330

PROPERTY OF THE NATIONAL REGISTER

FROM THE COLLECTIONS OF THE MINNESOTA MISTORICAL SOCIETY THIS PHOTOGRA. H IS FOR REFERENCE USE ONLY. IT MAY NOT BE REPRODUCED OR SOLD WITHOUT WRITTEN PERMISSION.



Woodland Park District 12 Selby Place 551-553 Selby Avenue St. Paul, Mn. Peggy Lindoo MAY 2 3 1977 3/1977 Minnesota Historical Society NOHIM GTOS 690 Cedar Street, St. Paul AVW H ANNO THIS PHOTOGRAN South front, west side 01787/2 VIOSENNIW EROM THE COLLECTIONS OF THE MAY 12 1978 23 RAMSEY County

230

PROPERTY OF THE NATIONAL REGISTER



Woodland Park District 237-239 MacKubin Street St. Paul, Mn Peggy Lindoo MAY 12 1978 March 1977 Minnesota Historical Society 690 Cedar Street, St. Paul, Mn East front 01777/5 MAY 2 3 1977

24 RAMSEY County 030

PROPERTY OF THE NATIONAL REGISTER

FROM THE COLLECTIONS OF THE MINNESOTA HISTORICAL SOCIETY THIS PHOTOCRAPH IS FOR REFERENCE USE ONLY. IT MAY NOT BE REPRODUCED OR SOLD WITHOUT WRITTEN PERMISSION.



Woodland Park District 21 Adolph Kalmar House 611 Dayton Avenue St. Paul, Mn. Peggy Lindoo MAY 2 3 1977 3/1977 Minnesota Historical Society 690 Cedar Street, St. Paul South front, east side 01787/12

MAY 12 1978 Ramsey County 24 \$30

PROPERTY OF THE NATIONAL REGISTER

FROM THE COLLECTIONS OF THE MINMESOTA MISTORICAL SOCIETY THIS PHOTOGRAPH IS FOR REFERENCE USE ONLY. IT MAY NOT BE REPRODUCED OR SOLD WITHOUT WRITTEN PERMISSION.



Woodland Park District 2° Adolph Rank House 606 Dayton Avenue St. Paul, Mn. Peggy Lindoo 3/1977 MAY 2 3 1977 Minnesota Historical Society 690 Cedar Street, St. Paul North front, east side 01787/13

25 Remove County \$ 30

PROPERTY OF THE NATIONAL REGISTER

FROM THE COLLECTIONS OF THE MINNESOTA HISTORICAL SOCIETY THIS PHOTOGRAPH IS FOR REFERENCE USE ONLY. IT MAY NOT BE REPRODUCED OR SOLD WITHOUT WRITTEN PERMISSION.

nà .



Woodland Park District 512-514 Marshall Avenue 7 St. Paul, Mn. Peggy Lindoo 1977 MAY 12 1978 Minnesota Historical Society 690 Cedar Street, St. Paul, Mn North front 01777/7 MAY 2 3 1977

25 Ramsey county of 30

PROPERTY C.

PROPERTY OF THE NATIONAL REGISTER

FROM THE COLLECTIONS OF THE MINMESOTA MISTORICAL SOCIETY THIS PROFESSIONAL MONTAKICAL SUICETY ONLY. IT MAN HALL BE FOR REFERENCE USE SOLD WITHOUT WRITTED PERMISSION.



Woodland Park District 4 William Marshall House 496 Marshall Avenue St. Paul, Mn. MAY 1 2 1978 Peggy Lindoo 1977 Minnesota Historical Society 690 Cedar Street, St. Paul, Mn North Front MAY 2 3 1977 01787/19 26 Romsey County 030

FROPERTY OF THE NATIONAL REGISTER

FROM THE COLLECTIONS OF THE MINMESOTA HISTORICAL SOCIETY THIS PHOTOGRAPH IS FOR REFERENCE USE ONLY. IT MAY NOT BE REPRODUCED OR SOLD WITHOUT WRITTEN PERMISSION.



Woodland Park District 233-235 MacKubin St. Paul, Mn. MAY 12 1978 Peggy Lindoo 1977 MAY 2 3 1977 Minnesota Historical Society 690 Cedar Street, St. Paul, Mn. East front 01777/6

26 Romsey County

PROPERTY OF THE NATIONAL REGISTER

FROM THE COLLECTIONS OF THE MINNESOTA MISTORICAL SOCIETY THIS PHOTOGRAPH IS FOR REFERENCE USE ONLY. IT MAY NOT BE REFERENCE OR SOLD WITHOUT WRITTEN PERMISSION.



Woodland Park District Dayton Avenue Rowhouse 568-574 Dayton Avenue St. Paul, Mn. Peggy Lindoo MAY 2 3 1977 3/1977 Minnesota Historical Society 690 Cedar Street, St. Paul North front, east side 01787/10

26 Romsey County 230

PROPERTY OF THE NATIONAL REGISTER

FROM THE COLLECTIONS OF THE MINNESOTA HISTORICAL SOCIETY THIS PHOTOGRAPH IS FOR REFERENCE USE ONLY. IT MAY NOT BE REPRODUCED OR SOLD WITHOUT WRITTEN PERMISSION.



Woodland Park District Captain J.W. Jacobs House 5 492 Marshall Avenue St. Paul, Mn. MAY 2 3 1977 Peggy Lindoo 1977 Minnesota Historical Society 690 Cedar Street, St. Paul, Mn North Front 27 Romsey County 01787/18 \$ 30

PROPERTY OF THE NATIONAL REGISTER

FROM THE COLLECTIONS OF THE MINHESOTA HISTORICAL SOCIETY THIS PHOTOGRAPH IS FOR REFERENCE USE ONLY. IT MAY NOT BE REPRODUCED OR SOLD WITHOUT WRITTEN PERMISSION.



Woodland Park District 16 Philip Reilly House 565 Dayton Avenue St. Paul, Mn. Peggy Lindoo MAY 2 3 1977 3/1977 MAY 2 3 1977 Minnesota Historical Society 690 Cedar Street, St. Paul South front, east side 01787/9

MAY 1 2 1978

27 Romszy County \$30

PROPERTY OF THE NATIONAL REGISTER

FROM THE COLLECTIONS OF THE MINNESOTA INSTORICAL SOCIETY THIS PHOTOGRAPH IS FOR REFERENCE USE ONLY. IT MAY NOT BE REPRODUCED OR SOLD WITHOUT WRITTEN PERMISSION.



Woodland Park District 14 James W. Lusk House 557 Dayton Avenue St. Paul, Mn. Peggy Lindoo MAY 2 3 1977 3/1977 Minnesota Historical Society 690 Cedar Street, St. Paul South front, west side 01787/11 MAY 1 2 1978

28 Romoey County 330

PROPERTY OF THE NATIONAL REGISTER

FROM THE COLLECTIONS OF THE MINNESOTA HISTORICAL SOCIETY THIS PHOTOGRAPH IS FOR REFERENCE USE ONLY. IT MAY NOT BE REPRODUCED OR SOLD WITHOUT WRITTEN PERMISSION.



Woodland Park District 2 The Lansmere 231-233 Arundel Street St. Paul, Mn. Peggy Lindoo 1977 Minnesota Historical Society 690 Cedar Street, St. Paul, Mn East front 01787/15 MAY 2 3 1977

28 RAMSEY County 330

FROM THE COLLECTIONS OF THE MINNESOTA HISTORICAL SOCIETY THIS PHOTOGRAPH IS FOR REFERENCE USE ONLY. IT MAY NOT BE REPRODUCED OR SOLD WITHOUT WRITTEN PERMISSION.

PROPERTY OF THE NATIONAL REGISTER



Woodland Park District Woodland Terrace 550-551 Dayton Avenue St. Paul, Minnesota 5/1977 Minnesota Historical Society 690 Cedar Street, St. Paul North front, west side 01624/3 MAY 2 3 1977

MAY 1 2 1978 29 Romsey County 330

PROPERTY OF THE NATIONAL REGISTER

FROM THE COLLECTIONS OF THE MINNESOTA HISTORICAL SOCIETY THIS PHOTOGRAPH IS FOR REFERENCE USE ONLY. IT MAY NOT BE REPRODUCED OR SOLD WITHOUT WRITTEN PERMISSION.

01624



3 Woodland Park District The Kenilworth 223-225 Arundel Street St. Paul, Mn. Peggy Lindoo MAY 23 1977 1977 Minnesota Historical Society 690 Cedar Street, St. Paul, Mn East front, south side 01787/14 29 Romsey Courty PROPERTY OF THE NATIONAL REGISTER

\$ 30

MAY 1.2 1978

FROM THE COLLECTIONS OF THE MINHESOTA HISTORICAL SOCIETY THIS PHOTOGRAPH IS FOR REFERENCE USE ONLY. IT MAY NOT BE REPRODUCED OR SOLD WITHOUT WRITTEN PERMISSION.



Woodland Park District 14 J.W. Bishop House 193 MacKubin Street St. Paul, Minnesota Peggy Lindoo 3/1977 Minnesota Historical Society 690 Cedar Street, St. Paul East front 01787/4 MAY 2 3 1977

> MAY 12 1978 30 Romsey County \$30

PROPERTY OF THE NATIONAL REGISTER

FROM THE COLLECTIONS OF THE MINNESOTA HISTORICAL SOCIETY THIS PHOTOGRAPH IS FOR REFERENCE USE ONLY. IT MAY NOT BE REPRODUCED OR SOLD WITHOUT WRITTEN PERMISSION



Woodland Park District The Elmwood MAY 12 1978 235-237 Arundel Street St. Paul, Mn. Peggy Lindoo 1977 MAY 2 3 1977 Minnesota Historical Society 690 Cedar Street, St. Paul, Mn. East front, south side 01787/16

30030

PROPERTY OF THE NATIONAL REGISTER

FROM THE COLLECTIONS OF THE MINNESOTA HISTORICAL SOCIETY THIS PHOTOGRAPH IS FOR REFERENCE USE ONLY. IT MAY NOT BE REPRODUCED OR SOLD WITHOUT WIRKITIEN PERMISSION.

01787



Woodland Park District (³) Dayton Avenue Presbyterian Church 217 MacKubin Street St. Paul, Minnesota Peggy Lindoo 5/197% 6 MAY 2 3 1977 Minnesota Historical Society 690 Cedar Street, St. Paul South front, east side 01624/18

MAY 12 1978

31 RAMSEY County

PROPERTY OF THE NATIONAL REGISTER

FROM THE COLLECTIONS OF THE MINNESOTA HISTORICAL SOCIETY THIS PHOTOGRAPH IS FOR REFERENCE USE ONLY. IT MAY NOT BE REPRODUCED OR SOLD WITHOUT WRITTEN PERMISSION.



Woodland Park District 12 F.T. Schroth House 580 Marshall Avenue St. Paul, Minnesota Peggy Lindoo MAY 2 3 1977 3/1977 Minnesota Historical Society 690 Cedar Street, St. Paul North front, east side 01787/20

MAY 1 2 1978

32 Romsey County

PROPERTY OF THE NATIONAL REGISTER

FROM THE COLLECTIONS OF THE MINNESOTA DISTORTAL SOCIETY THIS PHOTOGRA H IS FOR REFERENCE USE ONLY. IT MAY NOT BE REPRODUCED OR SOLD WITHOUT WRITTEN PERMISSION.

01787

20



Woodland Park District L.J, Gates House (1 573 Marshall Avenue St. Paul, Mn. Peggy Lindoo MAY 2 3 1977 3/1977 Minnesota Historical Society 690 Cedar Street, St. Paul South front, east side 01787/6

MAY 1 2 1978

33 Romsey County

PROPERTY OF THE NATIONAL REGISTER

FROM THE COLLECTIONS OF THE MINHESOTA HISTORICAL SOCIETY THIS PHOTOGRAPH IS FOR REFERENCE USE ONLY. IT MAY NOT BE REPRODUCED OR SOLD WITHOUT WRITTEN PERMISSION.

01787

Form No. 10-301 (Rev. 10-74)

> UNITED STATES DEPARTMENT OF THE INTERIOR NATIONAL PARK SERVICE

NATIONAL REGISTER OF HISTORIC PLACES PROPERTY MAP FORM

FOR NPS U	SE ONLY
RECEIVED	MAY 2 3 1977
DATE ENTE	MAY 1 2 1978

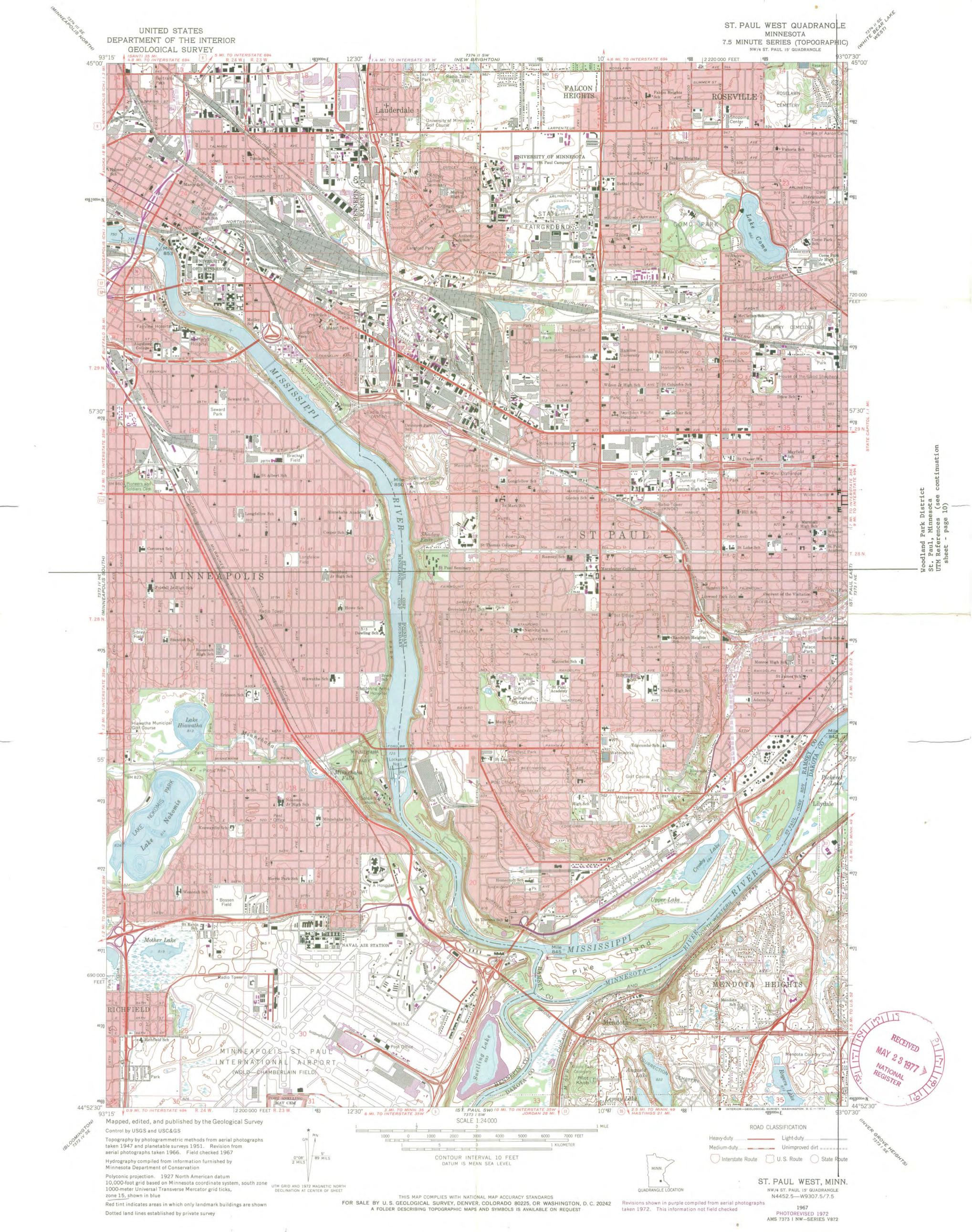
SEE INSTRUCTIONS IN HOW TO COMPLETE NATIONAL REGISTER FORMS TYPE ALL ENTRIES -- ENCLOSE WITH MAP

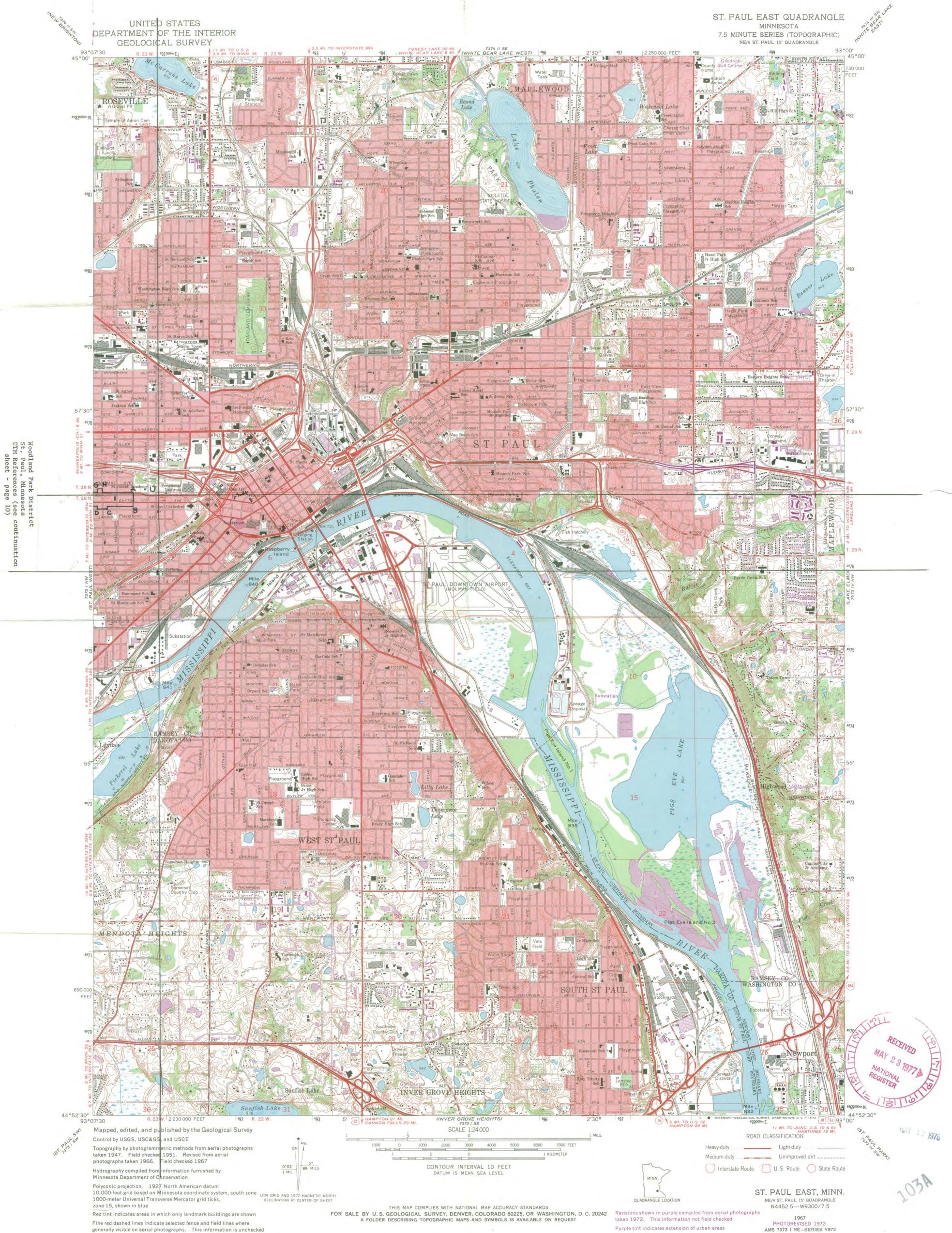
	NAME				
	AND/OR COMMON				
_		Woodland	Park District		
2	LOCATION				
	CITY, TOWN		VICINITY OF	COUNTY	STATE
		St. Paul		Ramsey	Minnesota
3	MAP REFERE	NCE			
	SOURCE	St. Paul	West Quadrangle a	and	
			East Quadrangle		
	SCALE	1:24000	DATE 1967 Ph	notorevised 1972	

TO BE INCLUDED ON ALL MAPS

- **1. PROPERTY BOUNDARIES**
- 2. NORTH ARROW
- **3. UTM REFERENCES**

INT: 2986-75





generally visible on aerial photographs. This information is unchecked

National Register of Historic Places

Note to the record

Additional Documentation: 2017

NPS Form 10-900-a (Rev. 8/2002)

OMB No. 1024-0018

6

United States Department of the Interior National Park Service

National Register of Historic Places **Continuation Sheet**

Section number

Reference Number: 78001559

State: Minnesota

County: Ramsey

Resource Name (Historic): Woodland Park District, Boarding House

Page

Location: 579-581 Selby Avenue

Comments: The National Register nomination recorded the historic name for the property at 579-581 Selby Avenue as the Trott/Birch House (Section 7, page 6). Additional research conducted for the Historic Preservation Certification Application Part 1- Evaluation of Significance, reveals that the building was designed and construction by local architect/building Herman Krentz for Charles Otis who operated the property as a boarding house during the period of significance. Therefore a more appropriate historic name for the property is the Boarding House.

Amy Spong **Deputy State Historic Preservation Officer**

Woodland Park District Name of Property Ramsey County, Minnesota County and State

Name of multiple listing (if applicable)

Natl. Rog. of riskons + RCAN National Park Service

3.13.17 Date

UNITED STATES DEPARTMENT OF THE INTERIOR NATIONAL PARK SERVICE

NATIONAL REGISTER OF HISTORIC PLACES EVALUATION/RETURN SHEET

Requested Action:	Additional Documentation					
Property Name:	Woodland Park District					
Multiple Name:	1					
State & County:	MINNESOTA, Ramsey					
Date Rece 3/17/20		Date of Pending List:	Date of 16th Day:	Date of 45th Day: 5/1/2017	Date of Weekly List:	
Reference number:	AD780	01559				
Nominator:	State					
Reason For Review	:					
X Accept	_	_ Return R	eject4/24	4/2017 Date		
Abstract/Summary Comments:						
Recommendation/ Criteria						
Reviewer Roger	Reed		Discipline	Historian		
Telephone (202)3	54-2278		Date	5/124/1	7	

DOCUMENTATION: see attached comments : No see attached SLR : No

If a nomination is returned to the nomination authority, the nomination is no longer under consideration by the National Park Service.

National Register of Historic Places Memo to File

Correspondence

The Correspondence consists of communications from (and possibly to) the nominating authority, notes from the staff of the National Register of Historic Places, and/or other material the National Register of Historic Places received associated with the property.

Correspondence may also include information from other sources, drafts of the nomination, letters of support or objection, memorandums, and ephemera which document the efforts to recognize the property.

Property odland Park District Working Number 5. 23. 77. 8/1 State CONTROL TECHN 30 Photos_ Plan Maps 5.25. District has a number gracant lots, but photos indicates it still retains sense of the place. Acception basis of architecture & development of city clase 19th c. / early 20th) HISTORIAN Accept Beebe 2/15/78 Rivotal and supportive structures ARCHITECTURAL HISTORIAN pell better about the area if additional photos could be submitted of something heribes pivotal villings, however. I assume blank pases are partiting lots pravua n 12.15.77 ARCHEOLOGIST With new photos accept OTHER HAER Inventory _____ Review perhaps more marrowly defined than we would REVIEW UNIT CHIEF doit, but a residential district reflecting late 1900, accept Lebovich larly 20 th Carchitecture. 2/16/78 **BRANCH CHIEF** KEEPER MAY 1 2 1978 National Register Write-up Send-back Entered 6.6.78 Re-submit Federal Register Entry INT:2106-74 United States Department of the Interior National Park Service WASO No. 7



MINNESOTA HISTORICAL SOCIETY

Fort Snelling Branch (Building 25), Fort Snelling, St. Paul, Minnesota 55111 • 612-726-1171

June 3, 1977

Kathy Burns National Register of Historic Places Department of the Interior National Park Service 18 & C Street Northwest Washington, D.C. 20240

Dear Kathy:

Enclosed please find a list of property owners for the Woodland Park Historic District. I certainly hope the format is acceptable. If you have further questions, please contact me.

Sincerely,

hynne Sparth fyr

Lynne Vanbrocklin Spaeth Supervisor State Historic Preservation Department

LVS/jr Enclosure

THE N	ATIUNAL REGISTER OF HISTORIC PLACES
DATE R	11
	ATTACHED
	- the contraction in the sum
	T.L. H. HE C.LL (ATTACHED)
DATE AC	ILN TAKEN
INITIALS	

10.2. O Streat Novis view
10.2. O Streat Novis view
Vachington, D.C. *All*bear Katayr
Enclosed pieas. L. & & Aist of Supperty ...mers for the Boolland Park
Mistoric Bistrict, I centrally none the format it acceptable. If
you have function (pressed control met)
Sincerely,
Dynue Venbrod Multiple in Park
Step: Historic Factoria, etc.

```
Fathy Durup
Mational Meglabor of Ristoric Flaces
Depertment of the Inter
Wallonet Sark-Servic
```

June 8, 1977



MINNESOTA HISTORICAL SOCIETY

Fort Snelling Branch (Building 25), Fort Snelling, St. Paul, Minnesota 55111 • 612-726-1171

October 25, 1977

Dr. William J. Murtagh Keeper of the National Register Department of the Interior 18th & C Streets, Northwest Washington, D.C. 20240

Dear Dr. Murtagh:

Enclosed please find the most up-to-date addresses that you requested for owners within the proposed Woodland Park District. Thank you for bringing this matter to my attention.

Sincerely, Charles W. Skrief

Supervisor State Historic Preservation Office

CWS/jr Enclosure

WASO-166 U. S. DEPARTMENT OF THE INTERIOR 12/20/77 NATIONAL PARK SERVICE (August 1971) AM **TELEPHONE REPORT** 1. CALL TO: FROM (Name) 2. ADDRESS (Tel. No. if needed) 612-726-1171 Minnesota SHPO Staff Onaries Nelson B. SUBJECT, PROJECT NO., ETC. District, St. Paul, Minnesota Woodland Park District, St. Paul, Minnesota (Kamsey Co.) 4. DETAILS OF DISCUSSION Blank spaces on sketch may (parking lots?) Photos - photo coverage of non-pivotal structures (Supportive, non- contributive, intrusions) (including structscapes) will Send photos illustrating Supportive non-contributive + intrusive bidge. (pust. no streetscapes) Austofication for boundaries (other than Thouskall stre.) -Selby the + Dele used to be commercial strips. Brap. where heavily putted by riots + urban renewal; there's little left. remaining blap. date from 1920s - lucking in arch'l. minit of filegrity. Dale is a major Thorefore. Arundel is remainsteal, but character & integrity. A district don't carry over to other side of Arundel.

TITLE	OFFICE
Arch Arist.	NR
	Aron Aist.



MINNESOTA HISTORICAL SOCIETY

Fort Snelling Branch (Building 25), Fort Snelling, St. Paul, Minnesota 55111 • 612-726-1171

January 18, 1978

Ms. Lynne Beebe Review Section National Register of Historic Places Department of Interior National Park Service 18 & C Street, Northwest Washington, D.C. 20240

Dear Ms. Beebe:

Re: Woodland Park Historic District

LINTING

Per your request, please find enclosed the original photos of the Woodland

PEB v 9 1213

Park Historic District, St. Paul, Minnesota, Ramsey County.

Sincerely,

Charles Nelson /p

Charles W. Nelson Architectural Historian

CWN/jr Enclosures

RECEIVED 9 1978 NATIONA REGISTER

THE NATIONAL P DATE REC'B FEB-U WFORMATIVE W TELEVIL SENT TELCH NE C - BALWEDD DATE AC, N T.q. N INITIALS

broabooli aris

READ WE STUDIE , ROTTING A TOTAL

a da anti-

ENTRIES IN THE NATIONAL REGISTER

STATE MINNESOTA

Date Entered MAY 1 2 1978

Name

Location

Woodland Park District

St. Faul Remsey County

Also Notified

Hon. Muriel Humphrey Hon. Wendell R. Anderson Hon. Bruce F. Vento

NR Mott 5/15/78

-

State Historic Preservation Officer Mr. Russell W. Fridley Director, Minnesota Historical Society 690 Cedar Street St. Paul, Minnesota 55101

HRRS-NR

Advisory Council on <u>Historic Preservation</u> 1522 K Street N.W. Washington, D.C. 20005

May 26, 1978

si xhig box

MINVESOTA

1 stor

Mr. Gary Stout Director Department of Plannning and Economic Development 55 E. 5th Street Saint Paul, Minnesota 55101

Dear Mr. Stout:

Enclosure

The Council has received your letter of May 17, 1978, regarding the disposition of three parcels in the Woodlawn Park Historic District, which has been determined eligible for inclusion in the National Register of Historic Places.

This letter, which requests our comments pursuant to Section 106 of the National Historic Preservation Act of 1966, also requests that an on-site inspection of the undertaking be made by the Council staff. An on-site inspection, described in Section 36 CFR Part 800.5(b), is customarily held only after the requirements of a preliminary case report have been met and submitted for our review. Therefore, it is not appropriate to hold an on-site inspection, per se, until we have the information upon which to offer our comments.

The Council, however, is willing to attend an information gathering session in St. Paul to give the city guidance in making its determination of effect (Part 800.4(b) of the Procedures) and preparing a preliminary case report. Due to the extenuating circumstances surrounding this case, we will be willing to meet as soon as possible; however, it must be made clear that this is outside of the normal review process established in our Procedures, and that no final comments can be forthcoming from the Council in advance of a preliminary case report.

Joseph Hough, Midwest Compliance Officer, will contact you to make arrangement for this meeting. If there are any questions or additional information regarding this undertaking, please call Mr. Hough at 202-254-3967.

Your cooperation in this matter is appreciated.

Sincerely yours,

SIGNED

Myra F. Harrison Assistant Director Office of Review and Compliance

The Council is an independent unit of the Executive Branch of the Federal Government charged by the Act of

296-9070



MINNESOTA HISTORICAL SOCIETY

Fort Snelling Branch (Building 25), Fort Snelling, St. Paul, Minnesota 55111 • 612-726-1171

NR 5-12-78

19 October 1978

Review Unit National Register of Historic Places Dept. of the Interior Heritage Conservation and Recreation Service 18th and C Streets, N.W. Washington, D.C. 20240

Dear Sir or Madam:

Would you please make a copy of the official notice placing Woodland Park Historic District - Ramsey County on the National Register? Please mail to:

Charles W. Skrief, Supervisor State Historic Preservation Office 240 Summit Avenue-Hill House St. Paul, MN 55102

Thank you for your attention to this matter.

Sincerely,

agan alnel

Charles W. Skrief Supervisor State Historic Preservation Office

CWS/fr

THE NATIGNAL DATE REC'B FEB-U wieżs - INFORMATIVE Y TENT SENT - TELIN NE C - PATE MED DATE AC, N T.g. N INITIALS helpe any fair purious of the Hood Land

Part Historic Pressor, Cr. Lett, Minnessia, Bursaw Crunser, 5



United States Department of the Interior NATIONAL PARK SERVICE ROCKY MOUNTAIN REGIONAL OFFICE 655 Parfet Street P.O. Box 25287 Denver, Colorado 80225 SEP 2 1983

IN REPLY REFER TO:

F78 (RMR-PR)

PROPERTY: 605-07 Dayton Avenue

OWNER: Howard J. Young

ADDRESS: St. Paul, Minnesota 55102

ADDRESS: 607 Dayton St. Paul, Minnesota 55102

PROJECT NO.: MN-83-00031

Dear Mr. Young:

Your "Historic Preservation Certification Application," Parts 1 and 2 was received on July 29, 1983. This office has determined that the property listed above contributes to the historic significance of the Woodland Park Historic District.

If subject to depreciation under section 167 of the Internal Revenue Code of 1954, this property qualifies as a "certified historic structure" for purposes of the Tax Reform Act of 1976 and the Economic Recovery Tax Act of 1981.

We have reviewed Part 2 of the application for the structure listed above and have determined that the rehabilitation does not meet the Secretary of the Interior's "Standards for Rehabilitation." Specifically, the rehabilitation is not in conformance with Standards: 2, 3, and 6.

The change in the historic dormers' configuration and materials, and the addition of two inappropriate dormers altered the building's historic appearance. The existing dormers, one on the south and one on the east, had hip roofs, three double-hung windows each, and were sided with painted wood shingles. Rehabilitation of these dormers introduced a new appearance the building never had, by changing the roofs from hips to gables, installing palladian windows with casement windows, and using unpainted wood lap siding.

The two new dormers on the west elevation continued the use of inappropriate detailing, with gable roofs, palladian windows, and unpainted siding.

Photographs of the north elevation were unavailable for review, but the use of new unpainted wood lap siding in the gable end is unacceptable. Unpainted exterior wood was not historically used in this district. Also, the plans of the existing building and the photographs taken after the work was finished show that one window in the gable end of the north elevation was removed, and new siding obscures the fact that the window ever existed. We have enclosed for your information a copy of the U.S. Department of the Interior regulations which outline (on the last page) the process for appealing this decision. Should you wish to enter an appeal, your letter to the Preservation Assistance Division, National Park Service, Washington D.C. should address the concerns raised in our letter, including any additional factors related to the project that you feel deserve consideration.

Should you have any questions regarding our review of your application, please do not hesitate to contact Bonnie J. Halda of the Cultural Resources Division, Rocky Mountain Regional Office, National Park Service at 303-234-2764.

Sincerely yours,

Katherine H. Cole, Chief

Division of Cultural Resources

Enclosure

Lilyholm, Young and Gleeson

September 30, 1983

United States Department of the Interior National Park Service Rocky Mountain Regional Office 655 Parfet Street P. O. Box 25287 Denver, Colorado 80225

Attn: Katherine H. Cole, Chief Division of Cultural Resources

Re: Project No. MN-83-00031

Subject: Howard J. Young House 607 Dayton St. Paul, MN 55102

Dear Ms. Cole:

We received your letter dated September 2, 1983, with disappointment and wish to bring to your attention some relevant facts regarding the rehabilitation of our home.

It has always been our intention from a professional and civic point of view to have our residence in this historic district which members of the firm of Lilyholm, Young and Gleeson work so diligently to create. For this reason when the opportunity arose to purchase this house from the City of St. Paul and rehabilitate it to the standards required, we welcomed the opportunity with enthusiasm and thoroughly investigated all the implications and requirements of the national, state and local standards in place at that time regarding certification for historic structure.

This home was completed prior to the Tax Treatment Extension Act of 1980. The plans prepared for the rehabilitation and the actual construction were approved and monitored by the appropriate agencies including the Minnesota Historical Society and various departments of the City of St. Paul. We assumed at that time, because of the implications and the interfacing of the programs with the various Federal acts that our investment would be appropriately protected to receive the benefits of any tax laws with respect to historic preservation as this was essential to our being able to achieve this objective financially.



Architects, Planners and Interior Design 237 E. Sixth Street/Saint Paul/Minnesota 55101

Telephone: 612.227.7667

Page Two

Let us refer you again to our statements with respect to the history and goals outlined in our original application in that we were actively involved since the mid 1970s in preserving this house in its immediate environment during the rehabilitation in these few blocks of the district. We were able to achieve our objectives and the objectives of the City and the State Historical Society through the use of the "312 Program" and the "5-Year Property Tax Relief Program" which dovetailed with our income level and this firm's expertise in renovation. All the approvals required by the State Historical Society and the City of St. Paul were received with respect to this district.

We are prepared to paint the unpainted wood lap siding as outlined in your letter with the understanding that the original home was painted pink due to the unusual pink hues of the brick. Pink, being the only appropriate color with this brick left me with one alternative - the natural color of sealed redwood. I, along with Charles Nelson of the Minnesota Historical Society, have reviewed the present materials and our conclusion is that it is appropriate as is. I feel that the other items mentioned in your letter do not justify a denial in that in our professional judgment they perform corrective and enhancing elements in character with its style of architecture and quite in keeping with the house and its immediate neighborhood. The changes in the dormers were necessitated due to structural deficiency in the original design which could not be corrected effectively without compromising the interior structure.

It seems unfortunate that we are being penalized in retrospect of the changing tax laws and since some of the issues would appear to be professional judgments it is our desire to appeal the denial as outlined in your letter of September 2, 1983.

To that end we are sending a copy of this letter together with a copy of your letter to the Director of Heritage Conservation and Recreation Service, U. S. Department of Interior, 440 G St., N.W., Washington, D.C. 20243, as required for the appeal process.

Sincerely, Howard J. Young

HJY/mw

cc: Director of Heritage Conservation and Recreation Service

encl - LYG letter of appeal dated 9-30-83

Lilyholm, Young and Gleeson

September 30, 1983

Director of Heritage Conservation and Recreation Service U. S. Department of Interior 440 G St., N.W. Washington, D. C. 20243

Re: Project No. MN-83-00031

Subject: Howard J. Young House 607 Dayton St. Paul, MN 55102

Dear Sirs:

We wish to appeal the denial outlined in the letter dated September 2, 1983, from the U. S. Department of the Interior, National Park Service enclosed with respect to "Standards of Rehabilitation."

We wish you to consider "errors in professional judgment" and "substantial procedural errors before rendering a final decision," as outlined in <u>Rules and Regulations Federal Register/Vol. 45, No. 246</u> and request the opportunity of meeting with the Director or his designee for this purpose. We are enclosing the above referenced letter and our reply for your information. Please let us know if you need any further information at this time.

Sincerely, Howard J. Young

HJY/mw

cc: United States Department of the Interior, Denver, Colorado

encl 1) Copy of U. S. Dept. of the Interior letter dated 9-2-83
2) LYG letter of reply dated 9-30-83

(612) 227-9076



Architects, Planners and Interior Design 237 E. Sixth Street/Saint Paul/Minnesota 55101

Telephone: 612.227.7667

OCT 19 1983

1ª

T78 (RMR-PR)

Memorandum

To: Appeals Officer, Preservation Assistance Division, WASO

From: Chief, Branch of Project Review and Technical Assistance, Rocky Mountain Region

Subject: Transmittal of Tax Project File: MN-83-00031

We are transmitting the above cited tax project file as requested. Since the owner has requested an appeal hearing of our denial of his "Request for Certification of Rehabilitation," we would like to address specific points concerning the denial.

The rehabilitation work on this building was completed prior to our receipt and review of Part 2 of the "Historic Preservation Certification Application." The property owner worked with local review commissions and the Minnesota State Historical Society, but did not submit a request for preliminary certification to the National Park Service.

It is our opinion that the change in the dormer configuration, from a hip roof to a gable roof, and the change in dormer windows, from three double-hung windows per dormer to "Palladian" windows with a fixed canter pane of glass flanked by casement windows, drastically alters the building's appearance. Although gabled dormers and "Palladian" windows may exist within the Woodland Park Historic District, the district in which the building is located, this building clearly did not have either of these features. In addition, the use of casement windows of the type installed in the dormers apparently has no historical precedent within the district.

The alteration of the existing dormers included the removal of painted wood shingle siding and replacement with wood lap siding with a natural finish. Although lap siding is commonly found in the district, the building did not have this type of siding. Also, unpainted wood is not historically found within the district.

The owner did not provide "before" photos of the north (rear) elevation, therefore, it is difficult to evaluate changes to that elevation. However, from the floor plans it appears that one window was removed and obscured by siding.

Two dormers were added to the west side elevation. These dormers have the same inappropriate detailing as the altered existing dormers. These new dormers further change the building's highly visible roof, thereby changing the building's overall appearance.

Because of the cumulative effect of these changes, we feel the project should be denied.

As the staff prepares the appeals hearings, if you have any questions or if any points need clarification, please do not hesitate to call me at FTS 234-2560.

2.

Sincerely,

1 42 .

J. Keith Everst

de Teel Patterson Tiller, Chief Branch of Project Review and Technical Assistance

dTPT:1bs:10/19/83:234-2560

11/10/83

Appeal : 605-7 Dayton St.

Period of Signif 1 1880 - 1910 Signif i representation of major anch. styles pop in MN., 1800-1910. How Character i residential (all but ore public.) 68 bldgs, 1880 - 1924 (only 8th after 1910) (c. 5 bldgs.) To to wood; So percent meany ty common style (of 12 ident.) -> Q.A. (25 %) all pivotal " contributing bldg. fall of period of signif. Hostory: claid out posion to 1857, but few residents until after C.W. quests bldg. boom started in 1885 development essentially stopped in 1910 for lock of vacant land



United States Department of the Interior

NATIONAL PARK SERVICE WASHINGTON, D.C. 20240

IN REPLY REFER TO:

MEMORANDUM

To: PAD,NR

From: Jean Travers

Subject: Part 2 Appeals

The following Part 2 appeals have been scheduled for next week. No owners will be attending.

1. Tuesday, Nov 8, 10:30, room 6311

413 Russell Street, Covington, KY

The issues are lack of documentation prior to rehabilitation, sandblasting by a previous owner, interior alterations, and construction of a new rear porch.

2. Wednesday, Nov 9, 10:00, 6311

155 South Warren Street, Mobile, AL

The issues are conjectural restoration, removal of Victorian (later) porch elements and the chimney, and raising the building approximately 2 and 1/2 feet.

3. Thursday, Nov 10, 10:00, 6311

605-607 Dayton Street, Saint Paul, MN

Woodland Park HD Ramsey Co.

The issues are dormer alterations and additions.

Prepared by: Jean Travers Preservation Assistance Division

Property: 605-607 Dayton Street Woodland Park Historic District, St. Paul, Minnesota

Owner: Howard Young

Participants for Owners: None

NR Chronology:

built in 1910 Historic District listed in NR on 5/12/78 Certified significant to HD on 8/19/83

Application Chronology:

Project started 2/79 Project completed '81 Application received by SHPO 7/14/83 Application received by RMRO 7/29/83 Project denied by RMRO 8/19/83 Appeal request received by WASO 10/11/83 Appeal held; Dr. Connally presiding 11/9/83

Use Before/After Rehabilitation:

Residential duplex, rehabilitated as same

Denial Issue: Dormer alterations Recommendations/Approvals/Endorsements:

Recommended by SHPO. "Project meets Standards without reservations"

Returned envelopes sent back from the U.S. Postal Service for insufficient address for Woodland And District

Rumy in Minn .

are filed in the returned envelopes drawer.

NAME AND AD	Fleisher/Ste	in House 565 Marshall Ave. St. Paul	DATE OF REQUEST 12/19/79	
HISTORIC DIS		k Historic District 1978	SHPO OPINION:	
STATE NAME OF OW	Minnesota	COUNTY Rensey		
ADDRESS OF OWNER 935 Fairmount Ave. St. Paul, MN 55105 DATE CERTIFIED AS: JAN 7 1980			REHABILITATION CERTIFICATION	
REMARKS:	CONTRIBUTING	NON-CONTRIBUTING		USDI -NATIONAL PARK SERVICE
		ATIONAL REGISTER TAX REFORM AC	T CERTIFICATION WASO_1 (9/77)	

NATIONAL REGISTER DATA SHEET

()NAME as it appears on federal register: Woodland Park District	(2)	OTHER NAMES:	12, other line, for		AY 1 2 1978 County code: 123
	y / town t, Paul	vicinity of	state MN Rams	county ey	(C)NPS REGION: MW
OWNER OPRIVATE OSTATE OMUNICIPAL OCOUNTY XXMULTIPLE OFEDE	RAL(agency name)			ADMINISTRATO	R:
BEXISTING SURVEYS HABS HAER HALL OFUNDED? HES		TRICT 4th SOURCE		STATE DEEDERAL	
	THIN WATIONAL HISTORIC LI		ACREAGE	if state	e who prepared form?
	YES. NAME	naymana .		DLOCAL	PRIVATE ORGANIZATION
CONDITIONIndeterioratedIndeteredImage: length le			INTACT-O 20 NO NOWN-4 20 NO APPLICABLE-7 20 NO	ESTANTIALLY INTACT- T INTACT-O KNOWN-5 T APPLICABLE-8	•2 2 SUBSTANTIALLY INTACT-3 2 NOT INTACT • O 2 UNKNOWN • 6 2 NOT APPLICABLE • 9
BACCESS VES-Restricted VES-Unrestricted No Ac	cess 🗌 Unknown 🕮	BADAPTIVE USE DYES DNO	SAVED? YES IS	PROPERTY A	HISTORIC DISTRICT? yes no
AREAS OF SIGNIFICANCE : DENGINEERING-11 ARCHEOLOGY-prehistoric-2 ARCHEOLOGY-historic-1 COMMUNICATIONS-7 EXPLORATION -1	LANDSCAPE ARCH.		RECREATION -28 SETTLEMENT-29 URBAN PLANNING-31	CLAIMS: 'first'□ 'oldest'□	explain
AGRICULTURE -3 CONSERVATION - 8 HEALTH - 27	MILITARY - 18	SOCIAL/HUMANITARIAN.	-24 DOTHER (SPECIFY)	orador L	
ARCHITECTURE-4 ECONOMICS-9 INDUSTRY-13 ART-5 EDUCATION-10 INVENTION-14	MUSIC - 19 Philosophy - 20	SOCIAL / CULTURAL - 30 TRANSPORTATION - 25		'only' 🗆	
Bfunctions	0	dates of initial construction:			STHNIC GROUP ASSOCIATION
WHEN HISTORICALLY SIGNIFICANT: CURRENTLY:		major alterations : historic events ;			
@architectural style(s):	Garchitect		master builder:		ngineer:
andscape architect/garden designer: interio	r decorator:	artist:	gartisan:	@builder.	contractor:
PERSONAL:	Carlos A.				
EVENTS:					
EVENTS: INSTITUTIONAL:					

* 5. Selby Aves., and Arundel and Dale Sts.

Toddard Parts Stattice S

Minnesota Historical Society State Historic Preservation Office 345 Kellogg Blvd West, St. Paul, Minnesota 55102 651-259-3451



TO:	Stephanie Toothman, Keeper		
	National Register of Historic Places		

FROM: Ginny Way

DATE: 3/10/2017

NAME OF PROPERTY: Woodland Park District

COUNTY AND STATE: Ramsey, Minnesota

SUBJECT: National Register:

Nomination

Multiple Property Documentation Form

Request for determination of eligibility

Request for removal (Reference No.

Nomination resubmission

- Boundary increase/decrease (Reference No.
- Additional documentation (Reference No. 78001559)

DOCUMENTATION:

 Original National Register of Historic Places Registration Form
 Multiple Property Documentation Form
 Continuation Sheets
 Removal Documentation
 Photographs
 CD w/ image files
 USGS Map
 Sketch (site) map(s)
 Correspondence
 Owner Objection The enclosed owner objections Do Do not Constitute a majority of property owners

STAFF COMMENTS:

The National Register nomination recorded the historic name for the property at 579-581 Selby Avenue as the Trott/Birch House (Section 7, page 6). Additional research conducted for the Historic Preservation Certification Application Part 1- Evaluation of Significance, reveals that the building was designed and construction by local architect/building Herman Krentz for Charles Otis who operated the property as a boarding house during the period of significance. Therefore a more appropriate historic name for the property is the Boarding House.