

> UNITED STATES DEPARTMENT OF THE INTERIOR NATIONAL PARK SERVICE

NATIONAL REGISTER OF HISTORIC PLACES PROPERTY PHOTOGRAPH FORM



SEE INSTRUCTIONS IN HOW TO COMPLETE NATIONAL REGISTER FORMS TYPE ALL ENTRIES -- ENCLOSE WITH PHOTOGRAPH

	F
NAM	L

HISTORIC

Silverton Historic District

AND/OR COMMON

Silverton Historic District

2 LOCATION


	CITY, TOWN	VICINITY OF	COUNTY	STATE	
		Silverton	San Juan	Colorado	
3	PHOTO REP	FERENCE			
	PHOTO CREDIT	Joseph Scott Mendinghall	DATE OF PHOTO	5/75	
	NEGATIVE FILED AT	Historic Sites Survey, Nationa NW., Washington, D.C. 20240	al Park Service, 110	00 L Street	
4	IDENTIFICA	ATION			
	DESCRIBE VIEW DIREC	TION STO IS DISTRICT GIVE BUILDING NAME & STREE	т	PHOTO NO 1	

The Imperial Hotel, south and east elevations looking north



> UNITED STATES DEPARTMENT OF THE INTERIOR NATIONAL PARK SERVICE

NATIONAL REGISTER OF HISTORIC PLACES PROPERTY PHOTOGRAPH FORM



SEE INSTRUCTIONS IN HOW TO COMPLETE NATIONAL REGISTER FORMS TYPE ALL ENTRIES -- IENCLOSE WITH PHOTOGRAPH

NAME

HISTORIC

Silverton Historic District

AND/OR COMMON

Silverton Historic District

LOCATION

	CITY, TOWN	VICINITY OF	COUNTY	STATE	
		Silverton	San Juan	Colorado	
3	PHOTO REF	ERENCE			
	PHOTO CREDIT	Joseph Scott Mendinghall	DATE OF PHOTO	5/75	
	NEGATIVE FILED AT	Historic Sites Survey, National	Park Service, 11	00 L Street	

IDENTIFICATION

DESCRIBE VIEW, DIRECTION, ETC. IF DISTRICT, GIVE BUILDING NAME & STREET

PHOTO NO. 2


San Juan County Courthouse, south and west facade, looking north



NAME

UNITED STATES DEPARTMENT OF THE INTERIOR NATIONAL PARK SERVICE

NATIONAL REGISTER OF HISTORIC PLACES PROPERTY PHOTOGRAPH FORM



SEE INSTRUCTIONS IN HOW TO COMPLETE NATIONAL REGISTER FORMS TYPE ALL ENTRIES -- IENCLOSE WITH PHOTOGRAPH


ND/OR COMMON			
	Silverton Historic District		
LOCATION			
CITY, TOWN	VICINITY OF	COUNTY	STATE
	Silverton	San Juan	Colorado
PHOTO RE	FERENCE		
PHOTO CREDIT	Joseph Scott Mendinghall	DATE OF PHOTO	5/75
NEGATIVE FILED AT	Historic Sites Survey, National NW., Washington, D.C. 20240	Park Service, 11	00 L Street

County jail, west facade, looking north



> UNITED STATES DEPARTMENT OF THE INTERIOR NATIONAL PARK SERVICE

NATIONAL REGISTER OF HISTORIC PLACES PROPERTY PHOTOGRAPH FORM



	SEE II	NSTRUCTIONS IN <i>HOW TO COMPLETE</i> TYPE ALL ENTRIES IENCLO			
1	NAME				
	HISTORIC	Silverton Historic District			
	AND/OR COMMON	Silverton Historic District			
2	LOCATION				
	CITY, TOWN	VICINITY OF	соимту San Juan	STATE Colorado	
3-	PHOTO REF	ERENCE			
	PHOTO CREDIT	Joseph Scott Mendinghall	DATE OF PHOTO	5/75	
	NEGATIVE FILED AT	Historic Sites Survey, National NW., Washington, D.C. 20240	Park Service, 110	00 L Street	
4	IDENTIFICA	TION			

DESCRIBE VIEW, DIRECTION, ETC. IF DISTRICT, GIVE BUILDING NAME & STREET

City Hall, north and west facades, looking south

рното но. 4



> UNITED STATES DEPARTMENT OF THE INTERIOR NATIONAL PARK SERVICE

NATIONAL REGISTER OF HISTORIC PLACES PROPERTY PHOTOGRAPH FORM



SEE INSTRUCTIONS IN HOW TO COMPLETE NATIONAL REGISTER FORMS TYPE ALL ENTRIES -- ENCLOSE WITH PHOTOGRAPH

NAME

HISTORIC

Silverton Historic District

AND/OR COMMON

Silverton Historic District

2 LOCATION

lorado
treet

IDENTIFICATION

DESCRIBE VIEW, DIRECTION, ETC. IF DISTRICT, GIVE BUILDING NAME & STREET

PHOTO NO. 5

Congregational Church, west facade, looking northeast



> UNITED STATES DEPARTMENT OF THE INTERIOR NATIONAL PARK SERVICE

NATIONAL REGISTER OF HISTORIC PLACES PROPERTY PHOTOGRAPH FORM

FOR NPS	USE ONL	1	
RECEIVED)		
DATE ENT	ERED		

SEE INSTRUCTIONS IN HOW TO COMPLETE NATIONAL REGISTER FORMS TYPE ALL ENTRIES -- IENCLOSE WITH PHOTOGRAPH

	IN	A	M	
Pro 1984	IN	A		U

HISTORIC

Silverton Historic District

AND/OR COMMON

Silverton Historic District

2	LOCATION
Sec. State	

	CITY, TOWN	VICINITY OF	COUNTY	STATE	
		Silverton	San Juan	Colorado	
3	PHOTO REF	FERENCE			-
	PHOTO CREDIT	Joseph Scott Mendinghall	DATE OF PHOTO	5/75	
	NEGATIVE FILED AT	Historic Sites Survey, National NW., Washington, D.C. 20240	Park Service, 11	.00 L Street	
4	IDENTIFICA	TION			

DESCRIBE VIEW, DIRECTION, ETC. IF DISTRICT, GIVE BUILDING NAME & STREET

PHOTO NO. 5A

Congregational Church, north and west facade, looking southeast



> UNITED STATES DEPARTMENT OF THE INTERIOR NATIONAL PARK SERVICE

NATIONAL REGISTER OF HISTORIC PLACES PROPERTY PHOTOGRAPH FORM



SEE INSTRUCTIONS IN HOW TO COMPLETE NATIONAL REGISTER FORMS TYPE ALL ENTRIES -- ENCLOSE WITH PHOTOGRAPH


AND/OR COMMON			
	Silverton Historic District		
LOCATION			
CITY, TOWN	VICINITY OF	COUNTY	STATE
	Silverton	San Juan	Colorado
PHOTO REI	FERENCE		
PHOTO CREDIT	Joseph Scott Mendinghall	DATE OF PHOTO	5/75
NEGATIVE FILED AT	Historic Sites Survey, National NW., Washington, D.C. 20240	Park Service, 11	00 L Street
IDENTIFIC			
	TION, ETC. IF DISTRICT, GIVE BUILDING NAME & STREET		рното но. б

Hamner House, north and east elevations, looking south



> UNITED STATES DEPARTMENT OF THE INTERIOR NATIONAL PARK SERVICE

NATIONAL REGISTER OF HISTORIC PLACES PROPERTY PHOTOGRAPH FORM



SEE INSTRUCTIONS IN HOW TO COMPLETE NATIONAL REGISTER FORMS TYPE ALL ENTRIES -- IENCLOSE WITH PHOTOGRAPH

1	IN	A	М	H
÷.,				-

HISTORIC

Silverton Historic District

AND/OR COMMON

Silverton Historic District

2	LOCATIO	1

	CITY, TOWN	VICINITY OF	county San Juan	STATE Colorado	
3	PHOTO REF	ERENCE			
	PHOTO CREDIT	Joseph Scott Mendinghall	DATE OF PHOTO	5/75	
	NEGATIVE FILED AT	Historic Sites Survey, National NW., Washington, D.C. 20240	Park Service, 1	100 L Street	
4	IDENTIFICA	TION			

DESCRIBE VIEW, DIRECTION, ETC. IF DISTRICT, GIVE BUILDING NAME & STREET

PHOTO NO. 7

Prospector's House, east elevation, looking west.



> UNITED STATES DEPARTMENT OF THE INTERIOR NATIONAL PARK SERVICE

NATIONAL REGISTER OF HISTORIC PLACES PROPERTY PHOTOGRAPH FORM




SEE INSTRUCTIONS IN HOW TO COMPLETE NATIONAL REGISTER FORMS TYPE ALL ENTRIES -- ENCLOSE WITH PHOTOGRAPH

1	NAME			
	HISTORIC	Silverton Historic District		
	AND/OR COMMON	Silverton Historic District		
2	LOCATION			
	CITY, TOWN	VICINITY OF	соимту San Juan	STATE Colorado
3	PHOTO REF	ERENCE		
	PHOTO CREDIT	Joseph Scott Mendinghall	DATE OF PHOTO	5/75
	NEGATIVE FILED AT	Historic Sites Survey, National NW., Washington, D.C. 20240	Park Service, 110	00 L Street

DESCRIBE VIEW, DIRECTION, ETC. IF DISTRICT, GIVE BUILDING NAME & STREET

PHOTO NO. 8


Carnegie Library, east and south elevations looking north.





> UNITED STATES DEPARTMENT OF THE INTERIOR NATIONAL PARK SERVICE

NATIONAL REGISTER OF HISTORIC PLACES PROPERTY PHOTOGRAPH FORM



	COMPLETE NATIONAL REGISTER FORMS
TYPE ALL ENTRIE	S IENCLOSE WITH PHOTOGRAPH

1	NAME	
	HISTORIC	Silv

Silverton Historic District

AND/OR COMMON

Silverton Historic District

-	LOCATION
	NOOLINOIA
F.	

	CITY, TOWN	VICINITY OF	COUNTY	STATE	
		Silverton .	San Juan	Colorado	
3	PHOTO RE	FERENCE			
	PHOTO CREDIT	Joseph Scott Mendinghall	DATE OF PHOTO	5/75	
	NEGATIVE FILED AT	Historic Sites Survey, National Pa NW., Washington, D.C. 20240	ark Service, 110	00 L Street	

IDENTIFICATION

DESCRIBE VIEW, DIRECTION, ETC. IF DISTRICT, GIVE BUILDING NAME & STREET


PHOTO NO. 9

Lodge Building, east and north elevations looking west.



> UNITED STATES DEPARTMENT OF THE INTERIOR NATIONAL PARK SERVICE

NATIONAL REGISTER OF HISTORIC PLACES PROPERTY PHOTOGRAPH FORM



SEE INSTRUCTIONS IN HOW TO COMPLETE NATIONAL REGISTER FORMS TYPE ALL ENTRIES -- ENCLOSE WITH PHOTOGRAPH

1	NAME				
	HISTORIC	Silverton Historic District			
	AND/OR COMMON	Silverton Historic District			
		Silverton Historic District			-
2	LOCATION				
	CITY, TOWN	VICINITY OF	COUNTY	STATE	
		Silverton	San Juan	Colorado	
3	PHOTO REF	ERENCE			
	PHOTO CREDIT	Joseph Scott Mendinghall	DATE OF PHOTO	5/75	
	NEGATIVE FILED AT	Historic Sites Survey, Nationa NW., Washington, D.C. 20240	l Park Service, ll	00 L Street	
4	IDENTIFICA	TION			

DESCRIBE VIEW, DIRECTION, ETC. IF DISTRICT, GIVE BUILDING NAME & STREET


РНОТО NO. 10

Street scene along Green Ave. looking south.



> UNITED STATES DEPARTMENT OF THE INTERIOR NATIONAL PARK SERVICE

NATIONAL REGISTER OF HISTORIC PLACES PROPERTY PHOTOGRAPH FORM



SEE INSTRUCTIONS IN HOW TO COMPLETE NATIONAL REGISTER FORMS TYPE ALL ENTRIES -- ENCLOSE WITH PHOTOGRAPH

1	NAME	
	HISTORIC	

Silverton Historic District

AND/OR COMMON

Silverton Historic District

*	
9	LOCATION
4	LOGUIDIA
1.000	

CITY, TOWN	Silverton	COUNTY San Juan	STATE Colorado	
3 PHOTORE	FERENCE			
PHOTO CREDIT	Joseph Scott Mendinghall	DATE OF PHOTO	5/75	
NEGATIVE FILED AT	Historic Sites Survey, National Washington, D.C. 20240	Park Service, 11	.00 L Street NW.	

IDENTIFICATION

DESCRIBE VIEW, DIRECTION, ETC. IF DISTRICT, GIVE BUILDING NAME & STREET

РНОТО NO. 11

Residential street scene, looking north on Reese Street