OMB No. 1024-0018

420

### United States Department of the Interior

National Park Service

## National Register of Historic Places Registration Form



This form is for use in nominating or requesting determinations for individual properties and districts. See instructions in National Register Bulletin, How to Complete the National Register of Historic Places Registration Form. If any item does not apply to the property being documented, enter "N/A" for "not applicable." For functions, architectural classification, materials, and areas of significance, enter only categories and subcategories from the instructions. Place additional certification comments, entries, and narrative items on continuation sheets (NPS Form 10-900a).

4. Name of Duaments		
1. Name of Property		
Historic name Carmel Monon Depot		
Other names/site number Monon Depot Museu	<u>m</u>	
2. Location		
street & number 211 First Street, Southwest		not for publication
city of town Carmel		vicinity
State Indiana code IN cod	unty <u>Hamilton</u> code <u>0</u>	57 zip code 46032
3. State/Federal Agency Certification		
As the designated authority under the National F	istoric Preservation Act, as amended	d,
I hereby certify that this X nomination red		
for registering properties in the National Register requirements set forth in 36 CFR Part 60.	of Historic Places and meets the pro	ocedural and professional
In my opinion, the property X meets doe	es not meet the National Register Cri	teria. I recommend that this
property be considered significant at the followin		iona. Troodimiena that this
nationalstatewide X_loc	al	
South faith	4/2	6/2013
Signature of certifying official/Title	Date /	/ -
Indiana DNR—Division of Historic Preservation and Archae State or Federal agency/ bureau or Tribal Government	ology	
	National Desister esiteria	
In my opinion, the property meets does not meet the	: National Register Chiena.	
Signature of commenting official	Date	
Title	State or Federal	agency and bureau
4. National Park Service Certification		
I, hereby, certify that this property is:	Signature of the Keeper	Date of Action
	Vatrico Andun	6/25/2013
✓ entered in the National Register	1 Consult I Print	@ W 7 5 4 10
determined eligible for the National Register		
determined not eligible for the National Register	<u> </u>	-
removed from the National Register		
other (explain:)		

Carmel Monon Depot Name of Property			Hamilton, India County and State	ana
Ownership of Property (Check as many boxes as apply)	Category of Property (Check only one box)	Number of Rese (Do not include previ	ources within Prope iously listed resources in t	erty he count.)
-		Contributing	Noncontributing	-
X private	X building(s)	1	0	buildings
public - Local	district	0	0	sites
public - State	site	0	0	structures
public - Federal	structure	0	0	Objects
private	building(s)	0	0	buildings
	object	1	0	Total
Name of related multiple pro (Enter "N/A" if property is not part of	operty listing a multiple property listing)	Number of cont listed in the Na	tributing resources tional Register	previously
N/A		<del></del>	N/A	
6. Function or Use				
Historic Functions (Enter categories from instructions)		Current Function (Enter categories from		
TRANSPORTATION/rail-related	red	RECREATION A	AND CULTURE/muse	eum
7. Description				
Architectural Classification (Enter categories from instructions)		Materials (Enter categories fro	om instructions)	
Late Victorian		foundation: C	oncrete	
		walls: Wood: V	Veatherboard	
		roof: Asphalt		
		other:		
Narrative Description		- Ju	ri-	

(Expires 5/31/2012)

Carmel Monon Depot

Name of Property

Hamilton, Indiana
County and State

(Describe the historic and current physical appearance of the property. Explain contributing and noncontributing resources if necessary. Begin with **a summary paragraph** that briefly describes the general characteristics of the property, such as its location, setting, size, and significant features.)

Summary Paragraph

The Carmel Monon Depot is located at the corner of First Street, Southwest and Second Avenue in Carmel, Indiana. Built in 1883, the depot abuts the path where the Monon Railroad ran until 1974. The building served as both a passenger and freight depot until the services were discontinued in 1961 and 1974, respectively. Located on a 0.27 acre lot in the middle of downtown Carmel, the depot now sits one parcel west of its historic location. The building is currently owned by the Carmel Clay Historical Society and serves as the Monon Depot Museum. The structure, rectangular in plan, is a one-story building in the vernacular style commonly used for combination passenger and freight depots in the late nineteenth century.

#### **Narrative Description**

The Carmel Monon Depot is a vernacular combination passenger and freight railroad depot with a basic rectangular form originally measuring approximately 45 x 18 feet. The depot has an asphalt-shingle gabled roof with widely overhanging eaves. The wooden building, currently painted white with red band under the eaves and running under windows, sits on a concrete foundation, added during the 1980 relocation. The main elevation, facing east towards the Monon Greenway, features a wooden full-length deck and protruding, front-gabled, central bay (photos 1,2 and 3). The bay, which is approximately 8 x 3 feet, consists of a large four-over-four, double-hung window facing east, and one two-over-two, double-hung windows on its north and south sides. All of the depot's windows feature red painted wooden trim. Directly north of the bay is a four-over-four, double-hung window identical to the one on the bay's front and a door with three-panel transom. The depot's original rolling freight door, topped with a five-pane transom window, is south of the bay. An addition measuring 20 x 18 feet was added to the depot's southern elevation in 1981. It continues the original depot's side gable design and extends the rectangular footprint, but a lower roofline differentiates the original building from its late-twentieth century addition (photos 3 and 6). The addition has a four-over-four, double-hung window which is similar to but smaller than the other two included on the depot's eastern elevation.

The depot's north and south elevations are almost identical, single-bay ends. The south elevation, part of the 1981 addition, consists of a central door with an exterior wooden accessibility ramp while the north side has a central four-over-four, double-hung window under a painted wooden "Carmel" sign (photo 4).

The west elevation mirrors the eastern façade, but does not feature a central bay or entrance (photo 5). The original section includes two, four-over-four windows and a rolling freight door identical to the east side. The southern addition has a single, fixed four-pane window.

The interior looks much as it did when it was built in 1883. The entrance on the depot's main elevation leads into a narrow hall where passengers could purchase tickets. On the hall's southern wall is a half-door which acted as a ticket window and allowed access into the depot agent's office, which occupied the building's central bay (photo 7, center). A passenger waiting room was located directly west of the office. Originally a dividing wall separated the passenger space in the building's northwest corner from the freight room on the depot's southern end, but the wall was torn down during the 1981 renovation, leaving an open floor plan. The area south of the agent's office historically served as freight storage. Shipments would pass through the depot's eastern freight door into the staging area before customers would collect their goods at the western freight door. The interior track systems for both rolling freight doors remain intact. Today the depot agent's office continues to act as office space while the passenger and freight areas are used as museum space. The 1981 addition contains a kitchenette on its northwest corner (abutting the southwest corner of the original depot), a storage room to the south of the kitchen, and a room occupying the addition's east side which is set-up to resemble an early twentieth-century classroom. A narrow hall divides the space in half and leads to the southern entrance and an exterior handicap access ramp.

#### Changes to the Depot's Historical Appearance

During the building's 1980 relocation, the Carmel Monon Depot was placed on a concrete foundation and then renovated. The project included a new asphalt shingle roof replacing the remaining original wood shingles, repairing board and batten siding, and a new brick chimney. The southern addition was added at this time as well and the full-length wood deck was

(Expires 5/31/2012)

Carmel	Monon	Dep	ot

Name of Property

Hamilton, Indiana
County and State

constructed in the 1990s. Interior changes include removing the original south wall to allow access to the addition, removing a dividing wall along the south side of the agent's office which separated the depot's passenger and freight sections, and replacing damaged 1920s floor boards with new wood. Paint analysis in 1983 shows the building was first painted a dark green, but has also been barn red with white trim and gray. The most recent paint scheme includes a white body. Painted red are trim bands under the eaves, foundation up to the depot's window sills, window sashes, and doors.

<sup>&</sup>lt;sup>1</sup> Analysis was conducted by either the Indiana State Museum or the Indiana Museum of Art according to conflicting newspaper accounts. "Monon Depot Gets Coats of Paint; Lots Left to Go," Carmel Clay Historical Society Newspaper Clipping File, 20 June 1984; Lisa Kitchen, "Monon Depot Back on Track," *Carmel Tribune*. 13 April, 1986, 1.

	Monon Depot Property	Hamilton, Indiana County and State
8. Stat	ement of Significance	
	able National Register Criteria	Areas of Significance
	" in one or more boxes for the criteria qualifying the property nal Register listing)	(Enter categories from instructions)
25		Transportation
XA	Property is associated with events that have made a significant contribution to the broad patterns of our history.	
В	Property is associated with the lives of persons significant in our past.	
С	Property embodies the distinctive characteristics of a type, period, or method of construction or	
	represents the work of a master, or possesses high artistic values, or represents a significant	Period of Significance
	and distinguishable entity whose components lack individual distinction.	1883-1961
$\Box$ D	Property has yielded, or is likely to yield, information	
	important in prehistory or history.	Significant Dates
		1883
		1959
Cuitoui	- Considerations	
	a Considerations " in all the boxes that apply)	
		Significant Person
Proper	ty is:	(Complete only if Criterion B is marked above)
A	owed by a religious institution or used for religious purposes.	N/A
ХВ	removed from its original location.	Cultural Affiliation
c	a birthplace or grave.	N/A
D	a cemetery.	
E	a reconstructed building, object, or structure.	Architect/Builder N/A
F	a commemorative property.	
G	less than 50 years old or achieving significance	

Period of Significance (justification)

within the past 50 years.

The Carmel Monon Depot's period of significance begins with its construction in 1883 and extends until 1961, the National Register of Historic Place's arbitrary 50-year cut-off date.

(Expires 5/31/2012)

Carmel Monon Depot	
Name of Property	

Hamilton, Indiana
County and State

#### Criteria Consideratons (explanation, if necessary)

The structure meets Criteria Consideration B because it was moved approximately 50 feet west of its original location (adjacent to the Monon Railroad tracks) in 1980. The new location allowed the building to keep the same orientation to the rail line, at a distance that moved it off of the right-of-way, as required by the owner at the time.

Statement of Significance Summary Paragraph (provide a summary paragraph that includes level of significance and applicable criteria)

The Carmel Monon Depot is eligible for the National Register under Criterion A. The building is an example of a latenineteenth century, small-town railroad depot. The depot was, and remains, the most tangible place associated with the rail era of Carmel. As the second-oldest depot in Hamilton County, the structure is in an area that saw increased population and economic activity related to railroad expansion. It is one of less than 250 surviving rail depots in Indiana and is the oldest surviving depot used by the Monon Railroad's Monon-Indianapolis section of the Indianapolis-Chicago Airline, a major Indiana rail line connecting central Indiana to Chicago. The period of significance extends from its construction date, 1883, through 1961, the arbitrary National Register cut-off date.

Narrative Statement of Significance (provide at least one paragraph for each area of significance)

#### Railroads in Indiana

In 1832, the Indiana General Assembly chartered eight possible railroad lines to connect the state's rich central agricultural land and centrally-located capitol to Lake Michigan and the Ohio River. Early track expansion was slow. Government officials supported canals as the next step in transportation. At the same time, a debt crisis cut funding and slowed Indiana's internal improvements during the late 1830's. By the end of the 1840's, only 100 miles of completed track existed within Indiana. However, the 1850s brought a railroad construction boom to the Hoosier state. By 1860, over 2,000 miles of railroad tracks crossed Indiana, successfully linking 71 of Indiana's 92 counties with the East Coast, Great Lakes, and Chicago. As Richard Simons and Frances Parker, authors of *Railroads of Indiana* argue, "Indiana became a railroad state, and the railroad became the central fact in Indiana's growth and development" and ultimately "the driving force in Indiana's economy." Indiana's economy now benefitted from connections to Chicago, St. Louis, Cincinnati, Louisville, Columbus, Detroit, Toledo, Pittsburgh, and Buffalo, with further connections to New York, Baltimore, and Philadelphia. During the height of the railroad movement in the early twentieth century, the state claimed 7,426 miles of track and over 1,500 depots, leaving few communities more than 10 miles away from the nearest rail line. By becoming the dominant transportation force within Indiana and the rest of America, railroads forged regional economies, fostered population growth in small communities, and help create a national identity and a shared American culture.

#### The Monon Line

The Monon Railway, considered "the Hoosier Line" since it traversed the state and only had rail lines within Indiana, operated 603 miles of track at its peak during the early twentieth century. Chartered in 1847, the New Albany and Salem Railroad aimed to turn the proposed macadam road from New Albany to Crawfordsville into a privately-owned railroad. Instead of simply connecting central Indiana's agricultural products to the Ohio River, the company decided to expand its reach to Lake Michigan so Indiana's northern and southern water highways were connected and goods could travel the entire length of the state. On June 30, 1854, the first train from Michigan City arrived in New Albany, marking the first successful railroad trip across Indiana. After five years of financial woes linked to the Panic of 1857 and high debt, the company renamed itself the Louisville, New Albany, and Chicago Railway (LNA&C) in 1859 and set its sights towards the ultimate goal of reaching Chicago.

<sup>&</sup>lt;sup>2</sup> Richard S. Simons and Francis H. Parker, Railroads of Indiana (Bloomington: Indiana University Press, 1997), 1.

<sup>&</sup>lt;sup>3</sup> Ibid., 15.

<sup>&</sup>lt;sup>4</sup> Ibid., 11, 15.

<sup>&</sup>lt;sup>5</sup> Ibid., 15.

<sup>6</sup> Ibid., 21.

<sup>&</sup>lt;sup>7</sup> Richard S. Simons, "Indiana's Lifeline," Traces Summer 1996, 6.

(Expires 5/31/2012)

Carmel Monon Depot

Name of Property

Hamilton, Indiana
County and State

Indiana railroad promoters saw the benefit of connecting state capital Indianapolis with the Midwestern metropolis Chicago as early as 1865, creating the Indianapolis, Delphi, and Chicago Railway company that year, but construction on the railway did not start until 1875. When the rail line, then known as the Chicago and Indianapolis Air Line Railway, reached Delphi, Indiana in 1879, it crossed paths with the LNA&C line in the small northwestern Indiana town of Monon. Seeing the newly constructed line as its way to expand into Illinois, LNA&C purchased the Chicago and Indianapolis Air Line in 1881 and the two companies officially merged in 1883. This merger added 183 miles to the LNA&C's original 296-mile route between Louisville and Michigan City. Throughout the next decade the company, usually referred to by the nickname that later became its corporate title, "Monon," accumulated other short lines throughout the state including a line going to the popular resort of French Lick and another connecting the coal mining fields in Bloomfield and limestone quarries in Bedford.

Eventually the Monon Railroad became the go-to line for transporting people and goods across Indiana, influencing the state's geography and economic opportunities. Over a dozen Indiana towns were founded specifically on the Monon line including Francesville, named after the company president's daughter (1852), Brookston, named in honor of Monon president James Brooks (1853), and Roachdale, named for the Monon Company director (1880). Sometimes called "the College Line," the Monon connected Indiana University in Bloomington, Wabash College in Crawfordsville, Greencastle's Depauw University, Purdue University in Lafayette, and Butler University in Indianapolis, allowing students a quick connection to Indianapolis, different campuses across the state, and the recreational opportunities of Chicago. Business people benefitted from the round-trip Indianapolis-Chicago service, connecting the two major cities with daily routes. It also linked with major east-west lines including the Baltimore & Ohio, the Grand Trunk Western, the New York Central, and the Erie, opening up shipping routes for Indiana's agricultural products, limestone, and industrial goods. 10

The Monon Railroad reached far beyond a simple transportation route, however. As time passed it became an Indiana institution with cultural significance. Notable businessmen including America's richest man, John Jacob Astor and banker J. Pierpont Morgan controlled the line during the early twentieth century, and James Roosevelt, future president Franklin Delano Roosevelt's father, acted as the line's president from 1883-1884. Indiana poet James Buchanan Elmore, author of "The Monon Wreck," and Hoosier humorist George Ade, who produced the poetry booklet *Monon Madrigals*, used the rail line as inspiration. Capitalizing its collegiate connection, in the 1940s the company painted its passenger cars red and gray to represent Indiana University and Wabash College's school colors and chose black and gold, the colors shared by Purdue and DePauw, for its freight equipment. Extra trains for football games and weekly service from Bloomington to Chicago made the Monon Railroad an important part of collegiate life for generations of Hoosiers.

Even though the rail line was beloved by many Hoosiers, by the late 1950s the automobile all but replaced passenger train service. In 1959 the Monon cancelled its Indianapolis-Chicago service. In 1967, it halted its last route, the Louisville-Chicago. During the line's final run, passengers appeared in each station's vestibule to play "Taps" and the Lowell High School Marching Band met the train with appropriately somber music. <sup>14</sup>The Monon Railroad was purchased by Louisville & Nashville (L&N) in 1971 and systematically disassembled over the next 16 years. <sup>15</sup>

#### Hamilton County

Agriculture ruled Hamilton County and most of central Indiana since the white settlers came to the area in the early nineteenth century. The majority of residents lived on farms and grew corn or wheat for their own consumption until technological advances and previously cleared land made larger-scale production possible in the 1850s. 16

While the county's earliest residents did not expect to profit from their harvests, later farmers looking for a market had to haul their animals and surplus crops to Lawrenceburg, Lafayette, or Cincinnati. The time and effort needed to trek to the

<sup>&</sup>lt;sup>8</sup> Ibid., 9.

<sup>&</sup>lt;sup>9</sup> Richard S. Simons, "Indiana's Lifeline," *Traces* Summer 1996, 10.

Monon Railroad Historical-Technical Society, "We Been Workin' On th' Railroad......!" (Booklet by Monon Railroad Historical-Technical Society),

<sup>11</sup> Simons & Parker, Railroads of Indiana, 132-133.

<sup>&</sup>lt;sup>12</sup> Monon Railroad Historical-Technical Society, "We Been Workin' On th' Railroad......!" (Booklet by Monon Railroad Historical-Technical Society),

<sup>&</sup>lt;sup>13</sup> Simons, 15; Monon Railroad Historical-Technical Society, "Monon History" from <a href="http://www.monon.org/history.html">http://www.monon.org/history.html</a> cited 10/24/11.

<sup>14</sup> Simons, 15.

<sup>15</sup> Simons & Parker, 133.

<sup>&</sup>lt;sup>16</sup>John F. Haines, History of Hamilton County Indiana (Indianapolis: B.F. Bowen & Co., 1915), 274.

(Expires 5/31/2012)

Carmel Monon Depot

Name of Property

Hamilton, Indiana
County and State

nearest river port and broker a price for their wares made each trip almost unprofitable. When Hamilton County's first railroad, the Peru-Indianapolis line, opened in 1851, citizens feared that the rail service would direct all forms of business to Indianapolis, leading to a collapse of home industries and a decline in service-related establishments such as taverns. Instead, the revolutionary form of transportation allowed Hamilton County to benefit from its connection to the state's capital and bolstered the county's population. With stops in Fishers, Noblesville, Cicero, Arcadia, and Atlanta, the Peru-Indianapolis Railroad fostered growth in these eastern Hamilton County communities, allowing locals easier access to larger markets, Indianapolis businesses, and higher prices for their grain and hogs.

#### Carmel, Indiana

Bethlehem, Indiana, straddling the line between Clay and Delaware Townships in Hamilton County, was first platted in 1837 by Daniel Warren, Alexander Mills, John Phelps, and Seth Green. Located 14 miles north of Indianapolis and six miles west of Hamilton County seat Noblesville, the settlement was originally started by Quakers who left the Carolinas during the 1820s, drawn to central Indiana's rich agricultural land. The town slowly grew, with additional lots platted throughout the 1840s and 1850s. When the town was granted a post office in 1846, city officials discovered that a Bethlehem Post Office already existed in Indiana so another biblical name, Carmel, was chosen. Eventually the town petitioned for incorporation under the new name in 1874, officially becoming the town of Carmel.

A small farming community, Carmel depended on Noblesville for most of its goods, railroad access, and mail service until 1883. When the Monon Railroad's Indianapolis-Chicago Airline passed through downtown Carmel on its path to Indianapolis in 1883, the city and the western half of Hamilton County were finally connected to the rest of the state. The railroad constructed a 45 foot x 18 foot wooden structure at the corner of 1<sup>st</sup> Street and 2<sup>nd</sup> Avenue to serve as a "combination depot" equipped with room for both waiting passengers and freight storage. The depot immediately became a Carmel landmark and allowed the town to further develop its connections to Indianapolis, northern Indiana, and Chicago.

The building, located adjacent to the tracks, resembles most combination depots built between 1880 and 1900. In the railroads' earliest days, any existing building sitting close to the tracks could be used by railroad companies as a center of operations. However, as the railroads' influence and popularity grew, a standardized depot form based on efficiency was developed. Carmel's Monon Depot embodies this simple yet effective ground plan. The depot's narrow, rectangular plan was situated parallel to the Monon track, giving quick access to passing trains. Its centrally-located agent office has a large bay window which allowed the depot supervisor to keep an eye on the tracks, sell tickets to passengers, oversee shipments passing through the depot's southern freight room, and tend to any company paperwork that might cross his desk. A sliding freight door situated on interior tracks along the building's east side allowed conductors to easily move goods from freight cars to the depot's storage while an identical door on the west side let customers transfer goods into their wagons. The depot's north side included a waiting room where passengers and their friends or family could gather around the building's coal stove on cold days when waiting for the next train to arrive. Another standard depot feature seen on the Carmel depot is a wide roof overhang which protected passengers and packages from inclement weather, making sure that they would be relatively dry when they boarded the train.

While Carmel benefitted from Noblesville's railroad access for over thirty years, having a depot within the city limits allowed Carmel to gain social benefits associated with direct railroad access. Railroad depots connected small-town America to the hustle of city life. As John Stilgoe, a railroad historian, says "in turn-of-the-century small towns, the depot served not only as the information funnel, but as a prism through which Main Street folk peered at metropolitan life." Instead of relying on tri-weekly mail deliveries via Noblesville, Carmel citizens could now get their news almost instantly through the depot telegraph office or pick up mail from the daily postal car deliveries. Merchandise from popular mail-order catalogues like Montgomery Ward & Co. and Sears & Roebuck could be picked up from the freight window as soon as the train pulled into downtown Carmel, an incentive for Carmel citizens wanting to order large or heavy goods.

<sup>17</sup> Ibid., 275.

<sup>18</sup> Ibid., 268.

<sup>19</sup> Ibid., 274

<sup>&</sup>lt;sup>20</sup> The Polis Center, "Carmel-Narrative History," from <a href="http://www.polis.iupui.edu/RUC/Neighborhoods/Carmel/CarmelNarrative.htm">http://www.polis.iupui.edu/RUC/Neighborhoods/Carmel/CarmelNarrative.htm</a>, accessed 10/26/11.

<sup>&</sup>lt;sup>21</sup> John R. Stilgoe, Metropolitan Corridor: Railroads and the American Scene (New Haven, Yale University, 1983), 195.

<sup>&</sup>lt;sup>22</sup> Ibid., 198-199.

<sup>&</sup>lt;sup>23</sup> Ibid., 206-209.

<sup>&</sup>lt;sup>24</sup> Tom Rumer, "Railroad Depots Linked Towns to Wider World," Carmel Star (March 31, 2007), 7.

(Expires 5/31/2012)

Carmel Monon Depot

Name of Property

Hamilton, Indiana County and State

Residents could also take day-trips to Chicago or Indianapolis to set up business contacts or shop in the big city. In 1911, the Monon Railroad introduced the *Hoosier*, a specialty passenger train dedicated to the Indianapolis-Chicago route. Pulling into Carmel, the first stop after Indianapolis, at 8:00 each morning, the train would reach Chicago by noon. It would then leave at 6:00pm, allowing a full day in the city before returning to Carmel at 10:00pm. A night coach offered businessmen the option of using the Hoosier's sleeping car and arriving in Chicago early so they could take advantage of a full business day. 26

Economic benefits also accompanied the new rail line. Area dairy farmers used the line to quickly ship gallons of milk to a processing plant in Sheridan, a small town 12 miles northwest of Carmel which was another stop along the Monon. During the early twentieth century, three major Carmel industries shipped large volumes of orchids grown in local greenhouses. wine bottled in Carmel plants, and Rhode Island chickens from a nearby hatchery.<sup>27</sup> Even after passenger trains lost their popularity during the 1950s, the Monon Railroad continued to bring businesses to Carmel. Tons of Florida-grown produce passed through the depot every winter and Purdue University-owned Lynnwood Farms, located at 116<sup>th</sup> Street and White River, express shipped its hogs across the country using the Monon's freight cars. Lumber yards, coal bins, feed and seed plants, and chemical companies, all major businesses with big shipping needs, moved to Carmel specifically for its reliable rail access and quick service across Indiana.28

Even though the Monon Railroad experienced a revival that renewed interest in travelling by train, increasing costs and lower demand ultimately took their toll on the railroad's Indianapolis-Chicago passenger service, which stopped in 1959. The depot continued to serve as a freight stop and rail line office as trains competed with the growing use of trucks using the new interstate highway system and airplanes that offered quicker travel times to meet shipping needs. In 1974, the Carmel Monon Depot handled its last shipments and closed its doors.

#### Since the Depot's Closing

When the depot finally closed in 1974, there was immediate concern within the community that the 90-year old structure would be demolished.<sup>29</sup> Even though some citizens considered the abandoned building a "'tinderbox,' 'fire trap,' 'fun factory,' and 'menace,'" the Carmel Clay Historical Society offered to buy and preserve the structure.<sup>30</sup> L&N, the rail company which merged with Monon in 1971, agreed to sell the building for a nominal fee if it was moved to a private lot. After substantial fundraising efforts and calls for community involvement, the historical society acquired a piece of property adjacent to L&N's land and, in 1980, moved the depot one lot west of its original location, situating it on a new foundation that included a basement.31 A substantial interior and exterior renovation followed the move, transforming the building into museum space. 32 In the museum, the society tells the story of Clay Township and its connection to the Monon Railroad by displaying locally-significant artifacts. The Carmel Depot Museum includes a conference room, kitchenette, and modern bathroom in addition to its museum space.

When CSX, the large, national rail company that purchased L&N, pulled up the tracks in 1987, Carmel became the largest Indiana city to lose railroad access. For the next decade, a legal battle waged between CSX and the city of Carmel over land rights of the abandoned railroad right-of-way led to court decisions that shaped national railroad real estate policy. Ultimately the courts ruled that the right-of-way land belonged to individual property owners, allowing the city of Carmel to rule the area condemned and take possession of the land. 33 This allowed Carmel city officials, with overwhelming public support, to turn the land into a greenway, connecting to the existing Monon Trail through Indianapolis. Completed in 2001, the trail stretches 13.1 miles from downtown Indianapolis to northern Carmel offering a paved multiuse path for thousands of Hoosiers each year. 34 Besides creating a walking and biking path, creation of the Monon Trail allowed Carmel to physically preserve its railroad heritage even after CSX removed the track. Even though the depot has been moved from its original location, it still maintains a sense of geographic context, with its larger bay window still overseeing activity on

<sup>&</sup>lt;sup>25</sup> William Bennet Stewart, "All Aboard: Last Call for the Monon Line," *Indianapolis Monthly* (July 1985), 34.

Bob Boxell, "In the heyday of the Carmel Monon Station," Hamiltonian (October 1977), 8.
 Rumer, "Railroad Depots Linked Towns to Wider World," 7.

<sup>28</sup> Boxell, 7.

<sup>&</sup>lt;sup>29</sup>"Sue's Script," Carmel Topics, Aug. 16, 1975, 2.

<sup>31 &</sup>quot;L&N Ultimatum: Move Depot," Carmel News Journal, Mar. 26, 1980, 1; "Monon Depot to Get Facelift," Carmel Journal, Oct. 17, 1979, 1.

<sup>32 &</sup>quot;Depot Renovation Almost Complete After 10 Years," Carmel Topics, Nov. 5, 1986, 4.

<sup>33 &</sup>quot;Carmel, Indiana (25,600)," 103.

<sup>&</sup>lt;sup>34</sup> Rails-to-Trails Conservancy, "Trail of the Month: Monon Trail, Indianapolis-June 2002," from http://www.railstotrails.org/news/recurringfeatures/trailmonth/archives/0206.html, cited 10/24/11.

(Expires 5/31/2012)

Carmel Monon Depot

Name of Property

Hamilton, Indiana
County and State

the busy path that still runs miles north and south. The Carmel Monon Depot, one of less than 250 surviving railroad depots in Indiana and one of only three remaining near their original Hamilton County locations, acts as a convenient stop for those using the greenway, as well as a reminder of the rail system that once crossed much of central Indiana.

Developmental history/additional historic context information (if appropriate)

#### 9. Major Bibliographical References

Bibliography (Cite the books, articles, and other sources used in preparing this form on one or more continuation sheets)

#### Secondary Sources

- "Carmel, Indiana (25,600)" 99-104. Carmel Clay Historical Society Monon Railroad File.
- Haines, John F. *History of Hamilton County Indiana*. Indianapolis: B.F. Bowen & Co., 1915.
- Monon Railroad Historical-Technical Society. "A Brief History of 'Old Town' Carmel." Carmel Clay Historical Society Monon Railroad File.
- Monon Railroad Historical-Technical Society. "We've Been Workin' on 'th Railroad.......!" Carmel Clay Historical Society Monon Railroad File.
- Parker, Francis H. *Indiana Railroad Depots: A Threatened Heritage*. Muncie, IN: Ball State University, 1989.
- Shirts, Augustus Finch. A history of the formation, settlement, and development of Hamilton County, Indiana. Noblesville, IN: Augustus Finch Shirts, 1901.
- Simons, Richard S. and Francis H. Parker. *Railroads of Indiana*. Bloomington: Indiana University Press, 1997.
- Stilgoe, John R. *Metropolitan Corridor: Railroads and the American Scene*. New Haven: Yale University Press, 1983.

#### Newspapers

- Birchfield, Rodger. "Carmel to Restore Station." *Indianapolis News.* 22 September, 1975, 20.
- Boxell, Bob. "In the Heyday of the Carmel Monon Station." *Hamiltonian*. October 1977, 8-9.
- Conn. Earl. "Still Under Construction." Muncie Star. 14 April 2002, 4E.
- "Depot May Open in Summer." Carmel Topics. 25 April 1984.
- "Depot Renovation Almost Complete After 10 Years." Carmel Topics, 5 November 1986, 4.
- "Historians Vow to 'Save the Depot." Carmel Journal. 25 May 1977, 1.
- "Historic Depot May Open July 4." Carmel Journal. 15 June, 1983, 3.

Carmel Monon Depot Name of Property	Hamilton, Indiana County and State
Kitchen, Lisa. "Monon Depot Back On Track." Carmel Tribune. 13 April	1983, 1, 14.
"L&N Ultimatum: Move Depot." Carmel News Journal. 26 March, 1980,	
"Monon Depot Moved." Carmel Topics. 1976. (CCHS Newspaper Clipp	oing File)
"Monon Depot to Get Face Lift." Carmel Journal. 17 October, 1979, 1.	
"Monon Gets Coat of Paint; Lots Left to Go." Carmel Journal. 20 June	1984.
"Monon Moved." Carmel News Journal. 1980. (CCHS Newspaper Clip	ping File)
"Remodeling History." Carmel News Journal. 1980. (CCHS Newspape	r Clipping File)
Rumer, Tom. "Railroad Depots Linked Towns to Wider World." Carmel 2007, 7.	Star. 31 March
Stewart, William Benning. "All Aboard: Last Call for the Monon Line." In Monthly July 1987, 34-37.	ndianapolis
"Sue's Script." Carmel Topics. 16 August 1972, 2.	
Electronic Sources "Carmel, Indiana." Monon Railroad Historical-Technical Society. 2009. http://www.monon.org/location0410.html	
Carmel-Clay Parks & Recreation. "Monon Greenway Trail Guide." 1 Ja http://www.carmelclayparks.com/docs/brochures/monon_greenwa	
"Local History Timeline." Carmel Clay Historical Society.  http://www.carmelclayhistory.org/local-history/local-history-timeline	2
Monon Railroad Historical-Technical Society. 2011. http://www.monon	.org/index.html
Polis Center. "Carmel-Narrative History." <a href="http://www.polis.iupui.edu/RUC/Neighborhoods/Carmel/Car&lt;/td&gt;&lt;td&gt;elNarrative.htm&lt;/td&gt;&lt;/tr&gt;&lt;tr&gt;&lt;td&gt;Rails-to-Trails Conservancy. " indiana-<br="" monon="" month:="" of="" the="" trail="" trail,="">2007. http://www.railstotrails.org/news/recurringfeatures/trailmonth/archive</a>	
preliminary determination of individual listing (36 CFR 67 has been requested previously listed in the National Register previously determined eligible by the National Register designated a National Historic Landmark recorded by Historic American Buildings Survey #X	ary location of additional data: State Historic Preservation Office Other State agency Federal agency Local government University Other e of repository: Carmel Clay Historical Society
Historic Resources Survey Number (if assigned):056 098 5	5015

(Expires 5/31/2012)

Carmel Mo Name of Prop				Hamilton, Indiana County and State			
10. Geogr	aphical Data						_
Acreage of		s than one ed resource acreage	e)				
UTM Refer	ences nal UTM references on	a continuation sheet)					
1 16	574281	4425594	3				
Zone	Easting	Northing		Zone	Easting	Northing	
2 Zone	Easting	Northing	4	Zone	Easting	Northing	
from the de easternmos	pot's exterior walls at end of the stairs  Justification (expert depot was move	s. On the east side of to the depot's deck.	of the structur	re the bo	undary is a line fiv	s a line 10 feet (ten feet) distar e feet (five feet) east of the s a modest buffer area and not	
11. Form F	repared By						
name/title	Hilary Retseck, K	elsey Brennan (inter	rns) and Reb	ecca Sn	nith, Community P	reservation Specialist	
organizatio	n <u>Indiana Landm</u>	arks			_ date _11/21/20	11	
street & nu	mber 1201 Centr	al Avenue			_ telephone 317-	-639-4534	
city or town	Indianapolis				state IN	zip code 46202	
e-mail	rsmith@indianal	andmarks.org	- 100				
Additional	Documentation						
		th the completed for	m:				
• <b>M</b> a	ps: A USGS ma	<b>p</b> (7.5 or 15 minute s	series) indica	iting the	property's location		
A S	Sketch map for his	storic districts and pr	operties hav	ing large	acreage or nume	rous resources. Key all	

Continuation Sheets

photographs to this map.

• Additional items: (Check with the SHPO or FPO for any additional items)

NPS Form 10-900 OMB No. 1024-0018	(Expires 5/31/2012)
Carmel Monon Depot	, Hamilton, Indiana
Name of Property	County and State
Photographs:	
Submit clear and descriptive black and white photographs. The size of each imaginately per inch) or larger. Key all photographs to the sketch map.	ge must be 1600x1200 pixels at 300 pp
Name of Property: Carmel Monon Depot	
City or Vicinity: Carmel	
County: Hamilton State: IN	
Photographer: Kelsey Brennan	
Date Photographed: August 3, 2011	
Description of Photograph(s) and number:	
1 of 9: North and east elevations, looking southwest.	
2 of 9: North and east elevations looking southwest over Monon Greenway.	
3 of 9: East elevation, looking west.	
4 of 9: North elevation, looking south.	
5 of 9: West elevation, looking east.	×
6 of 9: South elevation, looking north.	
7 of 9: Interior of depot, looking north.	
8 of 9: Interior of depot, looking south.	
9 of 9: Interior detail of sliding freight door.	
9 of 9: Interior detail of sliding freight door.	


Property Owner:	
(Complete this item at the request of the SHPO or FPO.)	
name Carmel Clay Historical Society	
street & number 211 First Street, Southwest	telephone 317-846-7117
city or town Carmel	state IN zip code 46032

Paperwork Reduction Act Statement: This information is being collected for applications to the National Register of Historic Places to nominate properties for listing or determine eligibility for listing, to list properties, and to amend existing listings. Response to this request is required to obtain a benefit in accordance with the National Historic Preservation Act, as amended (16 U.S.C.460 et seq.).


Estimated Burden Statement: Public reporting burden for this form is estimated to average 18 hours per response including time for reviewing instructions, gathering and maintaining data, and completing and reviewing the form. Direct comments regarding this burden estimate or any aspect of this form to the Chief, Administrative Services Division, National Park Service, PO Box 37127, Washington, DC 20013-7127; and the Office of Management and Budget, Paperwork Reductions Project (1024-0018), Washington, DC 20503.

Carmel Monon Depot Name of Property

Hamilton, Indiana County and State




Carmel Monon Depot, c.1910



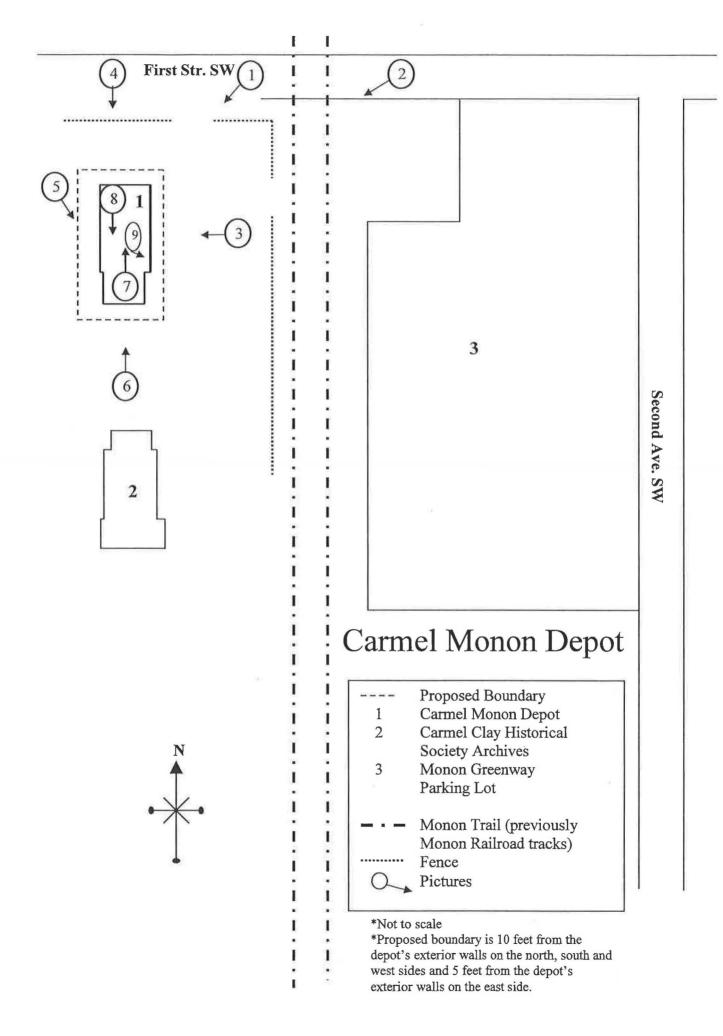
Carmel Monon Depot, c.1940

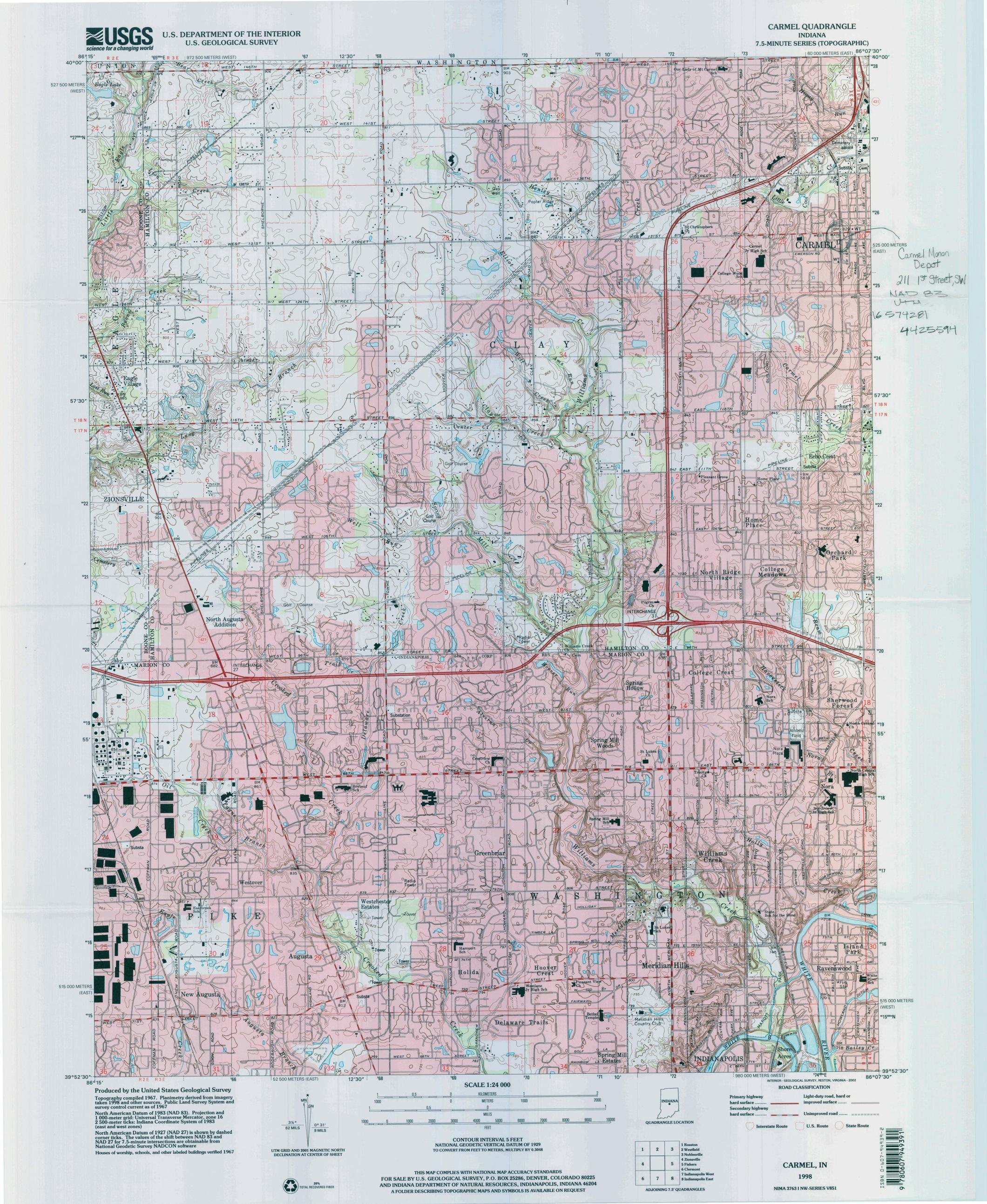
Carmel Monon Depot Name of Property

Hamilton, Indiana County and State



Carmel Monon Depot at original location, June 1972.























## UNITED STATES DEPARTMENT OF THE INTERIOR NATIONAL PARK SERVICE

## NATIONAL REGISTER OF HISTORIC PLACES EVALUATION/RETURN SHEET

REQUESTED ACTION: NOMINATION
PROPERTY Carmel Monon Depot NAME:
MULTIPLE NAME:
STATE & COUNTY: INDIANA, Hamilton
DATE RECEIVED: 5/10/13 DATE OF PENDING LIST: 6/07/13 DATE OF 16TH DAY: 6/24/13 DATE OF 45TH DAY: 6/26/13 DATE OF WEEKLY LIST:
REFERENCE NUMBER: 13000420
REASONS FOR REVIEW:
APPEAL: N DATA PROBLEM: N LANDSCAPE: N LESS THAN 50 YEARS: N OTHER: N PDIL: N PERIOD: N PROGRAM UNAPPROVED: N REQUEST: Y SAMPLE: N SLR DRAFT: N NATIONAL: N
COMMENT WAIVER: N
ACCEPTRETURNREJECT6 25 2013 DATE
ABSTRACT/SUMMARY COMMENTS:
RECOM./CRITERIA Accept A
REVIEWER ANGUS DISCIPLINE HISTORIAN
TELEPHONE DATE 6/25/2013
DOCUMENTATION see attached comments Y/N see attached SLR Y/N
If a nomination is returned to the nominating authority, the nomination is no longer under consideration by the NPS.

# R Indiana Department of Natural Resources

Division of Historic Preservation & Archaeology • 402 W. Washington Street, W274 • Indianapolis, IN 46204-27 Phone 317-232-1646 Fax 317-232-0693 dhpa@dnr.IN.gov+www.IN.gov/dnr/historic

April 26, 2013

Carol D. Shull Interim Keeper of the National Register National Park Service 2280 National Register of Historic Places 1201 "I" (Eye) Street, N.W. Washington D.C. 20005

Re: Carmel Monon Depot, Hamilton County, Indiana

Dear Ms. Shull,

Enclosed is a National Register of Historic Places nomination for the Carmel Monon Depot, Hamilton County, Indiana. The Indiana Historic Preservation Review Board reviewed the application and voted to recommend its approval to the National Register of Historic Places.

Please address any questions you or your staff may have about this nomination to my National Register staff, Paul Diebold, Frank Hurdis, or Holly Tate.

Sincerely,

Robert E. Carter, Jr.

State Historic Preservation Officer

Det fort-j.

REC:PCD:pcd

enclosure: nomination package

