

Canon City Downtown Historic District Fremont County, Colorado Gloria Mills Negatives: Colorado Preservation Office. 1300 Broadway, Denver Date: June 1983 600 block Main, north side

Building #3-7



Canon City Downtown Historic District Fremont County, Colorado Gloria Mills Negatives: Colorado Preservation Office, 1300 Broadway, Denver Date: June 1983 500 block Main, north side Building #10, 11, 12, 1, 2



CANON C	ITY DOWN	OWN	
HISTOR	IC DISTRI	ECT	
FREMONT	COUNTY,	COLORADO)
ronortii	Nama C-	reetso	_
roperty	Name 57	reelse	0
	1 1.	game.	7

Film Roll & Frame

Location_	looking	Eon	Main	Stree	tat5th
Block/Lot			/		
		00'			

Photographer/Date B. Simpson / 3-1-83
Facade Orientation NES camera Dir E



CANON CITY DOWNTOWN HISTORIC DISTRICT FREMONT COUNTY, COLORADO Property Name Street scape

Location looking Won Main just E. of 8th St Block/Lot Photographer/Date <u>B. S. mpson</u> / <u>3-1-83</u> Facade Orientation <u>N & S</u> /camera dir. <u>W</u>

Film Roll & Frame /



Canon City Downtown Historic District Fremont County, Colorado Gloria Mills Negatives: Colorado Preservation Office 1300 Broadway, Denver Date: June 1983

700 block Main, north side

Buildings #26, 47, 46, 45



Canon City Downtown Historic District Fremont County, Colorado Gloria Mills Negatives: Colorado Preservation Office 1300 Broadway, Denver Date: June 1983 600 block Main St., north side Buildings #3-7



Canon City Downtown Historic District Fremont County, Colorado Gloria Mills Negatives: Colorado Preservation Office 1300 Broadway, Denver Date: June 1983 Building #12, 1, 2



Canon City Downtown Historic District Fremont County, Colorado Gloria Mills Negatives: Colorado Preservation Office 1300 Broadway, Denver Date: June 1983 Building #1, 2



Property Name Street scape Location looking E. on Main St. @ 4th St.

Block/Lot

Photographer/Date B. Simpson / 3-1-83

Facade Orientation S#N /camera dir E

Film Roll & Frame /



Property Name Streetscape

Location looking Won Main just at 5th St.


Block/Lot

Photographer/Date **B. Simpson** / 3-1-83
Facade Orientation **N\$5**/camera dir **W**

Film Roll & Frame



Canon City Downtown Historic District Fremont County, Colorado Gloria Mills Negatives: Colorado Preservation Office 1300 Broadway, Denver Date: June 1983 United Methodist Church 8th & Main



HISTORIC DISTRICT FREMONT COUNTY, COLORADO Property Name Street cope Location looking W. on Main a 4th St. Block/Lot

CANON CITY DOWNTOWN

Photographer/Date B. Simpson / 3-1-83
Facade Orientation N & camera dir W
Film Roll and Frame



Canon City Downtown Historic District Fremont County, Colorado Gloria Mills Negatives: Colorado Preservation Office 1300 Broadway, Denver Date: June 1983 600 block Main, north side Buildings #3-7



Canon City Downtown Historic District Fremont County, Colorado Gloria Mills Negatives: Colorado Preservation Office 1300 Broadway, Denver Date: June 1983 Building 10, 11, 12



Canon City Downtown Historic District Fremont County, Colorado Gloria Mills Negatives: Colorado Preservation Office. 1300 Broadway, Denver Date: June 1983 300 block Main, south side Building #25, 32, 34, 35, 36



Building #1

Property	Name Cen	tral Bl	ock SF	N520
Location	513.	-515 M	PAIN ST	r
Block/Lot	t	/		
Photogra	pher/Date_	3. Simpso	n/3-	1-83
	rientation_			
Film Roll	l & Frame	FN 3	1.5	



Property Name Arthur Block 57N527
Location 5/7-5/9 MAIN St. /CANONING
Block/Lot/
Photographer/Date B. Simpson 8-1-83
Facade Orientation <u></u> camera dir <u>N</u>
Film Poll & Frame FAZ / //



PROPERTY NAME: Palace Drugs / HOVE	NS 5FN528
LOCATION: 601-603 Main Street	/ Canon Cita
BLOCK/LOT:	
PHOTOGRAPHER/DATE: M. Taylor	2-13-81

FILM ROLL & FRAME:

Building #3

FACADE ORIENTATION:



Property Name Harding B/ Main St. Location Block/Lot Photographer/Date B.Sim Facade Orientation 5 camera dir Film Roll & Frame FN 4 Building #4 CANON CITY DOWNTOWN HISTORIC DISTRICT FREMONT COUNTY, COLORADO



CANON CITY DOWNTOWN FREMONT COUNTY, COLORADO

PROPERTY NAME: HOVISON BUG	5 EN 530
LOCATION: 609-611 Mzm St.	
BLOCK/LOT:/	
PHOTOGRAPHER/DATE: M. Tzy W	1_ 2-13-81

FN 1

CAMERA DIR.

Building #5

FACADE ORIENTATION:

FILM ROLL & FRAME:

HISTORIC DISTRICT



ROPERTY N	IAME: 1	rner	Rex -	Meatre	5FN 5
					Gty
LOCK/LOT:					
HOTOGRAP	HER/DAT	E: _M.	Tayus	/	2-13-81

FILM ROLL & FRAME: FN

Building #6

FACADE ORIENTATION:



OCATION: _	627-631	Man St.	I councity
BLOCK/LOT:		/	2 12 61

5FN53Z

Course Hotel

FILM ROLL & FRAME: ______ Building #7

FACADE ORIENTATION:

PHOTOGRAPHER/DATE: ____/M ·



HISTORIC DISTRICT FREMONT COUNTY, COLORADO

CANON CITY DOWNTOWN


Property Name Harvey Opter, HiRBlock 5FN538
Location 421-423 Main St./Canon City Block/Lot

Photographer/Date B. Simoson / 3-1-83 Facade Orientation \(\section \) /camera dir \(\mathbb{N} \)

Film Roll & Frame FN 3



PROPERTY NAME: Aprey Blag. 5FN 559
LOCATION: 425-431 Main St. Comm City
BLOCK/LOT:/
PHOTOGRAPHER/DATE: M. TZYLOV , 2-23-81
FACADE ORIENTATION: 5 CAMERA DIR. N
FILM ROLL & FRAME: FN 2



CANON CITY DOWNTOWN FREMONT COUNTY, COLORADO

Property Name F. L. Smith Bldg 5FN540

Location 501-503 Main St Block/Lot Photographer/Date \underline{B} . Simpson /3-1-83 Facade Orientation \underline{S} /Camera Dir \underline{N}

Building #10

Film Roll & Frame FN 3 /

HISTORIC DISTRICT



Property Name Annex Bldg 5FN 541

Location 505-507 Main St.

Block/Lot /

Photographer/Date 8. Simpson / 3-1-83

Facade Orientation 5 /camera Dir N

Film Roll & Frame FN 3 / 7



FREMONT COUNTY, COLORADO

Property Name Sulphide Bldg 5FN 542

Location 509-511 Main St. / Canon City Block/Lot

Photographer/Date **B. Simpson** / 3-1-83
Facade Orientation **5** /camera dir N

Building #12

Film Roll & Frame FN 4/ 8

CANON CTTY DOWNTOWN HISTORIC DISTRICT



CANON	CITY	DOWN	TOWN
HISTO	ORIC 1	DISTR	ICT
FREMON	T CO	UNTY,	COLORAD

PROPERTY NAME: Fel	ler Bldg.	5FN 550
LOCATION: 518-5	nish oso	St
BLOCK/LOT:	1.	
PHOTOGRAPHER/DATE:	M Taylor	2-23-81
FACADE ORIENTATION:	N .	CAMERA DIR. <u>5</u>
FILM ROLL & FRAME:	FNZ	19



CANON CITY DOWNTOWN FREMONT COUNTY, COLORADO

HISTORIC DISTRICT

PROPERTY NAME: BUVVAGE Bldg LOCATION: 506-508 Main St	5FN551 Courn City
BLOCK/LOT:/	
PHOTOGRAPHER/DATE: M. Taylor	<u>/ 2-23-81</u>
FACADE ORIENTATION:	CAMERA DIR. S
FILM ROLL & FRAME: FN 2	20



Location 502 MAINST. Canon City Block/Lot Photographer/Date B. Simpson /

Property Name Ben Franklin 5FN552

Film Roll & Frame_ Building #15

Facade Orientation



PROPERTY NAME: BECH	uris Off.	Furniture	5FN553
PROPERTY NAME: BULL LOCATION: 424 A	uan St 1	com	City
BLOCK/LOT:		_/	
PHOTOGRAPHER/DATE:	M. Taylor	,	2-23-81

Building #16

FACADE ORIENTATION: FILM ROLL & FRAME:



PROPERTY NAME: Youling &	PREWIAV SHUSSH
LOCATION: 422 Man St	1 coun City
BLOCK/LOT:	
PHOTOGRAPHER/DATE: M. TZY 16	v , 2-23-81

D 1: 11 (- 1-11

Building #17

FILM ROLL & FRAME: ___



PROPERTY NAME: HV 16010 1801C		
LOCATION: 420 Main St	congr	City
BLOCK/LOT:		
PHOTOGRAPHER/DATE: M. Taylo	//	2-23-81

FN3

CAMERA DIR. _S

Building #18

FACADE ORIENTATION:

FILM ROLL & FRAME:



FREY MANE TOWNIED TV

PROPERTY NAME:	- 3110 334
LOCATION: 418 Main St	1 can City
BLOCK/LOT:	
PHOTOGRAPHER/DATE: M.T.	ular / 3-23-8

FN 3

Building #19

FILM ROLL & FRAME:

FACADE ORIENTATION:

CAMERA DIR.

550,550



FACADE ORIENTATION:
FILM ROLL & FRAME: ___

PROPERTY NAME: 1 hrm 26'5	510 55
LOCATION: 416 Main St	Canon City
BLOCK/LOT:	1
PHOTOGRAPHER/DATE: M. Taylor	2-23-81
FINOTOGRAFILE TO A 1	4
FACADE ORIENTATION:	CAMERA DIR



Property Name W	Laver & Bond Bldg 5 FN 558
Location 408	naver & Bond Bldg 5FN558 Main St/Canon City
Block/Lot	
Photographer/Date_	8. Simpson / 3-1-83
Facade Orientation	N /camera dir 5

Film Roll & Frame FN 3 / 17



CANON CITY DOWNTOWN
HISTORIC DISTRICT
FREMONT COUNTY, COLORADO

PROPERTY NAME: Pry & Gorge Lounge | Mewizm
LOCATION: 404-406 Mzm St | Czumuity Plumbing
BLOCK/LOT:

PHOTOGRAPHER/DATE: M. Taylor , 2-23-81

FACADE ORIENTATION: N CAMERA DIR. 5

FILM ROLL & FRAME: FN3 8



CANON CITY DOWNTOWN
HISTORIC DISTRICT
FREMONT COUNTY, COLORADO

FILM ROLL & FRAME:

PROPERTY NAME: CONTROL	0,, -	
LOCATION: 402 Main		City
BLOCK/LOT:		
PHOTOGRAPHER/DATE: M. TZ		2-23-81
FACADE ORIENTATION:	١.	MERA DIR. 5

5EN) 700

Caplainsi Du.

Building #23



Canon City Downtown Historic	
District	
Fremont County, Colorado	
PROPERTY NAME: Moupin Blag P.O. Blow	C 5FN56
LOCATION: 100 DIK. 4th Street	
BLOCK/LOT:	

PHOTOGRAPHER/DATE: M. Taylor 2-23-81

FACADE ORIENTATION: E CAMERA DIR. W

FILM ROLL & FRAME: FN 3



PROPERTY NAME:	non uty	rubic mpran
LOCATION:COYNEL	of Mocon	and Fifth
BLOCK/LOT:		
PHOTOGRAPHER/DATE:	M. Tzylor	2-23-81
FACADE ORIENTATION:	N	CAMERA DIR. S
FU 14 DOLL & FD 1145	FAI	. 19

Building #25



PROPERTY NAME:	tondovi	d Station	U 5FN533
LOCATION: 701	Main	Street	/ cause City
BLOCK/LOT:			
PHOTOGRAPHER/DATE	M.T.	ay lor	2-13-81

Building #26

FACADE ORIENTATION:



Property Name <u>Standard Station 5 FN 5 33</u>

Location <u>701 Main St./Canon City</u>

Block/Lot_____

Photographer/Date <u>B. Simpson / 3-1-83</u>

Facade Orientation <u>S</u>/camera dir <u>M</u>

Building #26

Film Roll & Frame FN4/3



District Fremont County, Colorado

Canon City Downtown Historic

PROPERTY NAME:	teme t	Slag	Dru 543
		Main St	/ Course City
BLOCK/LOT:			
PHOTOGRAPHER/DAT	F. M. Ta	yw	2-23-81
THO TOGETAL TIET OF C	4.1		6
FACADE ORIENTATIO	N:N		CAMERA DIR.

EEN ENE

Building #217

FILM ROLL & FRAME: _



FILM BOLL & FRAME: __

PROPERTY NAME Paunolds Bank

LOCATION: _	330-332	Man St	1 comm Cit	4
BLOCK/LOT:	6		.16	
PHOTOGRAP		M. Taylor	2-23	-81
PHOTOGRAP	nen/oxic.			_

5FN 561

CAMERA DIR.

Building #28



District Fremont County, Colorado

Canon City Downtown Historic

Property Name cattin Bldg 5FN 565 Location 304 Main St

Block/Lot 9

Photographer/Date B. Simpson /3-1-83 Facade Orientation N /camera dir 5

Film Roll & Frame FN3 / 25

Building #29



District			
Fremont County,	Colorado		
PROPERTY NAME:			N 5FN572
LOCATION:	ith and	Macon	
BLOCK/LOT:	13	15	+16
PHOTOGRAPHER/DATE:	M. Tay U	N 2	25-81
FACADE ORIENTATION:	E	CAMERA	DIR 5

#WH FNH

FILM ROLL & FRAME:

Canon City Downtown Historic



District	VII IIIDEOLIC			
Fremont County, Co	olorado			
			5FN	574
PROPERTY NAME:	istea Method	15+ W	ura	
LOCATION: Fight	A A A A A	· ·		
LOCATION:	c avia re			
BLOCK/LOT:	\	1.	+8	
PHOTOGRAPHER/DATE:	M. Taylor		2-25-	81
FACADE ORIENTATION:	5	CAM	IERA DIR	N
FILM ROLL & FRAME:	FNY	/	g.	
FILM HOLL & FINANCE				

Building #31

Canon City Downtown Historic



Canon City Downtown Historic District · Fremont County, Colorado PROPERTY NAME: EIKS CLUB 5FN 589 LOCATION: Macon and Fourth

BLOCK/LOT: _____ 15 / 9+10 PHOTOGRAPHER/DATE: M. Taylor 4-1-81

FACADE ORIENTATION: CAMERA DIR.

Building #32

FILM ROLL & FRAME: FN 5



Canon City Downtown Historic District Fremont County, Colorado Bill Simpson Negatives: City Planning Office, Canon City Date: April 1983 400 block Main St., south side Building #16-23



Canon City Downtown Historic District Fremont County, Colorado Bill Simpson Negatives: City Planning Office, Canon City Date: April 1983 300 block Main St., south side



Canon City Downtown Historic District Fremont County, Colorado Bill Simpson Negatives: City Planning Office, Canon City Date: April 1983 500 block Main St., north side




Canon City Downtown Historic District Fremont County, Colorado Bill Simpson Negatives: City Planning Office, Canon City Date: April 1983 Buildings #10, 11, 12, 1, 2 Main Street



Canon City Downtown Historic District Fremont County, Colorado Bill Simpson Negatives: City Planning Office, Canon City Date: April 1983 400 block Main St., north side



Canon City Downtown Historic District Fremont County, Colorado Bill Simpson Negatives: City Planning Office. Canon City Date: April 1983 400 block Main St., north side



Canon City Downtown Historic District Fremont County, Colorado Bill Simpson Negatives: City Planning Office, Canon City Date: April 1983 400 block Main St., north side



Canon City Downtown Historic District Fremont County, Colorado Bill Simpson Negatives: City Planning Office, Canon City Date: April 1983 500 block Main St., south side



Canon City Downtown Historic District Fremont County, Colorado Bill Simpson Negatives: City Planning Office, Canon City Date: April 1983 600 block Main St., north side








CANON CITY DOWNTOWN HISTORIC DISTRICT FREMONT COUNTY, COLORADO





CANON CITY DOWNTOWN
HISTORIC DISTRICT
FREMONT COUNTY, COLORADO

STREET SCAPE ---404 Main looking to East--photo taken in 1899

1899 ,

