NPS Form 10-900 United States Department of the Interior National Park Service

OMB	No.	1024-0018	
-----	-----	-----------	--

14000 967

gories and subcategories from the instructions.	MAY 1 5 2015
1. Name of Property Historic name: <u>Burr House</u> Other names/site number: <u>Name of related multiple property listing</u> :	Nat. Register of Historic Plac National Park Service
<u>N/A</u> (Enter "N/A" if property is not part of a multiple	property listing
2. Location Street & number: 1772 Vallejo Street City or town: San Francisco State: CA Not For Publication: Vicinity:	County: San Francisco - 075
3. State/Federal Agency Certification	
As the designated authority under the National H	istoric Preservation Act, as amended,
I hereby certify that this <u>v</u> nomination <u>req</u> the documentation standards for registering prope Places and meets the procedural and professional	erties in the National Register of Historic requirements set forth in 36 CFR Part 60.
recommend that this property be considered significant	es not meet the National Register Criteria. I ificant at the following
recommend that this property be considered signilevel(s) of significance:	
recommend that this property be considered significance:	ificant at the following
recommend that this property be considered significance: national statewide X_I Applicable National Register Criteria: A B X_C D	ificant at the following local
recommend that this property be considered significance: national statewide X_I Applicable National Register Criteria: A B X_C D Signature of certifying official/Title:	ificant at the following local
recommend that this property be considered significance: national statewide X_I Applicable National Register Criteria: A B X_C D	Iocal Iocal Iol8(14 Date
recommend that this property be considered significance: national statewide X_I Applicable National Register Criteria: A B X_C D Signature of certifying official/Title:	local Local Local Date Covernment
recommend that this property be considered significance: national statewide X_I Applicable National Register Criteria: A B X_C D A B X_C D Signature of certifying official/Title:	local Local Local Date Covernment

National Park Service / National Register of Historic Places Registration Form NPS Form 10-900 OMB No. 1024-0018

Burr House Name of Property

San Francisco, CA County and State

4. National Park Service Certification

I hereby certify that this property is:

Lentered in the National Register

____ determined eligible for the National Register

____ determined not eligible for the National Register

____ removed from the National Register

____ other (explain:)

Signature of the Keeper

<u> 6/ 2/ 20 15</u> Date of Action

5. Classification

Ownership of Property

(Check as many boxes as apply.) Private: Х

Public - Local

Public - State

Public - Federal

Category of Property

(Check only one box.)

Building(s)	Х
District	
Site	
Structure	
Object	

Burr House Name of Property San Francisco, CA County and State

Number of Resources within Property

Number of Resources with (Do not include previously li	1 V	
Contributing	Noncontributing	1 .1 11
2	<u>l</u>	buildings
		sites
		structures
		objects
2	<u>1</u>	Total

Number of contributing resources previously listed in the National Register ____0____

6. Function or Use **Historic Functions** (Enter categories from instructions.) DOMESTIC/single dwelling

Current Functions (Enter categories from instructions.) DOMESTIC/single dwelling

Burr House

Name of Property

San Francisco, CA County and State

7. Description

Architectural Classification (Enter categories from instructions.) LATE VICTORIAN/Italianate/Second Empire

Materials: (enter categories from instructions.) Principal exterior materials of the property:

Brick Wood Asphalt

Narrative Description

(Describe the historic and current physical appearance and condition of the property. Describe contributing and noncontributing resources if applicable. Begin with **a summary paragraph** that briefly describes the general characteristics of the property, such as its location, type, style, method of construction, setting, size, and significant features. Indicate whether the property has historic integrity.)

Summary Paragraph

The Burr House is bounded by Gough Street to the west, Franklin Street to the east, Green Street to the north and Vallejo Street to the south in the Cow Hollow neighborhood of San Francisco, California. The house is located in a predominantly urban residential area and is oriented south toward Vallejo Street. Constructed circa 1878, the three-story plus basement, wood-frame, Italianate style house with multiple angled bay windows and mansard roof sits on a brick foundation at the west side of the large rectangular parcel. The one-story covered porch was altered sometime between 1905 and 1913 but does not significantly affect the historic integrity of the house and has gained significance in its own right. Also on the parcel is a one-story, wood-frame cottage constructed circa 1878 that is located at the northwest portion of the parcel. West of the cottage, is a one-story, wood-frame garage constructed sometime between 1913 and 1938. The buildings are bordered on the east side by a lush garden setting consisting of a terraced lawn, mature trees, and shrubs. The house retains a high degree of integrity from the 1878 period of significance.

Burr House Name of Property San Francisco, CA County and State

Narrative Description

See Continuation sheets

8. Statement of Significance

Applicable National Register Criteria

(Mark "x" in one or more boxes for the criteria qualifying the property for National Register listing.)

- A. Property is associated with events that have made a significant contribution to the broad patterns of our history.

Х

- B. Property is associated with the lives of persons significant in our past.
- C. Property embodies the distinctive characteristics of a type, period, or method of construction or represents the work of a master, or possesses high artistic values, or represents a significant and distinguishable entity whose components lack individual distinction.
 - D. Property has yielded, or is likely to yield, information important in prehistory or history.

Criteria Considerations

(Mark "x" in all the boxes that apply.)

- A. Owned by a religious institution or used for religious purposes
- B. Removed from its original location
- C. A birthplace or grave
- D. A cemetery
- E. A reconstructed building, object, or structure
- F. A commemorative property
- G. Less than 50 years old or achieving significance within the past 50 years

Burr House Name of Property

Areas of Significance

(Enter categories from instructions.) _Architecture_____

Period of Significance c.1878-1913

Significant Dates

<u>c. 1878</u>_____ c. 1905-1913_____

Significant Person

.

(Complete only if Criterion B is marked above.)

Cultural Affiliation

Architect/Builder Wharf, Edmund M. (attributed)

San Francisco, CA County and State

Burr House Name of Property San Francisco, CA County and State

Statement of Significance Summary Paragraph (Provide a summary paragraph that includes level of significance, applicable criteria, justification for the period of significance, and any applicable criteria considerations.)

The Burr House is eligible for the National Register of Historic Places under Criterion C, at the local level of significance, because the residence embodies the distinctive characteristics of Italianate Architecture blended with the Second Empire Style. The Burr House retains a large garden which makes the property rare and exceptional within highly urbanized San Francisco. The garden setting provides a direct link to a particular period in history, and provides the Burr House with a high degree of character of place. The period of Significance for the Burr House begins in 1878, which, based on San Francisco's municipal records, is the most likely date of construction. The period of significance ends in 1913. According to the historic record, 1913 is the latest possible date of construction for the large, character-defining porch on the east façade of the house. As an integral architectural feature of the main entrance, the porch has attained significance in its own right.

The residence was constructed in San Francisco's Cow Hollow neighborhood by Ephraim Willard Burr for his son Edmund Coffin Burr at a time when the Cow Hollow was a relatively undeveloped area of the city. Ephraim Burr played a role in the development of that part of San Francisco; however the house is not directly associated with his productive life. Additional research and documentation may establish the Burr House's direct association with Edmund Burr, a chemist who made contributions to the sugar refining industry, and his daughter Alice Burr, an accomplished photographer and resident of the house during her productive life. Establishing these associations is outside the scope of this nomination.

The Burr House retains high historic integrity on its exterior. The interior retains many important character-defining features; however the rooms have been extensively modernized and have lost some of their integrity of design, workmanship, and feeling. One fireplace is missing, and no original lamps appear to survive. These changes in no way compromise the National Register eligibility of the Burr House

A garage and a small cottage also sit on the lot. The cottage is eligible as a contributing resource and represents a preserved aspect of the overall historic property. The cottage may also be eligible under additional contexts, including association with Edmund Burr's contributions to the sugar refining industry and association with Edmond's daughter Alice, an accomplished photographer and resident of the house during her productive life. Establishing significance within these additional contexts is outside the scope of this nomination. The garage appears to have been constructed after 1913, outside the period of significance for the Burr House.

Narrative Statement of Significance (Provide at least **one** paragraph for each area of significance.)

See Continuation sheets

Burr House Name of Property

9. Major Bibliographical References

Bibliography (Cite the books, articles, and other sources used in preparing this form.)

- 1890 through 1940 United State Federal Census Records. 2012. <u>Ancestry.com.</u> May 2013 <<u>http://www.ancestry.com></u>.
- Ancestry. <u>California Death Records.</u> May 2013 http://vitals.rootsweb.ancestry.com/ca/death/search.cgi.
- Assessor-Recorder, City and County of San Francisco. "Block/Lot 552/029" <u>Assessor's Map.</u> San Francisco, 1995.
- Birnbaum, Charles A., "Preservation Brief 36: Protecting Cultural Landscapes: Planning, Treatment and Management of Historic Landscapes." Washington D.C.: National Park Service, 1994.
- Bloomfield, Anne and Arthur Bloomfield, "Gables and Fables: A Portriat of San Francisco's Pacific Heights." Berkeley: Heydey, 2007.
- California Historical Society, Burr-Allyne Family Papers and Photographs 1839-2012.
- City of San Francisco, City Planning Commission, Resolution 6395, May 3, 1970.
- Hakenen, Ilza. "Ephraim Willard Burr, A California Pioneer." Masters Thesis, Humboldt State University, 2008.
- National Register Bulletin #15: How to Apply the National Register Criteria for Evaluation. Washington D.C.: National Park Service, 1990, revised 2002.
- Sanborn Fire Insurance Company. "San Francisco Vol. 4 Sheet 90b." <u>Digital Sanborn Maps.</u> << http://sanborn.umi.com.ezproxy.lapl.org/>>.
- Sanborn Fire Insurance Company. "San Francisco Vol. 3 Sheet 263." <u>Digital Sanborn Maps.</u> <<<u>http://sanborn.umi.com.ezproxy.lapl.org/>></u>.
- Sanborn Fire Insurance Company. "San Francisco Vol. 3 Sheet 228." <u>Digital Sanborn Maps.</u> <<<u>http://sanborn.umi.com.ezproxy.lapl.org/>></u>.
- Sanborn Fire Insurance Company. "San Francisco Vol. 3 Sheet 228 updated to 1950." <u>Digital</u> <u>Sanborn Maps.</u> <<http://sanborn.umi.com.ezproxy.lapl.org/>>.
- San Francisco Department of Building Inspection, building permits on file for Block/Lot 552/029

Burr House Name of Property

San Francisco Public Library. May 2013. < http://www.sfpl.org>.

San Francisco, CA County and State

San Francisco Public Library, San Francisco Historical Photograph Collection

Previous documentation on file (NPS):

- _____ preliminary determination of individual listing (36 CFR 67) has been requested
- _____ previously listed in the National Register
- _____previously determined eligible by the National Register
- designated a National Historic Landmark
- _____ recorded by Historic American Buildings Survey #_____
- _____recorded by Historic American Engineering Record #_____
- _____ recorded by Historic American Landscape Survey # ______

Primary location of additional data:

- ____ State Historic Preservation Office
- ____ Other State agency
- _____ Federal agency
- X_Local government
- _____ University
- X_Other

Name of repository: California Historical Society, San Francisco Planning Department

Historic Resources Survey Number (if assigned): _____

10. Geographical Data

Acreage of Property <u>12,535 square feet</u>

Burr House Name of Property

Use either the UTM system or latitude/longitude coordinates

See Longitude/Latitude Point Map at end of Section 8

Latitude/Longitude Coordinates

Datum if other than WGS84:_ (enter coordinates to 6 decimal places)

1. Latitude: 37.797288	Longitude: -122.430046
2. Latitude:	Longitude:
3. Latitude:	Longitude:
4. Latitude:	Longitude:

Or **UTM References**

Datum (indicated on USGS map):

NAD 1927 or	NAD 1983	
1. Zone:	Easting:	Northing:
2. Zone:	Easting:	Northing:
3. Zone:	Easting:	Northing:
4. Zone:	Easting :	Northing:

San Francisco, CA County and State

Burr House Name of Property San Francisco, CA County and State

Verbal Boundary Description (Describe the boundaries of the property.)

Beginning at a point on the northerly line of Vallejo Street distant thereon 82 feet 6 inches east of Gough Street; running thence northerly 137 feet 6 inches, thence at a right angle easterly 91 feet 2 inches; thence at a right angle southerly 137 feet 6 inches to the said northerly line of Vallejo Street; thence along said line of Vallejo Street westerly 91 feet 2 inches to the point of beginning; being lot 13 in Assessor's Block 552.

Boundary Justification (Explain why the boundaries were selected.)

The boundaries include the entire legal parcel because it is a buffer between the densely developed neighborhood and the house and reinforces integrity of setting, feeling and association with the nineteenth century when the house was constructed.

11. Form Prepared By

name/title: <u>Shannon Ferguson, Senior Associate</u> organization: <u>Chattel, Inc.</u> street & number: <u>71 Stevenson Street, Suite 400</u> city or town: <u>San Francisco</u> state: <u>CA</u> zip code: <u>94106</u> e-mail: <u>shannon@chattel.us</u> telephone: <u>(415) 264-9529</u> date: <u>March 2014</u>

Additional Documentation

Submit the following items with the completed form:

- Maps: Please see Longitude/Latitude Point Map at end of Section 8
- **Sketch map** for historic districts and properties having large acreage or numerous resources. Key all photographs to this map.
- Additional items: (Check with the SHPO, TPO, or FPO for any additional items.)

Burr House Name of Property San Francisco, CA County and State

Photographs

Submit clear and descriptive photographs. The size of each image must be 1600x1200 pixels (minimum), 3000x2000 preferred, at 300 ppi (pixels per inch) or larger. Key all photographs to the sketch map. Each photograph must be numbered and that number must correspond to the photograph number on the photo log. For simplicity, the name of the photographer, photo date, etc. may be listed once on the photograph log and doesn't need to be labeled on every photograph.

Photo Log

Name of Property: Burr House

City or Vicinity: San Francisco

County: San Francisco State: CA

Photographer: Chattel, Inc.

Date Photographed: 2013

Description of Photograph(s) and number, include description of view indicating direction of camera:

- **1 of 45.** Burr House, San Francisco, San Francisco County, CA. Chattel, Inc., 2013. Site, view north.
- **2 of 45.** Burr House, San Francisco, San Francisco County, CA. Chattel, Inc., 2013. Garden setting, view west.
- **3 of 45.** Burr House, San Francisco, San Francisco County, CA. Chattel, Inc., 2013. Garden setting, view northwest.
- **4 of 45.** Burr House, San Francisco, San Francisco County, CA. Chattel, Inc., 2013. Recessed area north of formal garden, garden setting, view west.
- **5 of 45.** Burr House, San Francisco, San Francisco County, CA. Chattel, Inc., 2013. Garden setting, view northwest.
- **6 of 45.** Burr House, San Francisco, San Francisco County, CA. Chattel, Inc., 2013. Garden setting, view southeast.
- **7 of 45.** Burr House, San Francisco, San Francisco County, CA. Chattel, Inc., 2013. View of garden setting from contemporary rear porch, view northeast.
- **8 of 45.** Burr House, San Francisco, San Francisco County, CA. Chattel, Inc., 2013. Aerial view of garden setting, view west.
- **9 of 45.** Burr House, San Francisco, San Francisco County, CA. Chattel, Inc., 2013. Aerial view of garden setting. Note garage and cottage roofs, view northwest.
- **10 of 45.** Burr House, San Francisco, San Francisco County, CA. Chattel, Inc., 2013. South façade of house, view north.

San Francisco, CA

Burr House		San Franci	
Name of Property		County and S	
11 of 45.	Burr House, San Francisco, San Francisco County, CA. Chattel	, Inc., 2013.	West
(elevation of house, view northeast.		
12 of 45.	Burr House, San Francisco, San Francisco County, CA. Chattel	, Inc., 2013.	North
	elevation of house, view south.		
13 of 45.	Burr House, San Francisco, San Francisco County, CA. Chattel	, Inc., 2013.	East
	elevation (left) and north elevation (right) of house, view southy	west.	
14 of 45.	Burr House, San Francisco, San Francisco County, CA. Chattel	, Inc., 2013.	East
	elevation of house, view northwest. Note garden setting.		
15 of 45.	Burr House, San Francisco, San Francisco County, CA. Chattel	, Inc., 2013.	Aerial
	view of roof of house, view northwest.		
16 of 45.	Burr House, San Francisco, San Francisco County, CA. Chattel	Inc., 2013.	Hall,
	basement, view east.	· · ·	,
17 of 45.	Burr House, San Francisco, San Francisco County, CA. Chattel	, Inc., 2013.	
	Bedroom, basement, view southwest.		
18 of 45.	Burr House, San Francisco, San Francisco County, CA. Chattel	, Inc., 2013.	
	Bathroom, basement, view southeast.		
19 of 45.	Burr House, San Francisco, San Francisco County, CA. Chattel	, Inc., 2013.	Utility
	room, basement, view west.		•
20 of 45.	Burr House, San Francisco, San Francisco County, CA. Chattel	, Inc., 2013.	
	Laundry room, basement, view northwest.		
21 of 45.	Burr House, San Francisco, San Francisco County, CA. Chattel	, Inc., 2013.	Gym,
	basement, view northeast.		
22 of 45.	Burr House, San Francisco, San Francisco County, CA. Chattel	, Inc., 2013.	Foyer,
	first floor, view northeast.	· · ·	.
23 of 45.	Burr House, San Francisco, San Francisco County, CA. Chattel	, Inc., 2013.	Foyer,
	first floor, view west.		•
24 of 45.	Burr House, San Francisco, San Francisco County, CA. Chattel	, Inc., 2013.	
	Library, first floor, view east.		
25 of 45.	Burr House, San Francisco, San Francisco County, CA. Chattel	, Inc., 2013.	Living
	room, first floor, view west.		-
26 of 45.	Burr House, San Francisco, San Francisco County, CA. Chattel	, Inc., 2013.	Dining
	room, first floor, view northwest.		-
27 of 45.	Burr House, San Francisco, San Francisco County, CA. Chattel	, Inc., 2013.	
	Kitchen, first floor, view northwest.		
28 of 45.	Burr House, San Francisco, San Francisco County, CA. Chattel	, Inc., 2013.	
	Breakfast room, first floor, view east.		
29 of 45.	Burr House, San Francisco, San Francisco County, CA. Chattel	, Inc., 2013.	Hall,
	second floor, view northwest.		
30 of 45.	Burr House, San Francisco, San Francisco County, CA. Chattel	, Inc., 2013.	Detail
	of skylight, hall, second floor, view northwest.		
31 of 45.	Burr House, San Francisco, San Francisco County, CA. Chattel	, Inc., 2013.	
	Bathroom, second floor, view east.		
32 of 45.	Burr House, San Francisco, San Francisco County, CA. Chattel	, Inc., 2013.	
	Bedroom, second floor, view southeast.		

Burr House Name of Property San Francisco, CA County and State

- **33 of 45.** Burr House, San Francisco, San Francisco County, CA. Chattel, Inc., 2013. Bedroom, second floor, view southwest.
- **34 of 45.** Burr House, San Francisco, San Francisco County, CA. Chattel, Inc., 2013. Bedroom, second floor, view northeast. Note sink at center.
- **35 of 45.** Burr House, San Francisco, San Francisco County, CA. Chattel, Inc., 2013. Master bedroom, second floor, view northeast.
- **36 of 45.** Burr House, San Francisco, San Francisco County, CA. Chattel, Inc., 2013. Master bathroom, second floor, view west.
- **37 of 45.** Burr House, San Francisco, San Francisco County, CA. Chattel, Inc., 2013. Family room, third floor, view west. Note skylight.
- **38 of 45.** Burr House, San Francisco, San Francisco County, CA. Chattel, Inc., 2013. Family room, third floor, view southwest.
- **39 of 45.** Burr House, San Francisco, San Francisco County, CA. Chattel, Inc., 2013. Office, third floor, view northeast.
- **40 of 45.** Burr House, San Francisco, San Francisco County, CA. Chattel, Inc., 2013. Bathroom, third floor, view southwest.
- **41 of 45.** Burr House, San Francisco, San Francisco County, CA. Chattel, Inc., 2013. South façades of garage (left) and cottage (right), view northeast.
- **42 of 45.** Burr House, San Francisco, San Francisco County, CA. Chattel, Inc., 2013. South façade of cottage, view north.
- **43 of 45.** Burr House, San Francisco, San Francisco County, CA. Chattel, Inc., 2013. East elevation of cottage, view west.
- **44 of 45.** Burr House, San Francisco, San Francisco County, CA. Chattel, Inc., 2013. Interior of cottage, view northwest.
- **45 of 45.** Burr House, San Francisco, San Francisco County, CA. Chattel, Inc., 2013. South façade of garage, view northwest.

Paperwork Reduction Act Statement: This information is being collected for applications to the National Register of Historic Places to nominate properties for listing or determine eligibility for listing, to list properties, and to amend existing listings. Response to this request is required to obtain a benefit in accordance with the National Historic Preservation Act, as amended (16 U.S.C.460 et seq.).

Estimated Burden Statement: Public reporting burden for this form is estimated to average 100 hours per response including time for reviewing instructions, gathering and maintaining data, and completing and reviewing the form. Direct comments regarding this burden estimate or any aspect of this form to the Office of Planning and Performance Management. U.S. Dept. of the Interior, 1849 C. Street, NW, Washington, DC.

National Register of Historic Places Continuation Sheet

Burr House
Name of Property
San Francisco, CA
County and State
N/A
Name of multiple listing (if applicable)

Section number <u>7</u> Page <u>1</u>

Narrative Description (continued)

Pittosporum street trees border the property at Vallejo Street. At the south, fronting the street is a low concrete wall topped with a wrought iron fence with a wrought iron entry gate at the center and a contemporary wrought iron automatic driveway gate at the west. North of the wall is a formally landscaped garden with box hedges and rose bushes. A brick retaining wall fronts a recessed area adjacent to the brick basement wall. The recessed area is paved in brick and filled with potted trees and rose bushes. The concrete wall with wrought iron borders this area of the garden on the west, separating it from the driveway. At the west perimeter is a mature tree, brick wall and concrete driveway that leads to the rear of the property.

East of the house is a scored concrete path that leads to the porch. The path is bordered by a large, mature ficus tree. A flagstone path borders the east elevation of the house where another large mature tree is located northeast of the porch. East of the paths is a terraced grass lawn with fountain at the center. Flagstone steps lead to the lower terrace which is bordered by low stone walls at the north and south. The east edge of the lot is marked by a tall concrete wall that belongs to the adjacent apartment building, and is covered with climbing vines. Three young trees and three mature acacia trees are planted next to the wall. The north portion of the property contains two outbuildings: a one-story garage at the northwest corner and a one-story cottage adjacent to the east. A wood deck is located at the northeast corner of the property and is bordered by a lattice wood fence that marks the northern boundary of the property. A concrete parking pad is located between the house and outbuildings. A flagstone path leads from the parking pad to the cottage deck and is bordered by mature plantings.

The house is a three-story plus brick basement, single-family home designed in the Italianate style with a Second Empire mansard roof. Roughly rectangular in plan, the wood-frame building has a mansard third story and a flat roof covered in rolled asphalt. It is clad in horizontal wood siding at the first and second stories and scalloped wood shingles at the third story. The primary façade faces south and features two angled bay windows that span the first through second floors. On the first and second stories, the fenestration pattern consists of double-hung, wood sash windows with paired segmental arched windows in the front bay and single arched windows in the angled bays. Windows have ornately carved hood molding with a shell at the front bay and are flanked by wood colonnettes. An overhanging cornice with wood brackets separates the second and third stories. The third story features angled dormer with double-hung, wood sash windows with arched top and elaborate hood molding.

The east elevation faces the garden. A covered entry porch is located at the south end of the elevation. The porch is supported by a raised painted brick foundation covered in stucco and wood steps with heavy carved wood balusters leading to the double glass and wood paneled front door. The flat porch roof is supported by columns and has a carved wood cornice and balusters. At the basement level beneath the porch is a glass and wood paneled door with sidelights and arched transom. Two double-hung, multi-light, wood-sash arched windows are located to the north. At the first story, north of the porch, is a double-hung, wood sash window with leaded glass and elaborate hood molding.

National Register of Historic Places Continuation Sheet

Burr House
Name of Property
San Francisco, CA
County and State
N/A
Name of multiple listing (if applicable)

Section number 7 Page 2

The second story features a paired segmental arched double-hung, wood-sash window (the north window has leaded glass) with hood molding. To the north is a single arched double-hung, wood-sash window with hood molding. The third story has two arched dormers with elaborately carved hood molding and double-hung, wood sash windows with arched top.

The north elevation basement level features two double-hung, multi-light, wood-sash arched windows and a paneled wood door with concrete steps. The first story has a contemporary wood deck with wood balusters and stairs that spans the width of the house. Fenestration at this level consists of large contemporary wood sash, fixed windows with arched transom flanking a contemporary glass door with arched transom. The second story features an angled bay window similar to those on the south façade and two segmental arched double-hung, wood-sash windows with elaborately carved hood molding. The third story has an angled dormer with double-hung, wood sash windows with arched top and elaborate hood molding. An arched dormer window with hood molding and double-hung, wood sash windows with arched top is located to the west. A fire escape is located at the second and third stories at the west end of this elevation.

The west elevation basement level has one arched, multi-light, double-hung, wood-sash window at the north end and one fixed arched window at the south end. This elevation features an angled bay window at the first through second stories and an additional window south of the angled bay. At the third story is an angled dormer with double-hung, wood sash windows with arched top and hood modling and two additional dormers with elaborately carved hood molding and double-hung, wood sash window with arched top.

Interior

The basement contains storage rooms, a wine cellar and a guest bedroom at the south end. The west end has a bathroom with contemporary fixtures and a mechanical room. At the north end is a fitness room and a laundry room with rear access to the north portion of the lot. At the center of the basement is a wide hallway with door at the east and stairs to the first floor. The first floor contains the public rooms of the house including a foyer with curving staircase, powder room, library, living room, dining room and eat-in kitchen. The second floor has two bedrooms at the south end, a bathroom and master bedroom walk-in closet at the east end, a third bedroom at the west end, and the master bedroom, and bathroom at the north end. The third floor contains an office and bathroom and the north. The family room at the south side is clad in redwood paneling with glass fronted wood cabinets on the north side. A skylight enclosed by a railing is located near the cabinets.

Outbuildings

The cottage is a one-story, wood-frame building with a gable roof covered in asphalt shingles. It sits on an unreinforced brick foundation and is clad in unpainted vertical wood siding. A brick chimney is located at the west end of the gable. Fenestration consists of six-over-six, double-hung, wood-sash windows. One window is located off-centered on the east elevation. Paired windows flank the centered wood door, which is sheltered by a vine covered pergola. Additional vines partially cover the cottage and mature plantings are located at the foundation.

National Register of Historic Places Continuation Sheet

Burr House
Name of Property
San Francisco, CA
County and State
N/A
Name of multiple listing (if applicable)

Section number 7 Page 3

The west elevation of the cottage is obscured by the adjacent garage. The north elevation faces the adjacent property and is not visible.

Located at the northwest corner of the property is a two-car garage. The one-story, wood-frame structure is clad in stucco and has a flat roof with parapet covered in rolled asphalt. Two roll up doors are located on the south elevation.

Alterations

The exterior of the house has been minimally altered since its completion in 1878. Historic photographs show that the current columns and roof on the porch at the east elevation are an alteration. Historic photographs and Sanborn maps indicate this was added to the existing porch sometime between 1905 and 1913. As an integral architectural feature of the main entrance, the porch has attained significance in its own right. Other exterior alterations to the house include replacement of the deck at the north elevation (1997). Sanborn maps show that the north elevation had a one-story porch and bay window until at least 1950. On the interior, building permits indicate that minimal structural work consisting of added concrete masonry units (CMU) at basement and partial retrofit of unreinforced brick masonry (1978, 1996), some fire/life safety upgrades (1997), and interior remodeling of kitchen and bathrooms (1996). With the exception of the third floor family room, the interior of the house appears to have undergone numerous alterations over time and does not retain integrity. Historic photographs show the family room retains its original wood paneling, bookcases and skylight with the only alteration being the addition of a bar. Landscape plans show that the garden was altered most recently in 1997 with a formal, designed landscape. The cottage was constructed circa 1878 and appears on the 1893 Sanborn map and historic photographs show the unpainted vertical wood siding, wood sash windows and pergola that exists today. The interior was remodeled in 1996-1997 and does not retain integrity. No building permits or historic photographs exist for the garage, but it appears in a 1938 aerial photograph, suggesting it was constructed between 1913 and 1938 and is therefore is outside of the period of significance.

United States Department of the Interior National Park Service

National Register of Historic Places Continuation Sheet

Burr House
Name of Property
San Francisco, CA
County and State
N/A
Name of multiple listing (if applicable)

Section number <u>8</u> Page <u>1</u>

Narrative Statement of Significance (continued)

Significance

The Burr House is eligible under Criterion C for its architecture. The house represents a unique combination of Italianate style house topped with a mansard roof that is distinctly Second Empire, and thus presents a hybrid of the two most popular architectural styles of the time. The Italianate style was first popularized in the patternbooks of Andrew Jackson Downing in the 1840s and 1850s, and would be the predominant style for houses built between the 1850s to the 1880s.¹ Along with Gothic Revival, this style emerged in England and rejected the more formal Classical Revival styles, instead emphasizing the free nature of rambling Italian villas.² Typical details of the style give an emphasis to the windows, cornices, and doorways, which are often heavily embellished with a variety of decorative motifs. Similar decorative emphasis is found on the Burr House, such as the ornately carved hood molding and wood colonnettes on bay windows. While the Italianate style was popular throughout the Midwest and along the West Coast, Virginia and Lee McAlister note in A Field Guide to American Houses that San Francisco contains a high concentration of this style of townhomes constructed side by side in rows as the city, "grew from a village to a principal port."³ Unlike the more plentiful rows of urban townhomes being constructed at the same time, the freestanding Burr House was constructed in the relatively undeveloped Cow Hollow area of the city allowing for greater architectural variation and embellishment on more than just the primary façade. The Burr family constructed the house circa 1878 and owned the property until 1969, with the house undergoing very few alterations during that time. Because of the long history of ownership by the Burr family and the relatively few alterations to the house, the Burr House retains integrity of design, materials and workmanship.

Placement and orientation the house on the site highlights its setting. The orientation of the house, with its main entrance facing east towards the garden and not south towards the street, reinforces the importance the setting has on the subject property. As lots in the neighborhood were sub-divided in the 1900s, the subject property was one of the few to retain its original lot size until 1970 when the lot was subdivided. To this day, the garden setting of the Burr House is visible from the street and harkens back to an era when Cow Hollow was a rural outpost to burgeoning San Francisco. Although the garden no longer retains integrity from the period of significance, it provides a sense of openness and breathing room from dense neighboring buildings, allowing the house to retain integrity of setting, feeling and association with the late nineteenth century.

Although no records exist to confirm the builder or architect, the cottage retains integrity and contributes to our understanding of the Burr House and property and the family's use of the property over time. The cottage may be significant for its association with the productive life of Edmund Burr and his daughter Alice, however further evaluation of these additional historic contexts is beyond the scope of this nomination.

¹ Virginia and Lee McAlester, A Field Guide to American Houses (New York: Alfred A. Knopf, 2006), 212.

² Ibid, 212.

³ Ibid, 212.

United States Department of the Interior
National Park Service

National Register of Historic Places Continuation Sheet

Burr House
Name of Property
San Francisco, CA
County and State
N/A
Name of multiple listing (if applicable)

Section number <u>8</u> Page <u>2</u>

Property History

At the time the Burr House was constructed, Cow Hollow was a relatively undeveloped area of the city. Block Books show that Ephraim Willard Burr owned numerous parcels in a 20 block area east-west from Larkin to Laguna streets and north-south from Filbert to Vallejo streets in Cow Hollow. The Burr house was constructed circa 1878 on parcel 29, and the property originally encompassed two lots, extending through to Green Street.⁴

Historic photographs show the house set within a large garden planted with trees, shrubs, grasses and flowering bushes. Narrow pathways paved in brick wound between the house and outbuildings. The plantings and pathways appear to be unplanned and not formally designed, reflecting the rural character of the agricultural surroundings of Cow Hollow at the time of construction. The garden was altered in 1997 with a formal, designed landscape.

Although City Landmark designation text states that the house was constructed in 1875 by Ephraim Willard Burr (1809-1894) as a wedding present for his son Edmund Coffin Burr (1846-1927), water tap records show that Ephraim Burr did not turn on water service until on August 2, 1878, indicating that the construction date may not be 1875, but three years later. Because no records from 1875 exist to confirm the exact construction date, the water service record is used as the circa 1878 construction date. Additionally, the 1879 San Francisco City Directory lists Edmund Burr's address as 1722 Vallejo Street; an early address of the house, confirming that the house had been constructed by this time.

The architect of the house is unconfirmed. Landmark designation text and the book *Here Today: San Francisco's Architectural Heritage* attribute the house to architect Edmund M. Wharff, while architectural historian Anne Bloomfield credits the house to William H. Wharff, a builder and neighbor of the Burr family who constructed several houses in Pacific Heights. Gary A. Goss and Bill Kostura, architectural historians, believe the house was designed by Thomas J. Welsh, who designed many churches for the San Francisco Archdiocese, including Sacred Heart at Fell and Fillmore streets, and numerous homes for prominent San Franciscans. However, these attributions seems unlikely. Construction was supervised by Anna Barnard's father, Thomas Barnard, a builder from Nantucket.⁵

In *Here Today: San Francisco's Architectural Heritage*, authors Roger Olmstead and T.H. Watkins note that during the 1906 earthquake, the house, "slipped off its foundations and ninety-three jacks were required to lift it back."⁶ However the house may not have completely slipped off its foundation as Burr family correspondence provides that "the front porch and step were badly shaken and the moulding just above the brick foundation was badly displaced by the terrific shaking."⁷ Early undated historic photographs show that the existing porch stoop is original to the house. A comparison of the 1899 and

⁴ The northern lot was split off in 1971.

⁵ Bloomfield, Anne and Arthur Bloomfield, "Gables and Fables". Berkeley: Heydey, 1997;

⁶ Roger Olmstead and T.H. Watkins, Here today: San Francisco's architectural heritage (San Francisco: Chronicle Books, 1968),

^{22.}

⁷ Letter to Lucy Burr Holman from E. Willard Burr, April 27, 1906. Burr-Allyne Family Papers and Photographs, 1839-2012, Box 2, Folder 28, California Historical Society.

United States Department of the Interior	Burr House Name of Property San Francisco, CA County and State N/A Name of multiple listing (if applicable)	
National Park Service		
National Register of Historic Places Continuation Sheet		
Section number <u>8</u> Page <u>3</u>		

1913 Sanborn maps show that the porch was altered during this time period. The existing columns and roof may have been added during this time, possibly after the damage caused by the earthquake.

The house was designated City Landmark No. 31 on May 3, 1970. In 1970, owner Georgiana G. Stevens represented by attorney Rubin Glickman applied for a conditional use permit to "convert the dwelling to professional offices for no more than four attorneys with their secretaries. Off-street parking for approximately ten automobiles would be provided in the rear yard. The building exterior would not be altered and no signs would be erected."⁸ In 1974, a conditional use permit was granted to add additional professional offices in the building;⁹ the number of offices is unknown. A building permit was filed by Jonathan Manor, Inc. on February 28, 1974 for demolition of the rear stair and porch, replacement of driveway, demolition of rear garage and shed (likely the cottage) to provide for twelve to eighteen off-street parking spaces required by the additional offices. However, the permit was later cancelled on January 23, 1975 and the work never took place. Limited concrete masonry unit walls were constructed in 1978 and later bolted to the unreinforced brick foundation in 1996. The kitchen and bathrooms were also remodeled at this time. Fire sprinklers were installed and the rear porch was replaced in 1997.

There are two other outbuildings on the parcel, a cottage and garage. Water tap records show that the cottage received water service on the same date as the house, August 2, 1878, indicating it was also constructed circa 1878. The cottage also appears on the 1893 Sanborn map labeled as a "shed" with a brick chimney. On the 1899 Sanborn map it is labeled as "assaying," indicating it was used as a chemical laboratory for occupant Edmund Burr. It is also documented in undated historic photographs that show it has undergone very few exterior alterations. The interior, however, was remodeled in 1997. There is also a one-story, two-car garage located at the northwest of the house. No records exist of the exact construction date or architect of the garage; however Sanborn maps and aerial photos indicate the garage was constructed sometime between 1913 and 1938; outside of the period of significance.

According to Sanborn maps and historic photographs, there were two other outbuildings constructed by the Burr family. The 1893 Sanborn map shows a greenhouse (no longer extant) east of the house. Planning Department file records indicate that it was located on the lower terrace of the current lawn near the stone retaining walls and that it was still extant in 1970. A one-story Arts and Crafts style photography studio was constructed for Alice Burr on the northern portion of the property bordering Green Street in 1916. It was designed by Henry H. Gutterson, who also designed a remodel of the studio in 1937 that raised the building and added a new first story, making the building two stories.¹⁰ In 1971, the northern lot containing the photography studio was sold, becoming a separately owned parcel.¹¹ This building is extant, but is no longer a part of the property.

⁸ City Planning Commission Case Report for Hearing on December 3, 1970, Case No. CU70.91.

⁹ City Planning Commission Case Report for Hearing on January 10, 1074, Case No.. CU73.66.

¹⁰ Alice Burr specifications, blueprints and articles of incorporation for construction of studio 1916 July 14-1917 January 10. Box 28, Folder 21, California Historical Society.

¹¹ City and County of San Francisco Deed Records, January 25, 1971, Book 487, page 340.

United States Department of the Interior
National Park Service

National Register of Historic Places Continuation Sheet

Burr House
Name of Property
San Francisco, CA
County and State
N/A
Name of multiple listing (if applicable)

Section number <u>8</u> Page <u>4</u>

Ownership History

The parcel was first owned by Ephraim W. Burr. He constructed the house as a wedding gift for his son Edmund Burr and Anna Barnard and together they raised three daughters, Elsie, Marian, and Alice in the house. Daughters Marian and Alice resided in the house until their deaths in 1966 and 1968, respectively. The house was likely purchased by Martha Gerbode after Alice's death. Gerbode was an environmentalist and philanthropist in the Bay Area and Hawaii. She had an interest in historic preservation and environmental protection and often purchased real estate for these purposes.¹² Gerbode owned the property for a brief period of time. Gerbode was friends with Georgiana G. Stevens, a writer and expert on the Mideast.¹³ Stevens acquired the property in late 1969. Georgiana G. Stevens split the northern parcel off from the property in 1970 and successfully designated the property a local landmark the same year. She sold the property to attorney Rubin Glickman in 1971 and kept the northern parcel with the Arts and Crafts studio for herself.¹⁴ Glickman, a graduate of Northwestern Law School with a focus in real estate, moved from Chicago to San Francisco in the 1960s. He claims to have once represented Janis Joplin, Bill Graham, and members of the Grateful Dead and Jefferson Airplane. He also represented Bay Area drug rehabilitation centers such as Synanon and Delancey Street with facility acquisition and Glide Church's housing project adjoining the church. He currently serves as chairman on the Mayor's Physical Fitness Council. Other prior governmental appointments include commissioner and chairman of the San Francisco Redevelopment Agency and appointments to the Metropolitan Transportation Commission and California State Coastal Conservancy.¹⁵ Glickman sold the property to Jonathan Manor, Inc. in 1972.¹⁶ Manor applied for a conditional use permit to use the house as lawyers' offices. In 1975, the property was purchased by International Transactional, Inc.¹⁷ It was sold to Ralph H. Baxter, Jr. in 1995¹⁸ and Baxter converted it back to a residential property. The property was purchased by the present owner, The Moran Trust in 2012.¹⁹

Although Ephraim Burr was an important figure in the development of the City of San Francisco, his association with the Burr House is limited. Burr originally owned the land and commissioned construction of the house for his son and daughter-in-law. However, he never occupied the house, as the home he shared with his wife Abby was located just a few blocks to the north. The significance of Edmund Burr's work to the sugar refining process has not been established. Alice Burr, Edmund and Anna Burr's daughter, was an accomplished member of an amateur movement in photography that flourished in early twentieth century California. Her 1916 Arts & Crafts studio, now on neighboring property, was built specifically for her and may be the property most associated with her productive life.

¹² Martha Alexander Gerbode (1909-1971), environmentalist, philanthropist, and volunteer in the San Francisco Bay Area and Hawaii: oral history transcript, University of California Berkeley Regional Oral History Office University of California The Bancroft Library Berkeley, California, 1995.

¹³ Obituary, Georgiana Gerlinger Stevens. http://www.sfgate.com/bayarea/article/Georgiana-Gerlinger-Stevens-writer-expert-on-2762337.php. Accessed April 12, 2013.

¹⁴ City and County of San Francisco Deed Records, January 25, 1971, Book 487, page 340.

¹⁵ Ruben Glickman Biography, http://www.sfgov3.org/index.aspx?page=1188. Accessed April 12, 2013.

¹⁶ City and County of San Francisco Deed Records, September 2, 1972, Book 694, page 600.

¹⁷ City and County of San Francisco Deed Records, September 13, 1974, Book 930, page 269.

¹⁸ City and County of San Francisco Deed Records, September 15, 1995, Book 467, page 297

¹⁹ City and County of San Francisco Deed Records, December 20, 2012, Book 797, page 142.

United States Department of the Interior
National Park Service

National Register of Historic Places Continuation Sheet

Burr House
Name of Property
San Francisco, CA
County and State
N/A
Name of multiple listing (if applicable)

Section number <u>8</u> Page <u>5</u>

History of Cow Hollow

This history of the Burr family and the history of the development of Cow Hollow neighborhood are intimately tied. Ephraim Burr had a great deal of influence on the development of Cow Hollow because of his ownership of numerous lots in the neighborhood (see historic maps). Soon after moving to San Francisco, his wife Abby (née Miller) sought out a good place for their family home in the undeveloped area north of Market Street. A 100 Vara survey of Cow Hollow conducted by Alcade Leavenworth in 1848 had a street grid that was placed at a 45 degree angle similar to the grid of south of Market Street. A lot located just south of a freshwater lagoon in Cow Hollow appealed to Burr's family, as it sat north of the city with a view of the Golden Gate.²⁰ At the same time, Burr also purchased several lots to the northwest. This same area had appealed to George William Hatman, who purchased the land roughly bounded by Union, Filbert, Franklin and Gough, to set up a dairy in 1861.²¹ Hatman's dairy contained 60 cows and was one of 30 dairies that sprung up in the area, with some dairies containing over 200 cows,²² hence the name "Cow Hollow." The area retained its rural feel for a number of years and for this reason was an attractive site for residents seeking to build houses adjacent to the rapidly developing city.

As the city development expanded north and west towards these rural dairies, citizens became concerned about the health hazards presented by the cows as the urban and rural environments collided. Ephraim Burr was one of these citizens directly affected by the unsanitary conditions when his eldest son, Willard Child, contracted cholera, likely from contaminated drinking water, and died at the age of 19 in 1855.²³ Burr sent a formal complaint to the Court of Sessions calling for the, "abatement of the nuances from slaughter houses and hog ranches bordering upon the running water on the Presidio Road between Pacific Street and the Lagoon."²⁴ Although the court ordered immediate closure of slaughterhouses, they were not relocated until 1870, when they were moved to Hunter's Point in the southeast section of San Francisco.²⁵

The Burr family's land holdings in the area were also affected by the rapidly developing city. As mentioned earlier, the original survey containing land purchased by the Burr family was in line with the street grid placed at a 45-degree angle, similar to the grid south of Market Street. However as the city expanded west and north, it followed a strict North-South grid, forcing the Burr family to renegotiate their property lines in accordance with this new grid.²⁶ The Ephraim Burr home (no longer extant), once located at Van Ness and Filbert, was forced to be relocated to accommodate the northward expansion of

 ²⁰ Ilza Hakenen, "Ephraim Willard Burr: A California Pioneer," Masters Thesis, Humbolt State University, 2008, 18.
²¹ Robert O'Brien, "And they Called it Cow Hollow," *San Francisco Chronicle*, January 1947,

http://foundsf.org/index.php?title=AND_THEY_CALLED_IT_%22COW_HOLLOW%22.

²² Ibid.

²³ Hakenen, 35.

²⁴ John L. Levinson, *Cow Hollow Early Days of a San Francisco Neighborhood from 1776* (San Francisco: San Francisco Yesterday Press, 1976), 29.

²⁵ Ibid., 29.

²⁶ 100 Vara Survey, prepared by S. Aldrich dated August 31st, 1885, Burr-Allyne family papers, MS 717, California Historical Society. This map contains the existing street grid with an overlay of the original grid of the 100 Vara survey, and identifies the lots owned by the Burr Family.

United States Department of the Interior	
National Park Service	

National Register of Historic Places Continuation Sheet

Section number <u>8</u> 6 Page

Van Ness Street in 1891.²⁷ This former Burr home was dynamited in 1906 after the earthquake to stop the spread of fire beyond Van Ness Street while the Burr House survived the earthquake and fire, as well as development of the neighborhood into an urban area.

History of the Burr Family

Ephraim Willard Burr was born March 7, 1809, in Warren, Rhode Island.²⁸ At the age of 14 Burr began his professional career working as a clerk in a general store and soon had the chance to buy the business when the storeowner moved to Provincetown.²⁹ With money saved up from his successful general store, Ephraim went into the shipbuilding and whaling business. In 1849, Burr and his shipbuilding partner, Joseph Smith, formed a professional relationship with N.L. and G. Griswold to enter into the lucrative whaling industry.³⁰ During that same year, Burr headed to California to track down the Niantic, a whaling vessel that had been converted into a passenger ship by a rogue sea captain and then abandoned once it reached San Francisco.³¹ Burr's arrival on the west coast was the perfect moment for a budding businessman to reap the rewards of the Gold Rush in the rapidly developing city of San Francisco.

Once in San Francisco, Burr became involved in the local economy, politics and society as well. Soon after his arrival, Burr purchased a small shipping vessel and set up a general store with John Mattoon and Edmund Maston, forming Burr, Mattoon and Company in 1850.³² Burr soon had a number of stores running in the city and within a few years sent for his wife, Abby and their five children, Willard Child, Clarence C., Lucy E., Mary Newell, and Edmund Coffin, to move to California.³³

In 1854, Burr organized the first savings bank on the west coast, the San Francisco Accumulating Fund Association (later renamed the Savings and Loan Society) and served as president for 21 years.³⁴ During this time he also became active in San Francisco's political scene. After a scourge of fires rocked the city in the early 1850s, citizens tired of looting and general lawlessness formed vigilance committees to patrol the city and enforce their own form of law that often resulted in the hanging of suspected criminals.³⁵ After declining two invitations to run for Mayor by one vigilance committee, Burr ran for mayor in 1856 on the "Peoples Reform Ticket."³⁶ After ousting the City Treasurer, Burr cut the annual city budget in half, by drastically reducing spending on city services.³⁷

²⁷ Hakenen, 19. A remnant of the 1848 Alcade Leavenworth survey can be seen in the angled eastern property line of the original parcel that extended through to Green Street. See Sanborn maps for reference.

²⁸ Ilza Hakenen, "Ephraim Willard Burr: A California Pioneer," Masters Thesis, Humbolt State University, 2008, 4.

²⁹ Ibid. 6.

³⁰ Ibid, 8.

³¹ Ibid, 10.

³² Ibid, 12.

³³ A family tree of Ephraim Burr is located at the California Historical Society.

³⁴ Jamie Henderson, "Finding Aid to the Burr-Allyne family papers and photographs, 1839-2012 MS 717," California Historical Society, 3. ³⁵ Rand Richards, *Historic San Francisco, A Concise History and Guide* (San Francisco: Heritage House Publishers, 2011), 79.

³⁷ Hakenen, 33.

United States Department of the Interior National Park Service				Burr House Name of Property San Francisco, CA	
National Register of Historic Places Continuation Sheet			aces	County and State N/A Name of multiple listing (if applicable)	
Section number	8	Page	7		

During his three years as Mayor, Burr also tried to enforce a stricter moral code on the city and unsuccessfully attempted to ban the sale and distribution of alcohol on Sunday and after 12 a.m.³⁸

Although Burr's political life as mayor lasted only three years, his contributions to the City of San Francisco spanned his lifetime through his financial investments in the city's public and private infrastructure. Burr funded construction of the first cable car when he loaned \$30,000 to Andrew Hallidie's Clay Street Railway Company.³⁹ On the morning of August 1, 1873, Burr, along with a number of other investors, viewed the first successful cable car trip up Clay Street between Kearny and Jones Street.⁴⁰ Later in life, Burr focused his energies on mining and real estate investments throughout California before passing away July 20, 1894.⁴¹

The Burr children continued the Burr legacy as prominent San Francisco figures with a number of real estate and other business ventures. The youngest daughter, Mary Newell, married John Winston Allyne, an emerging San Francisco businessman who later purchased the Pacific Oil and Kerosene Works from the Stanford Brothers (Charles, Josiah and A. Philip) in 1869.⁴² In 1902, Ephraim Burr's children Edmund, Lucy, Mary, and Clarence, founded the Baden Company, and developed land holdings in Alameda, San Francisco, and San Mateo counties.⁴³ The youngest son and first occupant of the Burr House, Edmund, was trained as a chemist in Germany and followed in his father's footsteps with speculations in mining and real estate as well as purchasing the Alameda Sugar Company in 1889⁴⁴ after perfecting a sugar refining process.⁴⁵ He maintained a chemical laboratory in the cottage.⁴⁶

When Edmund Burr married Anna Barnard, local lore says he and his wife received the Burr House as a wedding present from his father Ephraim Burr.⁴⁷ Edmund and his wife raised three children in the house, Elsie, Alice, and Marian. While Elsie would move out of the Bay Area after her marriage to neighbor Harry Overstreet, the marriage was short lived and she returned to settle in Berkeley.⁴⁸ The other two sisters, Alice and Marian, remained in the house for the rest of their lives as they pursued a number of interests. Alice graduated from the Clarence White School of Photography in New York in 1916, ⁴⁹ where she studied under Clarence White, a major figure in American photography whose students included Dorothea Lange, Paul Outerbridge, and Anton Bruehl. Alice's work is attributed to the school of Pictorialism, a style of photography in the late nineteenth and early twentieth centuries that

⁴⁶ Ibid.

³⁸ Hakenen, 37.

³⁹ Hakenen, 43.

⁴⁰ Tom Matoff, "MUNI History I: The Gilded Age-Entrepreneurial Development, Competition and Consolidation," http://foundsf.org/index.php?title=MUNI_History_I:_The_Gilded_Age-Entrepreneurial_Development,_Competition_and_Consolidation.

⁴¹ Henderson, 3.

⁴² Ibid., 3.

⁴³ Ibid., 3.

⁴⁴ Ibid., 3.

⁴⁵ San Francisco Planning Department file, Landmark Designation for Burr House, May 7, 1969.

⁴⁷ Anne Bloomfield, Gables and Fables: A Portrait of San Francisco's Pacific Heights, (San Francisco: Heydey Press, 2007),

^{20.}

⁴⁸ Henderson, 3.

United States Department of the Interior	Burr House Name of Property	
National Park Service		
	San Francisco, CA County and State N/A	
National Register of Historic Places		
0		
Continuation Sheet	Name of multiple listing (if applicable)	
Section number <u>8</u> Page <u>8</u>	_	

was based on application of the principles of fine art and on ideas of beauty and nature.⁵⁰ The subjects of her photography were usually San Francisco scenes, including the Burr House property, nature scenes and portraiture. Her lifelong passion for photography led her to experiment with a number of photographic processes, such as bromoil and pigment and the color Autochrome process. There was a series of showings of her work on both the east and west coasts, including at the Santa Barbara Museum of Art in September 2006. Marian Burr was active in the Red Cross and accompanied Alice on a number of trips abroad.⁵¹⁵² Alice and Marian continued the family tradition of real estate development, commissioning master Bay Area architect William Wurster to design a rental house in 1940 on the land fronting Green Street. In 1942 they commissioned Wurster to design a second rental house to complement the first house; however these plans were never realized⁵³ The two sisters remained in the Burr House until they died, Marian in 1966, and Alice in 1968.⁵⁴ Deaths of the two sisters ended almost a century of continuous use of the Burr House by the Burr family.

⁵⁰ Museum of Modern Art, https://www.moma.org/collection/details.php?theme_id=10161.

⁵¹ International Photography Hall of Fame and Museum, http://www.iphf.org/hall-of-fame/clarence-h-white/.

⁵² Ibid., 3.

 ⁵³ Trieb, Marc, An Everyday Modernism; the Houses of William Wurster, Berkeley, University of California Press, 1999, 59-60.
⁵⁴ Ibid., 3.

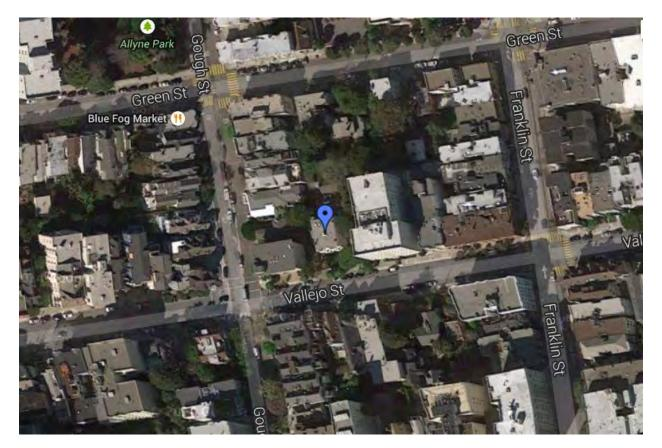
National Register of Historic Places Continuation Sheet

Burr House
Name of Property
San Francisco, CA
County and State
N/A
Name of multiple listing (if applicable)

Section number <u>8</u> Page <u>9</u>

Longitude/Latitude Point Map

Latitude: 37.797288 Longitude: -122.430046

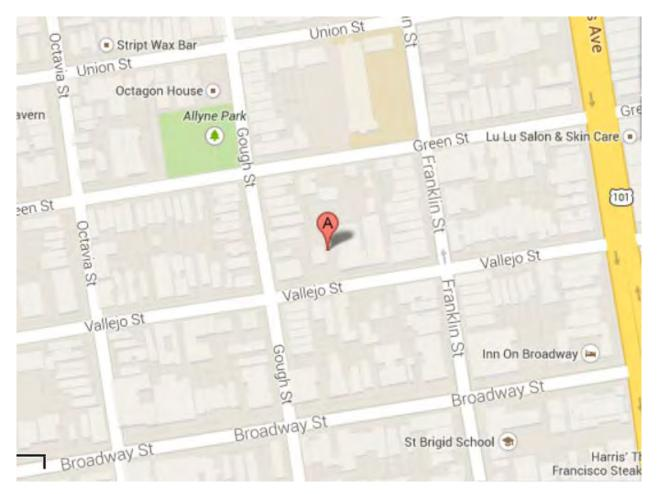


National Register of Historic Places Continuation Sheet

Burr House
Name of Property
San Francisco, CA
County and State
N/A
Name of multiple listing (if applicable)

Section number <u>8</u> Page <u>10</u>

Sketch Map



Burr House

Name of Property

San Francisco, CA County and State

Additional Documentation

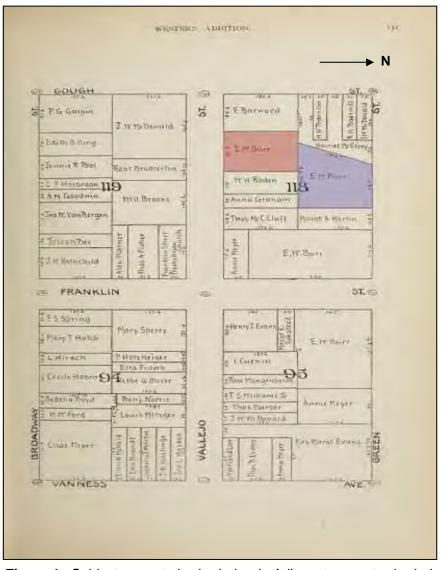


Figure 1. Subject property is shaded red. Adjacent property shaded blue is site of 1916 Arts & Crafts cottage (lot split in 1971 and no longer part of the subject property). Note several nearby lots are also owned by E.W. Burr. 1894 San Francisco Block Book, San Francisco Public Library.

Burr House

Name of Property

San Francisco, CA County and State

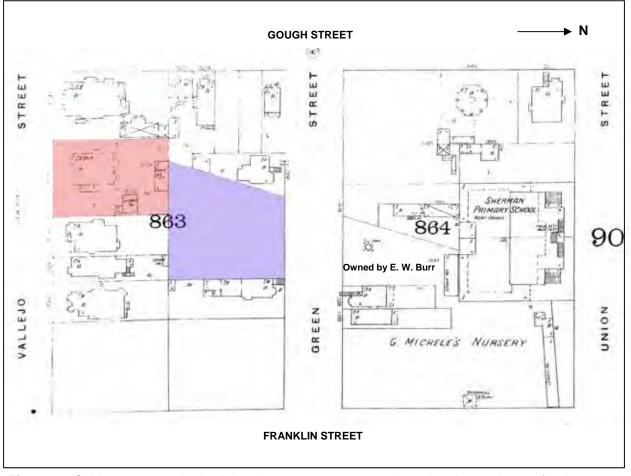


Figure 2. Subject property is shaded red; note cottage at north end and greenhouse (no longer extant) at east end. Adjacent property shaded blue is future site of 1916 Arts & Crafts cottage and two-story dwelling (lot split in 1971 and no longer part of the subject property). Triangular shaped lot to the north and with water tower was also owned E. W. Burr and can be seen in the background of Figures 9 and 10. Sanborn Fire Insurance Map, 1886-1893, vol. 4, 1893, sheet 90

Burr House

Name of Property

San Francisco, CA County and State

Additional Documentation

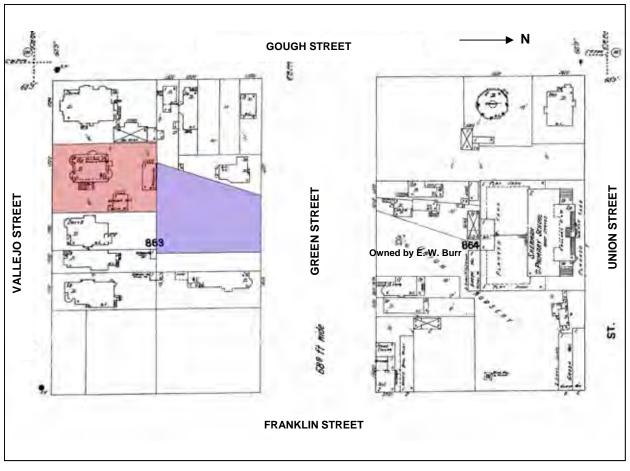


Figure 3. Subject property is shaded red; note cottage at north end and greenhouse (no longer extant) at east end. Adjacent property shaded blue is future site of 1916 Arts & Crafts cottage and two-story dwelling (lot split in 1971 and no longer part of the subject property). Triangular shaped lot to the north and with water tower is also owned E. W. Burr and can be seen in the background of Figures 9 and 10. Sanborn Fire Insurance Map, 1889-1900, vol. 3, 1899, sheet 263.

Burr House Name of Property

San Francisco, CA County and State

Additional Documentation

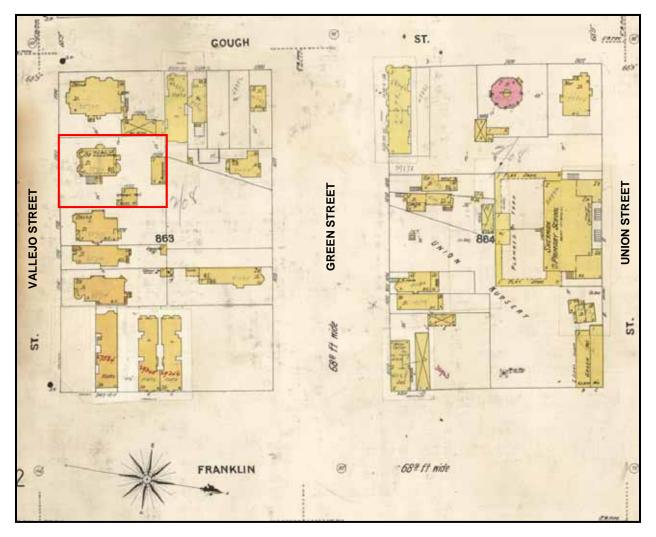


Figure 4. Subject property is outlined red; note cottage at north end and greenhouse (no longer extant) at east end. Sanborn Fire Insurance Map, 1905, vol. 3, sheet 263.

Burr House

Name of Property

San Francisco, CA County and State

Additional Documentation

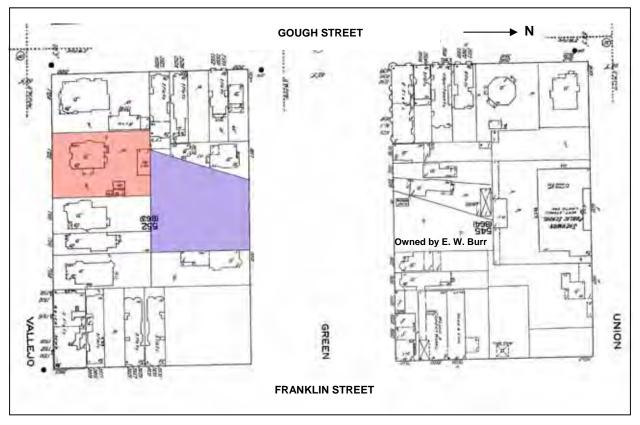


Figure 5. Subject property is shaded red; note cottage at north end and greenhouse (no longer extant) at east end. Adjacent property shaded blue is future site of 1916 Arts & Crafts cottage and two-story dwelling (lot split in 1971 and no longer part of the subject property). Triangular shaped lot with water tower is also owned E. W. Burr and can be seen in the background of Figures 9 and 10. Sanborn Fire Insurance Map, 1913-1915, vol. 3, 1913, sheet 228.

Burr House

Name of Property

San Francisco, CA County and State

Additional Documentation

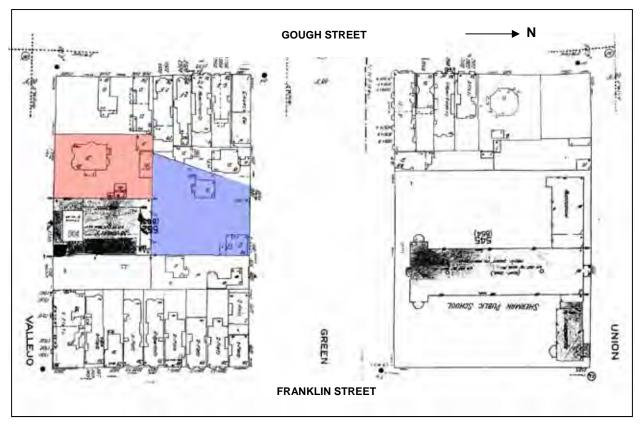


Figure 6. Subject property is shaded red; note one-story garage at northwest corner. Also note 1916 Arts & Crafts cottage at west side of lot and two-story dwelling at northeast corner of adjacent lot shaded blue (lot split in 1971 and no longer part of the subject property). Sanborn Fire Insurance Map, 1950, vol. 3, 1913-Oct. 1950, sheet 228.

Burr House Name of Property San Francisco, CA County and State



Figure 7. Aerial view of Burr House. Note house at bottom and garage and cottage at top of photograph. San Francisco aerial, view 59, 1938 by Harrison Ryker. Source: davidrumsey.com

Burr House Name of Property San Francisco, CA County and State




Figure 8. Cow Hollow, view south, n.d. Burr House is outlined in red. It was one of the first distinctive houses constructed in the undeveloped Cow Hollow neighborhood. Source: Burr-Allyne family papers and photographs, 1839-2012 (bulk 1900-1930), California Historical Society.



Figure 9. Cow Hollow, view north, n.d. View may be from third floor of Burr House. Note undeveloped Burr property in foreground and in front of Sherman School. Source: Burr-Allyne family papers and photographs, 1839 -2012 (bulk 1900-1930), California Historical Society.

Burr House Name of Property San Francisco, CA County and State



Figure 10. Burr property, view north, n.d.. Sherman School is in background. Source: Burr-Allyne family papers and photographs, 1839-2012 (bulk 1900-1930), California Historical Society.



Figure 11. Burr house at right, view north, n.d.. Source: Burr-Allyne family papers and photographs, 1839-2012 (bulk 1900-1930), California Historical Society.

Burr House Name of Property San Francisco, CA County and State



Figure 12. Burr House and garden at right, n.d. Note the one-story cottage in background. Source: Burr-Allyne family papers and photographs, 1839-2012 (bulk 1900-1930), California Historical Society.



Figure 13. Burr House, November 16, 1890. Source: Burr-Allyne family papers and photographs, 1839-2012 (bulk 1900-1930), California Historical Society.

Burr House Name of Property San Francisco, CA County and State



Figure 14. Burr House and garden, n.d. Note that additional windows have been added to bays on mansard roof. Source: Burr-Allyne family papers and photographs, 1839-2012 (bulk 1900-1930), California Historical Society.



Figure 15. Burr House and garden at left, c. 1931. Source: Burr-Allyne family papers and photographs, 1839-2012 (bulk 1900-1930), California Historical Society.

Burr House Name of Property

Additional Documentation

Figure 16. Rear of Burr House and garden, n.d. Note cottage at right. Source: Burr-Allyne family papers and photographs, 1839-2012 (bulk 1900-1930), California Historical Society.

Figure 17. Cottage at rear of Burr House, n.d. Note arbor and landscaping. Source: Burr-Allyne family papers and photographs, 1839-2012 (bulk 1900-1930), California Historical Society.



San Francisco, CA County and State

Burr House Name of Property

Additional Documentation

San Francisco, CA County and State




Figure 18



Figure 19



Figure 20

Figures 18, 19 and 20. Cottage at rear of Burr House, c. 1968. Note naturalized garden and path. Source: Burr-Allyne family papers and photographs, 1839-2012 (bulk 1900-1930), California Historical Society.

Burr House Name of Property San Francisco, CA County and State



Figure 21 1916 Arts & Crafts cottage, n.d. Note naturalized garden and path. Source: Burr-Allyne family papers and photographs, 1839 -2012 (bulk 1900-1930), California Historical Society.



Figure 22. Alice Burr in front of the 1916 Arts & Crafts cottage, n.d. Note naturalized garden and path in background. Source: Burr-Allyne family papers and photographs, 1839-2012 (bulk 1900-1930), California Historical Society.

Burr House Name of Property San Francisco, CA County and State

Additional Documentation



Figure 23. Alice Burr in front of the 1916 Arts & Crafts cottage, n.d. Source: Burr-Allyne family papers and photographs, 1839-2012 (bulk 1900-1930), California Historical Society.

This space left intentionally blank.

Burr House Name of Property San Francisco, CA County and State

Additional Documentation



Figure 24. Arts & Crafts cottage, c. 1968. Note Burr House in background at right. Source: Burr-Allyne family papers and photographs, 1839-2012 (bulk 1900-1930), California Historical Society.




Figure 25 Arts & Crafts cottage, c. 1968. Note that building now has two stories. Source: Burr-Allyne family papers and photographs, 1839-2012 (bulk 1900-1930), California Historical Society.

Burr House Name of Property San Francisco, CA County and State

Additional Documentation



Figure 26. Burr House living room, c. 1890. Note two negatives have been superimposed to create leaves on walls. Source: Burr-Allyne family papers and photographs, 1839-2012



Figure 27. Burr House parlor, c. 1890. Note two negatives have been superimposed to create leaves on walls. Source: Burr-Allyne family papers and photographs, 1839-2012 (bulk 1900-1930), California Historical Society.

Burr House Name of Property San Francisco, CA County and State



Figure 28. Burr House living room, c. 1968. Source: Burr-Allyne family papers and photographs, 1839-2012 (bulk 1900-1930), California Historical Society.



Figure 29. Burr House living room and parlor in background, c. 1068. Source: Burr-Allyne family papers and photographs, 1839-2012 (bulk 1900-1930), California Historical Society.

Burr House Name of Property San Francisco, CA County and State



Figure 30. Dining room, c. 1968. Source: Burr-Allyne family papers and photographs, 1839-2012 (bulk 1900-1930), California Historical Society.



Figure 31. Dining room, c. 1968. Source: Burr-Allyne family papers and photographs, 1839-2012 (bulk 1900-1930), California Historical Society.

Burr House Name of Property San Francisco, CA County and State




Figure 32. Third floor, n.d. Source: Burr-Allyne family papers and photographs, 1839-2012 (bulk 1900-1930), California Historical Society.



Figure 33. Third floor, n.d. Source: Burr-Allyne family papers and photographs, 1839-2012 (bulk 1900-1930), California Historical Society.

Burr House Name of Property San Francisco, CA County and State



Figure 34. Third floor, n.d. Source: Burr-Allyne family papers and photographs, 1839-2012 (bulk 1900-1930), California Historical Society.



Figure 35. Third floor, n.d. Source: Burr-Allyne family papers and photographs, 1839-2012 (bulk 1900-1930), California Historical Society.




























































































UNITED STATES DEPARTMENT OF THE INTERIOR NATIONAL PARK SERVICE

NATIONAL REGISTER OF HISTORIC PLACES EVALUATION/RETURN SHEET

REQUESTED ACTION: RESUBMISSION

PROPERTY Burr House NAME:

MULTIPLE NAME:

STATE & COUNTY: CALIFORNIA, San Francisco

DATE RECEIVED: 5/15/15 DATE OF PENDING LIST: DATE OF 16TH DAY: DATE OF 45TH DAY: DATE OF WEEKLY LIST:

REFERENCE NUMBER: 14000967

DETAILED EVALUATION:

ACCEPT RETURN REJECT DATE

ABSTRACT/SUMMARY COMMENTS:

The Burr House is locally significant under National Register Criterion C in the area of Architecture. Built around 1878, the house is an excellent local example of high-style, Second Empire residential design. The character-defining Mansard roof and heavy Italianate detailing illustrate the exuberant and eclectic nature of late-nineteenth-century San Francisco architecture.

6/30/15

RECOM. / CRITERIA Accept (PITERION (• -
RECOM. / CRITERIA Accept (RITERION) REVIEWER PAUL R. LUSIGNAN	DISCIPLINE HISTORIAN
TELEPHONE	DATE 6 8 15
DOCUMENTATION see attached commen	nts Y/N see attached SLR Y

UNITED STATES DEPARTMENT OF THE INTERIOR NATIONAL PARK SERVICE

NATIONAL REGISTER OF HISTORIC PLACES EVALUATION/RETURN SHEET

REQUESTED ACTION: NOMINATION

PROPERTY Burr House NAME:

MULTIPLE NAME:

STATE & COUNTY: CALIFORNIA, San Francisco

DATE RECEIVED: 10/17/14 DATE OF PENDING LIST: 11/12/14 DATE OF 16TH DAY: 11/28/14 DATE OF 45TH DAY: 12/03/14 DATE OF WEEKLY LIST:

REFERENCE NUMBER: 14000967

REASONS FOR REVIEW:

APPEAL:NDATA PROBLEM:NLANDSCAPE:NLESS THAN 50 YEARS:NOTHER:NPDIL:NPERIOD:NPROGRAM UNAPPROVED:NREQUEST:YSAMPLE:NSLR DRAFT:NNATIONAL:N

COMMENT WAIVER: N

ACCEPT RETURN REJECT DATE

ABSTRACT/SUMMARY COMMENTS:

RECOM. / CRITERIA	
REVIEWER AUL R. LUSIGNAN	DISCIPLINE HISTORIAN
TELEPHONE 202 354-2229	DATE 12 3 14
DOCUMENTATION see attached comments Y/N see attached SLR Y/N	
If a nomination is returned to the nomination is no longer under com	

BURR HOUSE

San Francisco County, CA

National Register Return Comments:

There were a few minor issues with the Burr House that need to be cleaned up before final processing. The basic documentation supports the property as eligible under National Register Criterion C. In addition, could you provide us with an electronic copy of the completed nomination form with figures and attachments. The hard copy provided had figures and historic images that did not print out clearly. The historic photographs in particular were illegible.

Certification:

The SHPO certification boxes were not complete. The SHPO should certify that this is a *nomination* for a property that *meets* the National Register Criteria.

Criterion A is checked under the certification box, but the narrative states Criterion C. The correct National Register Criterion is *C*.

Classification:

The Resource Count should be revised to read: 2 *contributing resources and 1 noncontributing resource.*

[The cottage to the rear of the property should be categorized as a contributing resource. While the vernacular cottage's design may not represent a significant architectural form in the same manner as the main house, the cottage was constructed at the same time as the house and existed on the site during the identified period of significance. As such it represents a preserved aspect of the overall historic property successfully conveying the built forms illustrative of the historic period. Not all resources extant within the period of significance need to be individually important under the identified nomination criteria and areas of significance in order to be considered contributing. In fact, most historic outbuildings are treated as contributing merely because they existed in the historic period and were components of a larger property. (e.g. house and garage, school and well.) Additional documentation of the cottage's importance under Criterion A is unnecessary. If there are additional issues regarding the integrity of the interior or exterior that generated a non-contributing status these should be clarified in the narrative and the classification revised as necessary.]

Significance:

The Period of Significance should read *1878—1913*. [The period reflects the initial construction phase of the property as well as the historic porch alterations. The period serves to incorporate the significant dates noted. The narrative notes in several locations that the porch has attained significance as an integral architectural feature.]

1970 should be deleted as a Significant Date since it is outside the period of significance and unrelated to the contributing character of the property.

Geographical Data:

A block and lot number was given under Acreage as Block/Lot 552/029. The Verbal Boundary Description notes the property as Lot 13, Block 552. The correct citation should be provided.

Paul Lusignan, Historian, NPS

12/3/14

1725 23rd Street Suite 100

calshpo@ohp.parks.ca.gov

SACRAMENTO, CA 94296-0001 (916) 445-7000 Fax: (916) 445-7053

May 8, 2015

DEPARTMENT OF PARKS AND RECREATION

RECEIVED 2280

MAY 1 5 2015

Nat. Register of Historic Places National Park Service

J. Paul Loether Attention: Paul Lusignan National Register of Historic Places National Park Service 2280 1201 I (Eye) Street, NW Washington, DC 20005

Subject: Revised Burr House National Register of Historic Places Nomination

Dear Mr. Loether:

Enclosed please find the revised **Burr House** nomination to the National Register of Historic Places. Per your request staff, has corrected several errors.

<u>Certification</u>: On the cover page of the nomination, staff has corrected the incomplete SHPO Certification Section and the incorrect Criterion.

<u>Classification and Significance</u>: In the Classification Section, the Resource Count has been changed to reflect the contributing status of the cottage at the back of the Burr House property. Likewise, staff has edited the text of the Significance Section to reflect the contributing status of the cottage. Also, the Period of Significance has been edited to reflect the fact that the porch on the east elevation of the house has attained significance. 1970 has been eliminated as a Significant Date because it falls outside the Period of Significance for the property.

<u>Geographical Data</u>: In the Geographical Data section, staff eliminated the incorrect property lot number in the Verbal Boundary Description. Finally, I have included an electronic copy of the nomination. Note that because the OHP received two versions of Additional Documentation in pdf format, which made editing impossible, there is a slight discrepancy between the electronic version and the printed version of this section of the nomination. If you have questions please contact Jay Correia of my staff at 916-445-7008 or jay.correia@parks.ca.gov.

Sincerely,

Carol Roland-Nawi, Ph.D. State Historic Preservation Officer

Enclosures