Form No. 10-300 (Rev. 10-74) 09000093

PHO111074 DATA SHEET

UNITED STATES DEPARTMENT OF THE INTERIOR NATIONAL PARK SERVICE

NATIONAL REGISTER OF HISTORIC PLACES INVENTORY -- NOMINATION FORM

FOR NPS USE ONLY

RECEIVEDMAR 14 1975

DATE ENTERED

APR 1 4 1975

		<i>TO COMPLETE NATION</i> COMPLETE APPLICAB		A
NAME S	alem Ce	oss Inn		
HISTORIC				or T. eri
THIS TORKE	White Homestead			
AND/OR COMMON				to division in the
Salem Co	ross Inn (use for	publication)		
LOCATION		_		
STREET & NUMBER NW	of West Brook	fuldon		
Ware Po	ad (Route 9)	J	NOT FOR PUBLICATION	
CITY, TOWN	au thouse sy	<u> </u>	CONGRESSIONAL DISTR	ICT
	ookfield we _	VICINITY OF	2nd	
STATE		CODE	COUNTY	027
Massach	usetts 025	Wo:	rcester	027
CLASSIFICAT	ION			
CATEGORY	OWNERSHIP	STATUS	PRES	ENTUSE
	PUBLIC	XOCCUPIED	AGRICULTURE	MUSEUM
$X_{BUILDING(S)}$ X_{P}	PRIVATE	UNOCCUPIED	X COMMERCIAL	PARK
	вотн	WORK IN PROGRESS	EDUCATIONAL	X_PRIVATE RESIDEN
SITE I	PUBLIC ACQUISITION	ACCESSIBLE	ENTERTAINMENT	RELIGIOUS
OBJECTII	N PROCESS	XYES: RESTRICTED	GOVERNMENT	SCIENTIFIC
_6	BEING CONSIDERED	YES: UNRESTRICTED	INDUSTRIAL	_TRANSPORTATION
		NO	MILITARY	_OTHER:
OWNER OF PR	ROPERTY	_NO		
OWNER OF PR				
Henry Sale STREET & NUMBER c/o S	em Salem Cross Inn,	Ware Rd. (Route 9)	STATE	
Henry Sale STREET & NUMBER c/o S CITY TOWN West Brook	salem Cross Inn, t	Ware Rd. (Route 9)		01585
Henry Sale STREET & NUMBER c/o S CITY TOWN West Brook	em Salem Cross Inn,	Ware Rd. (Route 9)	STATE	
Henry Sale STREET & NUMBER c/o S CITY TOWN West Brook	salem Cross Inn, t	Ware Rd. (Route 9)	STATE	
Henry Sale STREET & NUMBER c/o S CITY TOWN West Brook LOCATION OF	Salem Cross Inn, Varield	Ware Rd. (Route 9) VICINITY OF RIPTION	STATE Massachusetts	
Henry Sale STREET & NUMBER c/o S CITY, TOWN West Brook LOCATION OF	Salem Cross Inn, Varield	Ware Rd. (Route 9)	STATE Massachusetts	
Henry Sale STREET & NUMBER c/o S CITY. TOWN West Brook LOCATION OF COURTHOUSE, REGISTRY OF DEEDS, ETC.	Salem Cross Inn, Varietd — F LEGAL DESCH	Ware Rd. (Route 9) VICINITY OF RIPTION	STATE Massachusetts	
Henry Sale STREET & NUMBER c/o S CITY. TOWN West Brook LOCATION OF COURTHOUSE, REGISTRY OF DEEDS, ETC.	Salem Cross Inn, Varield	Ware Rd. (Route 9) VICINITY OF RIPTION	STATE Massachusetts	
Henry Sale STREET & NUMBER c/o S CITY. TOWN West Brook LOCATION OF COURTHOUSE, REGISTRY OF DEEDS, ETC. STREET & NUMBER	Salem Cross Inn, Varietd — F LEGAL DESCH	Ware Rd. (Route 9) VICINITY OF RIPTION ty Registry of Dee	STATE Massachusetts	
Henry Sale STREET & NUMBER C/O S CITY, TOWN West Brook LOCATION OF COURTHOUSE, REGISTRY OF DEEDS, ETC. STREET & NUMBER CITY, TOWN Worcester	Salem Cross Inn, Salem	Ware Rd. (Route 9) VICINITY OF RIPTION ty Registry of Dee	STATE Massachusetts ds	
Henry Sale STREET & NUMBER C/O S CITY, TOWN West Brook LOCATION OF COURTHOUSE, REGISTRY OF DEEDS, ETC. STREET & NUMBER CITY, TOWN Worcester REPRESENTA	Salem Cross Inn, Varietd — F LEGAL DESCH	Ware Rd. (Route 9) VICINITY OF RIPTION ty Registry of Dee	STATE Massachusetts ds	
Henry Sale STREET & NUMBER C/O S CITY. TOWN West Brook LOCATION OF COURTHOUSE. REGISTRY OF DEEDS, ETC. STREET & NUMBER CITY. TOWN Worcester REPRESENTA	Salem Cross Inn, Salem	Ware Rd. (Route 9) VICINITY OF RIPTION ty Registry of Dee	STATE Massachusetts ds STATE Massachusetts	
Henry Sale STREET & NUMBER C/O S CITY. TOWN West Brook LOCATION OF COURTHOUSE, REGISTRY OF DEEDS, ETC. STREET & NUMBER CITY. TOWN WORCESTER REPRESENTA TITLE Inventory	Salem Cross Inn, Salem	Ware Rd. (Route 9) VICINITY OF RIPTION ty Registry of Dee	STATE Massachusetts ds STATE Massachusetts	
Henry Sale STREET & NUMBER C/O S CITY. TOWN West Brook LOCATION OF COURTHOUSE. REGISTRY OF DEEDS, ETC. STREET & NUMBER CITY. TOWN Worcester REPRESENTA TITLE Inventory	Salem Cross Inn, Salem	Ware Rd. (Route 9) VICINITY OF RIPTION ty Registry of Dee TING SURVEYS ts of the Commonwe	STATE Massachusetts ds STATE Massachusetts	01585
Henry Sale STREET & NUMBER C/O S CITY. TOWN West Brook LOCATION OF COURTHOUSE. REGISTRY OF DEEDS, ETC. STREET & NUMBER CITY. TOWN Worcester REPRESENTA TITLE Inventory DATE 1973	Salem Cross Inn, Salem	Ware Rd. (Route 9) VICINITY OF RIPTION ty Registry of Dee TING SURVEYS ts of the Commonwe	STATE Massachusetts ds STATE Massachusetts	01585
Henry Sale STREET & NUMBER C/O S CITY. TOWN West Brook LOCATION OF COURTHOUSE, REGISTRY OF DEEDS, ETC. STREET & NUMBER CITY. TOWN Worcester REPRESENTA TITLE Inventory DATE 1973 DEPOSITORY FOR	Salem Cross Inn, Salem	Ware Rd. (Route 9) VICINITY OF RIPTION ty Registry of Dee ING SURVEYS ts of the Commonwe	STATE Massachusetts ds STATE Massachusetts	01585



CONDITION

CHECK ONE

CHECK ONE

XEXCELLENT

_GOOD

_FAIR

_DETERIORATED

UNEXPOSED

__RUINS

_UNALTERED XALTERED

XORIGINAL SITE

DATE 1707 house, XMOVED

c.1960

DESCRIBE THE PRESENT AND ORIGINAL (IF KNOWN) PHYSICAL APPEARANCE

The Salem Cross Inn, formerly known as the White Homestead, is located on Ware Road, Route 9, in the western part of West Brookfield. It is surrounded by acres of rolling meadows and woodlots bounded by fieldstone walls and crisscrossed with old cart roads. The immediate environs preserve an atmosphere of rural colonial days.

The homestead is located on the land granted to Sergeant John White in 1707. original one story house was built by White c. 1707 with clapboard sides and a ridge roof. The ground floor contained a kitchen with a large cooking fireplace and an oven. On the backside of the fireplace was a small heating fireplace which faced into a small chamber known as a "borning room". There were also two general use chambers on the far side of the borning room . The walls of the kitchen and borning room are the original plaster on handsplit chestnut laths. The outside walls were lined with handmade burnt bricks, some of which still remain, serving as fortification against both the Indians and the severe New England weather. Above the ground floor is a three-quarter loft with access via an enclosed staircase from the first general chamber. When the main house was constructed, this primitive structure was converted to a carriage shed and still so remains. It was moved c.1960 behind the main house. While the chimney was removed, the interior and exterior are otherwise mostly intact.

The house and barn were built by John and Cornelius White c.1740 upon their return to Brookfield from Concord to claim their father's land. The main house is a 2 story clapboard Colonial structure with a hip roof, large central chimney, and main entrance on the east facade. The windows are symmetrically ordered 12/12 lights on the first floor and 8/12 lights on the second floor. Entrance to the house is from a large granite step through double doors inset with bull's eye lights and hung with original strap hinges. The door handle and latch are etched with Salem Cross hex marks from which the current restaurant derived its name.

The entry is constructed with a door to the left and the right leading to the front rooms, and a staircase leading to the second floor. The room to the right of the entry was used as a sitting room. It is characterized by a full wall and fireplace breast of raised panelling, dado on three remaining walls, and raised panel doors. The floor is of the original pine boards. The plaster, as in the whole house, is an authentic plaster of the period (some original and some restored) consisting of ground oyster shells and sand. (The shells replaced lime which was scarce.) The room to the left of the entry was the formal dining room. A chair rail is set into the plastered walls and the cornice is made up of crown mouldings. There is a corner cupboard in the southwest corner with butterfly shelving and fluted columns. original floor boards remain as does the fireplace with double panel above. large room extending the width of the building, located behind the two front rooms, was the kitchen. This room has a large cooking fireplace with the crane still in place. The walls are wainscotted with wide beaded boards secured with handmade nails. The ceiling is of exposed hand-hewn beams. Two blanket rods are attached to the chimney girt in front of the fireplace. The floor is original.

Form No. 10-300a (Rev. 10-74)

UNITED STATES DEPARTMENT OF THE INTERIOR NATIONAL PARK SERVICE

NATIONAL REGISTER OF HISTORIC PLACES INVENTORY -- NOMINATION FORM

FOR NPS USE ONLY

RECEIVED MAR 1 4 1975

DATE ENTERED APR 1 4 1975

CONTINUATION SHEET Salem Cross Inn ITEM NUMBER 7 PAGE 2

The second floor originally contained five chambers. Four of these have been combined into one large room for restaurant use. The walls are sheathed with feather-edge panelling and the beams and posts are boxed with beaded boards. The floor is original. The remaining fifth chamber is located above the sitting room and is intact with dade siding, boxed corner posts and original flooring.

The cellar of the house has fieldstone walls below grade and handmade bricks above grade to the sill. A substantial area of the cellar is filled with the huge (12x15) base for the central chimney structure.

The main house is connected to the barn by two $1\frac{1}{2}$ story ridge roof ells. These 20th c. ells are covered with clapboard and have a variety of doors and windows. They are located over what was once the barnyard and their northern foundation is the original barnyard wall of drywall construction.

The large barn, which is contemporary with the house, has a ridge roof, vertical board siding, and a large double door entrance in the north wall. There is a full cellar under the barn with a foundation of large fieldstone, which was originally of drywall construction. Forty-two foot hewn chestnut timbers rest on large oak posts supporting the upper barn. The upper barn is of standard Colonial construction with posts and beams of oak and chestnut. There are numerous hay lofts overhead of chestnut boards supported by half-round floor joists.

Water was supplied to the homestead by two wells and one spring. One well is capped with a large stone and the other is open. The open well has a well-sweep used to draw water. The spring is located across the road and is capable of supplying the house with fresh spring water.

JIFICANCE

1800-1899 1900-	COMMERCECOMMUNICATIONS	X_EXPLORATION/SETTLEMENTINDUSTRY	PHILOSOPHYPOLITICS/GOVERNMENT	TRANSPORTATIONOTHER (SPECIFY)
1700-1799	ART	ENGINEERING	MUSIC	THEATER
_1600-1699	X ARCHITECTURE	EDUCATION	MILITARY	XSOCIAL/HUMANITARIAN
1500-1599	AGRICULTURE	ECONOMICS	LITERATURE	SCULPTURE
1400-1499	ARCHEOLOGY-HISTORIC	CONSERVATION	_LAW	SCIENCE
PREHISTORIC	_ARCHEOLOGY-PREHISTORIC	COMMUNITY PLANNING	LANDSCAPE ARCHITECTURE	XRELIGION
PERIOD	AF	REAS OF SIGNIFICANCE CH	IECK AND JUSTIFY BELOW	

SPECIFIC DATES 1707

1707 and 1740,

BUILDER/ARCHITECT John White; John and Cornelius White

STATEMENT OF SIGNIFICANCE

The Salem Cross Inn is significant to the local Brookfield area both for its architectural and its associative values. The 1707 structure is one of the last remaining structures from the early days of the second settlement of Brookfield and the 1740 building is important as an example of ar excellently restored, 18th c. architecture in its original rural setting. The main house also retains its original outbuildings.

In addition to its architectural significance, the Salem Cross Inn is also important as being the home of three persons notable in history:

John White, who received the original land grant, was the grandson of Peregrine White, the first male child born in New England aboard the Mayflower as it rode at anchor in Cape Cod Harbor. John White was also an important figure in Brookfield town history. In 1706 he served second in command at the local Goss Garrison. As Indians had forced the removal of the first settlement in Brookfield (now West Brookfield) and were still a constant threat there, the garrison was most important. In 1707 John was granted 60 acres of land by the inhabitants of the town. In March, 1710, he and eight other men were granted permission to build a sawmill to service the community. John White was one of the victims of the Indian massacre at Brookfield on July 22,1710, at which time he and five other men were killed while harvesting hay. This massacre was the last act of hostilities committed by the Indians in Brookfield. The 1740 house was built by White's sons, John and Cornelius.

The two other important figures who lived in the house were Sarah White Smith (b.1813) and her sister, Adeline White Tracy (b. 1809), daughters of Deacon Alfred White, the great grandson of John White. Sarah and Adeline were both missionaries. In 1834 Adeline sailed for Singapore as the first woman missionary under the American Board of Commissioners for Foreign Missions. Sarah, determined to follow her sister's example, was sent by the American Board to Oregon in 1838. She, along with five other women in her overland trek, holds a place in history as being one of the first white women to cross the Rocky Mountains. After spending two years in Oregon, Sarah and her missionary husband, Asa Smith, left and were finally able to arrange a missionary appointment in Hawaii, where they arrived in 1842.

The Inn is named for the entrance door's Salem Cross hex marks, etched on the door handle and latch.

9 MAJOR BIBLIOGRAPHICAL REFERENCES

KEEPER OF THE NATIONAL REGISTER

1. Adams, C.J., Quabaug, Worcester, MA., 1915. 2. Chamberlain, D.H., "Old Brookfield and West Brookfield", The New England Magazine, 1899. 3. Drury, C.M., First White Women Over the Rockies, San Francisco, 1966. 4. White, J.B., A Genealogical Record of the White Family, Danielsonville, 1878. HTM OK CO 10 GEOGRAPHICAL DATA ACREAGE OF NOMINATED PROPERTY 60 UTM REFERENCES A 1 8 7 3 2 8 6 0 4,618,119,60 ZONE c 1 8 7 3 2 7 8 0 4,68,027,0 VERBAL BOUNDARY DESCRIPTION The Salem Cross Inn property is bounded on the northeast by Ware Road. Halfway between the Inn and Snow Road on Ware Road, the boundary drops south, Then goes due west just before the swamp. A line drawn northwest connects the southern boundary with the western one, avoiding the pond and crossing Lamberton Brook where it becomes the town line between the West Brookfield and Warren. The western boundary follows this town line north just past Cutler Road, then cuts east to connect with Ware Road. LIST ALL STATES AND COUNTIES FOR PROPERTIES OVERLAPPING STATE OR COUNTY BOUNDARIES STATE CODE CODE COUNTY STATE CODE COUNTY CODE II FORM PREPARED BY NAME / TITLE Mindy Arbo, N.R. Editor for Pat Weslowski, State Survey Director 1/13/74 Massachusetts Historical Commission STREET & NUMBER TELEPHONE -8470 40 Beacon Street CITY OR TOWN STATE Massachusetts 02108 Boston STATE HISTORIC PRESERVATION OFFICER CERTIFICATION THE EVALUATED SIGNIFICANCE OF THIS PROPERTY WITHIN THE STATE IS: LOCAL X NATIONAL STATE As the designated State Historic Preservation Officer for the National Historic Preservation Act of 1966 (Public Law 89-665), I hereby nominate this property for inclusion in the National Register and certify that it has been evaluated according to the criteria and procedures set forth by the National Park Service. SHPO FEDERAL REPRESENTATIVE SIGNATURE TITLE Executive Director, Massachu DANTE FOR NPS USE ONLY I HEREBY CERTIFY THAT THIS PROPERTY IS INCLUDED IN THE NATIONAL REGISTER DATE DATE AP ATTEST: 1975



Form No. 10-301a (Pev. 10-7)

UNITED STATES DEPARTMENT OF THE INTERIOR NATIONAL PARK SERVICE

NATIONAL REGISTER OF HISTORIC PLACES PROPERTY PHOTOGRAPH FORM

FOR NPS USE ONLY

RECEIVED MAR 14 1975

DATE ENTERED

APR 1 4 1975

SEE INSTRUCTIONS IN HOW TO COMPLETE NATIONAL REGISTER FORMS
TYPE ALL ENTRIES ENCLOSE WITH PHOTOGRAPH

1 NAME

HISTORIC

White Homestead

AND/OR COMMON

Salem Cross Inn (preferred)

2 LOCATION

CITY. TOWN West Brookfield

____VICINITY OF

COUNTY WO

Worcester

STATE

MA

3 PHOTO REFERENCE

PHOTO CREDIT

Archie Jay

DATE OF PHOTO

1974

NEGATIVE FILED AT

West Brookfield Historical Commission

4 IDENTIFICATION


DESCRIBE VIEW, DIRECTION, ETC. IF DISTRICT, GIVE BUILDING NAME & STREET

PHOTO NO.

north wall of southeast 2nd floor bedroom

#1006

PROPERTY OF THE NATIONAL REGISTER



Form No. 10-301a (Rev. 10-74)

Kitchen Fiveplace

UNITED STATES DEPARTMENT OF THE INTERIOR NATIONAL PARK SERVICE

NATIONAL REGISTER OF HISTORIC PLACES PROPERTY PHOTOGRAPH FORM

FOR NPS USE ONLY

RECEIVEDIAR 14 1975

DATE ENTERED APR 1 4 1975

SEE INSTRUCTIONS IN HOW TO COMPLETE NATIONAL REGISTER FORMS

TYPE ALL ENTRIES ENCLOSE WITH PHOTOGRAPH

1 NAME

HISTORIC

White Homestead

AND/OR COMMON

Salem Cross Inn (preferred)

2 LOCATION

CITY, TOWN

West Brookfield

___VICINITY OF

COUNTY

Worcester

MA

3 PHOTO REFERENCE

PHOTO CREDIT Archie Jay

DATE OF PHOTO 1974


NEGATIVE FILED AT West Brookfield Historical Commission

4 IDENTIFICATION

DESCRIBE VIEW, DIRECTION, ETC. IF DISTRICT, GIVE BUILDING NAME & STREET kitchen fireplace, 1735 house

рното по. 4

#236



UNITED STATES DEPARTMENT OF THE INTERIOR
NATIONAL PARK SERVICE

NATIONAL REGISTER OF HISTORIC PLACES PROPERTY PHOTOGRAPH FORM

FOR NPS USE ONLY

RECEIVED MAR 14 1975

DATE ENTERED APR 1 4 1975

SEE INSTRUCTIONS IN HOW TO COMPLETE NATIONAL REGISTER FORMS

TYPE ALL ENTRIES ENCLOSE WITH PHOTOGRAPH

1 NAME

HISTORIC

White Homestead

AND/OR COMMON

Salem Cross Inn (preferred)

2 LOCATION

CITY, TOWN WE

West Brookfield

____VICINITY OF

COUNTY Worcester

STATE

MA

3 PHOTO REFERENCE

PHOTO CREDIT Archie Jay

DATE OF PHOTO 1974

NEGATIVE FILED AT West Brookfield Historical Commission

4 IDENTIFICATION

DESCRIBE VIEW, DIRECTION, ETC. IF DISTRICT, GIVE BUILDING NAME & STREET

original 1707 house, east facade

РНОТО NO.

#3036

PROPERTY OF THE NATIONAL REGISTER

#3.86



Form No. 10-301a (Rev. 10-7)

UNITED STATES DEPARTMENT OF THE INTERIOR
NATIONAL PARK SERVICE

NATIONAL REGISTER OF HISTORIC PLACES PROPERTY PHOTOGRAPH FORM

FOR NPS USE ONLY

RECEIVEDMAR 1 4 1975

DATE ENTERED

APR 1 4 1975

SEE INSTRUCTIONS IN HOW TO	O COMPLETE NATIONAL REGISTER FORM	S
TYPE ALL ENTR	IES ENCLOSE WITH PHOTOGRAPH	

1 NAME

HISTORIC

White Homestead

AND/OR COMMON

Salem Cross Inn (preferred)

2 LOCATION

CITY, TOWN

West Brookfield ___vicinity of

COUNTY Worcester

MA

3 PHOTO REFERENCE

PHOTO CREDIT

Archie Jay

DATE OF PHOTO 1974

NEGATIVE FILED AT

West Brookfield Historical Commission

4 IDENTIFICATION

DESCRIBE VIEW, DIRECTION, ETC. IF DISTRICT, GIVE BUILDING NAME & STREET

рното по. 6

STATE

site of Hayward Grist Mill, looking north

#426



Form No. 10-301a (Pev. 10-74)

UNITED STATES DEPARTMENT OF THE INTERIOR
NATIONAL PARK SERVICE

NATIONAL REGISTER OF HISTORIC PLACES PROPERTY PHOTOGRAPH FORM

FOR NPS USE ONLY

RECEIVED MAR 1 4 1975

DATE ENTERED APR 1 4 1975

SEE INSTRUCTIONS IN HOW TO COMPLETE NATIONAL REGISTER FORMS
TYPE ALL ENTRIES ENCLOSE WITH PHOTOGRAPH

1 NAME

HISTORIC

White Homestead

AND/OR COMMON Salem Cross Inn (preferred)

2 LOCATION

CITY. TOWN West Brookfield

____VICINITY OF

COUNTY Worcester STATE MA

3 PHOTO REFERENCE

PHOTO CREDIT Archie Jay

DATE OF PHOTO 1974

NEGATIVE FILED AT West Brookfield Historical Commission

4 IDENTIFICATION

DESCRIBE VIEW, DIRECTION, ETC. IF DISTRICT, GIVE BUILDING NAME & STREET entryway, 1735 house

РНОТО NO. 3

#586

PROPERTY OF THE NATIONAL REGISTER



Form No. 10-301a (Pev. 10-7.)

UNITED STATES DEPARTMENT OF THE INTERIOR NATIONAL PARK SERVICE

NATIONAL REGISTER OF HISTORIC PLACES PROPERTY PHOTOGRAPH FORM

FOR NPS USE ONLY

RECEIVEDAR 14 1975

DATE ENTERED

APR 1 4 1978

SEE INSTRUCTIONS IN HOW TO COMPLETE NATIONAL REGISTER FORMS

TYPE ALL ENTRIES ENCLOSE WITH PHOTOGRAPH

1 NAME

HISTORIC

White Homestead

AND/OR COMMON Salem Cross Inn (preferred)

2 LOCATION

CITY TOWN West Brookfield

___VICINITY OF

COUNTY Worcester

STATE MA

3 PHOTO REFERENCE

PHOTO CREDIT

Archie Jay

DATE OF PHOTO 1974

NEGATIVE FILED AT West Brookfield Historical Commission

4 IDENTIFICATION

DESCRIBE VIEW, DIRECTION, ETC. IF DISTRICT, GIVE BUILDING NAME & STREET

PHOTO NO.

east facade, north elevation, of 1735 house; 1740 barn in rear.

#636

PROPERTY OF THE NATIONAL REGISTER

Form No. 10-301 (Rev. 10-74)

UNITED STATES DEPARTMENT OF THE INTERIOR NATIONAL PARK SERVICE

NATIONAL REGISTER OF HISTORIC PLACES PROPERTY MAP FORM

FOR NPS USE ONLY

RECEIVED MAR 1 4 1975

DATE ENTERED AND 1 4 1975

SEE INSTRUCTIONS IN HOW TO COMPLETE NATIONAL REGISTER FORMS

TYPE ALL ENTRIES -- ENCLOSE WITH MAP

1 NAME

HISTORIC

White Homestead

AND/OR COMMON

Salem Cross Inn (preferred)

2 LOCATION

CITY, TOWN

West Brookfield ___vicinity of

COUNTY

Worcester STATE MA

3 MAP REFERENCE

SOURCE

United States Geological Survey, Warren Quadrangle

SCALE

1:24,000

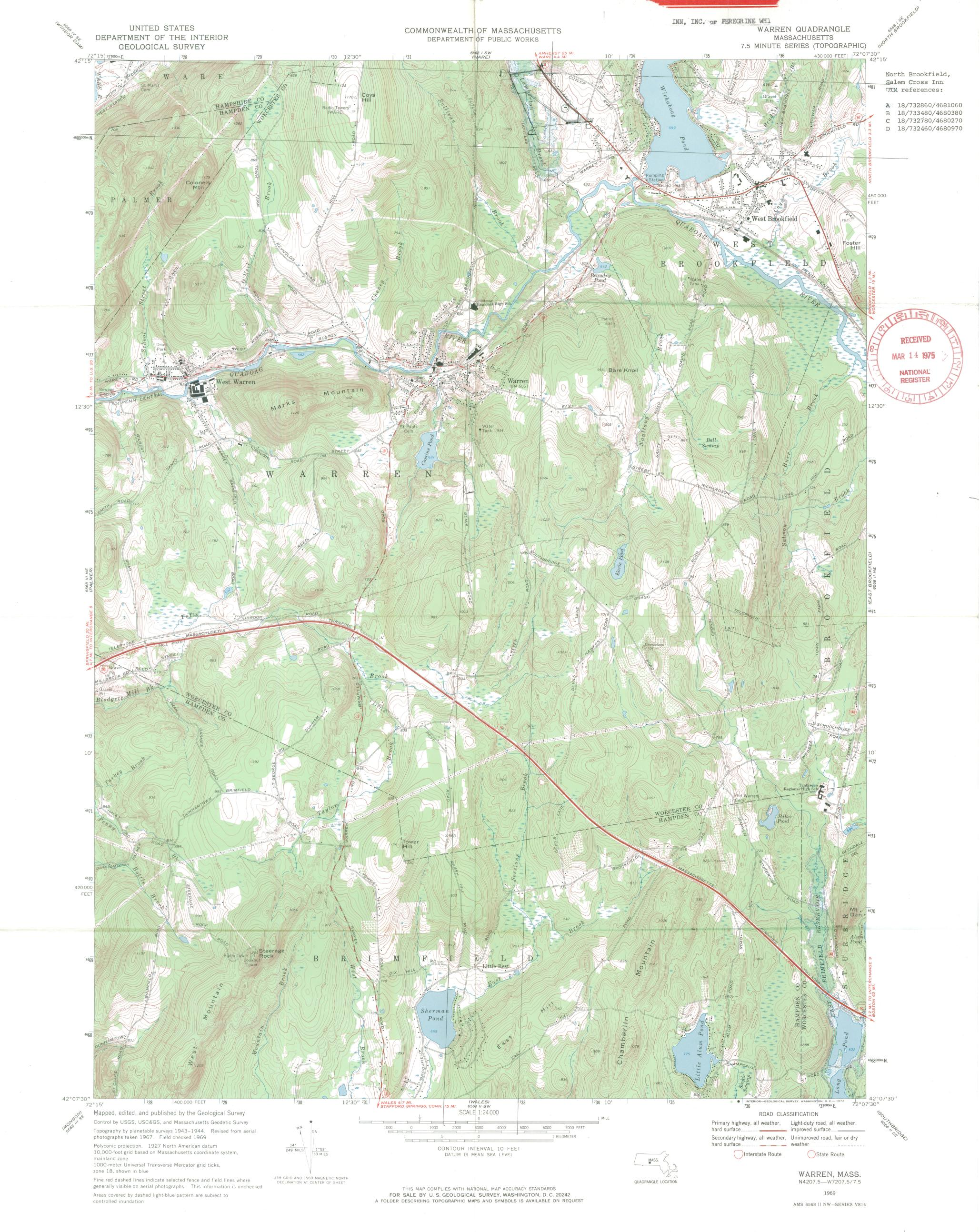
DATE 1969

REQUIREMENTS

TO BE INCLUDED ON ALL MAPS

- 1. PROPERTY BOUNDARIES
- 2. NORTH ARROW
- 3. UTM REFERENCES

INT: 2986-75



Form No. 10-301, (Rev. 10-74)

UNITED STATES DEPARTMENT OF THE INTERIOR
NATIONAL PARK SERVICE

NATIONAL REGISTER OF HISTORIC PLACES PROPERTY MAP FORM

FOR NPS USE ONLY
RECEIVED MAR 14 1975

DATE ENTERED

APR 14 1975

SEE INSTRUCTIONS IN HOW TO COMPLETE NATIONAL REGISTER FORMS TYPE ALL ENTRIES -- ENCLOSE WITH MAP

1 NAME

HISTORIC

White Homestead

AND/OR COMMON

Salem Cross Inn (preferred)

2 LOCATION

CITY, TOWN

West Brookfield ____VICINITY OF

COUNTY Worcester

STATE MA

3 MAP REFERENCE

SOURCE

Sketch map

SCALE

not to scale

DATE

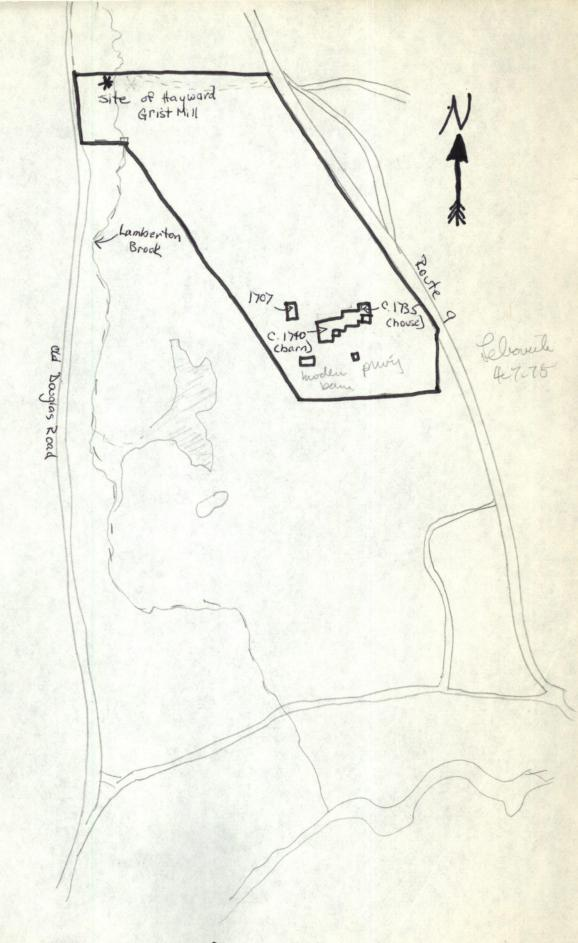
March 1975

4 REQUIREMENTS

TO BE INCLUDED ON ALL MAPS

- 1. PROPERTY BOUNDARIES
- 2. NORTH ARROW
- 3. UTM REFERENCES

INT: 2986-75



SALEM CROSS INN, WESTBROOKFIELD NOT TO SCALE



UNITED STATES DEPARTMENT OF THE INTERIOR NATIONAL PARK SERVICE

NATIONAL REGISTER OF HISTORIC PLACES EVALUATION/RETURN SHEET

REQUESTED ACTION: ADDITIONAL DOCUMENTATION				
PROPERTY White HomesteadSalem Cross Inn NAME:				
MULTIPLE NAME:				
STATE & COUNTY: MASSACHUSETTS, Worcester				
DATE RECEIVED: 1/07/13 DATE OF PENDING LIST: DATE OF 16TH DAY: DATE OF 45TH DAY: 2/23/13 DATE OF WEEKLY LIST:				
REFERENCE NUMBER: 09000619				
REASONS FOR REVIEW:				
APPEAL: N DATA PROBLEM: N LANDSCAPE: N LESS THAN 50 YEARS: N OTHER: N PDIL: N PERIOD: N PROGRAM UNAPPROVED: N REQUEST: N SAMPLE: N SLR DRAFT: N NATIONAL: N				
COMMENT WAIVER: N				
ACCEPT RETURN REJECT 2-25 DATE				
ABSTRACT/SUMMARY COMMENTS:				
Additional Documentation Approved				
RECOM./CRITERIA				

DOCUMENTATION see attached comments Y/N see attached SLR Y/N

TELEPHONE

DATE____

If a nomination is returned to the nominating authority, the nomination is no longer under consideration by the NPS.



JAN - 7 2013 NAT. REGISTER OF HISTORIC PLACES NATIONAL PARK SERVICE

The Commonwealth of Massachusetts

William Francis Galvin, Secretary of the Commonwealth Massachusetts Historical Commission

December 26, 2012

Edson H. Beall, Historian
National Register of Historic Places
Department of the Interior
National Park Service
1201 Eye Street, NW 8th floor
Washington, DC 20005

Dear Edson:

09000619

Re: White Homestead, West Brookfield (Worcester County) MA, NRIND 4/14/1975

I am writing to request that the name Salem Cross Inn be added to National Register nomination for the above referenced property. We have recently become aware of the fact that the property appears in the Federal Register as the White Homestead. In the Massachusetts State Register, it is listed as the Salem Cross Inn, which is the preferred name in the National Register Nomination. We would appreciate your making this addition so that our records are consistent with yours.

Sincerely,

Betsy Friedlery:
Betsy Friedberg

National Register Director

Massachusetts Historical Commission

Correspondence

The Correspondence consists of communications from (and possibly to) the nominating authority, notes from the staff of the National Register of Historic Places, and/or other material the National Register of Historic Places received associated with the property.

Correspondence may also include information from other sources, drafts of the nomination, letters of support or objection, memorandums, and ephemera which document the efforts to recognize the property.

	Salem Class	Drin
Property White Homest	tead	workester
State Massachusetts Working Number		<u>'</u> 2
TECHNICAL / Sketch may		CONTROL
Photos 6 Maps 1		OK 3.14.70
Grist mill appears to be sa in nomination Need more	or publication on dates.	HISTORIAN Return W.R. Luce 3/19/75
WHAT DOES THE GREET MULL HAVE	6 Do ARCHIT	ECTURAL HISTORIAN
WITH WHITE HOMESTERD? FORMER IN NOMINATION. OTHER STRUCTURES ON Man Nor Many	Not Mentioned	T CANNOT CALL OR BELIEVE THE RETURN PATES UNLESS THESE STRUTURES WERE EXTENSIVELY 3-17-75
Gummings and he said extense sawmill was built in another	N. Brookfuld	CALCED 3-18
		HAER Inventory
		Review
"afterall usaid) ż Done"	REVIEW UNIT CHIEF ACUM Cole 4-8-75
		BRANCH CHIEF
		sur s
		4.9.75
		KEEPER APR 9 1975
National Register Write-up	Send-back	EnteredAPR 1 4 1875
Federal Register Entry 6-3-75	Re-submit	INT:2106-74



The Commonwealth of Massachusetts Office of the Secretary

Massachusetts Historical Commission

Paul Guzzi

Secretary of the Commonwealth

40 Beacon Street

Boston, Massachusetts 02108

727-8470

March 10, 1975

Mr. Charles Herrington, Chief Registration National Register of Historic Places National Park Service U.S. Department of the Interior 18th and C Streets, N.W. Washington, D.C. 20240



Dear Charles:

Enclosed please find National Register nomination forms for the following properties:

1. Arlington, Belcher House, Middlesex County

2. Franklin, Dean Junior College Historic District, Norfolk County

3. Marblehead, Fort Sewall, Essex County

4. West Brookfield, Salem Cross Inn, Worcester County

These properties have all been declared eligible by the Massachusetts Historical Commission (the State Review Board) and have been signed by the Massachusetts State Historic Preservation Officer, Elizabeth R. Amadon.

If you have any questions or need more information, please don't hesitate to call.

Sincerely,

Patricia L. Weslowski

Latry I weslowsky

Survey Director

Massachusetts Historical Commission

PLW:CB:

Encl.

ENTRIES IN THE NATIONAL REGISTER

STATE MASSACHUSETTS

Date Entered

APR 1 4 1975

Name

Old Ship Street Historic District

Fort Sewall

First Baptist Church, Cambridge

St. Stephen's Church

Fowle-Reed Wyman House

Salem Cross Inn

Location

Medford Middlesex County

Marblehead Essex County

Cambridge

Middlesex County

Boston

Suffolk County

Arlington

Middlesex County

West Brookfield vicinity Worcester County

Also Notified

Hon. Edward M . Kennedy

Hon. Edward W. Brooke

Hon. Torbert H. MacDonald

Hon. Michael J. Harrington

Hon. Thomas P. O'Neill, Jr.

Hon. John J. Moakley

Hon. Edward P. Boland

State Historic Preservation Officer Mrs. Elizabeth R. Amadon

MIS. MILZADECH R. AMERO

Executive Director

Massachusetts Historical Commission

40 Beacon Street

Boston, Massachusetts 02108



General Society of Mayflower Descendants

ORGANIZED 12 JANUARY, 1897 AT PLYMOUTH, MASSACHUSETTS

MRS. ROBERT M. SHERMAN Secretary General Editor-The Mayflower Quarterly 128 Massasoit Drive Warwick, Rhode Island 02888 Telephone (401) 781-6759

25 June 1975

National Register of Historic Places National Park Service Interior Building Washington DC 20240

Ladies and Gentlemen:

The Worcester Mass. Evening Gazette carried an article on p. 34, May 21, 1975, regarding acceptance of the Salem Cross Inn, West Brookfield, Mass. for listing in the National Register of Historic Places. The article repeated the tradition connecting the Inn with Peregrine White of the Mayflower.

This tradition has no basis in fact, for the Salem Cross Inn is associated with a White family which descends from quite a different immigrant ancestor than Peregrine.

I dare say this will not affect the listing of the Inn in your Register, but before any publicity, is prepared on this new listing, I hoped you would look into this matter and be sure of your facts on the White connection. We will gladly share what information we have.

Sincerely L.W. Shirm an

Ruth Wilder Sherman, F.A.S.G.

(Fellow of the American Soc. of Genealogists)

PR

RETAINED

BASIC FILE

E. Smith 7-17-75 W.R. bree 7/17/75 7-18-77 OShull

H34-PR

JUL 2 3 1975

Mrs. Ruth Wilder Sherman Office of the Secretary General General Society of Mayflower Descendants 128 Massasoit Drive Warwick, Rhode Island 02888

Dear Mrs. Sherman:

Thank you for your recent letter concerning the possibility that inaccurate information was mistakenly submitted in the nomination of Salem Cross Inn to the National Register of Historic Places (you indicated that Salem Cross Inn was not associated with Peregrine White of the Mayflower).

We have notified the Massachusetts Historical Commission of your suggestion and a copy of your letter will be kept in our file on Salem Cross Inn. We will be happy to receive any further information you can offer on Salem Cross Inn.

Sincerely yours,

[(Sgd.) William J. Murtagh;

William J. Murtagh Keeper of the National Register

Mr. Frederick C. Williamson Director, Rhode Island Department of Community Affairs

> 150 Washington Street Providence, Rhode Island 02903 w/cy inc

Salem Cross a national historic site

The Salem Cross Inn on Ware the town of Brookfield. Road has been declared a national historic site, acmonwealth.

Places, Historic Massachusetts Historical listing in the national family. of that Commission.

and the barn were built in cording to Paul Guzzi, 1740. It is a two story clapsecretary of the Com- board Colonial structure with a double pitch roof, large Historical sites are listed in central chimney and a main the National Register of entrance. The original The family, descendants of John history: White, owned the house until Commission made the it was purchased several

The original one-story field area as one of the last house was built in 1707 and remaining structures from was later converted to a the early days of the second carriage house. It is one of settlement of Brookfield the last remaining structures (1686-1718). The building is

of excellently restored, 18th What is now the main house century architecture in its original rural atmosphere.

> In addition to its ar-Salem Cross Inn is also im-

England aboard portant figure in Brookfield from the second settlement of also important to the local town history. In 1706 he

WEST BROOKFIELD - what was originally part of and state area as an example served second in command at hostilities committed by the along with five other women. the Garrison. The following year he decided to settle and was granted sixty acres of land by the inhabitants of the chitectural significance, the town. In March of 1710 he along with eight other men portant as being the home of were "granted liberty to three persons notable in build a saw-mill and had forty acres of land granted for John White, who received their encouragement to be the original land grant, is divided among them." In recommendation for the years ago by the Salem reported by local historians addition, he was one of the first woman missionary to have been a descendant of victims of the Indian register. Guzzi is a member The Salem Cross Inn is Peregrine White, the first massacre at Brookfield on significant to the local Brook- male child born in New July 22, 1710 at which time he the and five other men were Mayflower as it rode at an- killed while harvesting hay. chor in Cape Cod harbor. This massacre of the Foreign Missions to Oregon

savages in Brookfield.

The two remaining figures are Sarah White Smith (b. 1813) and her sister Adeline White Tracy (b. 1809). daughters of Deacon Alfred White, the great grandson of Sergeant John White, Sarah and Adeline were both missionaries. In 1834, Adeline sailed for Singapore as the under the American Board. Sarah, determined to follow her sister's example, was sent by the American Board of Commissioners for John White is also an im- haymakers was the last act of in 1838. Thus Sarah Smith,

in her overland trek, holds a place in history as being one of the first white women to cross the Rocky Mountains.

Then after spending two troublesome years in Oregon, Sarah and her missionary husband, Asa Smith, left and were finally able to arrange a missionary appointment in Hawaii where they arrived in 1842.

The home of these notable persons, now known for its food and rustic atmosphere. The Salem Cross Inn is entering its 15th year of operation.

White Homesteal



Salem Cross Inn

R Data Sheet NAME AS IT APPEARS IN FEDERAL REGISTER: White Homestead OTHER NAMES: Salem Cross Inn - pec. LOCATION: STREET & NUMBER (Ware Road) (MA 9): NW of West Brookfield on CONGRESSIONAL DISTRICT West Brookfield vicinity 2nd Worcester STATE 027 Massachusetts OWNER OF PROPERTY: (Circle) PRIVATE STATE LOCAL GOV'T MUNICIPAL FEDERAL (AGENCY NAME) : ADMINISTRATOR (underline) NPS REGION: (CIRCLE) (N.ATLANTIC MID ATLANTIC SOUTHEAST MIDWEST SOUTHWEST ROCKY MOUNTAIN WEST PACIFIC NORTHWEST FEATURES: INTERIOR EXTERIOR ENVIRONS LSubstantially intact-2 LSubstantially intact-3 L'Substantially intact-1 _unknown -6 unknown.-5 _ unknown - 4 __ not applicable - 8 - not applicable - 7 _ Not applicable-9 -Interior, exterior, environs not intact-0 EXCELLENT _DETERIORATED _UNALTERED_ ORIGINAL SITE CONDITION -LALTERED MOVED _G000 _RUINS Reconstructed _Unknown __FAIR _UNEXPOSED _Unexcavated _Excavated ACCESS -Yes-restricted Yes-unrestricted No access Unknown historic district? NO WITHIN NATIONAL REGISTER HISTORIC DISTRICT? YES IF YES, NAME: WITHIN NATIONAL HISTORIC LANDMARK? IF YES, NAME: ADAPTIVE USE: NO Saved? YES MO FUNCTION(S): (use vocabulary words) private kendence riate Residence + commercial SIGNIFICANCE: ARCHEOLOGY-PREHISTORIC _LANDSCAPE ARCHITECTURE - entertainment _LAW/Gov't/politics _ARCHEOLOGY-HISTORIC __CONSERVATION health AGRICULTURE _ECONOMICS _LITERATURE recreation LARCHITECTURE -4 EDUCATION _MILITARY settlement -29 _ART MUSIC _socio/cultural _COMMERCE PHILOSOPHY _TRANSPORTATION _urban & commun JNDUSTRY _COMMUNICATIONS POLITICS/GOVERNMENT OTHER (SPECIFY) planning INVENTION Claims "first" YES "oldest" YES "only" YES

ARCHITECTURAL STYLE: GEORGIAN

architect/m.builder:

landscape/garden designer:

interior decorator:

engineer:

artist/artisan:

builder/contractor:

ETHNIC GROUP:

NAMES:

personal (1) JOHN WHITE - EARLY SETTLER, INDIAN FIGHTER - GRAND-SON OF PEREGRINE WHITE - IST WHITE CHILD BORN IN NEW ENGLAND (label role

appropriate date) (2) JOHN and (3) CORNELIUS WHITE - Early Settler'S sons - builders events of House (4) Sarah WHITE SMITH- and (5) ABELINE WHITE TRACY-LATAT residents of House - foreign knisionaries with american Board of

institutional

DATES: DATE OF CONSTRUCTION (Specific date or 1/4 of century): 1707

DATE(S) OF "MAJOR" ALTERATIONS:

HISTORICALLY SIGNIFICANT DATE (S):

SOURCE: (OF NOMINATION)

PRIVATE

STATE

LOCAL GOV"T

MUNICIPAL

FEDERAL 'AGENCY:

ACREAGE (to nearest tenth of an acre)

12 stories, COMMENTS: (include architectural information here) FRAME, CLAPBOARDING; IRREGULAR

SHAPE, HIPPED ROOF, CENTER CHIMNEY, FRONT CENTER ENTRANCE

full-paneled interiors; WITH PEDIMENTED ARENT BOOKS, I-STORT ROLLED SIDE WING, 11/2-STORT 20THC

GAISLED CONNECTORS ATTACH 18TH C. BARN FORMAN HOUSE; ORIGINS

LORIGINAL OUTBUILDING STORY HOUSE CONVENTED TO CARRIAGE HOUSE AND MOVED, C. 1960, CEEP

GIAN. BUILT FOR JOHN AND CORNEUVS WHITE, SONS

SIGNIFICANCE: (maximum two sentences)

arra sextur: John White residence of

Sarah White Smith and Adeline White foreign missionaries under the American

Board of Commissionins, C. 1830.

ARCHITECTURAL STYLE: GEORGIAN

architect/m.builder:

landscape/garden designer:

interior decorator:

engineer:

artist/artisan:

builder/contractor:

ETHNIC GROUP:

NAMES:

personal (1) JOHN WHITE - EARLY SETTLER, INDIAN FIGHTER - GRAND-SON OF PEREGRINE WITE - IST WHITE CHILD BORN IN NEW ENGLAND (label role appropriate date) (2) JOHN and (3) CORNELIUS WHITE - Early Settler'S soms - builders Later residents of House - foreign knisionaries with american Board of

institutional

DATES:

DATE OF CONSTRUCTION (Specific date or 1/4 of century): / DATE(S) OF "MAJOR" ALTERATIONS:

HISTORICALLY SIGNIFICANT DATE (S):

SOURCE: (OF NOMINATION)

PRIVATE

LOCAL GOV"T

MUNICIPAL

OTHER

FEDERAL 'AGENCY:

ACREAGE (to nearest tenth of an acre)

12 stories, COMMENTS: (include architectural information here) FRAME, CLAPBOARDING; IRREGULAR

SHAPE, HIPPED ROOF, CENTER CHIMNEY, FRONT CENTER ENTRANCE

WITH PEDIMENTED ARENT BOOKS, I-STORT ROLLED SIDE WING, I'VE STORT WITH C

GAISLED CONNECTORS ATTACH 18TH C. BURN TO HOUSE; ORIGI

HOUSE CONVENTED TO CARRIAGE HOUSE AND MOVED, C. 1960, CEED

GIAN. BUILT FOR JOHN AND CORNELIVS

Built for sons of early settler John White; later home of Adeline White the first

woman missionary under the American Board of Commissionaers of for Foreign Missions (1834), and her sister Sarah Smith, early missinary to Oregon.