OMB NO. 1024-0018

United States Department of the InteriorNational Park Service

National Register of Historic Places Inventory—Nomination Form

See instructions in How to Complete National Register Forms
Type all entries—complete applicable sections



1982

1.	Name					
histor	Istoric Santee Canal					
and/o	r common					
2.	Location	N'A	4/		A. A.	
street	& number See Con	tinuation	Sheet			N/A not for publication
city, t	own when Com	ier me	<i>∍</i> vi	cinity of	Congressional distric	•
state	South Carolina	code	045	county	Berkeley	code 015
3.	Classificatio	<u>n</u>				
t 	district public pullding(s) private structureX both	ion A	ccessibl	upied n progress le	Present Use agriculture commercial educational entertainment government industrial military	museum park private residence religious scientific transportation X other: abandonee
name street	Multiple Owner	ship (See	e Contir	nuation Sh	eet)	
city, t				cinity of	state	9
<u>5.</u>	Location of I	<u>-egai</u>	ves	criptic	on	
courtl	house, registry of deeds, etc.	Berkele	y Count	ty Registe	r of Mesne Convey	/ance
street	& number	Main St	reet			
city, t	own	Moncks	Corner		state	e South Carolina 2946
6.	Representat	ion in	Exi	sting S	Surveys	
titie	Inventory of Historion South Carolina	c Places		has this pro	perty been determined	eligible? yesX no
date	1979				federal _X_ s	state countyloca
depos	sitory for survey records Sou	th Caroli	na Depa	artment of	Archives and His	story
city, t	own Col	umbia			state	e South Carolina 29211

7. Description

Condition — excellent X deteriorated — good X ruins — fair — unexposed	Check one unaltered _X_ altered	Check one X original site moved date
---	---------------------------------	---------------------------------------

Describe the present and original (if known) physical appearance

The Santee Canal runs through central Berkeley County, South Carolina. It is presently divided into two sections by Lake Moultrie. The southernmost section is located approximately two miles northeast of Moncks Corner and the northernmost section is located approximately three and one-half miles southwest of Pineville. Constructed between 1793 and 1800 under the direction of Col. John Christian Senf, the canal was designed to connect the Santee and Cooper Rivers, shortening the time for market products to reach Charleston from the inland Santee basin and to provide a safe, direct inland route.

The canal route was twenty-two miles long, beginning two miles below Greenwood Swamp on the Santee River and entering the Cooper River at Stoney Landing, approximately two miles east of Moncks Corner. The canal was thirty-five feet wide at the top and five and one-half feet deep, sloping to a bottom width of twenty feet. Water depth was four feet, enabling the passage of boats fifty-four feet long and nine feet wide, weighing twenty-two tons. There were tow paths ten feet wide on both sides of the canal. The Santee Canal had a total of ten locks, two double locks and eight single locks, which were ten feet wide and sixty feet long. With the exception of a wooden tidal lock, all the locks were made of brick and stone. The locks enabled the canal traffic to negotiate a rise of thirty-four feet from the Santee River to the canal summit and a descent of sixty-nine feet to the Cooper River. In addition to the canal itself, there were several warehouses, keepers' houses, and other ancillary buildings along the route.

The design of the Santee Canal proved faulty during the droughts of 1817, 1818, and 1819. Water for the northern section of the canal, around the summit, was supplied by artificial reservoirs which failed during extreme drought. Steam engines were then employed to pump water into the canal from the Santee River, but without success. Although water was eventually restored by rainfall, the Santee Canal was never the financial success it was projected to be. The completion of the South Carolina Railroad to Columbia in 1840 and to Camden by 1853 resulted in the abandonment of the canal by the Santee Canal Company ca. 1855 and its subsequent disuse.

Although the Santee Canal was later examined for possible reopening in 1881, restoration was found to be financially unfeasible. In 1942, the massive Santee-Cooper hydroelectric project resulted in the creation of Lakes Marion and Moultrie, which inundated a major central portion of the old canal. Today, the remains of the Santee Canal are visible in two sections: the lower (southern) section from Stoney Landing on the Cooper River, paralleling the tail race of Lake Moultrie, to the edge of the lake (1.6 miles); and the upper (northern) section from Lake Moultrie, two miles southwest of Pineville, to the Santee River (4.5 miles). All of the associated outbuildings, turning basins, lock bridges and the wooden lock have been destroyed. Modern intrusions to the southern section of the canal route include the crossing of U.S. Highway 52, the crossing of a small secondary road to the Dock Restaurant on the tailrace canal, the bridge of the Atlantic Coast Line Railroad, and several transmission line rights-of-way. The northern section of the canal route is crossed by S.C. Highway 45, several small dirt roads, and a major transmission line right-of-way. Today the northern section of the route provides the best evidence of the appearance of the original Santee Canal. Several brick-walled locks near the Santee River have survived, although they are severely deteriorated. A steam engine, used to pump water from the Santee River into the canal, has also survived, in a deteriorated state. The tow paths are visible for large parts of the canal. Water is still present in the canal along the first mile of the route north of Lake Moultrie. The remains of the canal are overgrown with vegetation and are rapidly deteriorating.

8. Significance

1400–1499	Areas of Significance—C archeology-prehistoric agriculture architecture art commerce communications	community planning conservation economics education x engineering exploration/settlement	military music	religion science sculpture social/ humanitarian theater X transportation other (specify)
Specific dates	1793-1800	Builder/Architect Col.	John Christian Senf	:

Statement of Significance (in one paragraph)

The Santee Canal, situated along a twenty-two mile stretch of central Berkeley County, South Carolina, was constructed between 1793 and 1800 under the direction of Col. John Christian Senf, South Carolina State Engineer. Conceived to provide a shorter, safer water route from inland South Carolina to Charleston, the canal was one of the earliest important canals in the United States and perhaps the earliest major internal improvement project in the state. The Santee Canal, though plagued by problems throughout its active life, was of vital importance to South Carolina's economy and possesses significance in the areas of commerce, transportation, and engineering.

Additional Information: As early as 1773 construction of a canal connecting the Santee and Cooper Rivers to shorten the trip from inland South Carolina to Charleston and eliminate passage through the dangerous lower Santee and the ocean was discussed. A survey conducted in 1775 by Henry Mouzon, Jr., shows five possible routes for such a waterway. In 1786 the Company for the Inland Navigation from Santee to Cooper River was chartered to initiate construction of such a canal. Among the major stockholders were prominent South Carolina citizens including John Rutledge, Thomas Sumter, Francis Marion, Henry Laurens, Jr., Nathaniel Russell, and Dr. David Ramsey.²

Construction did not actually begin until 1793 under the direction of Col. John Christian Senf, state engineer. Senf reportedly was a captured Hessian soldier who offered his services to the new republic. Senf discarded all previous surveys for the canal and suggested a route through higher ground, which was adopted for construction under Senf's supervision. The canal, hand fashioned by slaves from neighboring plantations, was twenty-two miles long, thirty-five feet wide and five-and-one-half feet deep with four feet of water. There were two double and eight single locks to negotiate a rise of thirty-four feet from the Santee River to the canal summit and a descent of sixty-nine feet to the Cooper River. Seven years were required to complete the project, which far exceeded its projected budget, reportedly due to Senf's inflated ego and determination to direct and oversee every detail of the work.

In 1800 the canal was fully opened to water traffic, and in spite of its failure to turn a profit for its investors, it played an important role in commercial transportation until the 1850s. After completion the canal frequently had to be closed to clear away debris, or because there was insufficient water to raise the canal level at the summit to the proper depth. At one time steam engines were installed to pump water into the canal; however, the pumps failed after a brief trial run. The completion of the South Carolina Railroad to Columbia in 1840 and to Camden by 1853 effectively removed the demand for the canal other than for local freight activity. In 1855 the Santee Canal Company requested permission from the legislature to surrender their charter. In that same year the Board of Directors resolved to charge a toll of \$200 for passage through the canal; however, if the company were not held liable for damage, boats could pass through free of charge. As late as 1881 a proposal was made to repair and reopen the canal. The cost of basic structural repair was examined as were several methods for correcting the chronic lack of water at the summit during dry periods. It was determined that while the

9. Major Bibliographical References

See continuation sheet

10. Geographical	Data III		ACREAGE AUT VERIFIED
Acreage of nominated property approx		ERSON CANADA REPORT	TIGHTHUL MED STIMITE
Quadrangle name		Q	uadrangle scale1:24000
UMT References See co	ontinuation shee	et	
Zone Easting Northing		Zone Easting	Northing
c			
		FLJ L	
		+	
Verbai boundary description and jus	See (continuation shee	
List all states and counties for propostate N/A	erties overlapping code cou		n daries code
	code cou		code
11. Form Prepared		11,77	Code
		David Chamber	rlain, Berkeley-Charleston-
name/titie Suzanne Pickens Wylie		Dorchester Co	ouncil of Governments South Carolina
South Carolina Depa organization Archives and Histor		•	mber 28, 1981
1430 Senate Street & number Post Office Box		telephone	(803) 758-5816
city or town Columbia		state South	n Carolina 29211
12. State Historic	Preserva	tion Office	er Certification
The evaluated significance of this property	within the state is:		
national X_s	tate loca	ı1	
As the designated State Historic Preserva 665), i hereby nominate this property for in according to the criteria and procedures s	nclusion in the Natior et forth by the Nation	nal Register and certify nal Park Service.	
State Historic Preservation Officer signatu	ire Charle	E. Lee	3 March 1982
Charles E. Lee State Historic Preservat	ion Officer	(CZ)	と) date
For NPS use only I hereby certify that this property is i		Taglator (1)	3,572
Keeper of the National Pegister Attent: WA WW			- No. 5, 192

FHR-8-300 (11-78)

United States Department of the Interior Heritage Conservation and Recreation Service

National Register of Historic Places Inventory—Nomination Form

For HCRS use only received date entered

Continuation sheet

A 7 20 3

ttem number

2

Page


1

Lower Section: Two miles northeast of Moncks Corner paralleling the tailrace canal which runs from Lake Moultrie to the Cooper River.

Upper Section: Three and one-half miles southwest of Pineville from Lake Moultrie to the Santee River.

United States Department of the Interior Heritage Conservation and Recreation Service

National Register of Historic Places Inventory—Nomination Form



Continuation sheet 2

ttem number

4

Page

South Carolina Public Service Authority Highway 17-A Moncks Corner, S.C. 29461

Oakland Hunt Club Pineville, S.C. 29468

United States Department of the Interior Heritage Conservation and Recreation Service

National Register of Historic Places Inventory—Nomination Form

For HCRS use only received date entered

Continuation sheet

3

Item number

8

Page

1

canal was a fine concept and an engineering feat in its day, the same problems which plagued it in its heyday and contributed to its disuse were still present.


Commerce/Transportation: Although the Santee Canal was a financial failure for its investors, it was one of the earliest and most successful attempts to improve transportation in the state. Originally intended as a delivery route for food stuffs, the advent of successful cotton production made the canal more useful for transporting cotton bales. In 1830, during its most prosperous period, 720 boats arrived in Charleston bearing about 70,000 bales of cotton. 12

Engineering: Despite design defects and judgment errors in location, the Santee Canal was considered an engineering marvel in its day. One of the earliest major canals constructed in the United States, the Santee Canal was considered to be as well built as any other existing waterway. The For reasons of his own Col. John Senf, who directed the project, rejected all previously surveyed locations for the canal and devised a new route through a ridge which necessitated a rise of thirty-four feet from the Santee River to the canal's summit and a descent of sixty-nine feet to the Cooper. An elaborate system of artificial reservoirs, basins, waste-weirs, and flood-gates was devised to feed the canal; however, even these could not supply sufficient water during prolonged and severe drought. During the years 1817, 1818, and 1819 the canal was completely closed because whole stretches were dry. A brief attempt to pump in water with steam engines ended in disaster. In the same engines and the same engines and disaster.

Totally hand fashioned with ten stone, brick, and wooden locks, the canal was a masterly piece of workmanship. 15 Although today even those portions not inundated by Lake Moultrie are in a severe state of deterioration, the magnitude of the project and the careful craftsmanship are still evident.

United States Department of the Interior Heritage Conservation and Recreation Service

National Register of Historic Places Inventory—Nomination Form



Continuation sheet

4

Item number

9

Page

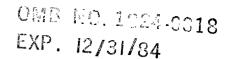
ı

- Columbia, S.C. South Caroliniana Library. Memorial of the President, Directors, and Stockholders of the "Company for the Inland Navigation from Santee to Cooper River," n.d.
- Hahn, Capt. Thomas F., Shank, William H., Trout, Dr. William E., III, eds. <u>The Best From "American Canals."</u> York, Pa.: The American Canal Society, Inc., 1980.
- McCord, David J., ed. Statutes at Large of South Carolina. 10 vols. Columbia, S.C.: A. S. Johnston, 1840.
- Mills, Robert. "Inland Navigation Plan for A Great Canal Between Charleston and Columbia and for Connecting Our Waters With Those of the Western Country," in Kohn, David and Glenn, Bess, eds. <u>Internal Improvement in South Carolina</u>, 1817-1828. Washington, D.C.: Privately Printed, 1938.
- Orvin, Maxwell Clayton. Historic Berkeley County. Charleston, S.C.: Comprint, 1973.
- Porcher, Frederick A. <u>The History of the Santee Canal</u> (1875). Charleston, S.C.: South Carolina Historical Society, 1903; reprint ed., Moncks Corner, S.C.: South Carolina Public Service Authority, 1950.
- Ravenel, Beatrice St. Julien. <u>Architects of Charleston</u>. Charleston, S.C.: Carolina Art Association, 1945.
- Stoney, Samuel Gaillard, ed. "Memoirs of Frederick Adolphus Porcher." <u>South Carolina</u> Historical Magazine. 44 (April 1943): 65-80.
- United States Congress. House. Annual Report of the Chief of Engineers, United States

 Army, to the Secretary of War, for the year 1881. Executive Document 1, 47th Congress, 1st Session, 1881.
- Wallace, David Duncan. <u>The History of South Carolina</u>. 4 vols. New York: American Historical Society, 1934.
- Webber, Mabel L., ed. "Col. Senf's Account of the Santee Canal." <u>South Carolina</u> Historical Magazine 28 (January 1927): 8-21 and 29 (April 1927): 112-131.

United States Department of the Interior National Park Service

National Register of Historic Places Inventory—Nomination Form





Page 1

Continuation sheet 5		Item number	10
UTM coordinates:			
Eadytown, S.C., quadrangle	A. B. C. D.		
Pineville, S.C., quadrangle:	E. F. G. H. J. K.	17/581650/3700540 17/581910/3699828 17/582322/3699610 17/584165/3698170 17/585060/3697260 17/585393/3696600 17/585560/3695670	
Cordesville, S.C., quadrangle:	L. M. N.	17/594160/3677850 17/594340/3677690 17/595545/3674280 17/595710/3674120	

Boundary description and justification:

The nominated property is shown as the red line on the accompanying USGS topographical maps, designated Eadytown, S.C.; Pineville, S.C.; and Cordesville, S.C., each drawn at a scale of 1 inch = 2000 feet. This boundary includes those parts of the Santee Canal which have not been inundated by the waters of Lake Moultrie. The nominated property includes the remaining locks, the canal itself, and the towpaths on either side of the canal, with a general width of fifty feet along the length of the canal.

- Frederick A. Porcher, <u>The History of the Santee Canal</u> (Charleston, S.C.: South Carolina Historical Society, 1903; reprint ed., Moncks Corner, S.C.: South Carolina Public Service Authority, 1950), n.p.; Maxwell Clayton Orvin, <u>Historic Berkeley County</u> (Charleston, S.C.: Comprint, 1973), pp. 149-150.
- ²David J. McCord, ed., <u>Statutes at Large of South Carolina</u>, 10 vols. (Columbia, S.C.: A. S. Johnston, 1840), 7: 541-543; Orvin, pp. 149-150; Porcher.
- ³Mabel L. Webber, ed., "Col. Senf's Account of the Santee Canal," <u>South</u> Carolina Historical Magazine 28 (January 1927): 10; Porcher.
- ⁴Beatrice St. Julien Ravenel, <u>Architects of Charleston</u> (Charleston, S.C.: Carolina Art Association, 1945), p. 87; David Duncan Wallace, <u>The History of South Carolina</u>, 4 vols. (New York: American Historical Society, 1934), 2: 399; Samuel Gaillard Stoney, ed., "Memoirs of Frederick Adolphus Porcher," <u>South Carolina Historical Magazine</u>, 44 (April 1943): 69.
- ⁵Stoney, p. 70; Orvin, p. 150; Mabel L. Webber, ed., "Col. Senf's Account of the Santee Canal," <u>SCHM</u> 29 (April 1927): 125-126.
- ⁶Webber, January 1927, p. 9, 10 and April 1927, p. 119; U. S. Congress, House, <u>Annual Report of the Chief of Engineers</u>, <u>United States Army</u>, to the <u>Secretary of War</u>, <u>for the year 1881</u>, <u>Executive Document 1</u>, <u>47th Congress</u>, 1st session, 1881; Stoney, p. 69; Porcher.
- 7Stoney, p. 69; Porcher; Robert Mills, "Inland Navigation Plan for A Great Canal Between Charleston and Columbia and for Connecting Our Waters With Those of the Western Country," in David Kohn and Bess Glenn, eds., <u>Internal Improvement in South Carolina</u>, 1817-1828 (Washington, D.C.: Privately Printed, 1938), pp. 257-258; Annual Report of the Chief of Engineers; Orvin, p. 152.
- ⁸Orvin, pp. 152-153; Stoney, p. 71; Porcher; <u>Annual Report of the Chief of Engineers</u>.
- ⁹Annual Report of the Chief of Engineers; Porcher; Stoney, p. 71; Orvin, pp. 153-154.
- 10 Orvin, pp. 153-154; Annual Report of the Chief of Engineers; Memorial of the President, Directors, and Stockholders of the "Company for the Inland Navigation from Santee to Cooper River," n.d., South Caroliniana Library, Columbia, South Carolina.
 - Annual Report of the Chief of Engineers.
 - ¹²Orvin, pp. 150-52; Stoney, pp. 60-61; Porcher.
- 13 Kohn and Glenn, p. 257; Capt. Thomas F. Hahn, William H. Shand, Dr. William E. Trout III, eds. <u>The Best From "American Canals"</u> (York, Pa.: The American Canal Society, Inc., 1980), p. 3.

Santee Canal Footnotes

¹⁴Porcher; Report From the Chief of Engineers; Orvin, pp. 150-153; Stoney, pp. 68-70.

¹⁵ Kohn and Glenn, pp. 257; Porcher.