

United States Department of the Interior

NATIONAL PARK SERVICE 1849 C Street, N.W. Washington, D.C. 20240

The attached property, the Preston City Historic District in New London County, Connecticut, reference number 87000452, was listed in the National Register of Historic Places by the Keeper of the National Register on 7/31/1987. The attached nomination form is a copy of the original documentation provided to the Keeper at the time of listing.

Keeper of the National Register of Historic Places

2/12/2009 Date

United States Department of the Interior **National Park Service** For NPS use only National Register of Historic Places received Inventory—Nomination Form date entered See instructions in How to Complete National Register Forms Type all entries—complete applicable sections Name historic N.A and/or common Preston City Historic District 2. Location Amos Road, Old Shetucket Road, Northwest Corner Road N.Anot for publication street & number and Route 164 N.A.vicinity of city, town Preston state code code county Connecticut 09 011 New Londor Classification 3. Status Category Ownership **Present Use** X district X public \underline{X} occupied х agriculture museum X commercial X. private building(s) X unoccupied Х _ park X both X___ private residence structure work in progress X. educational **Public Acquisition** site Accessible entertainment X___ religious object _ in process ...X yes: restricted scientific government being considered __ yes: unrestricted Industrial transportation N.A. no military other: 4. **Owner of Property** name Multiple public and private See continuation sheet. N_A vicinity of city, town state Preston Connecticut **Location of Legal Description** 5. Town Clerk's Office, Preston Town Hall street & number state Preston Connecticut **Representation in Existing Surveys** 6. X_ no title State Register of Historic Places has this property been determined eligible? ves. 1986 date federal __X_ state county local depository for survey records Connecticut Historical Commission, 59 South Prospect Street

state

Connecticut

У 1

street & number

<u>Hartfor</u>d

courthouse, registry of deeds, etc.

city, town

city, town

OMB No. 1024-0018

Exp. 10-31-84

7. Description

Condition	deteriorated	Check one unaltered	Check one	ite
- <u>X</u> good fair	ruins unexposed	altered	moved	date

Describe the present and original (if known) physical appearance

The Preston City Historic District is located about five miles east of Norwich, Connecticut, just south of the intersection of State Routes 164 and 165. It contains a small cluster of historic residential, institutional, and commercial buildings built in the eighteenth and nineteenth centuries and several historic sites. They are located along three principal streets: Old Shetucket, Northwest Corner, and Amos roads and a small section of Route 164.

Prior to the 1930s Old Shetucket and Amos roads were major thoroughfares. They are now bypassed by Routes 165 and 164, respectively, thus preserving the historic core of Old Preston City. Northwest Corner Road was laid out in 1697 as a principal route to Stonington. The road from Norwich to Preston City to the Meetinghouse (the site of the present Baptist Church) was laid out in the 1690s. It became the Shetucket Turnpike in 1829. In 1922 this road was surfaced as State Route 165. Route 164 was established in the 1930s, with its bypass of Amos Road built in 1935.

The district contains a high concentration of contributing resources (25/30 or 83%). The only two modern intrusions are residences on Northwest Corner Road and Old Shetucket Turnpike (Inventory #9, 12).* In addition to the historic houses, the district includes a church, a library, a blacksmith's shop and a store, and several barns. A former tavern and the town poorhouse, both now used as residences, are also contained in the district. The Old Town Pound on Amos Road, a stone-walled enclosure, also contributes to the historic rural character of the village.

All of the buildings are of wood-frame construction. The houses are generally post-and-beam framed, two-and-one-half story buildings with gable roofs and clapboard siding. The foundations of the buildings are granite rubble or gabbro, an igneous rock common to the Preston area. A few of the later nineteenth-century buildings have brick foundations.

One building dates from the early eighteenth century, the town poorhouse, at the southern boundary of the district (Inventory #1; Photograph #1). The north end of the building was built by Ephraim Jones in 1733; the south end was added in 1807 by the town as a workhouse, producing an extended gable-roofed building with two entrances, two chimneys, and an irregular fenestration pattern on the long facade which faces Amos Road. Across the road is the Town Pound, established in the seventeenth century. Its dry-laid stone walls have been maintained by the town (Inventory #2; Photograph #2).

Several houses were built just prior to the Revolution, including the James Treat House (Inventory #6; Photograph #3) and the Mott and Downer House (Inventory #7; Photograph #4). The older section of the Treat House was built about 1760 by Sylvester Baldwin, a merchant. In 1800 James Treat added the larger main gable-roofed block with exposed western foundation of brick; it contains the tap room entrance with a full-height Dutch door. The facade is distinguished by unusual, flared window lintels and curved flush boarding around the entrance door, both set flush with the clapboards. A barn with a cupola is located at the northeast of the property. The Mott and Downer House, a five-bay colonial, has a pedimented projecting pavilion at the center of the facade, a side entrance on the east side, and an added lean-to at the rear. The pavilion is a typical feature found in several other houses in the district and elsewhere in Preston.

* Please see footnote 4,7:5

NPS Form 10-900-a (3-82)

OMB No. 1024-0018 Expires 10-31-87

United States Department of the Interior National Park Service

National Register of Historic Places Inventory—Nomination Form

Main Main			
	Pa		

Preston City Historic District Continuation sheet Preston. Connecticut Item number 7 Page 2

The entrance on the eastern side and at the main door have a six-light transom; the main entrance has a Federal-style door surround with an extended entablature and narrow pilasters. A large central stone chimney stack with a 14-square-foot base extends to the roof line. Above the roof it is constructed of brick.

A similar pedimented pavilion is found on a more detailed Georgian colonial house built between 1786 and 1800 by Calvin Barstow (Inventory #5; Photograph #5). The doorway here is grander in style with bolder molding and a narrower entablature. Special interior features include an arched ceiling in the south chamber on the second floor, a room used for the meeting hall of the St. James Masonic Lodge. Masonic emblems are stenciled on the border of the floor of both this chamber and the adjacent anteroom. The property is set off by a simple picket fence of wood on a stone retaining wall.

Other houses built in Preston City around the turn of the century include several unadorned colonial farmhouses such as the one built with a double overhang by Thomas Meech (Inventory #10; Photograph #6) on Northwest Corner Road at the eastern boundary of the district. Dry-laid stone walls add to the historic appearance of the site.

By the 1830s most of the remaining existing buildings in the district had been constructed, primarily in the Federal and Greek Revival styles. No two of these are alike, although several show similar architectural characteristics such as a Palladian window and hip roof that are found on the 1830 Reverend Augustus Collins house and the 1828 David Baldwin House (Inventory #13, 26; Photograph #7). A distinctive feature of another transitional Federal/Greek Revival-style house, the Mundator T. Richards House built in 1834, is the exceptional design of the fanlight in the gable peak. It is divided into segments rather than the more conventional radial pattern (Inventory #23; Photograph #8). Heavy modillions are used around the gable pediment and under the eaves, a transitional Greek Revival-style doorway is set off-center in the asymmetrical gable facade. A Greek Revival farmhouse of the ridge-to-street form with a pedimented gable at either end is found on Northwest Corner Road (Inventory #8; Photograph #9). It was built by Aron (sic) B. Gates about 1830. The Baptist Parsonage on Amos Corner Road, also built in this period, displays small attic windows of the type commonly found on the wing of a Greek Revival farmhouse (Inventory #4). It is otherwise plainly constructed in no particular style.

In the latter part of the nineteenth century several vernacular houses were constructed in the district. They are quite typical of the farmhouses built in Connecticut in this period with a gable end facing the road. One is located between Amos Road and the Route 164 bypass; two others are located on either side of Old Shetucket Turnpike (Inventory #18, 14, 15).

The Baptist Church, a focal point of the district, was erected in 1812 (Inventory #20; Photograph #10). In 1832 it was turned to its present orientation to have the gable end face the road (Route 164) and the three-stage steeple and bell tower with a pyramidal roof were added. Elongated outbuildings to the rear (west) of the building may be part of the original horse or carriage sheds which were built in 1867. Similar sheds to the north of the church were demolished in 1984.

 MPS Form 10-900-1
 OMB No. 1024-0018

 United States Department of the Interior
 National Park Service

 National Park Service
 For 10-31-87

 National Register of Historic Places
 For 10-31-87

 Inventory—Nomination Form
 Preston City Historic District

 Preston City Historic District
 7

 Page 3

In addition to the blacksmith's shop built by Morrison Robbins in 1871, now operated as a demonstration museum (Inventory #16; Photograph #11), only one other historic building was constructed in the district in the late nineteenth century, the Preston Library, with its small tower on the south and hipped-roof facade porch (Inventory #24; Photograph #12). This shingle-sided building more resembles a residence of the period of the Queen Anne/Colonial Revival style and presents quite a contrast to the other buildings in the district.

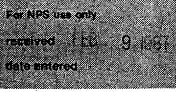
In front of the library is a Civil War monument and Mott Memorial, which marks the site of General Samuel Mott's house, Preston City's Revolutionary War hero (Inventory #25); the memorial is one of two in the district. The other is a Revolutionary War memorial at the intersection of Old Shetucket Road and Route 165 (Inventory #17). The latter is composed of a stone column (said to have been a roller used to compact the snow on the roads in the colonial period) set on old millstone for a base. Another site of interest is the watering trough for horses built by a private citizen in 1918 at the side of the road and donated to the town. Adjacent to the horse trough is the only historic commercial building still standing in the district, the Bennett Store, which operated as a general store for about 40 years (Inventory #21). The present structure was built in 1922 on the foundations of the 1795 James Treat Store, which was destroyed by fire. The store has recently been converted to residential use.

Downer-Doane Memorial Park at the southwest corner of the Shetucket Turnpike and Route 164 completes the district. Named for the owner/builder of the house and store that were destroyed when the bypass of Route 164 was constructed, the park is maintained by the Preston Historical Society.

A complete inventory of the district follows, including a brief descriptions, dates of construction, styles, block/lot numbers, and owners.

United States Department of the Interior National Park Service

National Register of Historic Places Inventory—Nomination Form



Page

Preston City Historic DistrictContinuation sheetPreston, ConnecticutItem number4,7

Inventory of Buildings and Sites with Owners' names and addresses*

- -

Inv.	# Map/Lot	Street	Name/Style/Date	Owner(s)	Address	C/NC
1.	13:21	Amos Road	EPHRAIM JONES HOUSE/ POORHOUSE Colonial, 1733, 1807	Robert & Ann 1	Frank RFD #1	C
2.	13:26	Amos Road	TOWN POUND, ca. 1700	Preston City D Church	Baptist RFD ∦1	С
3.	13:26	Amos Road	Late 19th-d. barn	"	RFD #1	С
4.	13:27	Amos Road	BAPTIST PARSONAGE 19th. c. vernacular	**	RFD #1	С
5.	13:32	Amos Road	CALVIN BARSTOW HOUSE Georgian Colonial 1786/1800	Kerry & Shirl Gentry	ey RFD #1	С
6.	13:34	Amos Road	SYLVESTER BALDWIN/ JAMES TREAT HOUSE Colonial, ca. 1750/18	Frederick and Mahler	Mary RFD #3	C
ба.	(Barn)		with barn, ca. 1900	,		С
7.	13:7	Northwest Corner Road	MOTT and DOWNER HOUSE Colonial, 1765	William & Pita Champagne	ci RFD ∦3	C
8.	13:13	Northwest Corner Road	ARON B. GATES HOUSE Greek Revival, ca.	Dorothy Benne:	t RFD #3	C
8a.	(Barn)		1830 with barn, ca. 1	900		С
9.	13:17	Northwest Corner Road	Modern residence ca. 1955	Alfred & Doris Baton	5 RFD #3	NC
10.	13:21	Northwest Corner Road	THOMAS MEECH HOUSE Colonial/Federal 1795	Richmond & Joa Smith	an RFD #3	C
11.	13:7	Shetucket Road	Gambrel, 1811	Wilmot & Judit Bogue	:h RFD ∦3	C
12.	13:9	Shetucket Road	Modern residence	Edward Carpent	ter 3906 Santa Lanton, OK ເມ	Fe, NC
13.	13:10	Shetucket Road	REV. AUGUSTUS COLLIN HOUSE, Greek Reviva ca. 1830	-		3 C
* All	addresses	Norwich, Conne	cticut 06360 unless o	therwise given.		

4

14.

15.

16.

13:17

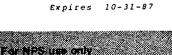
13:22

13:23

14a. (Barn)

United States Department of the Interior **National Park Service**

National Register of Historic Places Inventory—Nomination Form



OMB NO. 1024-0018

Preston City Historic District Continuation sheet Preston, Connecticut Item number 4,7 Page 5 Inventory of Buildings and Sites with Owners' names and addresses (Continued) Shetucket Road 19th-c. domestic С Dwight & Roger RFD #3 with barn, ca. 1890 Robbins. C Shetucket Road DEACON WILLIAM Robert & Liane RFD #3 С LORING HOUSE Giordani 19th-c. domestic, 1874 Shetucket Road MORRISON ROBBINS Albert & Joyce RFD #3 С BLACKSMITH SHOP, 1871 Stefferson Town of Preston RFD #3 NC Revolutionary War Memorial, 1967 E. DOANE HOUSE Diane Fowkes RFD #3 NC 20th-c. domestic, ca. 1930 NC DOWNER-DOANE PARK, Town of Preston RFD #3 after 1967 BAPTIST CHURCH Preston City RFD #3 С Federal, 1812/1832 Baptist Church 21 Mains С BENNETT STORE, 1922 Jean and William Crossing Rd. Vos

17. Shetucket Road 18. 13: 290 Route 164 19. 13:291 Route 164 20. 13:293 Route 164 21. 13:294 Route 164 No. Stonington, CT 22. Route 164 -Watering Trough, 1918 Town of Preston RFD #3 С 23. 13:297 Route 164 MUNDATOR T. RICHARDS William & Sara RFD #1 С HOUSE, Federal/Greek Ouinn С 23a. (Barn) Revival, 1834 with barn, ca. 1900 24. 13:296 Route 164 PRESTON LIBRARY Town of Preston RFD #3 С Queen Anne, 1898 25. 13:296 Route 164 Civil War Monument Town of Preston RFD #3 С and Mott Memorial, 1898 26. 13.300 С Route 164 DAVID BALDWIN HOUSE RFD #3 Dwight & Ann Way Federal, 1828

* As of December 4, 1986, a modern house has been constructed on Lot 13:22 which adds one more non-contributing building to the district.

8. Significance

1400–1499 1500–1599 _X1600–1699 _X1700–1799 _X1800–1899	Areas of Significance—C archeology-prehistoric archeology-historic agriculture X architecture art commerce communications		ng landscape architectur law literature military music	science sculpture social/ humanitarian theater
	-	invention	F	transportation other (specify)
Specific dates	ca. 1700 - 1922	Builder/Architect	Various unknown	

Statement of Significance (in one paragraph)

An exceptionally well-preserved, cohesive entity, the Preston City Historic District contains a very high concentration of historic contributing buildings and sites dating from the late seventeenth to the twentieth centuries which are distinguished by an excellent state of preservation and superior craftsmanship (Criterion C). Of particular significance is the small collection of houses built by prosperous farmers and merchanttraders, which are influenced by the Georgian, Federal, and Greek Revival styles. Established as the center of a rural township in the seventeenth century, Preston City remains the focus of an agricultural community which has been rural for its entire history. The buildings contained within the district include an exceptional range of type and style, all associated with the historical development of the area, including residential, institutional, and commercial buildings dating from about 1730 to 1922 (Criterion A).

History

Soon after the settlement of Norwich in 1659, Norwich proprietors began to clear and cultivate the land east of the Norwich bounds. Preston, which then included the town of Griswold, formally became a township in 1686 when almost 30 families living in the area petitioned the General Court. Two of the earliest remaining historic resources from this period are the Town Pound, a stone wall enclosure which has been maintained on Amos Road at the southern boundary of the district (Inventory #2; Photograph #2), and the earlier section of the Poor Farm built in 1733 by Ephraim Jones across the road (Inventory #1; Photograph #1).

For its first 200 years Preston was an important town in the market region which supplied the port of Norwich on the Thames River. Farm products and cattle grown in Preston were carried to market by wagon along the course of the Shetucket Turnpike (now Route 165) to Norwich for consumption in the town. By 1750 Preston's farm goods were transshipped to East Coast ports. Dairy products, livestock, pork, potatoes, and lumber were traded for sugar, cotton, rum, and molasses from the West Indies through the riverport.

The economy of the Norwich riverport flourished between the Revolutionary War and about 1830. The resultant prosperity was reflected in the architecture of Preston City. Most of the houses built in the Georgian, Federal, and Greek Revival styles in this period were owned by prosperous farmers and merchants, including James Treat, Mundator Richards, and James Baldwin. Both Treat and Richards maintained a store in the district; Treat's advertisements contained references to West and East Indian goods along with European imports. The site of his store is now occupied by the Bennett Store, built in 1922 after the original building burned.

As in many of New England's smaller communities which had an agricultural base, Preston's population declined in the early nineteenth century, then stabilized between 1850 and

United States Department of the Interior National Park Service

National Register of Historic Places Inventory—Nomination Form

Preston City Historic District Continuation sheet Preston, Connecticut Item number

1900. While the farming economy continued to prosper, it never returned to the level achieved in the earlier part of the century. New houses were constructed in the district, however, mostly gable-roofed farmhouses of the vernacular type, commonly found in Connecticut in this period.

8

OMB No. 1024-0018

Expires 10-31-87

2

Page

The Federal and State Land Bank Associations and the Farm Credit Bureau were an important part of Preston's continuing farming economy in the twentieth century. The Grange evolved into the Farmer's Institute, a successful buying cooperative. Poultry raised primarily for eggs, dairy cattle, and lumbering were the principal products. Clifford Bennett's store, a general store supplying farming families with food as well as small farming equipment, is the only historic resource remaining from this period. It also served as Preston's Post Office prior to the rural free delivery system.

Architecture

NPS Form 10-900-a

(3-82)

The Preston City Historic District conveys a distinct sense of time and place with its focus on the early nineteenth century. Although the original layout of the area has been somewhat altered by the construction of the Routes 164 and 165 bypasses, the district remains a rural crossroads. Its resources have been protected. There is very little modern intrusion and limited commercial development. The houses and the associated institutional buildings in the district are well-preserved. The simplest farmhouse to the more elaborate residences of the merchants display exceptional external integrity. This combination of circumstances has allowed Preston City to remain as an important representative example of early nineteenth-century rural Connecticut history.

Although unity and cohesion are achieved by a similarity of materials, form, and some instances of shared architectural characteristics, the Preston City Historic District is distinguished by a rich variety, with many examples of one type, style, or function. An analysis of the district's architectural significance, therefore, must deal with the historic resources on an almost individual basis.

The Ephraim Jones House is a rare survivor from the early eighteenth century in exceptionally good condition (Inventory #1; Photograph #1). So well-preserved, or restored, is this building and its 1807 addition, that without some knowledge of its history, it would be difficult to identify which end of the house was built in 1733, an effect enhanced by the similarity of fenestration and the almost identical, later Federal-style doorways.

Equally well-preserved are the houses built by Mott and Downer and James Treat. Both these pre-Revolutionary houses display all their original exterior features. Artificial siding recently removed from the Mott and Downer House has revealed its apparently original clapboards, a rehabilitation which allows the simple lines of the building to emerge (Inventory #7; Photograph #4). The mere suggestion of a central pavilion is enhanced by the vertical corner boards (on both the house and the pavilion) revealed in the process. Although the pavilion is a relatively common architectural feature in Preston, and more elaborated elsewhere in the district, this example may be the earliest in the area. It is a distinctive feature rarely found in combination with the added lean-to, which gives this house its salt-box form. The Treat House is another example of two distinct builds (1760, 1800) (Inventory #6; Photographs #3, 3a). In this case, the later addition overwhelms and almost hides the original house. The largest of the district's residences, it has a visually prominent position as well. The significance of this house is enhanced by the unusual shape of the flush-board trim on the facade, features displaying a certain naivete, certainly the work of a local carpenter. A more traditional example of local craftsmanship is found at the east end of the district in the three-bay, Thomas Meech House (Inventory #10; Photograph #6). The facade overhang, a particularly late use (1795), is unique to the district.

Immediately across the road from the Treat House is a more sophisticated interpretation of the Mott and Downer House. Built by a merchant, Calvin Barstow, about 1800, it is a fully-realized example of Georgian/Federal style architecture in an exceptional state of preservation, both inside and out (Inventory #5; Photograph #5). Again, it is the only house of its type and style in the district, and clearly the most architecturally distinguished.

The David Baldwin House, also built by a merchant of some means, is the best example of the Federal style in the district (Inventory #26; Photograph #7). A fine example of the period, enhanced by its setting above the road, it has none of the unusual vernacular features that characterize Preston City's architecture. With its Palladian windows and columned portico it resembles many houses built in Connecticut at this time. Another house of conventional style, again one-of-a-kind, is the well-preserved Greek Revival-style Aron B. Gates House (Inventory #8; Photograph #9). It does, however, contribute to the exceptional range of style found in the district.

Of all the commercial and institutional buildings at the heart of the district, the Baptist Church occupies the most prominent position (Inventory #20; Photograph #10). It is visible from almost everywhere in Preston City. The simplicity of form and detail of the 1812 main block make a marked contrast with its elaborated bell tower, clearly identifying the tower as a later addition (1832), mute testimony to the district's continued prosperity at this time. The much later library (1895) and twentieth-century store (1922) across the street to the east, and the blacksmith shop, directly west of the church, complete this grouping. Although the library might be mistaken for a residence, the rest of these buildings are functionally explicit, architectural examples of each type. Even though the store, the last building to be constructed in the district, has been converted to a residence, the conversion has been accomplished without compromising its straightforward function and form.

Of the two commemorative memorials in the district, only one makes a significant contribution to the district, the Civil War Monument and Mott Memorial built in 1898. Both the Revolutionary War Memorial and the Downer-Doane Park nearby are of recent vintage (1967) and do not meet National Register criteria for the quality of design or symbolic value.

9. Major Bibliographical References

See continuation sheet.

					-		
<u>10. Ge</u>	ographi	cal Data	·····				
-	inated property _					1.2	. 000
Quadrangle nan					Quadranç	the scale $\frac{1:2}{2}$	+,000
UT M References	See conti	nuation sheet.					
A L L L L Zone East		L L L		e Easting		Northing	<u> </u>
			н				
Verbal bounda	ry description	and justification					
See continu	ation sheet.						
List all states	and counties fo	or properties overl	apping state o	r county bo	undaries	N.A.	
state		code	county			code	
state		code	county			code	
11. For	m Prep	ared By				· · ·	
name/title	Jan Cunning	ham , National	Register Con			by John He 1 Register	rzan, Coordinat
organization	Cunningham	Associates		date 6/3	/86		
street & number	98 Washingt	on Street		telephone	(203)	347 4072	
city or town	Middletown			state	Conne	ecticut	
12. Sta	ite Histo	oric Prese	ervatior	n Offic	er C	ertific	ation
The evaluated sig	gnificance of this	property within the s	state is:		······		
	national	X_state	local		4		
665), I hereby nor according to the	minate this prope criteria and proce	reservation Officer for rty for inclusion in the edures set forth by the	e National Regis	ter and certif			
State Historic Pre	eservation Officer	signature	m m	pm			
litle Director,	, Connecticut	Historical Cor	mission		date	January 20	, 1987
For NPS use of	-		Antional Dacia	-	-	· :	
i nereby če	inty that this prop	erty is included in th	e National Regis	ler			•
Kooper of Al-	National David				date		
reeper of the	National Registe	r			-	· ·	
Attest:					date		

ىدە ئىمىرىدىكە ئەيغىڭىدەك 10 قىر قاردىسىرىد. بۇيد بەر م

s an e

--

.

Chief of Registration

NPS Form 10-900-a (3-82)

United States Department of the Interior **National Park Service**

National Register of Historic Places Inventory-Nomination Form

Preston City Historic District Preston, Connecticut

9 **Continuation sheet** Item number

Major Bibliographical References:

Atlas of New London County, Connecticut. comp. F.W. Beers, A.D. Ellis and G.G. Soule.

Preston Aerial Survey, Map 13. Tax Assessor's Office, Preston, Connecticut.

Hall, Marion W. Preston: Early Homes and Families. Norwich: Franklin Press, 1983.

Historic American Buildings Survey Inventory, 1967.

Preston in Review. Preston Historical Society. edu Marion W. Hall, Norwich: Franklin Press, 1971.

Preston Land Records.

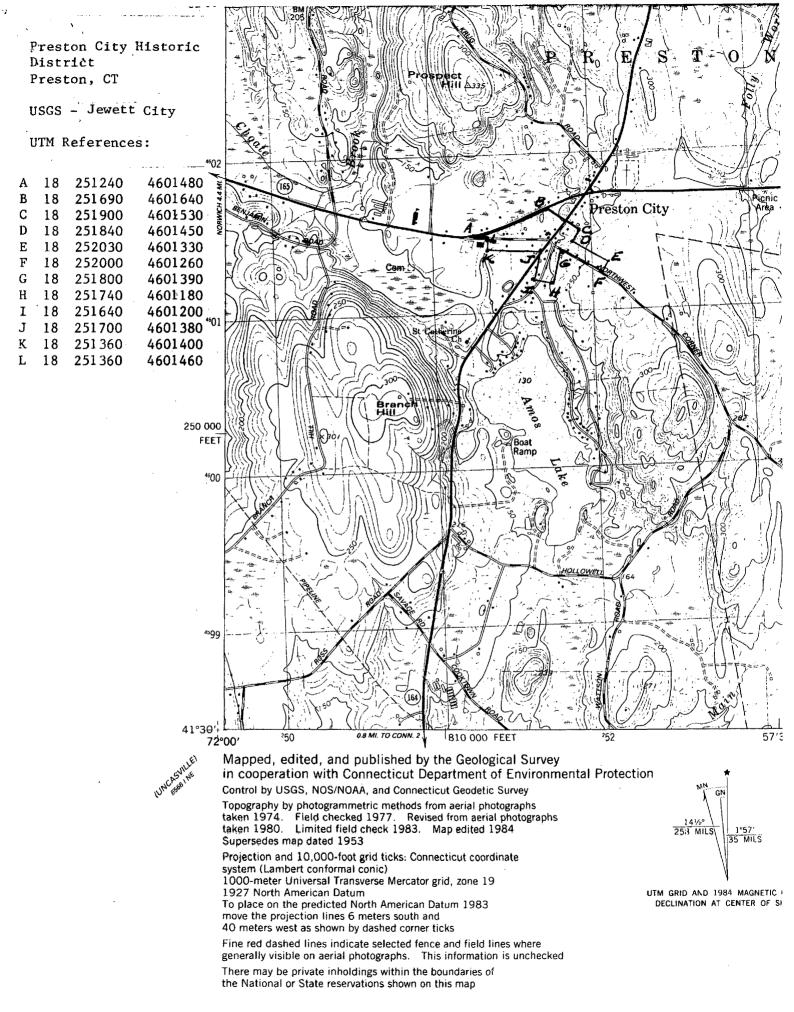
Preston Tax Assessors Records.

OMB No. 1024-0018 Expires 10-31-87



Page

1



United States Department of the Interior National Park Service

National Register of Historic Places Continuation Sheet

Preston City Historic District, Preston, Connecticut

Section number <u>10</u> Page <u>1</u>

Verbal Boundary Description and Justification

The boundaries of the Preston City Historic District were drawn to encompass the maximum number of historic resources that were associated with the development of this rural center between ca. 1700 to 1922. Isolated from modern development by the construction of the bypasses of State Routes 164 and 165 on the north and part of the west side, the district is also bounded by these highways, with the exception of a portion of Route 164 that follows th path of the former Amos Road through the village center from south to north. On the east si of the district, the boundaries were established on Northwest Corner Road by the inclusion o the last contiguous historic property, Beyond this point is another historic property, approximately 1000 yards to the east on the same side of the road, but it is not visible from the district. The southern boundary on Amos Road was established at the Poorhouse and Town Pound because of modern residential construction below this point. The northern terminus was established to exclude modern residential and commerical development above the district, beyond the David Baldwin House on the east side. Because the district was historically a rural area with large lots containing outbuildings and open land, all the historic propertie are included in their entirety as described below.

Description: All lots cited here: are located on Tax Assessor's Map-13 in the Tax Assessor' Office of the Preston Town Hall. Beginning at a point at the intersection of Route 165 and Old Shetucket Road, the district boundary extends to the northeast along Route 165, also the northern property lines of Lots 7, 9, and 23, before turning to the southeast to run along the northern boundary of Lot 297 to Route 164. Here the boundary crosses said route to continue along the the northern property line of Lots 300 and 13. At the northeast corner of Lot 13, the boundary returns to the south along the eastern property line of said lot to meet the northern (rear) property line of Lot 21, extends around said lot and returns to Northwest Corner Road, before returning to the west along said road to a point opposite the eastern property line of Lot 32. At which point, the boundary crosses the road and runs along the the rear (eastern) property lines of Lots 32, and 26, before turning to the west and extending to Amos Road along the southern property line of Lot 26. Here the boundary crosses said road to encompass Lot 21 in its entirety, before returning to the east side of said road and running in a northerly direction up the east side of said road to a point opposite the southern property line of Lot 27, and extends in a westerly direction along said lot line, crosses Route 164 and turns to run in a southwesterly direction along said highway to the southeast corner of Lot 22. Here the boundary follows the rear property lines of said lot and Lot 10. At the southwest corner of Lot 10, the boundary turns agin to the northwest and runs along the western property line of said lot before crossing Old Shetucket Road to th first point.

UTM References:

Α	18 251240	4601480	G	18	251800	4601390
В	18 251690	4601640	Н	18	251740	4601180
С	18 251900	4601530	I	18	251640	4601200
D	18 251840	4601450	J	18	251700	4601380
E	18 252030	4601330	К	18.	251360	4601400
F	18 252000	4601260	L	18	251360	4601460