

UNITED STATES DEPARTMENT OF THE INTERIOR NATIONAL PARK SERVICE

NATIONAL REGISTER OF HISTORIC PLACES PROPERTY PHOTOGRAPH FORM

FOR NPS USE ON	LY
RECEIVED FEB 1	2 1975
DATE ENTERED	FEB 2 0 1975

SEE INSTRUCTIONS IN HOW TO COMPLETE NATIONAL REGISTER FORMS TYPE ALL ENTRIES -- IENCLOSE WITH PHOTOGRAPH

1 NAME

HISTORIC

Marktown Historic District

AND/OR COMMON

2 LOCATION				
CITY. TOWN East Chicago	VICINITY OF	Lake	STATE Indiana	
3 PHOTO REFERENCE		e vito	Ind rana	
PHOTO CREDIT TOM Hocker		DATE OF PHOTO	1974	

NEGATIVE FILED AT

IDENTIFICATION

DESCRIBE VIEW, DIRECTION, ETC. IF DISTRICT, GIVE BUILDING NAME & STREET

single house on north corner of Riley Road and Pine Avenue

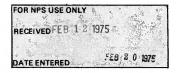
PHOTO NO.

10/11



> UNITED STATES DEPARTMENT OF THE INTERIOR NATIONAL PARK SERVICE

NATIONAL REGISTER OF HISTORIC PLACES PROPERTY PHOTOGRAPH FORM



SEE INSTRUCTIONS IN HOW TO COMPLETE NATIONAL REGISTER FORMS TYPE ALL ENTRIES -- IENCLOSE WITH PHOTOGRAPH

1 NAME				
HISTORIC				
Marktown Historic District			·	
AND/OR COMMON				
2 LOCATION			۰.	
CITY, TOWN	VICINITY OF	COUNTY	STATE	
_East_Chicago		Lake	Indiana	
3 PHOTO REFERENCE				
PHOTO CREDIT TOM Hocker		DATE OF PHOTO	1974	
NEGATIVE FILED AT				

IDENTIFICATION

DESCRIBE VIEW, DIRECTION, ETC. IF DISTRICT, GIVE BUILDING NAME & STREET

PHOTO NO.

four-plex on west corner of Grove Street and Pine

20/11



> UNITED STATES DEPARTMENT OF THE INTERIOR NATIONAL PARK SERVICE

NATIONAL REGISTER OF HISTORIC PLACES PROPERTY PHOTOGRAPH FORM

	S USE ONLY		
RECEIV	EDFEB 12	1975	
10 Standard			
	NTERED	FEB 2 0 1	75

SEE INSTRUCTIONS IN HOW TO COMPLETE NATIONAL REGISTER FORMS TYPE ALL ENTRIES -- IENCLOSE WITH PHOTOGRAPH

1 NAME

HISTORIC

Marktown Historic District

AND/OR COMMON

2 LOCATION		a	
city.town East Chicago	VICINITY OF	COUNTY	STATE Indiana
3 PHOTO REFERENCE			
PHOTO CREDIT TOM Hocker		DATE OF PHOTO	974/2
NEGATIVE FILED AT			

IDENTIFICATION

DESCRIBE VIEW, DIRECTION, ETC. IF DISTRICT, GIVE BUILDING NAME & STREET

PHOTO NO.

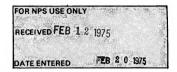
school and community center on Spruce Street, looking SE

3 0/ 1



> UNITED STATES DEPARTMENT OF THE INTERIOR NATIONAL PARK SERVICE

NATIONAL REGISTER OF HISTORIC PLACES PROPERTY PHOTOGRAPH FORM



SEE INSTRUCTIONS IN HOW TO COMPLETE NATIONAL REGISTER FORMS TYPE ALL ENTRIES -- ENCLOSE WITH PHOTOGRAPH

HISTORIC

Marktown Historic District

AND/OR COMMON

LOCATION			
CITY, TOWN	VICINITY OF	COUNTY	STATE
East Chicago		Lake	Indiana
3 PHOTO REFERENCE PHOTO CREDIT TOM Hocker		DATE OF PHOTO	1974
NEGATIVE FILED AT			
4 IDENTIFICATION			

DESCRIBE VIEW, DIRECTION, ETC. IF DISTRICT. GIVE BUILDING NAME & STREET

PHOTO NO.

duplex on west corner of Oak and Grove

4 4 11



Looking SW on Grave St Mark town 1972

NPS Number 2/20/75 Title: marktown Thetoni Destru Lake County, Inden Loc. Looking Sa on Stor

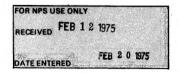
5411





> UNITED STATES DEPARTMENT OF THE INTERIOR NATIONAL PARK SERVICE

NATIONAL REGISTER OF HISTORIC PLACES PROPERTY PHOTOGRAPH FORM



6 m/11

SEE INSTRUCTIONS IN HOW TO COMPLETE NATIONAL REGISTER FORMS TYPE ALL ENTRIES -- IENCLOSE WITH PHOTOGRAPH

<u>ktown Historic District</u> ND/OR COMMON			
LOCATION			
CITY, TOWN	VICINITY OF	COUNTY	STATE
ast Chicago		Lake	Indiana
PHOTO REFERENCE			
PHOTO CREDIT TOM HOCKEr		DATE OF PHOTO	19742
NEGATIVE FILED AT			

duplex on NW side of Oak between Park and Grove Street



UNITED STATES DEPARTMENT OF THE INTERIOR

NATIONAL REGISTER OF HISTORIC PLACES PROPERTY PHOTOGRAPH FORM

FOR	NPS US	SE ONL	Y	1999 A.	Superior of	
RECI	IVEBE	B 1 2	1975			
DAT	EENTER	RED	PEL	3 2 0	1975	

SEE INSTRUCTIONS IN HOW TO COMPLETE NATIONAL REGISTER FORMS TYPE ALL ENTRIES -- IENCLOSE WITH PHOTOGRAPH_____

1	N	A)	M	H
---	---	----	---	---

HISTORIC

Marktown Historic District

AND/OR COMMON

2 LOCATION			
CITY, TOWN	VICINITY OF	COUNTY	STATE
_East Chicago		Lake	Indiana
3 PHOTO REFERENCE PHOTO CREDIT Tom Hocker		DATE OF PHOTO	1974

IDENTIFICATION

DESCRIBE VIEW, DIRECTION, ETC. IF DISTRICT, GIVE BUILDING NAME & STREET

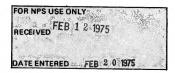
PHOTO NO.

general view from Oak towards the park



> UNITED STATES DEPARTMENT OF THE INTERIOR NATIONAL PARK SERVICE

NATIONAL REGISTER OF HISTORIC PLACES PROPERTY PHOTOGRAPH FORM



SEE INSTRUCTIONS IN HOW TO COMPLETE NATIONAL REGISTER FORMS TYPE ALL ENTRIES -- JENCLOSE WITH PHOTOGRAPH

1 NAMI	
--------	--

HISTORIC

Marktown Historic District -

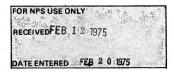
AND/OR COMMON

	darely -				
2 LOCATION	 Notes that specifier a public 	1000			
city.town East Chicago		соинту Lake	state Indiana		
3 PHOTO REFERENCE					
PHOTO CREDIT DeLeuw Cather & A	ssociates	DATE OF PHOTO	1972		
NEGATIVE FILED AT					
Planning Department - East	Chicago, Indiana				
4 IDENTIFICATION					
DESCRIBE VIEW, DIRECTION, ETC. IF DISTRICT,	DESCRIBE VIEW, DIRECTION, ETC. IF DISTRICT, GIVE BUILDING NAME & STREET		- РНОТО NO.		
Superintendents' Houses on H	croad Street				



> UNÍTED STATES DEPARTMENT OF THE INTERIOR NATIONAL PARK SERVICE

NATIONAL REGISTER OF HISTORIC PLACES PROPERTY PHOTOGRAPH FORM



SEE INSTRUCTIONS IN HOW TO COMPLETE NATIONAL REGISTER FORMS TYPE ALL ENTRIES -- ENCLOSE WITH PHOTOGRAPH

NAME

HISTORIC

Marktown Historic District

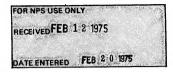
AND/OR COMMON

_	LOCATION CITY, TOWN	VICINITY OF	COUNTY	STATE
	East Chicago		Lake	Indiana
	PHOTO REFERENCE			
1	PHOTO CREDIT DeLeuw Cather & Associates		DATE OF PHOTO 1972	
	NEGATIVE FILED AT			
	Planning Department - East	Chicago, Indiana		
and the second second	IDENTIFICATION			
	DESCRIBE VIEW, DIRECTION, ETC. IF DISTRICT,	GIVE BUILDING NAME & STREET		PHOTO NO.
	Public garage			9.7.0
	abile guluge			5 411



UNITED STATES DEPARTMENT OF THE INTERIOR NATIONAL PARK SERVICE

NATIONAL REGISTER OF HISTORIC PLACES PROPERTY PHOTOGRAPH FORM



10 4/1

SEE INSTRUCTIONS IN HOW TO COMPLETE NATIONAL REGISTER FORMS TYPE ALL ENTRIES -- IENCLOSE WITH PHOTOGRAPH

1	NAME			i	
	HISTORIC Marktown Historic District AND/OR COMMON				
2	LOCATION		-		
	CITY, TOWN	VICINITY OF	COUNTY	STATE	
	East Chicago		Lake	Indiana	
3	3 PHOTO REFERENCE PHOTO CREDIT DeLeuw Cather & Associates		DATE OF PHOTO 1972		
	NEGATIVE FILED AT Planning Department - Fas	t Chicago, Indiana			
4	IDENTIFICATION DESCRIBE VIEW, DIRECTION, ETC. IF DISTRIC			PHOTO NO.	

Grocery Barber Shop, and Drugstore at Broad and Dickey Road