orm No.	10-300	(Rev. 10-74)	ť	P	1
	UNIT	<b>ED STATES</b>	DEPARTMEN	т	)

# H0509728

UNITED STATES DEPARTMENT OF THE INTERIOR NATIONAL PARK SERVICE

## NATIONAL REGISTER OF HISTORIC PLACES INVENTORY -- NOMINATION FORM

OFF INOT DUOTIONIO IN LIQUUTO COM

 *******			
 1.1.1.1	383 X Y .		DNLY
 • • • • • • • •	-1989 SS & -3.	*******	1

RECEIVED

DATE ENTERED

DEC 5 1977

D.C.; Maryland

NAME				
HISTORIC				
	lgates on Cat Cree	k		
AND/OR COMMON	- <u>-</u>			
LOCATION	<b>N</b>	AN TO STATE		
STREET & NUMBER	E of a skrill		of the Patuxer	nt River
south side	of Sandgates Roa	d, 1/2 mile west		
CITY, TOWN			CONGRESSIONAL DISTR	RICT
Oakv	ville X	VICINITY OF	<u> </u>	CODE
	land	024	St. Mary's	037
CLASSIFIC				
CATEGORY	OWNERSHIP	STATUS	PRES	ENTUSE
DISTRICT	PUBLIC	X_OCCUPIED	AGRICULTURE	MUSEUM
XBUILDING(S)		UNOCCUPIED	COMMERCIAL	PARK
STRUCTURE	ВОТН	WORK IN PROGRESS	EDUCATIONAL	X_PRIVATE RESIDEN
SITE	PUBLIC ACQUISITION	ACCESSIBLE	ENTERTAINMENT	RELIGIOUS
OBJECT	IN PROCESS	YES: RESTRICTED	GOVERNMENT	SCIENTIFIC
	BEING CONSIDERED	YES: UNRESTRICTED	INDUSTRIAL MILITARY	
OWNER OI	FPROPERTY			
NAME				
W. D	Darwyn Moore			
W. D. STREET & NUMBER				
W. D. STREET & NUMBER Sand	Darwyn Moore Igates Road		CTATE	
W. D STREET & NUMBER Sand CITY, TOWN	lgates Road		STATE Maryland	1
W. D STREET & NUMBER Sand CITY, TOWN Oaky	lgates Road		state Maryland	1
W. D STREET & NUMBER Sand CITY. TOWN Oaky LOCATION	lgates Road			1
W. D STREET & NUMBER Sand CITY, TOWN Oaky LOCATION COURTHOUSE.	lgates Road Ville, _X NOF LEGAL DESCI	RIPTION		1
W. D STREET & NUMBER Sand CITY, TOWN Oaky LOCATION COURTHOUSE, REGISTRY OF DEEDS,	lgates Road Ville, _X NOF LEGAL DESCI			1
W. D STREET & NUMBER Sand CITY, TOWN Oaky LOCATION COURTHOUSE.	lgates Road Ville, _X N OF LEGAL DESCI ETC. St. Mary's Co	RIPTION unty Courthouse		1
W. D STREET & NUMBER Sand CITY, TOWN Oaky LOCATION COURTHOUSE. REGISTRY OF DEEDS, STREET & NUMBER	lgates Road Ville, _X NOF LEGAL DESCI	RIPTION unty Courthouse		1
W. D STREET & NUMBER Sand CITY, TOWN Oaky LOCATION COURTHOUSE. REGISTRY OF DEEDS,	lgates Road Ville, _X N OF LEGAL DESCI ETC. St. Mary's Co	RIPTION unty Courthouse	Maryland	1
W. D STREET & NUMBER Sand CITY, TOWN Oaky LOCATION COURTHOUSE. REGISTRY OF DEEDS, STREET & NUMBER CITY, TOWN	lgates Road Ville, _X N OF LEGAL DESCI ETC. St. Mary's Co Courthouse La Leonardtown,	RIPTION unty Courthouse ne	Maryland	1
W. D STREET & NUMBER Sand CITY, TOWN Oaky LOCATION COURTHOUSE. REGISTRY OF DEEDS, STREET & NUMBER CITY, TOWN REPRESEN	lgates Road <u>ville, _x</u> N OF LEGAL DESCI ETC. St. Mary's Co Courthouse La	RIPTION unty Courthouse ne	Maryland	1
W. D STREET & NUMBER Sand CITY, TOWN Oaky LOCATION COURTHOUSE. REGISTRY OF DEEDS, STREET & NUMBER CITY, TOWN REPRESEN TITLE	Igates Road <u>ville, _x</u> <b>N OF LEGAL DESCI</b> ETC. St. Mary's Co Courthouse La Leonardtown, <b>TATION IN EXIST</b>	RIPTION unty Courthouse ne TING SURVEYS	Maryland	1
W. D STREET & NUMBER Sand CITY, TOWN Oaky LOCATION COURTHOUSE. REGISTRY OF DEEDS, STREET & NUMBER CITY, TOWN REPRESEN TITLE Hist DATE	Igates Road <u>ville, _x</u> <b>N OF LEGAL DESCI</b> ETC. St. Mary's Co Courthouse La Leonardtown, <b>TATION IN EXIST</b> coric American Bui	RIPTION unty Courthouse ne TING SURVEYS ldings Survey	Maryland STATE Maryland	
W. D STREET & NUMBER Sand CITY, TOWN Oaky LOCATION COURTHOUSE. REGISTRY OF DEEDS, STREET & NUMBER CITY, TOWN REPRESEN TITLE Hist DATE 1975	Igates Road <u>ville, _x</u> <b>NOF LEGAL DESCI</b> ETC. St. Mary's Co Courthouse La Leonardtown, <b>TATION IN EXIST</b> coric American Bui	RIPTION unty Courthouse ne TING SURVEYS ldings Survey	Maryland	
W. D STREET & NUMBER Sand CITY, TOWN Oaky LOCATION COURTHOUSE. REGISTRY OF DEEDS, STREET & NUMBER CITY, TOWN REPRESEN TITLE Hist DATE 1975 DEPOSITORY FOR	Igates Road <u>ville, _x</u> <b>NOF LEGAL DESCI</b> ETC. St. Mary's Co Courthouse La Leonardtown, <b>TATION IN EXIST</b> Coric American Bui	RIPTION unty Courthouse ne TING SURVEYS ldings Survey Xfederal	Maryland STATE Maryland	
W. D STREET & NUMBER Sand CITY, TOWN Oaky LOCATION COURTHOUSE. REGISTRY OF DEEDS, STREET & NUMBER CITY, TOWN REPRESEN TITLE Hist DATE 1975 DEPOSITORY FOR	Igates Road <u>ville, _x</u> <b>NOF LEGAL DESCI</b> ETC. St. Mary's Co Courthouse La Leonardtown, <b>TATION IN EXIST</b> coric American Bui	RIPTION unty Courthouse ne TING SURVEYS ldings Survey Xfederal	Maryland STATE Maryland	

Washington; St. Mary's City

## 7 DESCRIPTION

CONDITION		CHECK ONE	CHECK ONE	
X_EXCELLENT GOOD FAIR	DETERIORATED RUINS UNEXPOSED	UNALTERED XALTERED	X_ORIGINAL MOVED	SITE DATE

DESCRIBE THE PRESENT AND ORIGINAL (IF KNOWN) PHYSICAL APPEARANCE

"Sandgates on Cat Creek" is located on the southeast side of Sandgates Road 21/2 miles east of Maryland Route 235 and 1/2 mile west of the Patuxent River.

The house is a 1 1/2-story, three-bay frame structure with brick ends built in the mid-18th century (circa 1740-1780). A kitchen-hyphen combination of similar proportions was added in 1964. The original front of the house faces northwest toward the Patuxent, although the view is blocked by trees. The driveway entrance is at the southwest elevation.

Both sides have an eight-panel door in the center bay flanked by windows with 9/6 light double-hung sash. Wooden steps lead up both entrances. The sides are covered with weatherboard, painted white, and have boxed cornices at the corners. The structure sits on a foundation of Flemish bond brick.

The brick end walls are also laid in Flemish bond. Each has a double exterior chimney with a one-story, brick-roofed pent. The chimney stacks are detached above the first story level. The northwest elevation has one 9/6 light window with a flat arch to the north of the chimney, and a 4/4 sash window immediately to the outside of each chimney stack.

The gable roof is covered with shingles. It has three gable-roofed dormers with 4/4 light sash on the northeast elevation, and no dormers on the southwest elevation.

The north half of the chimney on the southeast elevation is covered on the first floor by the hyphen of the 1964 addition. The kitchen of the addition is perpendicular to the house, and has a single exterior chimney on the southwest end, two dormers on the southeast and one dormer on the northeast. In construction of the wing, the brick foundations of an outbuilding, probably a kitchen, were uncovered to the south of the house.

The ground floor has a hall, parlor and back rooms plan, with entry into the slightly larger hall on the northeast and a small stair hall on the southwest. On either side of the stair hall is a small room; the one in the south corner opens into the parlor but not into the stair hall, while the one in the west opens into the stair hall but not into the larger front room. There are doorways between the hall and parlor, the hall and stair hall and the parlor and the wing. The latter appears to originally have been a door to the exterior. The pent closets open into the hall and parlor.

The hall and parlor are both paneled across their end walls. The paneling is identical except that the hall fireplace is flanked by a pair of fluted pilasters. Included in the paneling are a cornice, chair rail,

## 8 SIGNIFICANCE

PERIOD	AREAS OF SIGNIFICANCE CHECK AND JUSTIFY BELOW				
PREHISTORIC	ARCHEOLOGY-PREHISTORIC	COMMUNITY PLANNING	LANDSCAPE ARCHITECTURE	RELIGION	
1400-1499	ARCHEOLOGY-HISTORIC	CONSERVATION	LAW	SCIENCE	
1500-1599	AGRICULTURE	ECONOMICS	LITERATURE	SCULPTURE	
1600-1699	_XRCHITECTURE	EDUCATION	MILITARY	SOCIAL/HUMANITARIAN	
<b>X_</b> 1700-1799	ART	ENGINEERING	MUSIC	THEATER	
X_1800-1899	COMMERCE	EXPLORATION/SETTLEMENT	PHILOSOPHY	TRANSPORTATION	
1900-	COMMUNICATIONS	INDUSTRY INVENTION	POLITICS/GOVERNMENT	X_OTHER(SPECIFY) Civi War HIstory	
SPECIFIC DAT	ES	BUILDER/ARCH	HITECT		

#### STATEMENT OF SIGNIFICANCE

Sandgates displays all of the regional characteristics of Southern Marylan according to Dr. Cary Carson, formerly of the St. Mary's City Commission. In his description of this mid-18th century house these characteristics are enumerated:

> checkerboard Flemish-bond brick gables, each supporting a pair of pented chimneys; weatherboard sidewalls, one story high by three bays wide; a classic hall, parlor and back rooms plan downstairs with four chambers similarly laid out in the attic. Hall and parlor are fully and identically paneled across the end walls, saving the one difference that a pair of simple, fluted pilasters flank the fireplace opening in the hall. The small back room in the northwest corner is entered from the stair hall as usual, but not the southwest room. Instead it opens directly off the parlor, suggesting a functional relationship between those two rooms.... (Carson, see #9, entry 1.)

Sandgates has been said to be perhaps one of the best and most authentic restorations in Southern Maryland. Major rooms are fully paneled on fireplace walls and have dado paneling or chair rails and cornices on remaining walls. The stair hall is a major architectural feature, the stairs rising in a broken flight and ending over the door to the great room. All rooms on the second floor are partitioned with 17th Century verticle panel ing, salvaged from an earlier house and incorporated here at the time of construction. All interior woodwork is original except for the overmantel which was reproduced to match it and several doors. Much of the hardware is also original; the remainder is of the period or reproduced to order. The furnishings are primarily Queen Ann and Chippendale, heirlooms supplemented by pieces made to order in the style of the period.

Sandgates was built between 1740 and 1780. The earliest description of the house is in the 1798 Federal Tax Assessment for St. Mary's County, Lower Resurrection Hundred. Owned by John Smith (Sr.) it was described as a dwelling house  $32 \times 34$ , ends of brick, sides of wood, five windows  $2 \frac{1}{3} \times 4$ , six windows  $1 \frac{2}{3} \times 3 \frac{2}{3}$ , three outhouses  $16 \times 40$ ,  $16 \times 16$ ,

### **9 MAJOR BIBLIOGRAPHICAL REFERENCES**

Research File-Architecture Work Sheets SM-99, St. Mary's City Commission, St. Mary's City, Maryland. Cary Carson, Architectural Historian Margaret King (Meyers) Fresco, "The Forrest Papers" Chronicles of St. Mary's. Vol. 16 No. 12, Dec. 1968.

See Continuation Sheet #4

### **10 GEOGRAPHICAL DATA**

ACREAGE OF NOMINATED PROPERTY 5.49

UTM REFERENCES

A 1 8 3 59 0 20 42 52 34 0	

VERBAL BOUNDARY DESCRIPTION

LIST ALL STATES AND	COUNTIES FOR PROPER	TIES OVERLAPPIN	NG STATE OR COUNTY BOUNDARIES
STATE	CODE	COUNTY	CODE
STATE	CODE	COUNTY	CODE
FORM PREPARED	BY		njm
John K. Bruton	, Research Ana	lyst	
ORGANIZATION		-	DATE
St. Mary's Cou; STREET & NUMBER	<u>nty Committee,</u>	Maryland H	<u>Iistorical Trust 6/30/76</u> TELEPHONE
c/o Dayid Robe	rts (Chmn.) 109	9 Lakeland	Drive (301) 373-5251 STATE
Hollywood,			Maryland 20636
NATIONAL	STA	TE X	LOCAL
•	inclusion in the National the National Park Service		Preservation Act of 1966 (Public Law 89-665), I fy that it has been evaluated according to the
TITLE		SHPO	DATE
R NPS USE ONLY I HEREBY CERTIFY THAT THIS		DIN THE NATIONA	AL REGISTER DATE WILLS
TEST William	vourel	TESERVATION	ATE NOU 8, 1978
-KEEPER OF THE NATIONAL RE	GIGTER		,

#### NATIONAL REGISTER OF HISTORIC PLACES INVENTORY -- NOMINATION FORM



Sandgates on Cat Creek St. Mary's County, CONTINUATION SHEET Maryland ITEM NUMBER 7 PAGE 1

#### DESCRIPTION (continued)


cupboard and raised panels. The mantels in the back rooms were missing when Sandgates was acquired by the Moores. The northwest room now contains a comparable mantel from Long Lane Farm, St. Mary's County, and the southwest room an excellent copy.

The stair has turned balusters, a molded rail of walnut, molded treads and simple brackets on the step ends. It ascends along the feather-edge plank partition between the northwest room and the stair hall.

The second floor or attic was divided into four unheated rooms with a large closet until the Moores' ownership. The south room now contains a full bath, and the closet is a "powder room." The partitions are of vertical sheathing similar to the plank wall on the first floor.

All of these exhibit signs of early paint, dark red in the south chamber, blue in **th**e hall chamber, olive green in the small northwest room and on the first floor partition, and black along the base of the wall on the landing.

#### NATIONAL REGISTER OF HISTORIC PLACES INVENTORY -- NOMINATION FORM



Sandgates on Cat Creek St. Mary's County, CONTINUATION SHEET Maryland ITEM NUMBER 8 PAGE 2

STATEMENT OF SIGNIFICANCE (continued)

and  $12 \times 12$ .

Sandgates was held by the Smith family until 1812 when Zachariah Forrest is listed as owner on the Assessment List.

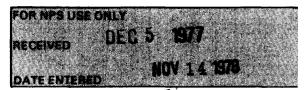
Zachariah Forrest (1742-1817) was one of the first Judges appointed in St. Mary's County. One of the earliest families in Virginia, the Forrests emmigrated to Maryland before 1650. Zachariah's brother, Uriah Forrest, was Brigader-General of the Maryland Line and Aide to General George Washington at Germantown, Pennsylvania. When Zachariah died in 1817 he left Sandgates to his son James.

James Forrest (1781-1826) was commissioned a captain and Commander of the Troop of Horse called the Leonardtown Cavalry on May 8, 1812. At this time the British had two to three thousand troops at Point Lookout, possessed St. Georges Island and were blockading the Patuxent, Wicomico and Potomac Rivers as well as the Chesapeake Bay. After the war of 1812, James was elevated to Brigader-General, Commander 4th Regimental Cavalry District of Maryland. In 1820 he was elected Presidential Elector for the ninth Presidential election, and in 1823 he was appointed to the Maryland Committee. James Forrest was Registrar of Wills for St. Mary's County from 1812 until his death in 1826. Sandgates was left to his son, Joseph Forrest.

A staunch supporter of states' rights and a slaveowner, Joseph Forrest (1821-1889) was commissioned a captain in the Confederate Army and recruited his own regiment composed mainly of fellow St. Mary's Countians. (St. Mary's County, like the rest of Maryland, was nominally part of the north. It was only due to the presence of Federal Troops and the arrest of the Maryland Legislature that Maryland did not secede from the Union.) Fearing for his life and his family's safety, Forrest fled to Texas by ship with his entire household. He abandoned Sandgates and his wife's land at Coles Creek, all totaling more than 1000 acres.

In November 1864 General Lew Wallace ordered the seizure of Forrest's lands. General Wallace was the creator of the "Freedmen's Bureau." The purpose of the Bureau was to protect former slaves and provide living quarters and a livelihood where possible. In order to meet these goals, Wallace was empowered to take any abandoned lands and turn them into farms for the freed slaves. These plantations were called "Government Farms." The only properites abandoned and seized in all of Maryland were in St. Mary's County. They were The Plains, owned by Col. John H. Sothron, and Sandgates and Cole's Creek, owned by Captain Forrest.

#### NATIONAL REGISTER OF HISTORIC PLACES INVENTORY -- NOMINATION FORM



Sandgates on Cat Creek St. Mary's County, CONTINUATION SHEET Maryland ITEM NUMBER 8 PAGE 3

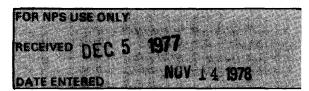
STATEMENT OF SIGNIFICANCE (continued)

These plantations were administered by a Lt. O'Brien who took the land and made them into working farms. At Sandgates he rebuilt the wharf, erected a stable and re-opened the mill. By the time the lands were returned to Forrest there were 200 acres under cultivation.

Forrest returned to Maryland in 1865 with his family after having served honorably for the Confederacy. He was fully pardoned by the summer, and in August 1865 President Johnson ordered all confiscated property returned to the original owners. Forrest received Sandgates in March 1866 after petitioning the government several times.

In 1878 Forrest lost Sandgates when the court ordered the land into trusteeship to be sold for the payment of debts. The property changed hands a number of times until 1961 when it was purchased by its present owners. Sandgates, then almost total disrepair, was completely restored, and a wing was added.

### NATIONAL REGISTER OF HISTORIC PLACES INVENTORY -- NOMINATION FORM



Sandgates on Cat Creek St. Mary's County, CONTINUATION SHEET Maryland ITEM NUMBER 9 PAGE 4

MAJOR BIBLIOGRAPHICAL REFERENCES

Land Records Office, St. Mary's County Courthouse, Leonardtown, Maryland

"Sandgates on Cat Creek" <u>Maryland House and Garden Pilgramage 1976</u>, The Federated Garden Clubs of Maryland, 600 West Chesapeake Ave., Baltimore, Maryland.

Registry of Wills Office, St. Mary's County Courthouse, Leonardtown, Maryland

Tax Records Office, St. Mary's County Courthouse, Leonardtown, Maryland

Tax Records, St. Mary's County, Hall of Records, Annapolis, Maryland