Form 10-300 (July 1969)

UNITED STATES DEPARTMENT OF THE INTERIOR NATIONAL PARK SERVICE

NATIONAL REGISTER OF HISTORIC PLACES MARTIONAL HISTORENTORY - NOMINATION FORM

Rhode Island	
Newport	
FOR NPS USE ONL	Y
ENTRY NUMBER	DATE

	LANDMARKS), (Type all entrie	s - complete a	nnlianhl	o goatio	nc)	ENTRY NUMB	ER	DATE
Sector		s – Compiete a	ррисаві	e section	ns)			
•	NAME COMMON:							V 134
	Vernon Hou	ıse						
	AND/OR HISTORIC:							
	Vernon Hou	ıse						
	LOCATION							
-	STREET AND NUMBER:		<u> 18. jp 488 N.zev</u>	<u> estito (n (n. 1912).</u>		<u> 190 ku ni 1969 Niloboga (1996).</u>		
	46 Clarke	Street						
	CITY OR TOWN:				*****			
	Newport				1st.	Congressiona	1 Dis	strict
	STATE	_		CODE	COUNTY:			CODE
	Rhode Isla	·····		44	Newpo	rt		005
•	CLASSIFICATION							
	CATEGORY		OWNER	RSHIP		STATUS	4	ACCESSIBLE
	(Check One)	_					T(THE PUBLIC
	☐ District 🙀 Building	☐ Public	1	Acquisiti		Occupied]_	Yes:
	Site Structure	🔀 Private	(In Proc		Unoccupied		Restricted Unrestricted
	☐ Object	☐ Both		Being	Considered	Preservation w		•
						in progress	5 X	No
	PRESENT USE (Check One or	More as Appropriat	(e)					
	Agricultural G	overnment	☐ Park		[Transportation		Comments
	Commercial I	ndustrial	•	ate Reside	nce [Other (Specify)		
	☐ Educational ☐ M							
				gious				
	Entertainment M	luseum		grous ntific			_	
	OWNER OF PROPERTY	luseum						
•		luseum						
	OWNER OF PROPERTY OWNER'S NAME: Mrs. Quint	o Maganini					<u>-</u>	
•	OWNER OF PROPERTY OWNER'S NAME: Mrs. Quint STREET AND NUMBER:	o Maganini	Scien				<u>-</u>	
•	OWNER OF PROPERTY OWNER'S NAME: Mrs. Quint STREET AND NUMBER: "Montrose"		Scien					
	OWNER OF PROPERTY OWNER'S NAME: Mrs. Quint STREET AND NUMBER: "Montrose" CITY OR TOWN:	o Maganini	Scien		STATE:		- -	CODE
	OWNER OF PROPERTY OWNER'S NAME: Mrs. Quint STREET AND NUMBER: "Montrose" CITY OR TOWN: Greenwich	o Maganini Calhoun Dr	Scien		STATE:	de Island		CODE 44
	OWNER OF PROPERTY OWNER'S NAME: Mrs. Quint STREET AND NUMBER: "Montrose" CITY OR TOWN: Greenwich LOCATION OF LEGAL DESC	o Maganini Calhoun Dr	Scien		STATE:			44
	OWNER OF PROPERTY OWNER'S NAME: Mrs. Quint STREET AND NUMBER: "Montrose" CITY OR TOWN: Greenwich LOCATION OF LEGAL DESC	O Maganini Calhoun Dr	Scien		STATE:			44
	OWNER OF PROPERTY OWNER'S NAME: Mrs. Quint STREET AND NUMBER: "Montrose" CITY OR TOWN: Greenwich LOCATION OF LEGAL DESC COURTHOUSE, REGISTRY OF Newport Ci	O Maganini Calhoun Dr	Scien		STATE:			44
	OWNER OF PROPERTY OWNER'S NAME: Mrs. Quint STREET AND NUMBER: "Montrose" CITY OR TOWN: Greenwich LOCATION OF LEGAL DESC COURTHOUSE, REGISTRY OF Newport Ci	Calhoun Dr	Scien		STATE:			44
	OWNER OF PROPERTY OWNER'S NAME: Mrs. Quint STREET AND NUMBER: "Montrose" CITY OR TOWN: Greenwich LOCATION OF LEGAL DESC COURTHOUSE, REGISTRY OF Newport Ci	Calhoun Dr	Scien		STATE:			44
	OWNER OF PROPERTY OWNER'S NAME: Mrs. Quint STREET AND NUMBER: "Montrose" CITY OR TOWN: Greenwich LOCATION OF LEGAL DESC COURTHOUSE, REGISTRY OF Newport Ci STREET AND NUMBER: Washington	Calhoun Dr	Scien		STATE: Rhos			44
	OWNER OF PROPERTY OWNER'S NAME: Mrs. Quint STREET AND NUMBER: "Montrose" CITY OR TOWN: Greenwich LOCATION OF LEGAL DESC COURTHOUSE, REGISTRY OF Newport Ci STREET AND NUMBER: Washington CITY OR TOWN:	Calhoun Dr	Scien		STATE: Rhos	ie Island		44 CODE
	OWNER OF PROPERTY OWNER'S NAME: Mrs. Quint STREET AND NUMBER: "Montrose" CITY OR TOWN: Greenwich LOCATION OF LEGAL DESC COURTHOUSE, REGISTRY OF Newport Ci STREET AND NUMBER: Washington CITY OR TOWN:	Calhoun Dr	Scien		STATE: Rhos	ie Island		44 CODE
	OWNER OF PROPERTY OWNER'S NAME: Mrs. Quint STREET AND NUMBER: "Montrose" CITY OR TOWN: Greenwich LOCATION OF LEGAL DESC COURTHOUSE, REGISTRY OF Newport Ci STREET AND NUMBER: Washington CITY OR TOWN: Newport REPRESENTATION IN EXIS	O Maganini Calhoun Dr CRIPTION DEEDS, ETC: ty Hall Square	_ Scien	ntific	STATE: Rhoo	de Island ode Island		44 CODE
	OWNER OF PROPERTY OWNER'S NAME: Mrs. Quint STREET AND NUMBER: "Montrose" CITY OR TOWN: Greenwich LOCATION OF LEGAL DESC COURTHOUSE, REGISTRY OF Newport Ci STREET AND NUMBER: Washington CITY OR TOWN: Newport REPRESENTATION IN EXIS TITLE OF SURVEY: Historic A	O Maganini Calhoun Dr CRIPTION DEEDS, ETC: ty Hall Square TING SURVEYS	_ Scien	ntific	STATE: Rhoo	de Island ode Island		44 CODE
	OWNER OF PROPERTY OWNER'S NAME: Mrs. Quint STREET AND NUMBER: "Montrose" CITY OR TOWN: Greenwich LOCATION OF LEGAL DESC COURTHOUSE, REGISTRY OF Newport Ci STREET AND NUMBER: Washington CITY OR TOWN: Newport REPRESENTATION IN EXISTITLE OF SURVEY: Historic A DATE OF SURVEY: 1937	Calhoun Dr CRIPTION DEEDS, ETC: TY Hall Square TING SURVEYS	ive	ntific	STATE: Rhoo	de Island ode Island		CODE 44
	OWNER OF PROPERTY OWNER'S NAME: Mrs. Quint STREET AND NUMBER: "Montrose" CITY OR TOWN: Greenwich LOCATION OF LEGAL DESC COURTHOUSE, REGISTRY OF Newport Ci STREET AND NUMBER: Washington CITY OR TOWN: Newport REPRESENTATION IN EXIST TITLE OF SURVEY: Historic A DATE OF SURVEY: 1937 DEPOSITORY FOR SURVEY R	Calhoun Dr CRIPTION DEEDS, ETC: .ty Hall . Square TING SURVEYS merican Bui	□ Scientification of the state	Surve	STATE: Rho	de Island ode Island		CODE 44
	OWNER OF PROPERTY OWNER'S NAME: Mrs. Quint STREET AND NUMBER: "Montrose" CITY OR TOWN: Greenwich LOCATION OF LEGAL DESC COURTHOUSE, REGISTRY OF Newport Ci STREET AND NUMBER: Washington CITY OR TOWN: Newport REPRESENTATION IN EXISTITLE OF SURVEY: Historic A DATE OF SURVEY: 1937 DEPOSITORY FOR SURVEY RI Division O	Calhoun Dr CRIPTION DEEDS, ETC: TY Hall Square TING SURVEYS	□ Scientification of the state	Surve	STATE: Rho	de Island ode Island		CODE 44
	OWNER OF PROPERTY OWNER'S NAME: Mrs. Quint STREET AND NUMBER: "Montrose" CITY OR TOWN: Greenwich LOCATION OF LEGAL DESC COURTHOUSE, REGISTRY OF Newport Ci STREET AND NUMBER: Washington CITY OR TOWN: Newport REPRESENTATION IN EXIS TITLE OF SURVEY: Historic A DATE OF SURVEY: DEPOSITORY FOR SURVEY R Division O STREET AND NUMBER:	Calhoun Dr CRIPTION DEEDS, ETC: ty Hall Square TING SURVEYS merican Bui	☐ Scient	Surve	STATE: Rho	de Island ode Island		CODE 44
	OWNER OF PROPERTY OWNER'S NAME: Mrs. Quint STREET AND NUMBER: "Montrose" CITY OR TOWN: Greenwich LOCATION OF LEGAL DESC COURTHOUSE, REGISTRY OF Newport Ci STREET AND NUMBER: Washington CITY OR TOWN: Newport REPRESENTATION IN EXIST TITLE OF SURVEY: Historic A DATE OF SURVEY: Division O STREET AND NUMBER: Library of	Calhoun Dr CRIPTION DEEDS, ETC: .ty Hall . Square TING SURVEYS merican Bui	☐ Scient	Surve	STATE: Rho	de Island ode Island		CODE 44
	OWNER OF PROPERTY OWNER'S NAME: Mrs. Quint STREET AND NUMBER: "Montrose" CITY OR TOWN: Greenwich LOCATION OF LEGAL DESC COURTHOUSE, REGISTRY OF Newport Ci STREET AND NUMBER: Washington CITY OR TOWN: Newport REPRESENTATION IN EXIS TITLE OF SURVEY: Historic A DATE OF SURVEY: DEPOSITORY FOR SURVEY R Division O STREET AND NUMBER:	Calhoun Dr CRIPTION DEEDS, ETC: ty Hall Square TING SURVEYS merican Bui	☐ Scient	Surve	STATE: Rho	de Island ode Island		CODE 44

DESCRIPTION							. : : : :
				(Check C	One)		
CONDITION	Excellent	Good	Fair	Deterio	orated 🔲 Ruins	Unexposed	
CONDITION		(Check Or	ne)		(Ch	eck One)	
	🔀 Alter	red	Unaltered	ł	☐ Moved	Original Site	
DESCRIBE THE PI	RESENT AND ORI	GINAL (if kno	own) PHYSICA	L APPEARA	NCE		

The Vernon House is a two story frame building with a low hipped roof surmounted by a balustraded walk. The three dormers on the front facade are topped by segmental pediments; the two dormers on each end have triangular pediments and the three on the rear have triangular pediments on the ends and a segmental one in the center. The exterior walls are given a rusticated woodblock treatment sanded during painting to achieve a roughcast effect simulating ashlar masonry. is handled to create the effect of flat arches above the lower windows and doors. A wooden beltcourse is also provided to complete the very successful illusion of a stone building. The doorway is framed by a well proportioned full Doric cornice and frieze, supported by square plain Doric pilasters. The rear door has a similar frontispiece, smaller in scale with a large round-headed window above which lights the stairlanding.

The interior, as altered in 1759, has the typical Georgian floor plan of a central hall with two rooms opening off either side on each floor. The wide hall is wainscoted with fielded paneling and has a molded cornice. An elliptical arch resting on large consoles is decorated with foliate insets in the spandrels. It serves as a frame for the graceful curve of the stair's banister with its elaborately twisted balusters.

When the house was enlarged by Bowler he installed paneled mantel breats breasts and wainscoted all four walls of the north parlor as well as a dentiled cornice and a two story overmantel with broken scroll pediment. The proportions of the overmantel are too large for the room and it seems to have been brought from another house. The dining room in the northeast corner is also wainscoted with fielded paneling and has a deep molded cornice.

In 1937, frescos of a Chinese character were discovered ander the wall paneling in the northwest room. They were painted directly on smooth plaster, above the lower part painted to simulated wood paneling of the bolection type. Molding, stiles, and rails were carefully depicted, then marbled, with panel faces reserved for pictorial scenes. These panels are rare scenes which indicate a knowledge of the cycle of Buddist Hell and Chinese court punishments. Upstairs in the northwest room another original painting of a West Indies scene was found behind the mantel breast in 1879 during repairs. It was removed and subsequently disappeared.

The window on the stair landing is a single round-headed opening with side paneling to simulate a Palladian window. The upper hall itself has a modillioned cornice and paneled wainscoting. The upper rooms have exposed summer beams, encased in paneling. In a similar manner the plates (supports for the roof) are exposed and given a narrow molding to act as the room cornices.

BOUNDARY

The Vernon House is located at the northeast corner of the intersection

IGNIFICANCE			
PERIOD (Check One of More as A	Appropriate)		
Pre-Columbian	16th Century	📜 18th Century	20th Century
15th Century	☐ 17th Century	19th Century	
SPECIFIC DATE(S) (If Applicabl	e and Known) C •	1700 1758	
AREAS OF SIGNIFICANCE (Che	ck One or More as Approp	oriate)	
Abor iginal	Education	Political	Urban Planning
Prehistoric	Engineering	Religion/Phi-	Other (Specify)
Historic	Industry	losophy	
Agriculture	Invention	Science	
Architecture	Landscape	Sculpture	
☐ Art	Architecture	Social/Human-	
☐ Commerce	Literature	itarian	
☐ Communications	Military	Theater	
Conservation	☐ Music	Transportation	

STATEMENT OF SIGNIFICANCE

Vernon House, Newport, Rhode Island, is one of the city's most interesting buildings representing two periods of style. older section of the house, unusual wall murals were discovered which depict Chinese scenes of the Buddhist cycle. These probably date from the second quarter of the eighteenth century but this section itself dates from around the turn of the century. In 1759 a hall and rooms to the south were added to bring the building to its present appearance of a two story frame Georgian mansion, rusticated and sanded to imitate ashlar masonry with a wide classic doorway, modillioned and dentiled cornice, and a low hipped roof with flat balustraded deck. As completed the house exhibits the most academic proportions of any colonial house still standing in Newport. Newport architect, Peter Harrison, designer of the Redwood Library and Brick Market, is often mentioned in connection with the Vernon Its horizontality and the impression of mass created by the heavy rustication hint at a Renaissance palazzo, creating an imposing colonial residence of great dignity and importance.

HISTORY

William Gibbs, a painter, owned a house on the site of the Vernon House in 1708 and evidence of the frame of the northern half indicates it belongs to the late seventeenth or early eighteenth century. Gibbs-Gardner family owned the house until 1744. Two fragmentary deeds list Patrick Grant and Charles Bowler as subsequent owners. Bowler probably bought the house in 1753 when he became Collector of Revenue. In 1759 Bowler sold the property to his son, Metcalf, a successful merchant in the West India trade. Metcalf was active in local politics. Appointed as Chief Justice of the Rhode Island Supreme Court in 1776, he retained the post for a year while doubling as a secret agent for the British Crown. In Stiles map of 1758 the house is shown as two stories with one chimney, half the size of today's house. When he bought the house, Metcalf added the present hall and rooms on the south, transforming the structure into its current appearance.

In 1773 Bowler sold the house to William Vernon, a successful merchant and ardent patriot. When the French arrived in Newport in 1780, General Rochambeau was quartered in the house.

9. MAJOR BIBLIOGRAPHICAL REFERENCES

Form 10-300a (July 1969)

UNITED STATES DEPARTMENT OF THE INTERIOR NATIONAL PARK SERVICE

NATIONAL REGISTER OF HISTORIC PLACES INVENTORY - NOMINATION FORM

TATE	
Rhode Island	
OUNTY	
Newport	
FOR NPS USE ONL	Υ
ENTRY NUMBER	DATE

(NATIONAL HISTORIC LANDMARKS)

(Continuation Sheet)

(Number all ent	ries)	7	Doggrintion	a accord	2000
		•	Description	i second	page

of Clarke and Mary Streets, enclosed by a fence on a low stone wall which defines the boundary, beginning at the northwest corner on Clarke Street, the line runs east along the south boundary of the adjoining property (currently owned by Juliette Mary Giard) to the northeast corner at the property line, then south along the rear or west boundaries of the properties on Spring Street, (currently owned by Clyde W. Tartar and Edward B. Ward), to the north curb of Mary Street, then west along Mary Street to the east curb of Clarke Street, then north on Clarke Street to the point of beginning, as described in the deed registered on January 22, 1965 in the Newport City Hall.

Form 10-300a (July 1969)

UNITED STATES DEPARTMENT OF THE INTERIOR NATIONAL PARK SERVICE

NATIONAL REGISTER OF HISTORIC PLACES INVENTORY - NOMINATION FORM

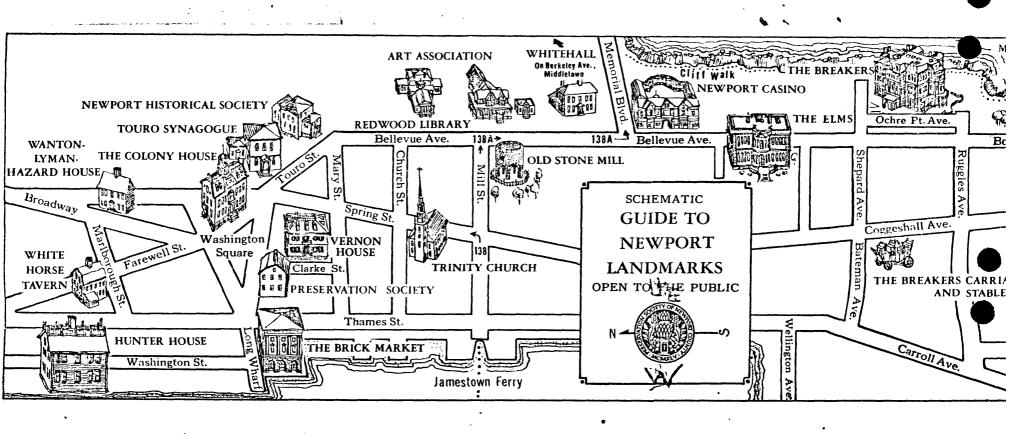
STATE	
Rhode Island	
COUNTY	
Newport	
FOR NPS USE ONL	Υ
ENTRY NUMBER	DATE

NATIONAY,	HISTORIC	(Continuation	Shoot
LANDE	EKG)	(Continuation	Sueet)

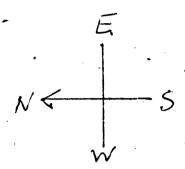
(Number all entries)

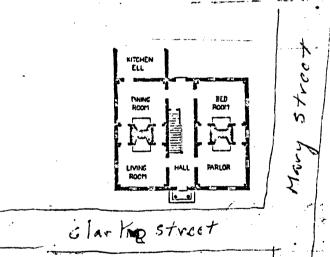
8. Significance second page

The house remained in the Vernon family until 1872 when it was purchased at auction by Harwood Read. In 1912, the Charity Organization Society, in order to save Rochambeau's headquarters, bought the house and made a partial restoration of it. It served as the headquarters of the Family Service Society until 1966 when it was purchased by Mrs. Quinto Maganini, who uses it as a private residence.



VERNON House





Stetch Plan of the Verwon House, I I New Port, Rhucle Island

CH SNO11-11/13/67