Form 10-300 (July 1969)

UNITED STATES DEPARTMENT OF THE INTERIOR NATIONAL PARK SERVICE

NATIONAL REGISTER OF HISTORIC PLACES

•	STATE:	-
	Rhode Island	
	COUNTY:	
	Providence	
	FOR NPS USE ONL	Y
	ENTRY NUMBER	DATE

•						
/m 44 . •			· · ·	FOR NPS US		ATE
	es — complete applic	able section	ns)		UL 24 19	972
NAME					<u> </u>	
Walker (Philip)			· - .	(3)	5)	·
ND/OR HISTORIC:			/	X 3 2 2		
	,			7 25 3	2 10	
CATION						
STREET AND NUMBER:		•		7 2 2	·.· \ S /	
. 432 Massasoit An	venue, Rumford		· · · · · · · · · · · · · · · · · · ·	7		
CITY OR TOWN:					x y	
East Providence	11 37 10			انانا		
STATE	1	CODE	COUNTY:	. 10	10 to	CODE
Rhode Island, 02	910	44	Provide	ence		007
LASSIFICATION	•			· · · · · · · · · · · · · · · · · · ·	· · · · · · · · · · · · · · · · · · ·	
CATEGORY (Check One)	. Ow	NERSHIP		STATUS	ACCESSI	
		1 14 1 4 2 2 2 2 2 2	·		TO THE PI	ORFIC
☐ District	Public Public Trivate	ıblic Acquisiti In Proc		Occupied	Yes:	ted:
	Both		Considered	Unoccupied	☐ Haracta	
- Dbject	.50	. Demg		Preservation work	₩ No	
				Thi progress,	<u> </u>	
☐ Commercial ☐ I	Government	Park Private Reside	nce	Transportation Other (Specify)	☐ Comment	ts
□ Agricultural □ Commercial □ Educational □ M □ Entertainment □ M	Government		nce		Comment	ts
☐ Agricultural ☐ ☐ ☐ ☐ ☐ ☐ ☐ ☐ ☐ ☐ ☐ ☐ ☐ ☐ ☐ ☐ ☐ ☐ ☐	Government	Private Reside Religious	nce		Comment	ts
Agricultural Commercial Educational Entertainment OWNER OF PROPERTY	Government	Private Reside Religious Icientific	nce			ts
Agricultural Commercial Educational Entertainment OWNER OF PROPERTY OWNER'S NAME: Mr. and Mrs. Chr STREET AND NUMBER:	Government Formula For	Private Reside Religious Icientific	nce	Other (Specify)		
Agricultural Commercial Educational Entertainment OWNER OF PROPERTY OWNER'S NAME: Mr. and Mrs. Chr STREET AND NUMBER: 432 Massasoit Av	Government Formula For	Private Reside Religious cientific	nce	Other (Specify)		
Agricultural Commercial Educational Entertainment WNER OF PROPERTY OWNER'S NAME: Mr. and Mrs. Chr STREET AND NUMBER: 432 Massasoit Av	Government Formula For	Private Reside Religious cientific	STATE:	Other (Specify)	COE	
Agricultural Commercial Educational Entertainment WNER OF PROPERTY OWNER'S NAME: Mr. and Mrs. Chr STREET AND NUMBER: 432 Massasoit Av City or town: East Providence	Government	Private Reside Religious cientific	STATE:	Other (Specify)	COE	
Agricultural Commercial Educational Entertainment OWNER OF PROPERTY OWNER'S NAME: Mr. and Mrs. Chr STREET AND NUMBER: 432 Massasoit Av CITY OR TOWN: East Providence	Government Findustrial Time Findustrial Time Findustrial Fin	Private Reside Religious cientific	STATE:	Other (Specify)	COE	DE
Agricultural Commercial Educational Entertainment OWNER OF PROPERTY OWNER'S NAME: Mr. and Mrs. Chr STREET AND NUMBER: 432 Massasoit Av City or town: East Providence OCATION OF LEGAL DES COURTHOUSE, REGISTRY OF	Government Findustrial Time Findustrial Time Findustrial Fin	Private Reside Religious cientific	STATE:	Other (Specify)	COE	DE
Agricultural Commercial Educational Entertainment OWNER OF PROPERTY OWNER'S NAME: Mr. and Mrs. Chr STREET AND NUMBER: 432 Massasoit Av City or town: East Providence	Government Findustrial Time Findustrial Time Findustrial Fin	Private Reside Religious cientific	STATE:	Other (Specify)	COE	DE
Agricultural Commercial Educational Entertainment WNER OF PROPERTY OWNER'S NAME: Mr. and Mrs. Chr STREET AND NUMBER: L32 Massasoit Av CITY OR TOWN: East Providence OCATION OF LEGAL DES COURTHOUSE, REGISTRY OF East Providence STREET AND NUMBER:	Government Findustrial T Findustrial T Findustrial T Findustrial T Findustrial F	Private Reside Religious cientific	STATE:	Other (Specify)	COE	DE
Agricultural Commercial Educational Entertainment WNER OF PROPERTY OWNER'S NAME: Mr. and Mrs. Chr STREET AND NUMBER: L32 Massasoit Av CITY OR TOWN: East Providence OCATION OF LEGAL DES COURTHOUSE, REGISTRY OF East Providence STREET AND NUMBER: Taunton Avenue	Government Findustrial T Findustrial T Findustrial T Findustrial T Findustrial F	Private Reside Religious cientific	STATE:	Other (Specify)	COE	DE 07
Agricultural Commercial Educational Entertainment WNER OF PROPERTY OWNER'S NAME: Mr. and Mrs. Chr STREET AND NUMBER: L32 Massasoit Avenue CATION OF LEGAL DES COURTHOUSE, REGISTRY OF East Providence STREET AND NUMBER: Taunton Avenue	Government Findustrial T Findustrial T Findustrial T Findustrial T Findustrial F	Private Reside Religious cientific	STATE: Rhode	Other (Specify)	6 00	DE 07
Agricultural Commercial Educational Entertainment WNER OF PROPERTY OWNER'S NAME: Mr. and Mrs. Chr STREET AND NUMBER: L32 Massasoit Av CITY OR TOWN: East Providence OCATION OF LEGAL DES COURTHOUSE, REGISTRY OF East Providence STREET AND NUMBER: Taunton Avenue CITY OR TOWN: East Providence	Government Findustrial The Findustrial The Findustrial The Findustrial The Findustrial F	Private Reside Religious cientific	STATE: Rhode	Other (Specify)	6 00	DE 07
Agricultural Commercial Educational Entertainment OWNER OF PROPERTY OWNER'S NAME: Mr. and Mrs. Chr STREET AND NUMBER: 432 Massasoit Av CITY OR TOWN: East Providence OCATION OF LEGAL DES COURTHOUSE, REGISTRY OF East Providence STREET AND NUMBER: Taunton Avenue CITY OR TOWN: East Providence STREET AND NUMBER: Taunton Avenue CITY OR TOWN: East Providence	Government Findustrial The Findustrial The Findustrial The Findustrial The Findustrial F	Private Reside Religious Icientific	STATE: Rhode	Other (Specify)	6 00	DE 07
Agricultural Commercial Educational Entertainment WNER OF PROPERTY OWNER'S NAME: Mr. and Mrs. Chr STREET AND NUMBER: 432 Massasoit Av CITY OR TOWN: East Providence OCATION OF LEGAL DES COURTHOUSE, REGISTRY OF East Providence STREET AND NUMBER: Taunton Avenue CITY OR TOWN: East Providence STREET AND NUMBER: Taunton Avenue CITY OR TOWN: East Providence	Government Findustrial The surveys Findustrial The surveys Findustrial Ting surveys Findustrial Fi	Private Resident Religious Scientific	STATE: Rhode	Island, 0291	6 00	DE 07
Agricultural Commercial Educational Entertainment MNER OF PROPERTY OWNER'S NAME: Mr. and Mrs. Chr STREET AND NUMBER: L32 Massasoit Av CITY OR TOWN: East Providence OCATION OF LEGAL DES COURTHOUSE, REGISTRY OF East Providence STREET AND NUMBER: Taunton Avenue CITY OR TOWN: East Providence STREET AND NUMBER: Taunton Avenue CITY OR TOWN: East Providence CITY OR TOWN: East Providence CITY OR TOWN: East Providence CITY OR TOWN: Historic America	Government Findustrial The Filter	Private Resident Religious Scientific Ster	STATE: Rhode STATE Rhode	Island, 0291 Island	6 00	DE 07
Agricultural Commercial Educational Entertainment OWNER OF PROPERTY OWNER'S NAME: Mr. and Mrs. Chr STREET AND NUMBER: L32 Massasoit Av CITY OR TOWN: East Providence OCATION OF LEGAL DES COURTHOUSE, REGISTRY OF East Providence STREET AND NUMBER: Taunton Avenue CITY OR TOWN: East Providence STREET AND NUMBER: Taunton Avenue CITY OR TOWN: East Providence CITY OR TOWN: East Providence CITY OR TOWN: East Providence CITY OR TOWN: Historic America DATE OF SURVEY: 1952	Government Findustrial The state of the	Private Resident Religious Scientific	STATE: Rhode	Island, 0291	6 00	DE 07
Agricultural Commercial Commercial Educational Metalement	Government Findustrial Findustrial Findustrial Finduseum Solution	Private Resident Religious Scientific Ster	STATE: Rhode STATE Rhode	Island, 0291 Island	6 00	DE 07 JUL 8 4
Agricultural Commercial Educational Entertainment OWNER OF PROPERTY OWNER'S NAME: Mr. and Mrs. Chr STREET AND NUMBER: 432 Massasoit Av CITY OR TOWN: East Providence LOCATION OF LEGAL DES COURTHOUSE, REGISTRY OF East Providence STREET AND NUMBER: Taunton Avenue CITY OR TOWN: East Providence REPRESENTATION IN EXIS TITLE OF SURVEY: Historic America DATE OF SURVEY: Library of Congr STREET AND NUMBER:	Government Findustrial Findustrial Findustrial Finduseum Solution	ey Invent	STATE: Rhode STATE Rhode	Island, 0291 Island	6 00	DE 07
Agricultural Commercial Educational Entertainment CWNER OF PROPERTY OWNER'S NAME: Mr. and Mrs. Chr STREET AND NUMBER: L32 Massasoit Av CITY OR TOWN: East Providence LOCATION OF LEGAL DES COURTHOUSE, REGISTRY OF East Providence STREET AND NUMBER: Taunton Avenue CITY OR TOWN: East Providence REPRESENTATION IN EXIS TITLE OF SURVEY: Historic America DATE OF SURVEY: Library of Congr STREET AND NUMBER: Title OF SURVEY: Library of Congr STREET AND NUMBER: LIBRARY OF CONGR STREET	Government Findustrial Findustrial Findustrial Finduseum Solution	ey Invent	STATE: Rhode STATE Rhode	Island, 0291 Island	6 00	DE 07 JUL 8 4
Agricultural Commercial Educational Entertainment OWNER OF PROPERTY OWNER'S NAME: Mr. and Mrs. Chr STREET AND NUMBER: 432 Massasoit Av CITY OR TOWN: East Providence COLATION OF LEGAL DES COURTHOUSE, REGISTRY OF East Providence STREET AND NUMBER: Taunton Avenue CITY OR TOWN: East Providence REPRESENTATION IN EXIS TITLE OF SURVEY: Historic America DATE OF SURVEY: Library of Congr STREET AND NUMBER:	Government Findustrial Findustrial Findustrial Finduseum Solution	ey Invent	STATE: Rhode STATE Rhode	Island, 0291 Island	6 00	DE 07 JUL 2 4 1972

	· · · /		_								
	Pi	0		<u> </u>							
3/	7 ,		7	7			(Che	ck One)			
ون			;-		□ X Good	☐ Fair	☐ Det	eriorated	Ruins	Unexposed	
/ COPIL	יר זו וא ^ג	OPT	,	=	(Check O	ne)			(Che	ck One)	
	\			M Alt	ered	☐ Unaltered			☐ Moved	Original Site	
DESCRI	BE 1	H	7.	RESENT AND OF	RIGINAL (if lon	own) PHYSICAL	ADDEA	RANCE			

The Philip Walker house, located near the Seekonk River in the village of Rumford in East Providence (originally part of Rehoboth, Massachusetts), stands on a former expanse of farmland. The oldest (1679) house in the area, it is presently a two-and-one-half-storey, gable-roofed, shingled structure with two large brick chimneys--one internal and the other at the south end. There is a nineteenth-century small entry porch on the east, or main, front; and an old one-storey, gable-roofed ell at the south end was converted into an open porch about 1900. At about the same time a one-storey, gable-roofed ell was built on the north end to house a new kitchen. About 1750 the seventeenth-century main house was lengthened to the south by extending the gable roof and adding four rooms, two on the ground floor and two above, with a brick chimney of triangular plan set between them.

The original (northern) part of the house is still clearly identifiable. It is heavily framed throughout, with exposed plates, girts and summer beams (all now cased, this probably done when the house was enlarged) and is nearly square -- about 28 by 28 feet. Originally clapboarded, its was built around a very large plain-topped off-center brick chimney on a somewhat atypical three-room scheme (see plan). In this plan the main entrance, located in the south (left) front bay, does not face the chimney but -- as originally designed -- let directly into the keeping-room opposite the staircase, which was built against the south wall of that room. This staircase, built in one long run with a short turn at the top, has a wide-boarded closed string course, some seventeenthcentury vertical beaded and bevelled sheathing below, plain square posts and a handrail molded on the outer face only. The present flat "S"shaped balusters were made by the present owner's father about sixty years ago, but he followed the original pattern. Except for a small room just south (left) of the staircase wall, the keeping-room originally extended across the entire east front. The room has long since been divided by a wide vertical-boarded partition along the old summer beam to separate the present hallway from the keeping-room-kitchen, which became relegated to the northern half of the former large room. Here the large cooking fireplace -- with its brick hearth and a beehive oven, closed by a two-panel door, at its right-side front--extends from the summer beam and partition wall nearly across the west side of the room. It has retained its original lintel, and some seventeenth-century beaded and bevelled vertical sheathing finishes the remainder of the wall. original plastered ceiling has been removed to expose the old floor joists above.

The rear (or west side) of the original house consisted of a large living-room at its southern end and in the northwest corner a small room tucked in behind the chimney, each with its own fireplace. In the back

(See Continuation Sheets.)

Form 10-300a (July 1969)

UNITED STATES DEPARTMENT OF THE INTERIOR NATIONAL PARK SERVICE

NATIONAL REGISTER OF HISTORIC PLACES INVENTORY - NOMINATION FORM

(Continuation Sheet)_]

Rhode Island	·
Providence	
FOR NPS USE ONL	Υ
ENTRY NUMBER	DATE
JUL 2 4 1972	

(Number all entries)

7. Description.

living-room the heavy framing beams, including the summer beam, all now have casings of c. 1750 and run moldings applied at the cornice level; they are the most conspicuous features of the room. A simple one-storey mantel of c. 1800 frames the fireplace opening.

The two ground-storey rooms added on the south in 1750 or thereabouts consist of a dining-room and a "back parlor;" this latter room is treated as an extension of the back living-room in the early part of the house. In each of these added rooms a handsome, wide mantel-breast is set across the room corner; each room is panelled from floor to ceiling, with a typical (for 1750 work) bolection molding framing its fireplace opening and run moldings forming the ceiling cornice. The treatment above the dining-room mantel, now darkened with age, consists of a narrow and a wide horizontal panels above the fireplace; that above the back room fireplace has cupboards with panelled doors closing upon old book hinges. The small room south of the staircase in the original part of the house has been converted into a closet for the dining-room.

Upstairs, the two new chambers are without special detail, but the second storey of the original house has several interesting features. Noteworthy is the unusually large, and evidently original, upper stair-hall which conforms to the entry plan downstairs as it was later altered. A batten door with strap hinges leads into the northeast corner chamber, above the kitchen. This room has an extraordinary mixture of seventeenthcentury vertical sheathing with wide bevels and unusual (probably homemade) groovings, combined with a provincial version of stile-and-rail panelling that repeats the detail of the sheathing. The stairs to the garret, formerly located between the chimney and the western wall of the above-kitchen chamber, have been removed to allow space for a bathroom. At the rear, the above-living-room chamber, like its counterpart below, has heavy exposed and cased beams. The mantelpiece in this room probably dates from 1750, when the house was enlarged. It is embellished with very colloquiallyhandled pilasters that frame the mantel panels and come to a baseless stop above the molding for the fireplace opening. Two-panel doors are used in this room.

In general, throughout the house are to be found several door types, including batten and four-panel ones as well as the above-mentioned two-panel doors; and much of the hardware,—which includes strap, several versions of H-L, H and book hinges, various types of bean or pointed latches and box locks,—is original. Most of the old wide-board flooring is in place. Except for the kitchen, where the joists were exposed later, walls and ceilings are plastered.

(See Continuation Sheet 2.)

Form 10-300a (July 1969)

UNITED STATES DEPARTMENT OF THE INTERIOR NATIONAL PARK SERVICE

NATIONAL REGISTER OF HISTORIC PLACES **INVENTORY - NOMINATION FORM**

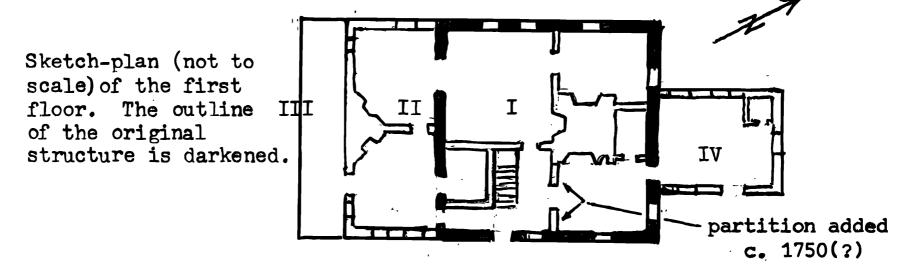
(Continuation Sheet)-2

Rhode Island	
COUNTY	
Providence	
FOR NPS USE ONL	Υ
ENTRY NUMBER	DATE
1111 2 4 1072	

(Number all entries)

7. Description.

The oldest remaining windows are in the northeast corner rooms. have nine-over-nine sash, as do most of the other windows, and probably date from about 1750.

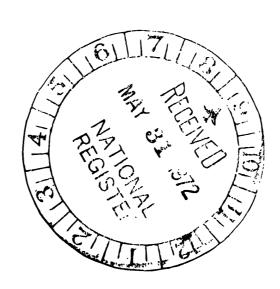


Original house.

C. 1750 addition. II.

III. Southern

one-storey addition converted to open porch. IV. Modern kitchen.



IGNI FICANCE			
PERIOD (Check One or More as	Appropriate)		
Pre-Columbian	☐ 16th Century	18th Century	20th Century
15th Century	. 17th Century	19th Century	•
SPECIFIC DATE(S) (If Applicate	ile and Known) 1679, 17	50 ff.	
AREAS OF SIGNIFICANCE (Ch	eck One or More as Appropri	ate)	
Abor iginal	☐ Education	□ Political	Urban Planning
Prehistoric	Engineering	Religion/Phi-	Other (Specify)
Historic	☐ Industry	losophy	
Agriculture	☐ Invention	Science	
🖒 Architecture	Landscape	Sculpture	
☐ Art	Architecture	Social/Human-	
☐ Commerce	☐ Literature	itarian	
Communications	☐ Military	☐ Theater	
Conservation	☐ Music	Transportation	
nouse does not co		o Teland etane_end	chough his "new"
lacking and the tis an interesting in Newbort. The plates and corner teenth-century should be 1750 addition	period, its plan- hree main rooms a one and akin to original framing, posts, is still eathing and the s at the southern	-in which an entry re swung around an the Christopher an with its heavy su intact andtogeth taircasecan be seend and the general	houses considered r-cum-stair-hall is off-center chimney-d Job Townsend houses mmer beams, girts, her with some seven-studied profitably. It refurbishing that of mid-eighteenth-

made more evident. Its local historical importance has long been recognized.



MAJOR	BIBLIOGRAPHICAL R	FERENCES			
Bowe	en, Richard LeBa	ron: Early Rehobo	ot]	h (Concord, New Ham	pshire, 1945).
18118	am, Norman M.: E	arly American Hou	15	es (reprint, Ne	w York, 1967).
		•	•	•	1
					•
IO GEOR	RAPHICAL DATA				
	LATITUDE AND LONGITU	· -	O R	DEFINING THE CENTER	GITUDE COORDINATES POINT OF A PROPERTY AN TEN ACRES
CORNER		LONGITUDE	N	LATITUDE	LONGITUDE
NW	Degrees Minutes Seconds	Degrees Minutes Seconds		Degrees Minutes Seconds	Degrees Minutes Seconds
NE NE	0 , "	0 , "		41° 49 48,77"N	71° 21'49,14"W
SE	0 , ,	0 , ,			,
SW ·	0	0 , ,	_		,
		FOR PROPERTIES OVER	_	PPING STATE OR COUNTY BO	DUNDARIES
STATE:		CODE		COUNTY	CODE
	·				
STATE:		CODE	- [(COUNTY: CO May 12	CODE
STATE:	<u> </u>	CODE	+	COUNTY:	CODE
			-	A PORT	
STATE:		CODE	- ;	COUNTY: TO	CODE
******************	PREPARED BY			- Vênni	
	rs, George E. Do	wning. Chairman			-Ju
ORGANIZ	ATION	•	-		DATE
		orical Preservat:	io	on Commission	May 3, 1972
	AND NUMBER:	۲۵ Danam Ö.L., ۱		en e	
CITY OR		52 Power Street		STATE	CODE
	rovidence			Rhode Island, 0290	6 44
2. STATE	LIAISON OFFICER C	RTIFICATION		NATIONAL REGIST	ER VERIFICATION
				• .	
	designated State Liais		1	I hereby certify that this pr	coperty is included in the
	Historic Preservation A			National Register.	
	6), I hereby nominate this		1		
ľ	National Register and c	teria and procedures set	-		<i>7</i> ,
	by the National Park Ser	_		<u> </u>	utly
	of significance of this n		I	Chiet, Office of Archeolog	y and Historic Preservation
N	ational 🗌 State	Local		4/41	\cup
	\sim			Date //24/12	
Name	I washingt	- sema Milli			
			۱	ATTEST:	
_	Ctoto Tilaiaaa (nffico≈		11m. 1	[7./
Title	State Liaison	orracer ————————————————————————————————————		WHI I Wall	TOW
			P	The The	Vational Register
Date	May 5, 1972			Date 7	

UNITED STATES NORTH ATTLEBORO 7.5 MI. 3.2 MI. TO U.S. I DEPARTMENT OF THE INTERIOR GEOLOGICAL SURVEY ATTLEBORO (CIVIC CENTER) 6 MI. HEBRONVILLE 2,3 MI. 71°22'30" 41°52'30 4638000m.N. MILLS IR. 1. 11) 10 MI. 05 MI. TO U.S. 1 4636 280 000 FEET R.I. PROVIDENCE 4635 mes V Turner 4634 50 GEOGRAPHICAL COORDINATES 41° 49' 48.77" N Latitude: PROVIDENCE (JUNC. U.S. 1) 2.7 MI. 2 69

United States Department of the Interior Heritage Conservation and Recreation Service

National Register of Historic Places Inventory—Nomination Form



Continuation sheet 22

Item number 7

Page 23

NAME: Philip Walker House

LOCATION: 432 Massasoit Avenue

OWNER: Mrs. Christopher D. Potter

432 Massasoit Avenue

East Providence, R.I. 02916

DESCRIPTION:

The Philip Walker House, set on a large lot in a suburban neighborhood containing residential and commercial buildings, is screened from the street by dense plantings of shrubs and trees. It is a rectangular, two-and-one-half-story, gable-roofed frame structure with two plain-topped brick chimneys, one internal and one at the south end. A gable-roofed porch across the south end of the house was originally an enclosed ell that was opened up and converted into a porch about 1900; at approximately the same time a central, gable-roofed entry porch on the main (east) facade; a one-story, gable-roofed kitchen ell on the north; and shingle wall covering were added to the house. The southern portion of the present house was a mid-eighteenth century addition to a smaller, seventeenth-century dwelling. The present nine-over-nine double-hung windows were probably installed at the time of the southern addition.


The original (northern) portion of the house--with its heavy, cased timbers visible--has an unusual plan with three rooms arranged around an off-center brick chimney. The main entrance (in the south bay of the original facade; the central bay of the present facade), instead of opening into a small entry and stair hall in front of the chimney, opened into the keeping room, which contained a single-run staircase along the south wall, facing the entrance (this room has long since been partitioned into separate stair hall and keeping room). The entrance and stair case were placed so that a small room lay between them and the south wall of the original house. Two other rooms on the ground floor are disposed in a fashion that permits each to have a fireplace. Around 1750 the house was extended two bays to the south; this addition contains two rooms with a triangular brick end chimney set between them. On the second floor, rooms are arranged to correspond to those on the floor below.

Throughout the house, much of the historic interior is left intact. Most of the old wide-board flooring is still in place. The house contains some seventeenth-century vertical-plank wall sheathing and eighteenth-century paneling and a variety of batten, two-panel, and four-panel doors hung on strap, H-L, H-, and book hinges.

(See Continuation Sheet #23).

United States Department of the Interior Heritage Conservation and Recreation Service

National Register of Historic Places Inventory—Nomination Form



Continuation sheet 23

Item number 7

Page 24

DATES: 1679, ca. 1750, et seq.

SIGNIFICANCE:

The Philip Walker House is an excellent example of colonial domestic architecture. The original portion of the house, constructed 1678-1679 on the site of an earlier dwelling destroyed in King Philip's War, is the oldest extant building in East Providence.

Its plan deviates from the standard New England dwelling types of the period--the Rhode Island stone-ender and the two-room, central-chimney house of Massachusetts and Connecticut--but is similar to that of a few Newport houses, indicating that it may be a noteworthy regional variation of colonial building patterns. The remaining seventeenth-century interior finish and eighteenth-century renovations offer much information to the student of colonial construction and decorative arts.

The building's historical associations are also of great importance. Philip Walker, the original owner of the house, was one of the most prominent men in early Rehoboth, the Massachusetts township which originally included present-day East Providence. Walker's wealth and position were rivalled by few in the community; he was a farmer, weaver, and mill proprietor and served as church deacon and constable. A descendant still owns and occupies his home, three hundred years after its construction.

ACREAGE: less than one acre

BOUNDARY DESCRIPTION: Assessor's Plat 18, Lot 114

UTM: 19: 303720: 4633420

LEVEL OF SIGNIFICANCE: State

Entered on the National 'Register 24 July 1972

(See Continuation Sheet #24).