

UNITED STATES DEPARTMENT OF THE INTERIOR NATIONAL PARK SERVICE

NATIONAL REGISTER OF HISTORIC PLACES PROPERTY PHOTOGRAPH FORM

FOR NPS USE ONLY

RECEIVED APR 1 1976

AUG 2 7 1976

DATE ENTERED

SEE INSTRUCTIONS IN HOW TO COMPLETE NATIONAL REGISTER FORMS

TYPE ALL ENTRIES -- ENCLOSE WITH PHOTOGRAPH

|--|

HISTORIC

Vernon Historic District

AND/OR COMMON

Vernon Business District

2 LOCATION

CITY, TOWN

__VICINITY OF

COUNTY

STATE

Vernon

<u>Jennings</u> <u>Indiana</u>

3 PHOTO REFERENCE

PHOTO CREDIT

Donn Bland

DATE OF PHOTO 4-9-75

NEGATIVE FILED AT Jennings County High School, N. Vernon, Indiana

4 IDENTIFICATION

DESCRIBE VIEW, DIRECTION, ETC. IF DISTRICT, GIVE BUILDING NAME & STREET

PHOTO NO. 1 1/9

View from the northeast facing the southwest.



UNITED STATES DEPARTMENT OF THE INTERIOR NATIONAL PARK SERVICE

NATIONAL REGISTER OF HISTORIC PLACES
PROPERTY PHOTOGRAPH FORM

RECEIVED APR 1 1976

DATE ENTERED AUG 2 7 1976

SEE INSTRUCTIONS IN HOW TO COMPLETE NATIONAL REGISTER FORMS TYPE ALL ENTRIES -- ENCLOSE WITH PHOTOGRAPH

1 NAME

HISTORIC

Yernon Historic District

Vernon

North American House

LOCATION

CITY, TOWN

_VICINITY OF

COUNTY Jennings

DATE OF PHOTO

4-15-75

STATE Indiana

PHOTO REFERENCE

PHOTO CREDIT Donn Bland

NEGATIVE FILED AT Jennings County High School, N. Vernon, Indiana

4 IDENTIFICATION

DESCRIBE VIEW, DIRECTION, ETC. IF DISTRICT, GIVE BUILDING NAME & STREET

& STREET PHOTO NO. 2 4/9

Photo was taken from the southwest facing northeast across the intersection of Brown and Pike Streets.



NATIONAL PARK SERVICE

NATIONAL REGISTER OF HISTORIC PLACES PROPERTY PHOTOGRAPH FORM

FOR NPS USE ONLY

RECEIVED APR 1 1976.

DATE ENTERED AUG 2 7 1976

SEE INSTRUCTIONS IN HOW TO COMPLETE NATIONAL REGISTER FORMS TYPE ALL ENTRIES -- ENCLOSE WITH PHOTOGRAPH

1 NAME

Vernon Historic District

AND/OR COMMON

Vernon

2 LOCATION

CITY, TOWN

ı

Jennings

DATE OF PHOTO 4-9-75

INT: 2983-75

COUNTY

state Indiana

PHOTO REFERENCE

рното скеріт Donn Bland

Jennings County High School, N. Vernon, Indiana

VICINITY OF

4 IDENTIFICATION

NEGATIVE FILED AT

DESCRIBE VIEW, DIRECTION, ETC. IF DISTRICT, GIVE BUILDING NAME & STREET

built by the founder of Vernon.

Photo of log cabin supposedly built by the founder of Vernon, John Vawter.



NATIONAL REGISTER OF HISTORIC PLACES

RECEIVED APR 1 1978

AUG 2 7 1976

FOR NPS USE ONLY

PROPERTY PHOTOGRAPH FORM

SEE INSTRUCTIONS IN HOW TO COMPLETE NATIONAL REGISTER FORMS TYPE ALL ENTRIES -- ENCLOSE WITH PHOTOGRAPH

1 NAME

HISTORIC

AND/OR COMMON

Vernon Historic District

Rat Row

LOCATION

CITY, TOWN

Vernon

____VICINITY OF

OF

COUNTY Jennings

Indiana

STATE

3 PHOTO REFERENCE

PHOTO CREDIT Donn Bland

land DATE OF PHOTO 4-9-75

NEGATIVE FILED AT Jennings County High School, N. Vernon, Indiana

4 IDENTIFICATION

DESCRIBE VIEW, DIRECTION, ETC. IF DISTRICT, GIVE BUILDING NAME & STREET

R STREET PHOTO NO. 4 19

View from the southwest facing northeast in the middle of Brown Street near the intersection of Pike.



Form No. 10-301a (Rev. 10-74) UNITED STATES DEPARTMENT OF THE INTERIOR NATIONAL PARK SERVICE

NATIONAL REGISTER OF HISTORIC PLACES PROPERTY PHOTOGRAPH FORM

RECEIVED APR 1 1976 DATE ENTERED

FOR NPS USE ONLY

SEE INSTRUCTIONS IN HOW TO COMPLETE NATIONAL REGISTER FORMS

NAME

HISTORIC

Vernon Historic District

AND/OR COMMON Smith Vawter Home

Vernon

LOCATION

CITY, TOWN

VICINITY OF

TYPE ALL ENTRIES -- IENCLOSE WITH PHOTOGRAPH

COUNTY Jennings

DATE OF PHOTO 4-9-75

STATE Indiana

50/19

PHOTO REFERENCE

Donn Bland PHOTO CREDIT

NEGATIVE FILED AT Jennings County High School, N. Vernon, Indiana

IDENTIFICATION

DESCRIBE VIEW, DIRECTION, ETC. IF DISTRICT, GIVE BUILDING NAME & STREET

Photo was taken from a southwest angle facing northeast, in this photo but nearby is an unique carriage house.

INT: 2983-75

Not

PHOTO NO.



UNITED STATES DEPARTMENT OF THE INTERIOR
NATIONAL PARK SERVICE

NATIONAL REGISTER OF HISTORIC PLACES PROPERTY PHOTOGRAPH FORM FOR NPS USE ONLY

RECEIVED APR 1 1976

DATE ENTERED AUG 2 7 1976

SEE INSTRUCTIONS IN HOW TO COMPLETE NATIONAL REGISTER FORMS TYPE ALL ENTRIES -- ENCLOSE WITH PHOTOGRAPH

1 NAME

HISTORIC

Vernon Historic District

J.L. Stott's Sherman House Hotel

2 LOCATION

CITY, TOWN

Jennings

DATE OF PHOTO 4-9-75

COUNTY

Indiana

STATE

PHOTO REFERENCE

Vernon

PHOTO CREDIT Donn Bland

VICINITY OF

NEGATIVE FILED AT Jennings County High School, N. Vernon, Indiana

4 IDENTIFICATION

DESCRIBE VIEW, DIRECTION, ETC. IF DISTRICT, GIVE BUILDING NAME & STREET

рното NO. 6 de 19

Photo was taken from the northwest facing southeast across highway #3 by the Courthouse.



> UNITED STATES DEPARTMENT OF THE INTERIOR NATIONAL PARK SERVICE

NATIONAL REGISTER OF HISTORIC PLACES PROPERTY PHOTOGRAPH FORM

FOR NPS USE ONLY

RECEIVED APR 1 _1976 DATE ENTERED AUG 2 7 1976

SEE INSTRUCTIONS IN HOW TO COMPLETE NATIONAL REGISTER FORMS TYPE ALL ENTRIES -- ENCLOSE WITH PHOTOGRAPH

NAME

HISTORIC

Vernon Historic District

AND/OR COMMON

Old Mill and Branaham Tavern

LOCATION CITY, TOWN

Vernon

VICINITY OF

Jennings

DATE OF PHOTO 4-9-75

COUNTY

Indiana

STATE

PHOTO REFERENCE

Donn Bland PHOTO CREDIT

St.

NEGATIVE FILED AT Jennings County High School, N. Vernon, Indiana


IDENTIFICATION

DESCRIBE VIEW, DIRECTION, ETC. IF DISTRICT, GIVE BUILDING NAME & STREET

PHOTO NO. 7 1/9

This building is just north of the railroad underpass on Pike INT: 2983-75

Photo was taken from the east facing the west in the middle of Pike



UNITED STATES DEPARTMENT OF THE INTERIOR NATIONAL PARK SERVICE

NATIONAL REGISTER OF HISTORIC PLACES PROPERTY PHOTOGRAPH FORM

FOR NPS USE ONLY

RECEIVED APR 1 1976

DATE ENTERED AUG 2 7 1976

SEE INSTRUCTIONS IN HOW TO COMPLETE NATIONAL REGISTER FORMS

TYPE ALL ENTRIES -- IENCLOSE WITH PHOTOGRAPH

1 NAME

HISTORIC

Vernon Historic District

AND/OR COMMON Tunnel Mill

2 LOCATION

CITY, TOWN

Vernon ____VICINITY OF

COUNTY Jennings state Indiana

3 PHOTO REFERENCE

PHOTO CREDIT

Donn Bland

DATE OF PHOTO 4-9-75

NEGATIVE FILED AT Jennings County High School, N. Vernon, Indiana

4 IDENTIFICATION

DESCRIBE VIEW, DIRECTION, ETC. IF DISTRICT, GIVE BUILDING NAME & STREET

рното по. 8

The picture of the tower was taken from the east looking west.



> UNITED STATES DEPARTMENT OF THE INTERIOR NATIONAL PARK SERVICE

NATIONAL REGISTER OF HISTORIC PLACES PROPERTY PHOTOGRAPH FORM

FOR NPS USE ONLY RECEIVED APR 1 1976 AUG 2 7 1976 DATE ENTERED

SEE INSTRUCTIONS IN HOW TO COMPLETE NATIONAL REGISTER FORMS TYPE ALL ENTRIES -- ENCLOSE WITH PHOTOGRAPH

NAME

HISTORIC

Vernon Historic District

Tunnel Mill

LOCATION

AND/OR COMMON

CITY, TOWN

VICINITY OF

COUNTY Jennings

STATE Indiana

PHOTO REFERENCE

Vernon

PHOTO CREDIT Donn Bland

DATE OF PHOTO

NEGATIVE FILED AT Jennings County High School, N. Vernon, Indiana

IDENTIFICATION

DESCRIBE VIEW, DIRECTION, ETC. IF DISTRICT, GIVE BUILDING NAME & STREET

The photo of the tunnel was taken from the south looking north,

4-9-75



UNITED STATES DEPARTMENT OF THE INTERIOR NATIONAL PARK SERVICE

NATIONAL REGISTER OF HISTORIC PLACES PROPERTY PHOTOGRAPH FORM

FOR NPS USE ONLY

RECEIVED APR 1 1976

DATE ENTERED AUG 2 7 1976

SEE INSTRUCTIONS IN HOW TO COMPLETE NATIONAL REGISTER FORMS

TYPE ALL ENTRIES -- ENCLOSE WITH PHOTOGRAPH

DATE OF PHOTO 4-9-75

1 NAME

HISTORIC

Vernon Historic District

The Vernon Seminary

LOCATION

CITY, TOWN

AND/OR COMMON

Vernon ____vicinity of

COUNTY Jennings STATE Indiana

3 PHOTO REFERENCE

PHOTO CREDIT Donn Bland

NEGATIVE FILED AT Jennings County High School, N. Vernon, Indiana

4 IDENTIFICATION

DESCRIBE VIEW, DIRECTION, ETC. IF DISTRICT, GIVE BUILDING NAME & STREET

рното NO. 10 4

The photo was taken from the south facing north.



NATIONAL REGISTER OF HISTORIC PLACES PROPERTY PHOTOGRAPH FORM

NATIONAL PARK SERVICE

FOR NPS USE ONLY

APR 1 1976

DATE ENTERED AUG 2 7 1976

SEE INSTRUCTIONS IN HOW TO COMPLETE NATIONAL REGISTER FORMS

TYPE ALL ENTRIES -- ENCLOSE WITH PHOTOGRAPH

1 NAME

HISTORIC

Vernon Historic District

Vernon Normal School

LOCATION

CITY, TOWN

AND/OR COMMON

____VICINITY OF

Jennings

DATE OF PHOTO 4-9-75

Indiana

STATE

PHOTO REFERENCE

PHOTO CREDIT Donn Bland

Vernon

NEGATIVE FILED AT Jennings County High School, N. Vernon, Indiana

4 IDENTIFICATION

DESCRIBE VIEW, DIRECTION, ETC. IF DISTRICT, GIVE BUILDING NAME & STREET

рното NO. 11 719

Photo was taken from the east facing west. This building was not only once a normal school but also the headquarters of General Lew Wallace during Morgan's raid in July 1863.



> UNITED STATES DEPARTMENT OF THE INTERIOR NATIONAL PARK SERVICE

NATIONAL REGISTER OF HISTORIC PLACES PROPERTY PHOTOGRAPH FORM

FOR NPS USE ONLY RECEIVED APR 1 1976 AUG 27 1976 DATE ENTERED

SEE INSTRUCTIONS IN HOW TO COMPLETE NATIONAL REGISTER FORMS TYPE ALL ENTRIES -- IENCLOSE WITH PHOTOGRAPH

NAME

HISTORIC

Vernon Historic District

AND/OR COMMON John Vawter Residence

Vernon

LOCATION

CITY, TOWN

_VICINITY OF

Jennings

COUNTY

Indiana

STATE

PHOTO REFERENCE

Donn Bland **PHOTO CREDIT**

NEGATIVE FILED AT Jennings County High School, N. Vernon, Indiana

IDENTIFICATION

DESCRIBE VIEW. DIRECTION. ETC. IF DISTRICT, GIVE BUILDING NAME & STREET

PHOTO NO. 12 419 The photo was taken from the north facing south. Within the walls of this structure is a two story log cabin built in 1815.

DATE OF PHOTO 4-9-75



UNITED STATES DEPARTMENT, OF THE INTERIOR
NATIONAL PARK SERVICE

NATIONAL REGISTER OF HISTORIC PLACES PROPERTY PHOTOGRAPH FORM

FOR NPS USE ONLY

RECEIVED APR 1 1976

AUG 2 7 1976

DATE ENTERED

SEE INSTRUCTIONS IN HOW TO COMPLETE NATIONAL REGISTER FORMS

TYPE ALL ENTRIES -- ENCLOSE WITH PHOTOGRAPH

1	N	Al	ME

HISTORIC

Vernon Historic District

AND/OR COMMON

Vernon Presbyterian Church

2 LOCATION

CITY, TOWN

Vernon ____VICINITY OF

COUNTY Jennings state Indiana

3 PHOTO REFERENCE

PHOTO CREDIT

Donn Bland

DATE OF PHOTO 4-9-75

NEGATIVE FILED AT Jennings County High School, N. Vernon, Indiana

4 IDENTIFICATION

DESCRIBE VIEW, DIRECTION, ETC. IF DISTRICT, GIVE BUILDING NAME & STREET

рното no. 13 % ДУ

The photo was taken from the north facing south.



UNITED STATES DEPARTMENT OF THE INTERIOR NATIONAL PARK SERVICE

NATIONAL REGISTER OF HISTORIC PLACES PROPERTY PHOTOGRAPH FORM

FOR NPS USE ONLY

RECEIVED APR 1 1976

DATE ENTERED AUG 2 7 1976

SEE INSTRUCTIONS IN HOW TO COMPLETE NATIONAL REGISTER FORMS

TYPE ALL ENTRIES -- ENCLOSE WITH PHOTOGRAPH

1 NAME

HISTORIC

Vernon Historic District

AND/OR COMMON

Vernon Baptist Tower

2 LOCATION

CITY, TOWN

_VICINITY OF

Jennings

STATE Indiana

3 PHOTO REFERENCE

PHOTO CREDIT

Don Bland'

Vernon

DATE OF PHOTO 4-9-75


NEGATIVE FILED AT Jennings County High School, N. Vernon, Indiana

4 IDENTIFICATION

DESCRIBE VIEW, DIRECTION, ETC. IF DISTRICT, GIVE BUILDING NAME & STREET

рното No. 14 4/19

Photo was taken from the north facing south.



NATIONAL PARK SERVICE

NATIONAL REGISTER OF HISTORIC PLACES PROPERTY PHOTOGRAPH FORM

FOR NPS USE ONLY RECEIVED APR 1 1976 AUG 2 7 1976 DATE ENTERED

SEE INSTRUCTIONS IN HOW TO COMPLETE NATIONAL REGISTER FORMS

NAME

HISTORIC

Vernon Historic District

Jennings County Courthouse

LOCATION

AND/OR COMMON

CITY, TOWN

VICINITY OF

Jennings

DATE OF PHOTO 4-9-75

COUNTY

Indiana

STATE

PHOTO REFERENCE PHOTO CREDIT

Vernon

Donn Bland

TYPE ALL ENTRIES -- ENCLOSE WITH PHOTOGRAPH

NEGATIVE FILED AT Jennings County High School, N. Vernon, Indiana

IDENTIFICATION

DESCRIBE VIEW, DIRECTION, ETC. IF DISTRICT, GIVE BUILDING NAME & STREET

РНОТО NO. 15 € This photo was taken from the east, across Pike Street, facing west at a slight northeast angle.



UNITED STATES DEPARTMENT OF THE INTERIOR NATIONAL PARK SERVICE

NATIONAL REGISTER OF HISTORIC PLACES PROPERTY PHOTOGRAPH FORM

RECEIVED APR 1 1976

DATE ENTERED AUG 2 7 1976

SEE INSTRUCTIONS IN HOW TO COMPLETE NATIONAL REGISTER FORMS
TYPE ALL ENTRIES ENCLOSE WITH PHOTOGRAPH

1 NAME

HISTORIC

Vernon Historic District

AND/OR COMMON

General Foster Residence

2 LOCATION

CITY, TOWN

Vernon

__VICINITY OF

COUNTY Jennings STATE Indiana

PHOTO REFERENCE

PHOTO CREDIT

Donn Bland

DATE OF PHOTO 4-9-75

NEGATIVE FILED AT Jennings County High School, N. Vernon, Indiana

4 IDENTIFICATION

DESCRIBE VIEW, DIRECTION, ETC. IF DISTRICT, GIVE BUILDING NAME & STREET

рното NO. 16 4 19

Photo taken from a southwest direction facing northeast.



UNITED STATES DEPARTMENT OF THE INTERIOR NATIONAL PARK SERVICE

NATIONAL REGISTER OF HISTORIC PLACES PROPERTY PHOTOGRAPH FORM

RECEIVED APR 1 1976

AUG 2 7 1976

SEE INSTRUCTIONS IN HOW TO COMPLETE NATIONAL REGISTER FORM	
TYPE ALL ENTRIES ENCLOSE WITH PHOTOGRAPH	

1 NAME

HISTORIC

Vernon Historic District

AND/OR COMMON

Vernon Christian Church

2 LOCATION

CITY, TOWN

_VICINITY OF

COUNTY Jennings STATE Indiana

PHOTO REFERENCE

Vernon

PHOTO CREDIT

Donn Bland

DATE OF PHOTO 4-9-75

NEGATIVE FILED AT Jennings County High School, N. Vernon, Indiana

4 IDENTIFICATION

DESCRIBE VIEW, DIRECTION, ETC. IF DISTRICT, GIVE BUILDING NAME & STREET

РНОТО NO. 17 М

Photo taken from the west facing east.



Form No. 10-301a (Rev. 10-74) UNITED STATES DEPARTMENT OF THE INTERIOR FOR NPS USE ONLY NATIONAL PARK SERVICE NATIONAL REGISTER OF HISTORIC PLACES PROPERTY PHOTOGRAPH FORM

RECEIVED APR 1 AUG 27 1976 DATE ENTERED SEE INSTRUCTIONS IN HOW TO COMPLETE NATIONAL REGISTER FORMS

NAME

HISTORIC

AND/OR COMMON

Vernon Historic District

Jacob Clinton Residence

LOCATION CITY, TOWN

Vernon

VICINITY OF

COUNTY

STATE Indiana

PHOTO REFERENCE PHOTO CREDIT Donn Bland

NEGATIVE FILED AT Jennings County High School, N. Vernon, Indiana

corner of Brown and Montgomery Sts.


TYPE ALL ENTRIES -- ENCLOSE WITH PHOTOGRAPH

Jennin &

DATE OF PHOTO 4-9-75

IDENTIFICATION

DESCRIBE VIEW, DIRECTION, ETC. IF DISTRICT, GIVE BUILDING NAME & STREET PHOTO NO. 18 419 Photo taken from a northeast angle facing northwest across Brown St. Across from this structure are three beautiful federal homes on each



UNITED STATES DEPARTMENT OF THE INTERIOR
NATIONAL PARK SERVICE

NATIONAL REGISTER OF HISTORIC PLACES PROPERTY PHOTOGRAPH FORM

FOR NPS USE ONLY

RECEIVED APR 1 1976

AUG 2 7 1976

SEE INSTRUCTIONS IN HOW TO COMPLETE NATIONAL REGISTER FORMS

TYPE ALL ENTRIES -- ENCLOSE WITH PHOTOGRAPH

1 NAME

HISTORIC

Vernon Historic District

AND/OR COMMON Railroad Underpass

2 LOCATION

PHOTO CREDIT

CITY, TOWN

_VICINITY OF

COUNTY Jennings

DATE OF PHOTO 4-9-75

DATE ENTERED

Indiana

STATE

3 PHOTO REFERENCE

Donn Bland

Vernon

and

NEGATIVE FILED AT Jennings County High School, N. Vernon, Indiana

4 IDENTIFICATION

DESCRIBE VIEW, DIRECTION, ETC. IF DISTRICT, GIVE BUILDING NAME & STREET

the

Photo taken on Pike St. directly facing north looking into the Vernon business district.