


> UNITED STATES DEPARTMENT OF THE INTERIOR NATIONAL PARK SERVICE

NATIONAL REGISTER OF HISTORIC PLACES PROPERTY PHOTOGRAPH FORM



SEE INSTRUCTIONS IN HOW TO COMPLETE NATIONAL REGISTER FORMS TYPE ALL ENTRIES -- ENCLOSE WITH PHOTOGRAPH

1	N	A	N	1H

HISTORIC · J A RANCH

AND/OR COMMON

Goodnight . . . Ranch



LOCATION

CITY. TOWN Palo Duro

VICINITY OF

TexasSTATE

ArmstrongCOUNTY

July 1975

PHOTO REFERENCE

PHOTO CREDIT

Joseph Scott Mendinghall

DATE OF PHOTO

NEGATIVE FILED AT

Historic Sites Survey, Washington, D.C.

IDENTIFICATION

DESCRIBE VIEW, DIRECTION, ETC. IF DISTRICT, GIVE BUILDING NAME & STREET

Overview of the ranch, looking south.

РНОТО NO. 4



> UNITED STATES DEPARTMENT OF THE INTERIOR NATIONAL PARK SERVICE

NATIONAL REGISTER OF HISTORIC PLACES PROPERTY PHOTOGRAPH FORM

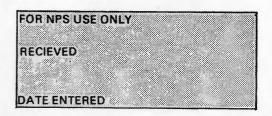
FOR NPS USE C	NLY		
RECIEVED			
DATE ENTERED			

ND/OR COM	MON Goodnight Ranc	h		
LOCAT	TION			
ITY, TOWN	Palo Duro	VICINITY OF	STATE Texas	COUNTY Armstrong
РНОТС	REFERENCE			
HOTO CREDI	T Joseph Scott Mend	inghall	DATE OF PHOTO	July 1975
EGATIVE FIL		es Survey, Washing	ton, D.C.	



> UNITED STATES DEPARTMENT OF THE INTERIOR NATIONAL PARK SERVICE

NATIONAL REGISTER OF HISTORIC PLACES PROPERTY PHOTOGRAPH FORM



SEE INSTRUCTIONS IN HOW TO COMPLETE NATIONAL REGISTER FORMS TYPE ALL ENTRIES -- ENCLOSE WITH PHOTOGRAPH

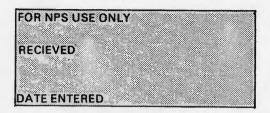
AND/OR COMMON		
Goodnight Ranch		
LOCATION		
CITY, TOWNVICINITY OFVICINITY OF	STATE Texas	COUNTY Armstrong
PHOTO REFERENCE		
PHOTO CREDIT	DATE OF PHOT	
Joseph Scott Mendinghall NEGATIVE FILED AT		July 1975
Historic Sites Survey, Washing	ton .D.C.	

The Ranch House, east (front) facade, looking north.



> UNITED STATES DEPARTMENT OF THE INTERIOR NATIONAL PARK SERVICE

NATIONAL REGISTER OF HISTORIC PLACES PROPERTY PHOTOGRAPH FORM



NAME				
HISTORIC	A RANCH			
AND/OR COMMON Goodnight	0 / Ranch			
LOCATION	N			
CITY, TOWN Palo	o Duro	VICINITY OF	STATE Texas	COUNTY Armstrong
PHOTO RE	EFERENCE	4		
PHOTO CREDIT	Joseph Scott Me	endinghall	DATE OF PHOT	o July 1975
	Historic Sites	Survey, Washingt	on, D.C.	
IDENTIFIC	CATION			
	Section, ETC. IF DISTRICT. GIV		T	РНОТО НО. 3



> UNITED STATES DEPARTMENT OF THE INTERIOR NATIONAL PARK SERVICE

NATIONAL REGISTER OF HISTORIC PLACES PROPERTY PHOTOGRAPH FORM


FOR NF	SUSE	ONLY		
RECIEV	(FD)			
INCOL.				
DATE E	NTERE	0		

HISTORIC J A RANCH		
AND/OR COMMON Goodnight Ranch		
LOCATION		
CITY. TOWNVICINITY OFVICINITY OF	state Texas	COUNTY Armstrong
PHOTO REFERENCE		
PHOTO CREDIT	DATE OF PHOTO	
Joseph Scott Mendinghall		July 1975
NEGATIVE FILED AT		
Historic Sites Survey, Washi	ngton, D.C.	
IDENTIFICATION		
I DESCRIBE VIEW, DIRECTION, ETC. IF DISTRICT, GIVE BUILDING NAME & ST	TREET	PHOTO NO.
DESCRIBE VIEW DIRECTION FTC IF DISTRICT GIVE BUILDING NAME & ST	INEEI	PHUIUNO.



> UNITED STATES DEPARTMENT OF THE INTERIOR NATIONAL PARK SERVICE

NATIONAL REGISTER OF HISTORIC PLACES PROPERTY PHOTOGRAPH FORM



1 NAME				
HISTORIC .	A RANCH			
AND/OR COMMON Goodnight	. Ranch	1		
2 LOCATIO	N			
CITY, TOWN Pal	lo Duro	VICINITY OF	STATE Texas	Armstrong
B PHOTO RI	EFERENCE			
PHOTO CREDIT	Joseph Scott	Mendinghall	DATE OF PHOTO	July 1975
NEGATIVE FILED AT	Historic Sit	es Survey, Washing	ton, D.C.	
IDENTIFIC	CATION			
DESCRIBE VIEW, DIR	ECTION, ETC. IF DISTRIC	GIVE BUILDING NAME & STREE	ET	РНОТО НО.
The Bunk Hous	se, west and no	orth facades, looki	ng southeast.	N



> UNITED STATES DEPARTMENT OF THE INTERIOR NATIONAL PARK SERVICE

NATIONAL REGISTER OF HISTORIC PLACES PROPERTY PHOTOGRAPH FORM

FOR NPS	USE C	DNLY		
RECIEVE	D'			
	×			
DATEEN	TERER			

SEE INSTRUCTIONS IN HOW TO COMPLETE TYPE ALL ENTRIES ENCLOSE W		
NAME		
HISTORIC J.A. RANCH		
AND/OR COMMON Goodnight Ranch		
LOCATION		
CITY, TOWNVICINITY OFVICINITY OF	STATE Texas	Armstrong
PHOTO CREDIT Joseph Scott Mendinghall	DATE OF PHOT	ro July 1975
NEGATIVE FILED AT Historic Sites Survey, Washington	n, D.C.	

IDENTIFICATION

DESCRIBE VIEW, DIRECTION, ETC. IF DISTRICT, GIVE BUILDING NAME & STREET

Ranch hands house, rear, looking west.

PHOTO NO.



> UNITED STATES DEPARTMENT OF THE INTERIOR NATIONAL PARK SERVICE

NATIONAL REGISTER OF HISTORIC PLACES PROPERTY PHOTOGRAPH FORM

FOR NPS US	E ONLY	,	
RECIEVED			
IL OIL I LL			
DATE ENTER	IED		

SEE INSTRUCTIONS IN HOW TO COMPLETE NATIONAL REGISTER FORMS TYPE ALL ENTRIES -- ENCLOSE WITH PHOTOGRAPH


HISTORIC	JA RANCH				
AND/OR COMMON Goodni	ight . Ranch				
LOCATIO	N				
CITY, TOWN Pal	o Duro	VICINITY OF	state Texas	COUNTY Armstrong	
PHOTO RE	EFERENCE			- 4	
PHOTO CREDIT	Joseph Scott Mendinghall		DATE OF PHOTO	DATE OF PHOTO July 1975	
NEGATIVE FILED AT	Historic Si	es Survey, Washing	ton, D.C.		

DESCRIBE VIEW. DIRECTION. ETC. IF DISTRICT. GIVE BUILDING NAME & STREET Modern Ranch Hands house, looking north.



> UNITED STATES DEPARTMENT OF THE INTERIOR NATIONAL PARK SERVICE

NATIONAL REGISTER OF HISTORIC PLACES PROPERTY PHOTOGRAPH FORM




1 NAME				
HISTORIC J A RANCH				
AND/OR COMMON Goodnight Ranch				
2 LOCATION				
CITY, TOWN Palo Duro	VICINITY OF	STATE Texas	Armstrong	
3 PHOTO REFERENCE				
PHOTO CREDIT Joseph Scott Mendinghall		DATE OF PHO	DATE OF PHOTO July 1975	
NEGATIVE FILED AT Historic Sit	es Survey, Washing	ton, D.C.		
4 IDENTIFICATION				
DESCRIBE VIEW, DIRECTION, ETC. IF DISTRIC	T, GIVE BUILDING NAME & STREE	T	РНОТО НО.	
The Post Office, looki	ng northeast.		/	



> UNITED STATES DEPARTMENT OF THE INTERIOR NATIONAL PARK SERVICE

NATIONAL REGISTER OF HISTORIC PLACES PROPERTY PHOTOGRAPH FORM



SEE INSTRUCTIONS IN HOW TO COMPLETE NATIONAL REGISTER FOR	MS
TYPE ALL ENTRIES ENCLOSE WITH PHOTOGRAPH	


1 NAME				
HISTORIC	A. RANCH			
AND/OR COMMON Goodnight	Ranch			
2 LOCATION	N			
CITY, TOWN . Palo	o Duro	VICINITY OF	Texas	Armstrong
B PHOTO RE	FERENCE			
PHOTO CREDIT	Joseph Scott	Mendinghall	DATE OF PHOT	⁰ July 1975
NEGATIVE FILED AT	Historic Site	es Survey, Washing	ton, D.C.	
4 IDENTIFIC	CATION			
DESCRIBE VIEW, DIRE	CTION, ETC. IF DISTRICT	, GIVE BUILDING NAME & STRE	ET	PHOTO NO.

The Garage, looking northeast.



UNITED STATES DEPARTMENT OF THE INTERIOR NATIONAL PARK SERVICE

NATIONAL REGISTER OF HISTORIC PLACES PROPERTY PHOTOGRAPH FORM



NAME					
HISTORIC	A. RANCH				
AND/OR COMMON Goodnigh	nt Ranch				
LOCATIO	N				
сіту, тоwn Pal	o Duro	VICINITY OF	state Texas	COUNTY Armstrong	
PHOTO RE	EFERENCE				
PHOTO CREDIT	Joseph Scott M	ſendinghall	DATE OF PHOTO	July 1975	
NEGATIVE FILED AT	Historic Sites Survey, Washington, D.C.				
IDENTIFIC	CATION				
DESCRIBE VIEW, DIRECTION, ETC. IF DISTRICT, GIVE BUILDING NAME & STREET			ET	PHOTO NO.	
Corral, north	side, looking s	southeast.		1	GP0 892.