

5-113/76 NPS Number arys Title: 差 Co. Loc. 116



#### UNITED STATES DEPARTMENT OF THE INTERIOR NATIONAL PARK SERVICE

### NATIONAL REGISTER OF HISTORIC PLACES PROPERTY PHOTOGRAPH FORM

FOR NPS	USE O	NLY			
RECIEVE	d DE(	3 0	1975		
DATE EN		MAY	13	1976	

#### SEE INSTRUCTIONS IN HOW TO COMPLETE NATIONAL REGISTER FORMS TYPE ALL ENTRIES -- ENCLOSE WITH PHOTOGRAPH

## 1 NAME

HISTORIC St. Mary's Historic District

AND/OR COMMON

2	LOCAT	ION			
	CITY, TOWN	St. Marys	VICINITY OF	STATE Georgia coun	TY Camden
3	РНОТС	REFERENCE		······································	
	PHOTO CREDIT	<sup>r</sup> David J. Kami	nsky	DATE OF PHOTO July 7, 1	.975
	NEGATIVE FILE	DAT Department	of Natural Resources		

## **IDENTIFICATION**

DESCRIBE VIEW, DIRECTION, ETC. IF DISTRICT, GIVE BUILDING NAME & STREET

Washington Oak & Pump, Presbyterian Church, view from Osborne Street looking N.W.

24/16

PHOTO NO.

GPO 892-454



#### UNITED STATES DEPARTMENT OF THE INTERIOR NATIONAL PARK SERVICE

### NATIONAL REGISTER OF HISTORIC PLACES PROPERTY PHOTOGRAPH FORM

FOR NPS	USE ONLY		
RECIEVED	DEC 3	0 1975	
DATE CNT	ERED MAY	1 3 1076	

#### SEE INSTRUCTIONS IN HOW TO COMPLETE NATIONAL REGISTER FORMS TYPE ALL ENTRIES -- ENCLOSE WITH PHOTOGRAPH

1 NAME	
HISTORIC St. Marys Historic District	
AND/OR COMMON	
2 LOCATION	
CITY, TOWN St. MarysVICINITY OF	STATE Georgia COUNTY Camden
<b>3 PHOTO REFERENCE</b>	
PHOTO CREDIT David J. Kaminsky	DATE OF PHOTO July 7, 1975
NEGATIVE FILED AT Department of Natural Resources	
4 IDENTIFICATION	341
DESCRIBE VIEW, DIRECTION, ETC. IF DISTRICT, GIVE BUILDING NAME & STREET	РНОТО NO.

Front and side elevations of Archibald Clarke House, Osborne Street, looking N.E.



the second when it will be that if it

NPS Number 5/13/76 Title: ans Loc. Canon L16



> UNITED STATES DEPARTMENT OF THE INTERIOR NATIONAL PARK SERVICE

### NATIONAL REGISTER OF HISTORIC PLACES PROPERTY PHOTOGRAPH FORM

FOR N	PS USE	ONLY		1	17.1
***				1	
RECE	VED D	EC 3 0	1975		
			157 5		
		MAY	131	976	
DATE	INTERE	D			

#### SEE INSTRUCTIONS IN HOW TO COMPLETE NATIONAL REGISTER FORMS TYPE ALL ENTRIES ENCLOSE WITH PHOTOGRAPH

VICINITY OF

## 1 NAME

HISTORIC St. Marys Historic District

AND/OR COMMON

## 2 LOCATION

CITY. TOWN St. Marys

## **3 PHOTO REFERENCE**

PHOTO CREDIT David J. Kaminsky

DATE OF PHOTO July 7, 1975

Camden

COUNTY

#### NEGATIVE FILED AT Department of Natural Resources

## **4 IDENTIFICATION**

DESCRIBE VIEW, DIRECTION, ETC. IF DISTRICT. GIVE BUILDING NAME & STREET Riverview Hotel, Osborne at Waterfront, looking N.W.

Sof 16

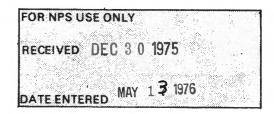
STATE Georgia

PHOTO NO.



> UNITED STATES DEPARTMENT OF THE INTERIOR NATIONAL PARK SERVICE

### NATIONAL REGISTER OF HISTORIC PLACES PROPERTY PHOTOGRAPH FORM



#### SEE INSTRUCTIONS IN HOW TO COMPLETE NATIONAL REGISTER FORMS TYPE ALL ENTRIES ENCLOSE WITH PHOTOGRAPH

## 1 NAME

HISTORIC St.	Marys	Historic	District
--------------	-------	----------	----------

AND/OR COMMON



## LOCATION

CITY, TOWN St. Marys	VICINITY OF	COUNTY
----------------------	-------------	--------

## **3 PHOTO REFERENCE**

PHOTO CREDIT David J. Kaminsky

DATE (	ОГ РНОТО	July	7,	1975

Camden

NEGATIVE FILED AT Department of Natural Resources

## **IDENTIFICATION**

DESCRIBE VIEW, DIRECTION, ETC. IF DISTRICT, GIVE BUILDING NAME & STREET Pratt-Gillican House, 401 Wheeler Street, looking N.E. PHOTO NO.

6 4/16

STATE Georgia



#### UNITED STATES DEPARTMENT OF THE INTERIOR NATIONAL PARK SERVICE

### NATIONAL REGISTER OF HISTORIC PLACES PROPERTY PHOTOGRAPH FORM

FOR NPS	USE OI	NLY			
RECIEVED	DEC	; 3 0	197	5	
DATE ENT	FRED	MAY	17	1976	

#### SEE INSTRUCTIONS IN HOW TO COMPLETE NATIONAL REGISTER FORMS TYPE ALL ENTRIES -- ENCLOSE WITH PHOTOGRAPH

## 1 NAME

HISTORIC St. Marys Historic District

AND/OR COMMON

<sup>2</sup> LOCATION			
CITY TOWN St. Marys	VICINITY OF	STATE Georgi	ia county Camden
<b>3 PHOTO REFEREN</b>	ICE		
PHOTO CREDIT David J.	Kaminsky	DATE OF PHOTO	July 7, 1975
NEGATIVE FILED AT Departm	ent of Natural Resources		
<b>4</b> IDENTIFICATION			
DESCRIBE VIEW, DIRECTION, ETC. II	DISTRICT, GIVE BUILDING NAME & STREET		PHOTO NO. Joh
Buddell House, Ready	Street, looking S.E.		




NPS Number ۹. Title: Loo. 14 16



> UNITED STATES DEPARTMENT OF THE INTERIOR NATIONAL PARK SERVICE

### NATIONAL REGISTER OF HISTORIC PLACES PROPERTY PHOTOGRAPH FORM



#### SEE INSTRUCTIONS IN HOW TO COMPLETE NATIONAL REGISTER FORMS TYPE ALL ENTRIES -- ENCLOSE WITH PHOTOGRAPH

### 1 NAME

HISTORIC St. Marys Historic District

AND/OR COMMON

VICINITY OF	STATE Georgia	COUNTY Came	len
	DATE OF PHOTO	July 7, 1975	
tural Resources			
	Itural Resources		

DESCRIBE VIEW, DIRECTION, ETC. IF DISTRICT, GIVE BUILDING NAME & STREET

Oliver Residence, 212 East Conyers Street, looking S.W.

PHOTO NO. 9 0/16



S. S. ( R. J.S.D. (a) (In: Inet ore of 12311218 VACIALIS. "The dien Whe dien 13 brown-12th 183 p igent 13 months.

#### Der Salveuvels Ses Enfans a la Memoire *de JOSEPH DESCL, IUX* Vela Catte departement de Therault

In South In the second second

#### In de la comis Informa a comis les regrets de la correportable pertr Ben Epeur bacente a barraria U neur quittar porte de l'Écour d'un merille a sonn

EN MEMOIRE DE MARGURUTE COMEAU VEUVE CARBON NEE DE ACCADU DÉCESSION ISED



A sha ha a wa wa and a sha was 5/13/76 NPS Number Title: St. Mary The - CO. Yer. Loc. View of growing at - Oak 1 Contring. 10 mlil



> UNITED STATES DEPARTMENT OF THE INTERIOR NATIONAL PARK SERVICE

### NATIONAL REGISTER OF HISTORIC PLACES PROPERTY PHOTOGRAPH FORM

FOR NPS USE ON	4LY			
RECEIVED				
RECEIVED				
DATE ENTERED	MAY	13	1976	

#### SEE INSTRUCTIONS IN HOW TO COMPLETE NATIONAL REGISTER FORMS TYPE ALL ENTRIES -- ENCLOSE WITH PHOTOGRAPH

## 1 NAME

HISTORIC

St. Marys Historic District

AND/OR COMMON

City of St. Marys

## 2 LOCATION

	CITY, TOWN	St. Marys	VICINITY OF	COUNTY Camden	STATE Georgia	
3	РНОТО	REFERENCE				
	PHOTO CREDIT	David J. Kaminsky		DATE OF PHOTO	Summer 1975	
	NEGATIVE FILED	Department of Nat	ural Resources			
-						

## IDENTIFICATION

DESCRIBE VIEW, DIRECTION, ETC. IF DISTRICT, GIVE BUILDING NAME & STREET

Russell-Lovell House, 301 Wheeler St. Photographer facing north.

PHOTO NO. 11416



UNITED STATES DEPARTMENT OF THE INTERIOR NATIONAL PARK SERVICE

## NATIONAL REGISTER OF HISTORIC PLACES PROPERTY PHOTOGRAPH FORM

FORNPSL	ISE ON	ILY			
RECEIVED					
DATE ENT	ERED	MAY	1 7 197	6	

### SEE INSTRUCTIONS IN HOW TO COMPLETE NATIONAL REGISTER FORMS TYPE ALL ENTRIES -- ENCLOSE WITH PHOTOGRAPH

## 1 NAME

HISTORIC

St. Marys Historic District

AND/OR COMMON

City of St. Marys

## 2 LOCATION

St. Marys Camden Georgi	CITY, TOWN	VICINITY OF	COUNTY	STATE	
	St. Marys		Camden	Georgia	

## **PHOTO REFERENCE**

PHOTO CREDIT David J. Kaminsky

DATE OF PHOTO Summer 1975

NEGATIVE FILED AT Department of Natural Resources

## **IDENTIFICATION**

DESCRIBE VIEW, DIRECTION, ETC. IF DISTRICT, GIVE BUILDING NAME & STREET

Harris House, Osborne Street; photographer facing southeast.

PHOTO NO. 120/16



#### UNITED STATES DEPARTMENT OF THE INTERIOR NATIONAL PARK SERVICE

## NATIONAL REGISTER OF HISTORIC PLACES **PROPERTY PHOTOGRAPH FORM**

FOR NPS USE ON	ILY	
RECEIVED		
	2	
DATE ENTERED	MAY 1 ₹ 1976	

PHOTO NO. 13 0/ 16

### SEE INSTRUCTIONS IN HOW TO COMPLETE NATIONAL REGISTER FORMS TYPE ALL ENTRIES -- ENCLOSE WITH PHOTOGRAPH

### NAME

HISTORIC

St. Marys Historic District

AND/OR COMMON City of St. Marys

## **LOCATION**

	CITY, TOWN	St.	Marys	VICINITY OF	COUNTY Camden	·.	STATE Georgia	
3	РНОТО	REF	FERENCE					
	PHOTO CREDIT	AT	id J. Kaminsky		DATE OF PHOTO	Su	mmer 1975	

## **IDENTIFICATION**

DESCRIBE VIEW, DIRECTION, ETC. IF DISTRICT, GIVE BUILDING NAME & STREET Osborne Street; view to river from above Conyers St. looking south.



> UNITED STATES DEPARTMENT OF THE INTERIOR NATIONAL PARK SERVICE

### NATIONAL REGISTER OF HISTORIC PLACES PROPERTY PHOTOGRAPH FORM

FOR NPS USE ON	ILY			
RECEIVED				
DATE ENTERED	MAY	13	1976	

#### SEE INSTRUCTIONS IN HOW TO COMPLETE NATIONAL REGISTER FORMS TYPE ALL ENTRIES -- ENCLOSE WITH PHOTOGRAPH

## 1 NAME

HISTORIC

St. Marys Historic District

AND/OR COMMON City of St. Marys

## 2 LOCATION

	CITY, TOWN	St.	Marys	VICINITY OF	COUNTY Camden	STATE Georgia	
3	РНОТО	RE	FERENCE				
	PHOTO CREDIT	Dav	id J. Kamin	sky	DATE OF PHOTO	Summer 1975	
	NEGATIVE FILE	о ат Dep	t. of NAtur	al Resources			
							-

## IDENTIFICATION

DESCRIBE VIEW. DIRECTION. ETC. IF DISTRICT. GIVE BUILDING NAME & STREET PHOTO NO. 1 4 m/ 16 Ready Street looking south; showing Flood-Todd House, 502 Ready St.



> UNITED STATES DEPARTMENT OF THE INTERIOR NATIONAL PARK SERVICE

### NATIONAL REGISTER OF HISTORIC PLACES PROPERTY PHOTOGRAPH FORM

FOR NE	<b>PS USE</b>	ONLY			
RECEIN	(ED				
meden					
DATE E	NTERE	n 1	1 YAY	3 1976	

### SEE INSTRUCTIONS IN HOW TO COMPLETE NATIONAL REGISTER FORMS TYPE ALL ENTRIES -- ENCLOSE WITH PHOTOGRAPH

## 1 NAME

HISTORIC

St. Marys Historic District

AND/OR COMMON City of St. Marys

LOCATION			1
CITY TOWN St. MarysVICINITY OF	COUNTY Camden	STATE Georgia	
PHOTO REFERENCE			
PHOTO CREDIT David J. Kaminsky	DATE OF PHOTO	Summer 1975	
NEGATIVE FILED AT Dept. of Natural Resources			

## **IDENTIFICATION**

DESCRIBE VIEW, DIRECTION, ETC. IF DISTRICT, GIVE BUILDING NAME & STREET

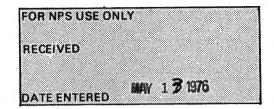
Spencer House, northeast corner of Bryant and Osborne Sts.

PHOTO NO.



UNITED STATES DEPARTMENT OF THE INTERIOR NATIONAL PARK SERVICE

## NATIONAL REGISTER OF HISTORIC PLACES PROPERTY PHOTOGRAPH FORM



Summer 1975

SEE INSTRUCTIONS IN HOW TO COMPLETE NATIONAL REGISTER FORMS TYPE ALL ENTRIES -- ENCLOSE WITH PHOTOGRAPH

# HISTORIC

St. Marys Historic District

AND/OR COMMON City of St. Marys

## 2 LOCATION

	CITY, TOWN	St.	Marys	VICINITY OF Car	COUNTY mden	STATE Georgia
_						

DATE OF PHOTO

## **PHOTO REFERENCE**

PHOTO CREDIT

David J. Kaminsky

NEGATIVE FILED AT

Dept. of Natural Resources

## **IDENTIFICATION**

DESCRIBE VIEW, DIRECTION, ETC. IF DISTRICT, GIVE BUILDING NAME & STREET

View north on wheeler St. from Pratt Gillican House

PHOTO NO. 16 - 16



















