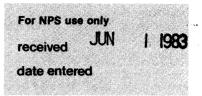
United States Department of the Interior National Park Service

National Register of Historic Places Inventory—Nomination Form



See instructions in *How to Complete National Register Forms* Type all entries—complete applicable sections

1. Name

historic	James Webst	ter House	2					
and/or common	Vine Hill Y	preferre	ed)	• 7• •				
2. Loca								
street & number	Sawdust Rea	¥d ,	,			N/ <u>A</u>	not for pub	lication
city, town	Cross Brid	jes vie	<u>, X</u> viciı	nity of				
state	Tennessee	code	047	county	Maury		code	119
3. Clas	sificatio	n						
Category district X building(s) structure site object	Ownership _X_public private both Public Acquisiti N/A in process being conside	on Ad	tatus X occupied unoccup work in p ccessible X yes: rest yes: unr no	bied progress tricted	Present Us _X_ agricultu commer educatio entertain governn industria military	ure Icial Ional Inment Inent	_X museur park private religiou scientif transpo other:	residence s ic
4. Own	er of Pro	perty	7					
name	Maury Count			iety				
street & number	P. 0. Box 1	47						
city, town	Columbia	N	I/A vicir	nity of		state	Tennessee	38401
5. Loca	tion of L				n		· · · · · · · · · · · · · · · · · · ·	
courthouse, regis	try of deeds, etc.	Maury Co	ounty Cou	irthouse				
street & number		Public S	quare					
city, town		Columbia				state	Tennessee	38401
6. Repr	esentati	on in	Exis	ting S	Surveys	;		
title	Maur Surv	ry County /ey		as this prop	erty been deter	mined eli	gible? y	es <u>X</u> no
date	Augı	ust 1982			federal	_X_ stat	e county	local
depository for su	rvey records Sout	:h Centra	1 Tennes	see Deve	lopment Dist	rict		
city, town	Colu	umbia				state	Tennessee	38401

7. Description

Con	dition

Condition		Check one
X_excellent	deteriorated	unaltered
good	ruins	X altered
fair	unexposed	

Check one X original site moved date _

Describe the present and original (if known) physical appearance

Vine Hill is a large frame residence atop a minor spur at the Western Highland Rim. Built approximately in 1836, the house is an excellent example of the vernacular interpretation of Greek Revival architecture and one of the earliest of the style in Maury County. It is a cross-axial house, four major rooms over four with cross halls communicating between them. The house is massive, sixty-feet square, with two-story pedimented porticos centered on the east (front) and south elevations. Door and windows are accented with Greek Revival trim. There are four inset brick chimneys and a combination hipped and gable roof. The main house outbuildings. The setting is unique; the house is surrounded by several of its early was well-sited and commands the local horizon. Although the view is open for miles in most directions, there are no visible intrusions.

Vine Hill is located off the western side of the Cross Bridges - Sawdust Road, 24 miles north of the village of Cross Bridges. The house and outbuildings occupy a 2912 acre lot, the surviving remnant of the original 430 acre farm. The bulk of the property remains in use as pasture land, enclosed in part by original dry stone walls; the grounds retain elements of the original landscape plantings, a formal garden and the original road.

Three bays square, the main house is built of poplar, covered with weatherboard siding, and sits on a foundation of limestone piers with brick between. There are four brick chimneys (with eight fireplace openings) set inside the north and south walls. The front of the house has a hipped roof; two gables extend to the rear. Part of the roof is covered with replacement cedar shingles; part is of composition shingles, not very visible from the ground. Windows are of a 6/6 configuration with movable exterior louvered shutters.

The front of the house faces east. Its most prominent feature is a monumental portico supported by four square pillars connected at floor level by a simple balustrade. The pillars are panelled with simple moldings forming the capitals. A plain entablature is topped with a pediment with a raking cornice; the tympanum is covered with weatherboard. The front doorway in the central bay is flanked by two primitive Ionic pilasters with volutes formed from single bent poplar boards. The double-leaf doors are surrounded by sidelights and are surmounted by a transom. The surrounds feature bulls-eye cornerblocks and fluted connecting members.

The south elevation also has a central pedimented portico, this one having a balcony. Four panelled pillars have neck molds and panelled capitals supporting a deep entabulature; the pediment has a raking cornice and a weatherboarded tympanum.

The north elevation is less elaborate. There are three bays, with double-leaf doors flanked by sidelights centered on the wall. A one-story pedimented porch supported by two square pillars protects the entry.

The west elevation is the rear of the house. It is three bays wide, with doors on the first floor and 6/6 sash windows on the second. The central doorway has sidelights and a transom. A one-story shed porch, added during restoration, runs the full length of the facade.

NPS Form 10-900-a (3-82)				OMB No. 1024-0018 Exp. 10-31-84
United States National Park Se	Department of the ervice	e Interior		For NPS use only
		Historic Plac	es	received
Inventory-	-Nominatio	on Form		date entered
Continuation sheet	Vine Hill	Item number	7	Page 2

Important interior features include: two grand halls roughly 60' x 16', two cross halls with dogleg stairs, original built-in closets with panel doors in the bedrooms and double doors in the library, and all eight original mantels. Interior doors and other millwork are walnut; the flooring is ash.

Structurally the house has been altered by a small bathroom attached to the southwest corner of the rear of the house. It is a small lean-to shed, framed with weatherboards matching the house's exterior walls. It is unobtrusive and reversible; it could be removed without requiring major reconstruction.

Directly behind the house is a detached frame kitchen, one bay wide with a gabled roof. The building rests on a brick foundation with a full cellar below. There is a large stone chimney on the north side. The massive fireplace and mantel are original; the floor has been replaced.

Also on the property is a large frame crib barn, built about 1900. It is two and one half stories tall and has three loading bays. It has its original in-framing, latticework, and bonnet on the east side. The structure is in fair condition.

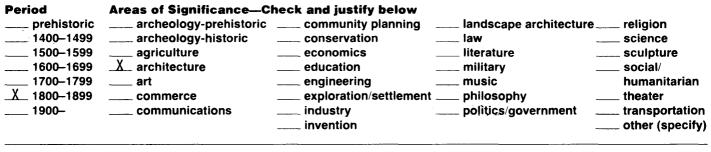
A small tenant house, built about 1900, is 120 yards west of the main house. It is one bay wide, two rooms deep, and has a loft above. An original shed section at the rear has been fitted as a kitchen and bath. There is a large limestone chimney of excellent work on the south side.

A cinder-block dairy barn has been converted into a caretaker cottage; it dates from the 1940s. Its effect is generally intrusive.

The large original icehouse is just behind the kitchen. It is in poor condition, partially collapsed.

The setting is integral to the property. A stong effort has been made to preserve the area as a conservation area. The property is protected by a covenant, as are the adjoining farms.

8. Significance



Specific dates ca. 1836

Builder/Architect Unknown

2

Statement of Significance (in one paragraph)

Vine Hill, the James Webster House, is nominated under National Register criteria B and C for its local significance to Maury County through its connection with early settlers of the county and its architectural distinction. A large frame farm house dating from 1836, the building is noteworthy in part for its association with the Webster family, in particular James Webster, who were important people in the settlement of the Cross Bridges area, originally Webster's Mill, and the western part of Maury County. The house is one of the finest frame examples of the Greek Revival style of architecture in southern Middle Tennessee, and is important in tracing the development of the style in the region.

Vine Hill was the home of James Henry Webster, son of Jonathan Webster, an early pioneer and Revolutionary War veteran who settled the Cross Bridges area in 1807. James Webster was the first white child born in Maury County after its creation. The Webster family formed a powerful farming and milling empire in the area by 1840. Vine Hill was one of the major farms, listed as 418 acres in the 1860 Agricultural Census. Cotton, wheat, and livestock were the primary farm products. Thoroughbred race horses were raised on the farm, which had its own racetrack, and the farm was the first in Maury County to use (Mule trading was a major industry in Maury County until World War II, and the mules. county seat, Columbia, still calls itself the Mule Capital of the World.) The farm's value was assessed at \$51,005 in 1860. Besides Vine Hill, James Webster farmed extensive holdings in neighboring Lewis County, in Arkansas, and in Mississippi. Vine Hill was divided and much reduced after the Civil War. The main house was altogether abandoned in the early part of the twentieth century and was used for a while as a tobacco barn. It fell into an advanced state of deterioration before restoration in the 1960s. Todav the farm is an excellent example of an early self-sufficient farm, or plantation. The site retains several of its early outbuildings, and the surrounding farmlands are protected by restrictive covenants. The farm and these protected lands form an important conservation area.

Four of Jonathan Webster's sons built homes in the area. Of these only two remain, Vine Hill and the George Webster House, a two-story brick building constructed in 1844. The modest brick house built by Jonathan Webster around 1808 and enlarged around 1826 also still stands in the Cross Bridges vicinity.

Architecturally, the house is one of the most interesting in south central Tennessee. Its unique cross-axial arrangement allows the central hall to run the full length of the house. Vine Hill retains virtually all of its original interior detailing, including original built-in closets, dogleg stairs in the side halls, all eight original mantels, and original doors and floors.

9. Major Bibliographical References

Maury County Historical Society. Visitor information sheet on Vine Hill, n.d.

Sowell, Mary Webster. Early Cross Bridges and the Websters. Columbia, Tennessee, 1969.

10. Geographical Data

Acreage of nominat	ed property29.50 acres
Quadrangle name _	Williamsport, Tennessee
UT M References	

Quadrangle scale 1:24000

A 1 6 Zone	4 8 0 9 10 Easting	3 9 4 4 7 8 0 Northing
c] ₁ 6	4 8 0 5 1 0	3 9 4 4 3 0 0
E		
G		

B 1 6 Zone	4 8 0 8 5 0 Easting	3,9,4,4,2,8,0 Northing
D 1 6	4 8 0 5 6 0	3944800
F		
н		

Verbal boundary description and justification


See Continuation Sheet

List all states	N/A	code	N/A	county	N/A	code	N/A
state	N/A	code	N/A	county	N/A	code	N/A
	m Prepar		y	ocumy			÷
name/title	Richard H. Qui	n					
organization	South Central Development Di		ee		date	January 1983	
street & number	P. O. Box 1346				telephone	(615) 381-2040	
city or town	Columbia				state	Tennessee 3840)]
	gnificance of this pro			ate is:	n Offic	er Certific	atio
The evaluated signate As the designate 665), I hereby no according to the	gnificance of this pro næional d State Historic Prese	perty with state ervation O for inclusion res set form	in the sta X fficer for on in the th by the	ate is: local r the National e National Reg National Par	Historic Preser lister and certif k Service.	vation Act of 1966 (Put y that it has been evalu	olic Law
The evaluated signate As the designate 665), I hereby not according to the Deputy	gnificance of this pro n@ional d State Historic Prese minate this property f	perty with state ervation O for inclusion res set form	in the sta X fficer for on in the th by the	ate is: local r the National e National Reg National Par	Historic Presen	rvation Act of 1966 (Put	olic Law
The evaluated signate As the designate 665), I hereby not according to the Deputy State Historic Pre	gnificance of this pro n Rional d State Historic Prese minate this property f criteria and procedur	perty with state ervation O for inclusion res set forf unature (in the sta <u>X</u> fficer for on in the th by the	ate is: local r the National e National Reg National Par Leff	Historic Presen lister and certif k Service. Haye	rvation Act of 1966 (Put	olic Law
The evaluated signate As the designate 665), I hereby not according to the Deputy State Historic Pre- title Executiv For NPS use	gnificance of this pro n Rional d State Historic Prese minate this property f criteria and procedur eservation Officer sig re Director, Ten	perty with state ervation O for inclusion res set for inature (inessee	in the sta <u>X</u> fficer for on in the th by the Wey Histor	ate is: local r the National Pational Reg National Par Mathematical Commi- rical Commi-	Historic Preser ister and certif k Service. Hayen ission	rvation Act of 1966 (Put y that it has been evalu	olic Law
The evaluated signate 665), I hereby not according to the Deputy State Historic Pro- title Executiv For NPS use I hereby ce	gnificance of this pro n Rional d State Historic Prese minate this property f criteria and procedur eservation Officer sig ve Director, Ten only	perty with state ervation O for inclusion res set for inature (inessee	in the sta <u>X</u> fficer for on in the th by the Wey Histor	ate is: local r the National Pational Reg National Par Mathematical Commi- rical Commi-	Historic Preser ister and certif k Service. Hayen ission	evation Act of 1966 (Put y that it has been evalued date $\sqrt{1-83}$	olic Law

NPS Form 10-900-a (3-82)				OMB No. 1024-0018 Exp. 10-31-84
United States E National Park Se	Department of the rvice	Interior		For NPS use only
National R	egister of H	listoric Place	es	received
Inventory-	-Nominatio	n Form		date entered
Continuation sheet	Vine Hill	Item number	8	Page 2

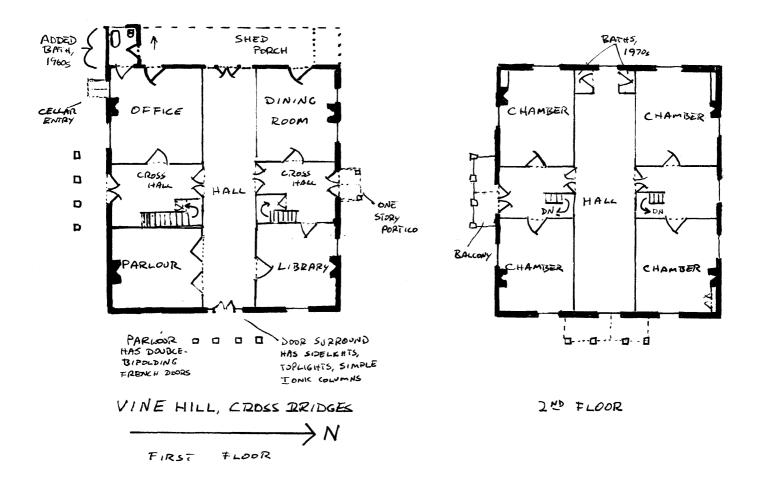
The building represents the early stages of the Greek Revival style in Middle Tennessee when simple vernacular residences were built with large porticos. These houses helped establish the fashion for the style which increasingly became more sophisticated and elaborate in the area during the 1840s and '50s in such buildings as Clifton Place and Rattle and Snap.

Vine Hill has been restored and is well maintained. It is open to the public as the home of the Maury County Historical Society.



Verbal Boundary Description and Justification

The house and outbuildings occupy a $29\frac{1}{2}$ acre site, the surviving remnant of the original 430 acre farm. The property is bounded on the east by Sawdust Road and on its other sides by adjoining farmland. The nominated acreage of $29\frac{1}{2}$ acres is included to protect the historical integrity of the house which is approximately located in the center of the property.



Vine Hill Sawdust Road Vic.: Cross Bridges, Maury Co., Tennessee

Floor Plan

