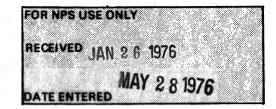



UNITED STATES DEPARTMENT OF THE INTERIOR NATIONAL PARK SERVICE

NATIONAL REGISTER OF HISTORIC PLACES PROPERTY PHOTOGRAPH FORM



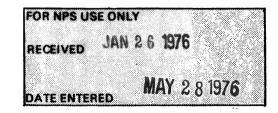
SEE INSTRUCTIONS IN HOW TO COMPLETE NATIONAL REGISTER FORMS TYPE ALL ENTRIES -- ENCLOSE WITH PHOTOGRAPH

| 1 | NAME | | 1.1.1.1.2. | | | |
|---|----------------------|--|------------------------|------------------|-----------------|------|
| | HISTORIC Hill G | rade School | | | | |
| | AND/OR COMMON | | | | | |
| 2 | LOCATIO | N | Sec. 19 | | | |
| | CITY. TOWN Marion | | VICINITY OF | COUNTY Marion | state Kansas | |
| 3 | PHOTO R | EFERENCE | | | | |
| | PHOTO CREDIT | Richard Pankratz | | DATE OF PHOTO | October 11, | L975 |
| | NEGATIVE FILED AT | Kansas State His | torical Scoiety | | - | |
| 4 | IDENTIFI | CATION | | | | |
| | DESCRIBE VIEW, DI | RECTION, ETC. IF DISTRICT, GI | VE BUILDING NAME & STR | EET | PHOTO NO. | 10/5 |
| | showir | View of the Hill Grade School from the West-Northwest, showing the west and north facades. The original 1873 portion of the building is to the right of the tower. | | | | · |



> UNITED STATES DEPARTMENT OF THE INTERIOR NATIONAL PARK SERVICE

NATIONAL REGISTER OF HISTORIC PLACES PROPERTY PHOTOGRAPH FORM



SEE INSTRUCTIONS IN HOW TO COMPLETE NATIONAL REGISTER FORMS TYPE ALL ENTRIES -- IENCLOSE WITH PHOTOGRAPH

1 NAME

HISTORIC

Hill Grade School

AND/OR COMMON

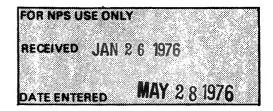
| 2 | LOCATION | | | | | |
|--------------------------|---|-------------------------|-----------|------------------|-----------------|--------|
| ÷. | CITY, TOWN Mari | DnVICINI | TY OF | COUNTY Marion | state Kansas | |
| 3 PHOTO REFERENCE | | | | | | |
| | PHOTO CREDIT R | ichard Pankratz | | DATE OF PHOTO | October 11, | 1975 |
| | NEGATIVE FILED AT | Kansas State Historica. | l Society | | | |
| 4 | IDENTIFICA | TION | | | | |
| | DESCRIBE VIEW, DIRECTION, ETC. IF DISTRICT, GIVE BUILDING NAME & STREET | | | | ΡΗΟΤΟ ΝΟ. | 2 2 25 |

View from the southwest showing the west facade of the Hill Grade School. The original portion is at the right.



> UNITED STATES DEPARTMENT OF THE INTERIOR NATIONAL PARK SERVICE

NATIONAL REGISTER OF HISTORIC PLACES PROPERTY PHOTOGRAPH FORM




SEE INSTRUCTIONS IN HOW TO COMPLETE NATIONAL REGISTER FORMS TYPE ALL ENTRIES -- ENCLOSE WITH PHOTOGRAPH

| 1 | NAME | - N. | | | ······································ |
|---|----------------|----------------|--|-----------------|--|
| | HISTORIC | Hill Grade Sch | 001 | | |
| | AND/OR COMM | ON | | | |
| 2 | LOCATI | ON | | | |
| , | CITY, TOWN | Marion | VICINITY OF | Marion | STATE Kansas |
| 3 | рното | REFERENCE | | | |
| | PHOTO CREDIT | Richard Pankra | atz | DATE OF PHOTO | October 11, 1975 |
| | NEGATIVE FILED | AT Kansas Stat | e Historical Society | | |
| 4 | IDENTI | FICATION | | | |
| | | | ct.GIVE BUILDING NAME & STREET east showing the north | and onet frando | PHOTO NO. 3.45 |



> UNITED STATES DEPARTMENT OF THE INTERIOR NATIONAL PARK SERVICE

NATIONAL REGISTER OF HISTORIC PLACES PROPERTY PHOTOGRAPH FORM



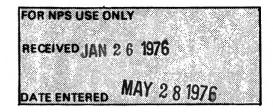
SEE INSTRUCTIONS IN HOW TO COMPLETE NATIONAL REGISTER FORMS TYPE ALL ENTRIES -- IENCLOSE WITH PHOTOGRAPH

| 1 | NAME | | | | | |
|---|----------------|----------------------------|--|------------------|-------------------|------|
| | HISTORIC | Hill Grade Sch | 001 | | | |
| | AND/OR COMMO | N | | | | |
| 2 | LOCATIO | ON | | | | |
| | CITY, TOWN | Marion | VICINITY OF | county Marion | state Kansas | |
| 3 | РНОТО І | REFERENCE | | | | |
| | PHOTO CREDIT | Richard Pankra | tz | DATE OF PHOTO | October 11, 19 | 75 |
| | NEGATIVE FILED | AT Kansas State | Historical Society | | | |
| 4 | IDENTIF | ICATION | | <u> </u> | | |
| | DESCRIBE VIEW, | DIRECTION, ETC. IF DISTRIC | T, GIVE BUILDING NAME & STREE | т | ΡΗΟΤΟ ΝΟ . | 44/5 |
| | | | ast showing the east building is to the | | | ~ |



UNITED STATES DEPARTMENT OF THE INTERIOR NATIONAL PARK SERVICE

NATIONAL REGISTER OF HISTORIC PLACES PROPERTY PHOTOGRAPH FORM



| | | S IN HOW TO COMPLET PE ALL ENTRIES IENCLO | | | |
|-------|---------------------------------------|--|---------------------|-----------------|-------|
| 1 NA | ME | | | | |
| HIST | ORIC Hill Gra | ade School | | | |
| AND | OR COMMON | ***** | | | |
| 2 LO | CATION | | | | |
| CITY, | TOWN Marion | VICINITY OF | COUNTY Marion | state Kansas | |
| 3 PH | IOTO REFERENCE | | - | | |
| РНОТ | TO CREDIT Richard Pankra | 1z | DATE OF PHOTO | October 11, | 1975 |
| NEGA | ATIVE FILED AT Kansas State | Historical Society | | | |
| 4 ID | ENTIFICATION | 1 | | | |
| DESC | CRIBE VIEW, DIRECTION, ETC. IF DISTRI | CT, GIVE BUILDING NAME & STREET | | PHOTO NO. | 5 7 5 |
| | View from the South | showing the south fa | cade, part of the o | original | • |

structure.