
United States Department of the Interior National Park Service

National Register of Historic Places Registration Form



NATIONAL REGISTER

This form is for use in nominating or requesting determinations of eligibility for individual properties or districts. See instructions in *Guidelines* for Completing National Register Forms (National Register Bulletin 16). Complete each item by marking "x" in the appropriate box or by entering the requested information. If an item does not apply to the property being documented, enter "N/A" for "not applicable." For functions, styles, materials, and areas of significance, enter only the categories and subcategories listed in the instructions. For additional space use continuation sheets (Form 10-900a). Type all entries.

1. Name of Property			
historic name Residential Ar		···	
other names/site number Buildir	ngs 28 to 33		
		·	
2. Location			Land for the blank of A
street & number Mammoth Cave	<u> National Park (MACA)</u>		not for publication NA
city, town Mammoth Cave		<u>l</u>	vicinity NA
state Kentucky code F	(Y county Edmonson	code 061	zip code 42259
3. Classification		·	
Ownership of Property	Category of Property	Number of Descu	rese within Preparty
			rces within Property
private	building(s)	Contributing	Noncontributing
public-local	X district		buildings
public-State	site		sites
X public-Federal	structure		structures
	object	7	objects
Alama and adapt the substitute and a state			Total
Name of related multiple property listing	ng: Nammoth Cave Nat'l Park		outing resources previously
HISCOITC RESOURCES OF M	rammoth cave Nat I Park	listed in the Natio	onal Register0
4. State/Federal Agency Certification	ation	· · · · · · · · · · · · · · · · · · ·	
	he National Historic Preservation Act of		
	mination of eligibility meets the document		
	and meets the procedural and profession		
In my opinion, the property Litrhee	its does not meet the National Regist	er criteria. 📖 See c	ontinuation sheet.
- CA 13260	A.A	·····	3/20 91
Signature of certifying official			Date
Namolia	M Elive		<u> </u>
State or Federal agency and bureau	,		
1	TO A BALL		
in my opinion, the property 🖾 mee	is does not meet the National Regist	er criteria. ∟ See c	ontinuation sheet.
Signature of commenting or other official	Povid I Morgan		<u>Jan. 8, 1991</u>
-			Date
	Officer, Kentucky Heritage Cou	ncil	
State or Federal agency and bureau			
5. National Park Service Certification	ation		
I, hereby, certify that this property is:			
) ,	
entered in the National Register. See continuation sheet.	Patille H	ndilla	5/8/a
	TOOCOOK 71	nous	— - 3/0/9/
determined eligible for the National			/
Register. See continuation sheet.			
determined not eligible for the			
National Register.	-		
removed from the National Besides			
removed from the National Registe			
other, (explain:)			
	Signature of the	Keeper	Date of Action
	/Ur orginalist of the	· · F - ·	

6. Function or Use					
Historic Functions (enter categories from instructions) Domestic:institutional housing	Current Functions (enter categories from instructions) Vacant/not in use				
	other:office space				
7. Description					
Architectural Classification (enter categories from instructions)	Materials (enter categories from instructions)				
other:NPS rustic	foundation <u>sandstone</u>				
	walls <u>weatherboard</u>				
	roof asphault shingle				
	other				

Describe present and historic physical appearance.

United States Department of the Interior National Park Service

National Register of Historic Places Continuation Sheet

·	Historic Resources of Mammoth Cave National Park, MP.
	Edmonson, Hart, and Barren Counties, Kentucky
Section number7 Page	Residential Area District

7. Description of present and historic physical appearance.

The Residential Area District is located approximately 3/4 mile southeast of Mammoth Cave National Park Headquarters. The district consists of six contributing buildings, residences #28-#33, and one contributing site, the "Circle" road which encircles the six houses.

The six houses in the Residential Area District were built by the Civilian Conservation Corps in 1937 during the development of Mammoth Cave National Park and are good examples of National Park Service rustic architecture. The residences are one story frame structures with rough-cut sandstone foundations, porch steps, walkways, and chimneys. The wood exterior walls have shiplap boarding on the lower portion of the building and board and batten on the upper part. Each house has an asphault shingled, gable roof, a screened or enclosed porch, and some simple decorative woodwork around the entrances.

The houses in the district represent two basic floor plans. The buildings of the one bedroom plan (Quarters #28, #30, #31) were constructed with four rooms and one bath. The rooms connecting the main houses to their garages, with four large windows in each, are called glassed porches. The front entrances of these houses are enclosed with screened porches (see figure 1). The buildings of the two bedroom plan (Quarters #29, #32, #33) were constructed with five rooms, one bath and a basement. The front entrances are unenclosed and the screened porches are attached to the sides of the houses. The garages of all of the two bedroom plan houses have been converted to extra bedrooms and baths (see figure 2).

The houses are basically structurally sound, but are in fair condition due to the lack of regular maintenance in the last decade. All of the CCC-constructed residences have sustained some alteration. The original wood shingle roofs were replaced with asphault shingle roofs within the last twenty years. Though the garages of all of the two bedroom plan houses have been made into extra rooms for the houses, the alterations have been made in a similar style and with the same type of materials and the basic floor plans of these buildings are unaltered. In the spring of 1989, the park began using several of these houses for office space. These changes in plan and use do not affect the historic character of the buildings.

United States Department of the Interior National Park Service

National Register of Historic Places Continuation Sheet

	•••		Historic	Resource	es of	Mammoth	Cave	National	Park,	MPS
			Edmonson	, Hart,	and Ba	arren Cou	ınties	, Kentucl	кy	
Section number7	Page	2	Residenti	al Area	Distr	rict				

The Circle road, originally gravel, has been black topped, although the course it follows is unchanged. Though a number of "Mission 66" houses for employees were constructed around the outside of the Circle in the 1950s, the area has retained its residential character. Integrity of location, setting, design, materials, workmanship, feeling, and association in the district are intact.

8. Statement of Significance			
Certifying official has considered the significance of this nationally	property in state		
Applicable National Register Criteria X A B]C		
Criteria Considerations (Exceptions)]c	□E □F □G N/A	
Areas of Significance (enter categories from instructions Entertainment/recreation)	Period of Significance 1937–1942	Significant Dates1937
		Cultural Affiliation N/A	
Significant Person N/A		Architect/Builder Civilian Conservation	Corps
State significance of property and justify criteria criteria		and areas and pariade of signif	San and a base

	X See continuation sheet
Previous documentation on file (NPS):	
preliminary determination of individual listing (36 CFR 67)	Primary location of additional data:
has been requested	X State historic preservation office
previously listed in the National Register	Other State agency
previously determined eligible by the National Register	Federal agency
designated a National Historic Landmark	Local government
recorded by Historic American Buildings	University
Survey #	Other
recorded by Historic American Engineering	Specify repository:
Record #	
10. Geographical Data	
Acreage of property	
, to ougo of proporty	
UTM References	
A	B
Zone Easting Northing	Zone Easting Northing
C	D
	V Con continuation about
	$[\underline{X}]$ See continuation sheet
Verbal Boundary Description	
verbal boundary bescription	
	X See continuation sheet
Boundary Justification	
	X See continuation sheet
	LEEL TO THE PROPERTY OF THE PR
11. Form Prepared By	
name/title Kelly A. Lally	
organization Kentucky Heritage Council	date June 1989
street & number 701 D Daniels St.	telephone 919-828-9123
city or town Raleigh	state NC zip code 27605
ork or roan Tratefall	State Zip code Z7005

9. Major Bibliographical References

United States Department of the Interior National Park Service

National Register of Historic Places Continuation Sheet

		Historic Resources of Mammoth Cave Natinoal Park, MP
		Edmonson, Hart, and Barren Counties, Kentucky
Section number8	Page1	_ Residential Area District

8. Statement of significance, criteria justification, criteria considerations, and areas and periods of significance.

The Residential Area District is historically significant in the area of Entertainment/recreation and represents the property type "Civilian Conservation Corps Buildings and Structures" (for property type information, see Section III of the Historic Resource Study, pages D-20 to D-21).

The period of significance, 1937 to 1942, falls within the years that the CCC was constructing buildings and structures during the development of Mammoth Cave National Park, i.e., 1933 to 1942.

When the Civilian Conservation Corps was created in 1933 by the Roosevelt administration, the Mammoth Cave properties were in transition from private and state ownership to national park status. The CCC was charged with the responsibility of developing a recreational wilderness area out of what had been primarily agricultural land for decades. In addition to razing structures, planting trees, and building roads and park facilities, the CCC also constructed buildings and structures to to meet the operational needs of a National Park, such as employee housing, maintenance facilities, ranger stations, and an entire plumbing system.

The Residential Area was constructed by the CCC in 1937 to house a community of National Park Service employees who wished to live, as well as work, within the boundaries of Mammoth Cave National Park. Though the residences are no longer used for employee housing, they remain in the residential area and are important reminders of the work of the CCC in developing Mammoth Cave National Park.

United States Department of the InteriorNational Park Service

National Register of Historic Places Continuation Sheet

•		Historic Resources of Mammoth Cave National Park, MPS
		Edmonson, Hart, and Barren Counties, Kentucky
Section number9	Page1	Residential Area District

9. Major Bibliographical References

Blakey, George. <u>Hard Times and the New Deal in Kentucky, 1929-1939</u>. Lexington: University Press of Kentucky, 1986.

Lally, Kelly A. "A History of the Civilian Conservation Corps at Mammoth Cave National Park." Unpublished paper, Mammoth Cave National Park Library, Mammoth Cave, Kentucky, 1987.

Salmond, John A. <u>The Civilian Conservation Corps. 1933-1942: A New Deal Case Study.</u> Durham, NC: Duke University Press, 1967.

United States Department of the InteriorNational Park Service

National Register of Historic Places Continuation Sheet

		Historic	Resources	ot M	lammoth	Cave	National	Park,	MPS
		Edmonson,	Hart, and	d Bar	ren Cou	nties	, Kentuck	сy	
Section number10	Page1	Residenti	al Area Di	istri	ct				

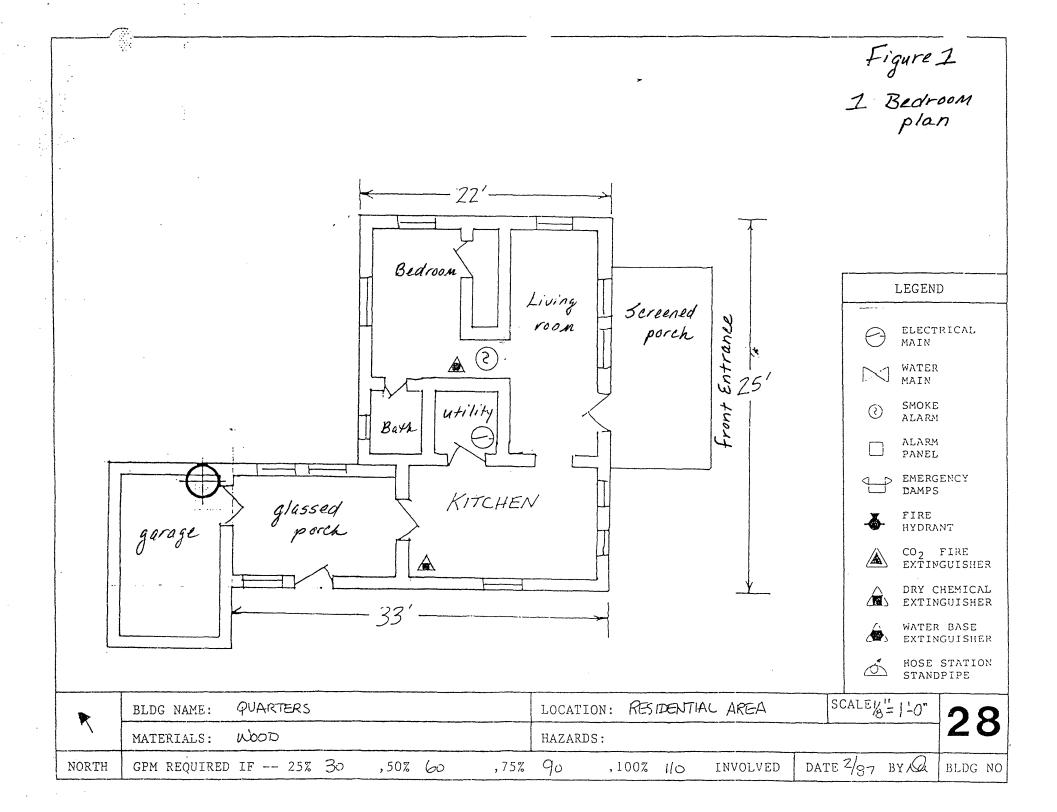
10. Geographical Data
Acreage of property: approximately 2 acres

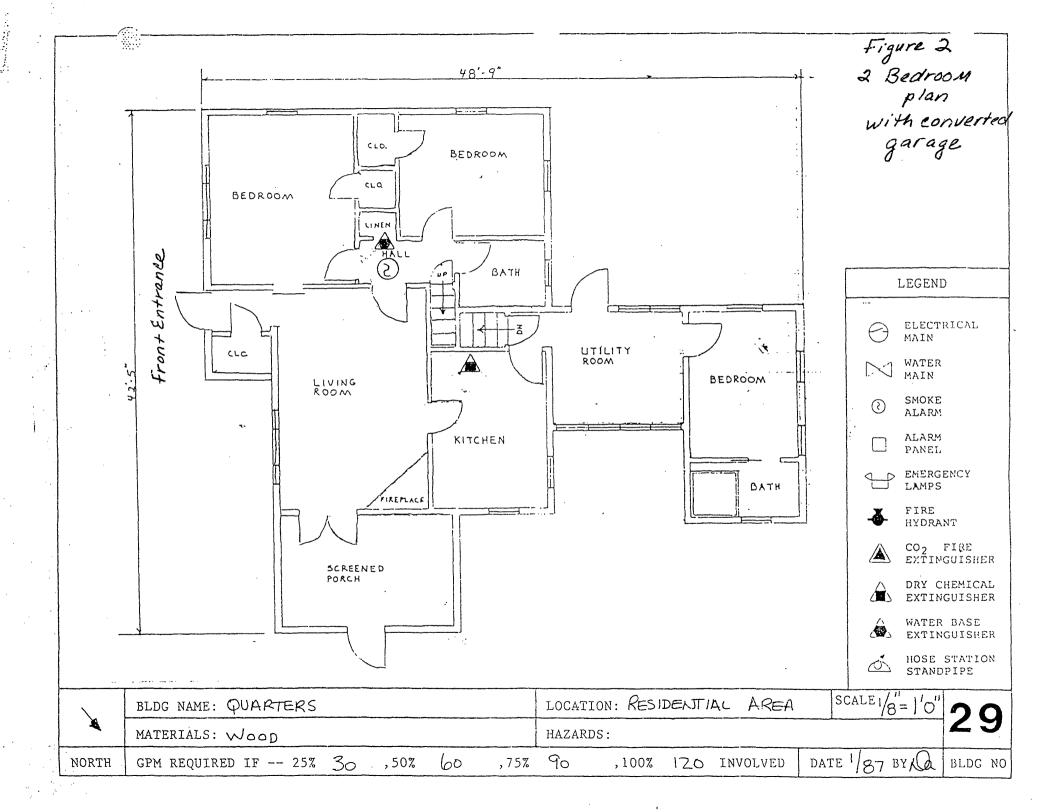
UTM References A 16 4115420 580840

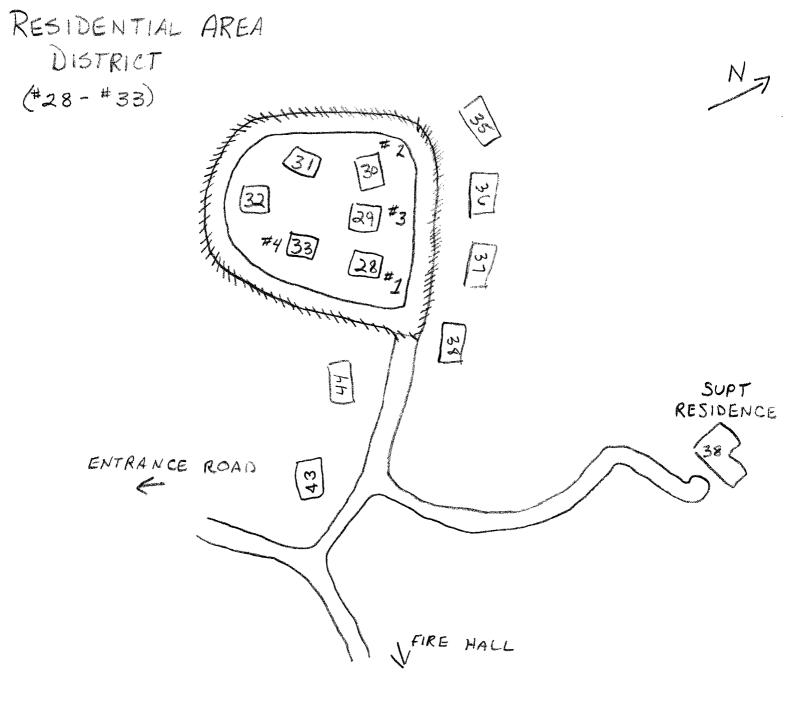
Verbal Boundary Description

The boundary follows the exterior of the "Circle" road 1150', beginning and ending at a point 85' from the southeast corner of Quarters #28.

Boundary Justification
The boundary includes all residential cottages constructed by the CCC in the residential area and the "Circle" road and excludes the more recently constructed "Mission 66" houses in the







INDEX TO QUARTER NUMBERS

LEGEND HATHH = BOUNDARY

SCALE: Approx. 1 INCH = 115 FEET 4 Photos