RECEIVED 2280

JUN 1 2 2015

471

National Register of Historic Places Registration Form of Historic Places

This form is for use in nominating or requesting determinations for individual properties and districts. See instructional for the property being documented, enter "N/A" for "not applicable." For functions, architectural classification, materials, and areas of significance, enter only categories and subcategories from the instructions. Place additional certification comments, entries, and narrative items on continuation sheets if needed (NPS Form 10-900a).

. Name of Property		
listoric name The Fairfax Building		
ther names/site number The Brookfield Building		
ame of related Multiple Property Listing N/A		
. Location		
treet & number 101 W. 11 th Street	N/A	not for publication
ity or town Kansas City	N/A	vicinity
tate Missouri Code MO County Jackson County Code 095	Zip co	ode 64105
. State/Federal Agency Certification		
As the designated authority under the National Historic Preservation Act, as amended, I hereby certify that this <u>x</u> nomination <u>request</u> for determination of eligibility meets the for registering properties in the National Register of Historic Places and meets the procedura requirements set forth in 36 CFR Part 60.	al and pro	ofessional
In my opinion, the property <u>x</u> meets <u>does</u> not meet the National Register Criteria. I property be considered significant at the following level(s) of significance:	recomm	end that this
nationalstatewidex_local Applicable National Register Criteria:x_ABCD		
Journ Drawl Signature of certifying official/Title Toni M. Prawl, Ph.D., Deputy SHPO Missouri Department of Natural Resources		
State or Federal agency/bureau or Tribal Government		
Signature of commenting official Date		
Title State or Federal agency/bureau or Tribal Govern	iment	
4. National Park Service Certification		
hereby certify that this property is:	National Re	gister
determined not eligible for the National Register removed from the National		
other (explain:)		

United States Department of the Interior NPS Form 10-900


The Fairfax Building Name of Property

Ownership of Property

(Check as many boxes as apply.)

Category of Property

(Check only one box.)



6. Function or Use **Historic Functions**

(Enter categories from instructions.)

COMMERCE/TRADE: office building

	-
х	building(s)
	district
	site
	structure
	object

National Park Service / National Register of Historic Places Registration Form OMB No. 1024-0018

Jackson County, Missouri County and State

Number of Resources within Property

(Do not include previously listed resources in the count.)

Contributing	Noncontributing	_
1	0	buildings
0	0	sites
0	0	structures
0	0	objects
1	0	Total

Number of contributing resources previously listed in the National Register

N/A

Current Functions

(Enter categories from instructions.)

Work in progress

7. Description

Architectural Classification (Enter categories from instructions.)

MODERN MOVEMENT: Art Deco

Materials

(Enter categories from instructions.)

foundation: Concrete

walls: Brick, terra cotta, stone and concrete

Plastic roof:

other:

Х

NARRATIVE DESCRIPTION ON CONTINUATION PAGES

The Fairfax Building Name of Property

8. Statement of Significance

Applicable National Register Criteria

(Mark "x" in one or more boxes for the criteria qualifying the property for National Register listing.)

|--|

В

Property is associated with events that have made a significant contribution to the broad patterns of our history.

Property is associated with the lives of persons significant in our past.



Property embodies the distinctive characteristics of a type, period, or method of construction or represents the work of a master, or possesses high artistic values, or represents a significant and distinguishable entity whose components lack individual distinction.



D

Property has yielded, or is likely to yield, information important in prehistory or history.

Criteria Considerations

(Mark "x" in all the boxes that apply.)

Property is:

	Owned by a religious institution or used for religious purposes.

B removed from its original location.

- C a birthplace or grave.
- D a cemetery.
- E a reconstructed building, object, or structure.
- F a commemorative property.
- G less than 50 years old or achieving significance within the past 50 years.

STATEMENT OF SIGNIFICANCE ON CONTINUATION PAGES

9. Major Bibliographical References

Bibliography (Cite the books, articles, and other sources used in preparing this form.) Previous documentation on file (NPS): Primary location of additional data: x State Historic Preservation Office x preliminary determination of individual listing (36 CFR 67 has been requested) Other State agency previously listed in the National Register Federal agency previously determined eligible by the National Register X Local government designated a National Historic Landmark x University recorded by Historic American Buildings Survey #_ x Other recorded by Historic American Engineering Record # _ Name of repository: Kansas City Public Library recorded by Historic American Landscape Survey # Historic Resources Survey Number (if assigned): _N/A_

National Park Service / National Register of Historic Places Registration Form OMB No. 1024-0018

Jackson County, Missouri County and State

Areas of Significance

Transportation

Period of Significance

1930-1965

Significant Dates

N/A

Significant Person

(Complete only if Criterion B is marked above.)

N/A

Cultural Affiliation

N/A

Architect/Builder

Gentry, Alonzo; architect

Manhattan Construction Co.; general contractor

The Fairfax Building Name of Property

National Park Service / National Register of Historic Places Registration Form OMB No. 1024-0018

Jackson County, Missouri

County and State

10. Geographical Data

Ac	creage of	Property	Less th	nan one acre					
Da	atum if oth	ongitude (her than W linates to 6	GS84:						
1	39.10087	73	-94.5843		3				
	Latitude:		Longitude	e:		Latitude:	Longitude:		
2	Latitude:		Longitude	9:	4	Latitude:	Longitude:		
			ences on a Or	continuation shee	,				
1	Zone	Easting		Northing		3 Zone	Easting	Northing	
2	Zone	Easting		Northing		4 Zone	Easting	Northing	
Ve	erbal Bou	Indary De	scription	(On continuat	ion she	et)			

Boundary Justification (On continuation sheet)

11. Form Prepared By		
name/title Cydney E. Millstein and Mary Ann Warfield, cultura	l historian	
organization Architectural & Historical Research, LLC	date February	6, 2015
street & number 1537 Belleview Avenue	telephone 816.	472.4154
city or town Kansas City	state MO	zip code 64108
e-mail <u>Cydney@ahr-kc.com</u>		

Additional Documentation

Submit the following items with the completed form:

- Maps:
 - A USGS map (7.5 or 15 minute series) indicating the property's location.
 - A Sketch map for historic districts and properties having large acreage or numerous resources. Key all photographs to this map.
- Continuation Sheets
- Photographs
- Owner Name and Contact Information
- Additional items: (Check with the SHPO or FPO for any additional items.)

Paperwork Reduction Act Statement: This information is being collected for applications to the National Register of Historic Places to nominate properties for listing or determine eligibility for listing, to list properties, and to amend existing listings. Response to this request is required to obtain a benefit in accordance with the National Historic Preservation Act, as amended (16 U.S.C.460 et seq.).

The Fairfax Building Name of Property Jackson County, Missouri County and State

Estimated Burden Statement: Public reporting burden for this form is estimated to average 18 hours per response including time for reviewing instructions, gathering and maintaining data, and completing and reviewing the form. Direct comments regarding this burden estimate or any aspect of this form to the Office of Planning and Performance Management. U.S. Dept. of the Interior, 1849 C. Street, NW, Washington, DC.

Photographs

Submit clear and descriptive photographs. The size of each image must be 1600x1200 pixels (minimum), 3000x2000 preferred, at 300 ppi (pixels per inch) or larger. Key all photographs to the sketch map. Each photograph must be numbered and that number must correspond to the photograph number on the photo log. For simplicity, the name of the photographer, photo date, etc. may be listed once on the photograph log and doesn't need to be labeled on every photograph.

Photo Log:

Name of Property:	The Fairfax Building			
City or Vicinity:	Kansas City			
County: Jackson	County State: MO			
Photographer:	Richard Welnowski, Kansas City, MO			
Date Photographed:	December 16, 2014			

Description of Photograph(s) and number, include description of view indicating direction of camera:

- 1. East and north facades; view facing southwest
- 2. North façade and penthouse; view facing south
- 3. Detail of north façade, upper stories; view facing south
- 4. Detail of upper stories, north façade; view facing south
- 5. North and west facades; view facing southeast
- 6. West façade; view facing east
- 7. West façade and a portion of the south façade; view facing northeast
- 8. First floor, main lobby foyer; view facing north
- 9. First floor, elevator lobby; view facing south
- 10. First floor stairs at southwest corner of building; view facing southwest
- 11. Sixth Floor, north side office space; view facing northwest
- 12. Eighth floor, south office space; view facing west
- 13. Eleventh floor, south side corridor; view looking north
- 14. Twelfth floor; southwest office space; view looking southeast

United States Department of the Interior NPS Form 10-900

The Fairfax Building Name of Property National Park Service / National Register of Historic Places Registration Form OMB No. 1024-0018

Jackson County, Missouri County and State

Figure Log:

Include figures on continuation pages at the end of the nomination.

- 1. Fairfax Building; Satellite location map with Longitude and Latitude
- 2. Fairfax Building: Parcel view, City of Kansas City, Missouri
- 3. Photo Key, Exterior
- 4. Photo Key, Ground Floor (interior)
- 5. Photo Key, Sixth Floor
- 6. Photo Key, Eighth Floor
- 7. Photo Key, Eleventh Floor
- 8. Photo Key, Twelfth Floor
- 9. Fairfax Building: North Elevation Plan
- 10. Fairfax Building: East Elevation Plan
- 11. Fairfax Building; Ground Floor Plan
- 12. Fairfax Building: Third Floor Plan
- 13. Fairfax Building: Typical Floor Plan
- 14. Fairfax Building: Roof and Penthouse Plan
- 15. Historic 1949 Sanborn Insurance Company Map : Sheet 27
- 16. Chart illustrating the major building boom in Kansas City, Missouri between 1929 and 1933.
- 17. Historic Photograph: Fairfax Building, 1943; East and Main façade facing southwest
- 18. Historic Photograph: Fairfax Building, 1943; detail of Main or north façade facing south
- 19. Historic Photograph: Fairfax Building, 1943; interior detail, Santa Fe ticket office, facing northwest.
- 20. Chart showing examples of round trip ticket prices for a June 1938 Library Association conference held in Kansas City, MO.
- 21. Historic Photograph: Fairfax Building, 1950; East and Main façade facing southwest
- 22. Advertisement for Fairfax Building
- 23. "Fairfax Building Moves Its Offices"
- 24. Mileage map between the Fairfax Building and the Fairfax Airport

Section number 7 Page 1

The Fairfax Building
Name of Property
Jackson County, Missouri
County and State
N/A
Name of multiple listing (if applicable)

SUMMARY

The Fairfax Building located at 101 W. 11th Street, Kansas City, Jackson County, Missouri is a twelvestory brick, terra cotta and concrete aggregate Three-Part Commercial Block building designed in the Art Deco. Kansas City architect Alonzo Gentry designed the landmark building in 1929 and the Manhattan Construction Company, Muskogee, Oklahoma, was the contractor. Of reinforced concrete construction with concrete ribbed joist floors, the building was completed in 1930. Sited on the southwest corner of 11th Street and Baltimore Avenue in Kansas City's central business district, the Fairfax Building measures 67 feet x 142 feet, with approximately 79,294 square feet of rentable space. Its three-part vertical block scheme imparts, at the north and east facades, a base consisting of a non-original concrete veneer, a contrasting brick shaft and elaborate Art Deco detailing at the terminating stories. The north and east facades stretch eight and three bays, respectively. The west façade remains unadorned brick, while the south façade is partially obscured by a late 20th century parking garage. Directly to the north of the Fairfax Building is the Late Gothic Revival styled Continental Hotel (Hoit Price and Barnes, architect, 1924; NR 1983), to the east is the precast concrete panel clad City Center Square (Skidmore, Owings and Merrill, architect, 1977), and to the west is another late 20th century parking garage (Figure 1).

The Fairfax Building maintains the original storefront configuration at the north and east facades (Photo 1; Figures 17 and 21). The original storefront was altered c. 1950 and in 1972, the base of the Fairfax Building was cladded in concrete aggregate, secured to the original terra cotta by use of metal rods¹ This alteration to the base of the building is typical of many commercial buildings of the era, which has not deterred nominations to the National Register.² While the storefront and base were altered³, the Fairfax Building has retained the majority of its historic features to convey its historic significance (Photos 1-7). Extant historic elements of the interior include the main lobby, with marble walls, and rear stairs featuring original wood handrail and wrought-iron railing. Upper floor office spaces have been modified over the years as occupants and office requirements changed; however the original elevator lobby areas remain intact. In good condition, the Fairfax Building retains integrity of location, setting, design, materials, workmanship, feeling and association.

ELABORATION

Setting

The Fairfax Building is located in Block 20 (lots 19 and 20) of Ashburn's Addition of the Central Business District of Kansas City, in the vicinity of, but not included in, the "Hotels in Downtown Kansas City TR Historic District" (NR listed, 08/08/83). The Fairfax Building is bound by West 11th Street on the north, Baltimore Avenue on the east, an alley on the west and a parking garage on the south. A modern parking garage is located to the west of the alley, while City Center Square, the former location of the Baltimore Hotel, is sited to the west on the east side of Baltimore Avenue. Infrastructure in the immediate vicinity of the Fairfax Building includes concrete sidewalks, curbs, and streetlights. Additionally, the

¹ The metal rods are attached to the original exterior. Recent examination of the cladding and the condition of the terra cotta has revealed that the majority of the original terra cotta is extant and has not suffered much damage form the attachments.

²Storefronts of the Kansas City Southern Building, the Chambers Building and the Waltower Building, all listed in the National Register, have been similarly remodeled.

³Building Permit No. 30937A, September 7, 1951. An historic photograph dated 1950 shows that the original storefronts had been modified for new tenants.

Section number 7 Page 2

The Fairfax Building	
Name of Property	
Jackson County, Missouri	
County and State	
N/A	
Name of multiple listing (if applicable)	

Fairfax Building is sited on a gradual slope from east to west. The streetscape of 11th and Baltimore Avenue has changed over the years where historic properties have been replaced with parking garages and multi-use commercial spaces. In spite of these changes, the Fairfax Building, as it stands today, belongs to a group of central business district buildings constructed during the most consequential building boom at the time in Kansas City's history.

Exterior

The primary façades of the Fairfax Building face east and north. The original wood framed storefront of both the east and north façades and the canted entrance at the northeast corner were altered c. 1950 with aluminum-framed units.⁴ In 1972, floors one through three were modernized with a cladding of concrete and marble (Photos 1, 4-5).⁵

Its contrasting polychromatic arrangement mimics the original exterior materials, where the base of the building is lighter in color from the brick shaft. The storefront features large plate glass windows and floors two and three feature large, fixed windows (Photo 1).

However, the majority of the fenestration of the Fairfax Building, at all facades, is original. At the east and north facades, floors four through twelve, window units are wood frame, double-hung, one-over-one and placed two to a bay (Photos 2-5). Sills are stone; headers are rowlock brick. Each floor is separated by brick spandrels. Stout piers separate the bays, while slender piers are placed between the paired window configurations. A non-continuous stone stringcourse remains below the fourth story fenestration.

The terminating floors of the east and north façades are embellished with richly articulated terra cotta Art Deco ornamentation, mostly concentrated at the center bays (Photos 1-3, 5). Narrow terra cotta vertical bands flank the center bays at floors ten through twelve and continue to the terminating, fluted parapet that features stylized finials. The fluted patterning repeats below the parapet where reeding edged with geometric florals are set at the base. Green marble inserts are revealed at the center of each floral display.

At the north façade, terra cotta panels, placed on the vertical, echo the Art Deco floral motif and are placed above the second and fourth bays (moving east to west). The same design placed in larger panels, is repeated at the end bays below the parapet (Photo 2). Other defining features of the upper floors are the soldier course spandrels, recessed windows with wide marble sills (at the north façade) and end piers terminating in chevron patterned capitals.

Flanking the fluted parapet at the east and north facades is a recessed parapet of richly patterned brickwork embellished with a chevron patterned stone coping. The parapet is canted at the northwest, northeast and southeast edges of the roof (Photo 3).

⁴Wood-framed storefront units included bi-fold transoms on both facades.

⁵ The terra cotta was not replaced as a result of this alteration. The concrete material was anchored to the terra cotta by steel rods. From a recent examination, it appears that the majority of the east façade's terra cotta of the first three stories is extant and in relatively good condition. The terra cotta detailing of the north façade appears to be extant at the northwest corner, and at the eastern most bays.

NPS Form 10-900 United States Department of the Interior	OMB No. 1024-001
National Park Service	The Fairfax Building
National Register of Historic Places Continuation Sheet	Name of Property Jackson County, Missouri
	County and State
Section number <u>7</u> Page <u>3</u>	Name of multiple listing (if applicable)

Fenestration at the west facade, beginning at the second floor, has been modified from the original (Photos 5-7). Moving north to south, the first three windows are aluminum framed fixed; the remaining units to the south are aluminum framed, one-over-one single hung. The original two-over-two, doublehung, wood framed units, with brick headers and stone sills, are extant on floors three through twelve. Other detailing at the west facade includes terra cotta panels with Art Deco floral motif (as seen on the north and east facades) and soldier coursed brick spandrels---all at the upper floors of the far northern bays. A metal fire escape is placed between the fourth and fifth column of windows, with landings placed below each of the windows at the fourth column. The first floor of the west facade features a non-original single-leaf door at the far south end. The far south bay is four stories and features one industrial sash window with stone sill and brick header at the top level.

Partially obscured (floors one through four) by an adjacent modern parking garage (there is no internal connection to this garage from the Fairfax Building), the south facade features original two-over-two, wood, double-hung windows with brick headers and stone sills (Photo 7).

At the flat rooftop (TPO covering) of the Fairfax Building is a two-story, buff-brick elevator penthouse with prominent brick piers with stone caps and original multipaned, industrial sash fenestration. The roof of the penthouse is flat; a parapet features stone coping (Photo 2).

Interior

The Fairfax Building was originally designed to accommodate changes in tenant space and requirements. From an examination of Kansas City, City Directories throughout the years, the building was office space to a variety of tenants (see Section 8, below). Building permits indicate some of the changes such as "alteration of retail store" and "adding a mezzanine" to the first floor (1952).

At present, the interior of the Fairfax Building still appears as a commercial office building, with various office spaces (varying in size, as well). The first floor maintains individual rental spaces with wide storefront and separate entry doors. The elevator lobby, while modified from the original, features the original marble cladded walls and spacious lobby entrance (Photos 8-9). Toward the rear of the building, there is an original stairway with marble risers, treads, wall strings, wood hand rail and wrought-iron railing. Walls at the stairwell are original plaster (Photo 10).

As originally designed, the first floor of the Fairfax Building contained three "shops" on the Baltimore Avenue side, each with separate single-leaf door entrances (Figure 11). A mezzanine, placed in the far north storefront space was added in the 1950s. The 11th Street side contained four separate shops with separate entrances. All of the spaces and entrances have been retained, while modified from the original (Figures 9-11). A large double door at the center of the north facade still leads to a large vestibule. A storage room and concrete stairs leading down a hall to the storefronts on the east part of the building still remain as part of the original design (Figure 11).

Alonzo Gentry's design for the second floor contained a double-loaded corridor (running east and west), with various offices, mostly placed at the far north and east sides of the building (Figure 13). Gentry's design for the third floor was wide open, with exposed columns (Figure 12). This floor plan was intended for tenant finish. A typical floor plan included a double-loaded corridor (running east and west), with a

	The Fairfax Building
	Name of Property
	Jackson County, Missouri
	County and State
	N/A
	Name of multiple listing (if applicable)
I	

combination of small offices on either side; larger office spaces were placed at the east end (Photos 11-14).

The penthouse originally included a machine shop and storage room. It still functions as an elevator penthouse. (Photo 2, Figure 14).

Integrity

The Fairfax Building retains its historic integrity (all aspects) throughout the exterior and in various areas of the interior. The Fairfax Building occupies the same location and the setting in the central business district of Kansas City. The design, materials and workmanship of the exterior, as planned by Alonzo Gentry, the architect for the Fairfax Building, are intact and in good condition, with the exception of the terra cotta at the first three floors. It is important to point out that storefronts of many multi-story buildings have been modified and/or modernized over the years and the Fairfax Building is no exception. The most widely seen alterations are to storefront display areas, with the replacement of entire window units and the addition of new, modern materials. Case in point is the Kansas City Southern Building, located just west of the Fairfax Building (NR; 2004).

While the lower portion of the Fairfax building was cladded in an aggregate material in the early 1970s, the original terra cotta detailing and spandrels at the lower floors have been uncovered (during a recent inspection) in various locations along the east façade, as well as the north façade. Select areas of the primary (north and east) facades recently have been removed and reveal that much of the Art Deco detailing at the first through third stories is intact.

Furthermore, the building at its east and north facades terminates in a richly articulated terra cotta display of Art Deco vocabulary, especially at the center bays. Also, the majority of the windows are original: the double-hung, wood windows of floors four through twelve (east and north facades), and the industrial fenestration of the west façade, are intact and in fair to good condition. Original brickwork and terra cotta of the upper stories is in good condition, as well.

Over the course of eighty-five years (since its completion), there have been modifications to the interior. The interior of the Fairfax Building still maintains office divisions on the majority of the floors; over the years, occupants moved in and out of the building and tailored spaces to fit their business needs. Elevator and lobby locations are original, as are stairways. Storefronts on the east and north facades still maintain original entry locations, as well.

Lastly, the feeling and association with the period of construction has been retained.

Future Plans

Currently there are proposed plans for the rehabilitation and adaptive reuse of the Fairfax Building. Future plans include rehabilitation of the exterior and interior spaces. Plans for the project will be prepared in accordance with the *Secretary of the Interior's Standards for the Treatment of Historic Properties*. Once the proposed plans are completed they will be submitted to the Missouri State Historic Preservation Office and the National Park Service for review and compliance.

Section number <u>8</u> Page <u>5</u>

STATEMENT OF SIGNIFICANCE Summary

The historic Fairfax Building, 101 W. 11th Street, Kansas City, Jackson County, Missouri, appears to be eligible for listing in the National Register of Historic Places under Criterion A for local significance in the area of TRANSPORTATION. Originally constructed in 1929 – 1930 by the Eleventh and Baltimore Corporation, the nominated property was named the Fairfax Building in April 1930 in honor of the new Fairfax Airport, established by the Woods Brothers Corporation in neighboring Wyandotte County, Kansas. The Woods Brothers Corporation opened ticket offices and provided bus transfers for various airlines at the Fairfax Building, and in doing so, kick-started an important trend in which a multitude of significant transportation companies located their headquarters and vital district sales and logistics operations within the nominated building. Conveniently located at a well-connected commercial intersection in Kansas City's Central Business District, the Fairfax Building was an ideal site for transportation companies to conduct daily business and further their operations. Locating offices at the Fairfax Building afforded companies a vibrant setting flush with potential customers. Beginning in 1930 and well into the mid to late 1960s, some of the more notable rail lines including the Atchison, Topeka and Santa Fe Railroad (Santa Fe), and the Frisco Railroad had regional management offices located in the Fairfax Building. In addition, traffic agents for more than twenty-three major and minor rail lines conducted the daily business of ticket sales, marketing, and scheduling for both passenger and freight transporting needs. Their location in the Fairfax Building offered consumers the convenience of a downtown ticket office location that supplemented other booths located in Union Station, the Fairfax District in Wyandotte County Kansas, and shortly thereafter, the Kansas City Downtown Airport. The Fairfax Building was also the site of the regional sales offices for the intercontinental Canadian National and Seaboard Air Lines Railway, which occupied offices on the 4th floor from 1939 through 1965. Immediately upon its completion, the Fairfax Building was fully leased⁶ and the majority of tenants were nationally known business concerns that expanded the rich history of Kansas City as a major transportation center, primarily as applied to railroad and aviation. Since its inception and throughout the period of significance the Fairfax Building served as the district sales, management, advertising and publication location for multiple rail and aviation companies that provided a variety of services including passenger-ticketing, mail, freight and refrigeration scheduling throughout the United States and Canada. The period of significance is 1930-1965, the date of the completion of the building to the fifty-year cut off period.

The Fairfax Building	
Name of Property	
Jackson County, Missouri	
County and State	
N/A	
Name of multiple listing (if applicable)	

⁶ "Improvement Projects Downtown District (1929-1930)," *The Kansas City Star* 19 September 1929. See also: "Fairfax Building Heads Projects." *The Kansas City Star* 29 August 1971.

Section number 8 Page 6

ELABORATION Historic Background

The Fairfax Building: A brief overview of its development

August 1929 was the beginning of a major building boom in Kansas City's central business district. Just a mere two months later, on October 29, 1929, the nation experienced the worst stock market collapse in its history on what has become known as Black Tuesday, marking the beginning of the Great Depression. Unlike the majority of large cities in the country, Kansas City, at that time, progressed forward with the largest building campaign in its history as noted in construction news reported by local media.

In Kansas City, either undergoing completion, underway, or with eminent construction, are 191 stories in business buildings, costing in the aggregate of nearly 20,000,000 on sites, with an additional value in the aggregate of 10,000,000, all in the downtown district . . .[A] record unparalleled in Kansas City history.⁷

Included in this architectural downtown boom was the construction of the Fairfax Building, announced on September 19, 1929.⁸ At this time, a demolition permit was issued to the American Steel Wrecking Company to raze the two-story Gotham Building, which once housed the University Club of Kansas City on its second floor. The Gotham sat on a 67' x 142' corner lot, owned by James L. Woolfolk. With the building demolished the lot was acquired for a new modern building under a ninety-nine year ground-lease agreement. Additionally, on October 31, 1929, a building permit issued to an unnamed owner for \$500,000 for the construction of the new building.⁹

According to the historical deed records of Jackson County, the developer of the Fairfax Building was the Eleventh & Baltimore Corporation, which was a collective of individuals who were key to the construction of the building as well as its owners. The principals of the corporation included R. L. Rooney, principal of Manhattan Construction, Clark H. Smith, principal of Moseley-Comstock Realty Company, who served as property manager, and Alonzo Gentry, architect.¹⁰ The corporation held a 99-year ground-lease deed, while the "land deed" to the property remained under the control of the Woolfolk family doing business as the Gotham Investment Company until 1975.¹¹

In August 1929, the Eleventh and Baltimore Company, headed by Clark H. Smith, announced plans to construct an office building on the southwest corner of 11th Street and Baltimore Avenue. The architect remained unnamed at that time.¹² A second announcement released the following month stated that architect Alonzo H. Gentry had submitted plans for the project while Manhattan Construction Company, a nationally known construction firm located in Muskogee, Oklahoma, was the general contractor.¹³

⁷ "Wave of Business Building Includes 191 New Stories." *The Kansas City Journal Post*, 4 August 1929, 4C.

⁸ "Improvement Projects Downtown District," *The Kansas City Star* 19 September 1929. Also, a building permit for the construction of the Fairfax Building was taken out on October 31, 1929, two days after the stock market crashed.

⁹ Building Permit, 101 W. Eleventh Street, No. 15502, Landmarks Commission, City of Kansas City, Missouri.

¹⁰ "A New Downtown," The Kansas City Star, 19 September 1929, 1-2.

¹¹ Correspondence, "101 W. 11th Street," Deeded Ownership, Jackson County Missouri Recorder of Deeds, 4 November 2014.

¹² Mid-Western Contractor, 55 (24 August 1929), 30.

¹³ "Kansas Citian Buys Building," *The Kansas City Star* (2 April 1965). Microfilm, Kansas City Public Library, Kansas City, Missouri.

The Fairfax Building Name of Property Jackson County, Missouri County and State N/A

Name of multiple listing (if applicable)

Section number <u>8</u> Page <u>7</u>

The original plans called for a 12-story, reinforced concrete office building initially called the International Building. Financing for the project was from the Prescott-Wright-Snider Company of Kansas City, a loan and trust company located at 918 Baltimore Avenue and headed by John Adams Prescott, president.¹⁴

Constructed during a three-year building boom in Kansas City that occurred between 1929 and 1931, the Fairfax Building was one of twelve major projects to be located within the central business district. This construction boom also marked a shift in the architectural design of the city with "skyscrapers" soaring from ten to thirty-six stories in height, resulting in a redefined Kansas City skyline (Figure 16).

When completed, the building offered over 86,000 square feet of rental space. The Eleventh & Baltimore Corporation owned, managed, and occupied space in the Fairfax Building until it was sold in 1959.¹⁵

The Fairfax Building: Serving the CBD and the Transportation Industry

In April 1930, the name of the twelve-story commercial building anchoring one of the busiest intersections of Kansas City changed from the International Building to the Fairfax Building. As stated earlier, the name change was in honor of the Woods Brothers Corporation, who owned and operated the newly built Fairfax Airport in the Fairfax Industrial District located in Wyandotte County, Kansas, less than 5 miles across the state line via the 12th Street Viaduct (Figure 24).

One of the most important aspects of the Fairfax Building history is its relationship to the Fairfax Airport in the building's role in complimenting the needs of the airport and industrial complex by offering a modern office building from which transportation and other commercial entities chose as the site for their regional headquarters.

As stated in the "Railroad Related Historic Commercial and Industrial Resources in Kansas City, Missouri" Multiple Property Documentation Form, as late as 1926, Union Station's rail shipping facilities, as well as passenger transportation were considered unequaled anywhere in the United States. When it opened in 1914, Union Station reoriented how the city functioned and stimulated additional development.¹⁶ As a major transportation hub in the center of the nation, Kansas City businesses grew exponentially, with business interests from New York, Chicago, Los Angeles and all points between drawn to the area. Since the Fairfax Building was in close proximity to major banks, hotels, restaurants, theaters barber shops, tailors, and other types of amenities, it was an ideal location from which to operate regional managerial offices of out of state businesses. Transportation facilities such the bus and street- car services with easy access were readily available to out of town travelers (Figure 15).

From data gathered from the Kansas City directories, it is known that the Woods Brothers, one of the first tenants of the Fairfax Building, located seven of their corporations in the building prior to the completion of their Fairfax Airport complex. These include the Woods Brothers Corporation, Woods Brothers

 ¹⁴ "John Adams Prescott," Special Collection, Missouri Valley Room, Kansas City Public Library, Online, accessed March 17, 2015.<u>http://www.kchistory.org/cdm4/item_viewer.php?CISOROOT=/Local&CISOPTR=6864&CISOBOX=1&REC=1</u>
 ¹⁵"A New Downtown," *The Kansas City Star*, 19 September 1929, 1-2.

¹⁶ Sally Schwenk, "Railroad Related Historic Commercial and Industrial Resources in Kansas City, Missouri," National Register of Historic Places, Multiple Property Documentation Form, 15 November 2010, E7

OMB No. 1024-001

	The Fairfax Building
l	Name of Property
l	Jackson County, Missouri
l	County and State
l	N/A
1	Name of multiple listing (if applicable)
I	

Section number <u>8</u> Page <u>8</u>

Construction Company, Woods Brothers Industrial Corporation, Fairfax Airports Inc. Executive Offices, Fairfax Industrial District Office, Woodswether Industrial District Office, and Woods, Faulkner & Company Investments, all of which occupied the 8,000 square feet of the second floor (Figure 23).¹⁷ In addition, Airways Ticketing Service, which served as the Fairfax Airport ticketing office, was located in the main lobby at the Baltimore Avenue entrance.¹⁸

The Woods Brothers Corporation developed the Fairfax Airport beginning in 1928. The Woods Brothers operated offices in the Fairfax Building until construction of the new airport facility in Wyandotte County was completed. The Woods Brothers, and their subsidiaries (listed above), left the Fairfax Building after 1933. In 1934, the Airways Ticketing Office, at the 1104 Baltimore Ave. address, had been replaced by the St. Louis and San Francisco (The Frisco) Railroad ticket office.¹⁹

In addition to the Woods Brothers occupancy, the Fairfax Building became home to a number of automobile companies, mostly on the tenth floor. Chrysler Motor Dealers Development and National Business Sales Division were located in the building during the 1930s. Both DeSoto Motor Corporation and the Dodge Brothers Corporation occupied the Fairfax Building for over two decades beginning in 1930 and lasting into the 1950s.²⁰ The Ford Motor Company located their Kansas City Sales District Office in the Fairfax Building on the fourth floor by the beginning of 1950 and remained for nearly a decade. This date coincides with the construction of a new Ford plant that opened in Claycomo, Missouri in 1951 for military production. By 1957, the Claycomo plant had been turned over for automobile production.²¹

While the building seems to have served as an interim home for the Woods Brothers firms, as well as the auto industry, this was not the case for the many railroad companies that occupied the Fairfax Building for over thirty years, from 1934 through 1965. The Fairfax Building's importance to the history of rail transportation in Kansas City offers a diverse list of over twenty-three companies that occupied office space at 11th Street and Baltimore Avenue, many for well over thirty years.

The first rail company to occupy the Fairfax Building was the St. Louis and San Francisco (The Frisco) when they opened their ticketing office in the first floor lobby in 1934. Additionally, the Frisco Railroad occupied offices on the sixth floor that same year. By 1936, Atchison, Topeka and Santa Fe Railroad (aka, Santa Fe) moved into the Fairfax Building when they relocated the firm's passenger and freight divisions from their previous tenancy in the Railway Exchange building.²² Both railroad companies maintained ticket offices in the building well into the 1960s (Figure 18). To communicate their services to potential customers walking by on the sidewalks, the railroad companies displayed their logos in the street-level windows of the building.

¹⁷City Directory, "11th and Baltimore, "*City Directory of Kansas City, Missouri: 1930*, p. 2702. Microfilm. Kansas City Public Library, Kansas City, Missouri.

¹⁸"It's The Fairfax Building," *The Kansas City Star*, 6 April 1930, 3D.

¹⁹ City Directory, Kansas City, Missouri, Mcrofilm, Special Collections, Missouri Valley Room, Kansas City Public Library, Kansas City Missouri.

²⁰ City Directories, "11th and Baltimore," Various years, 1930-1965. Microfilm, Kansas City Public Library, Kansas City, Missouri.

²¹ Dorothy Lamoree, "Ford: Quitting World's Oldest Automobile Assembly Branch, Moves to New Claycomo Plant," *Kansas Citian*, 5 February 1957, 12-24.

²² City Directories, "11th and Baltimore," Various years, 1930-1965. Microfilm, Kansas City Public Library, Kansas City, Missouri.

The Fairfax Building
Name of Property
Jackson County, Missouri
County and State
N/A
Name of multiple listing (if applicable)

Section number <u>8</u> Page <u>9</u>

In 1935, four more railroad companies located passenger ticketing and freight depot offices in the Fairfax. Of these, the Seaboard Airline Railway may prove to be the longest residing rail business, from 1935 through 1965. By 1939, fourteen more rail companies had moved into the Fairfax Building. Among these lines were the Belt Railway of Chicago, the Grand Trunk Railway, and the New York Central System. Additionally, two Canadian railroads joined the ranks, the Canadian National Railway and by 1945, the Grand Trunk Canadian National System.²³

Of course, Kansas City greatly benefited from the transportation-related companies located in the Fairfax Building. They were the first line of customer contact with regard to ticket sales and scheduling and were a convenient stop for travelers staying in the central business district. Hotels in the immediate area included the Continental, The Phillips, The President, The Muehlebach, The Baltimore, and Hotel Bray-all within one block of the Fairfax Building (Figure 15).

The offices of rail related companies were staffed by managers known as 'Traffic Agents'.²⁴ These individuals were the first line of contact for both passenger and freight related business (Figure 20). While passenger business was an important part of transportation, it became less so as travelers began relying more on the automobile. Business volume from freight customers provided these transportation giants with the larger share of business. It was for this reason that the Fairfax remained the regional headquarters to some of the largest railroad companies in the country well into the 1960s.

Additionally, among the rail lines located in the Fairfax Building were several refrigeration lines, such as the New York Dispatcher Refrigeration Lines and the National Dispatch Refrigeration Lines. Ticket agents were vital to the scheduling for shipments of food in and out of the distribution centers located in the Fairfax Industrial area, as well as other locations within the metropolitan region. Business generated by these railroad companies located in the Fairfax Building touched every aspect of transporting people and goods in and out of Kansas City. Hotels, restaurants, dry goods companies, department stores, and theaters all realized the benefits.

The major rail companies that remained in the building up to and beyond 1965 include the following:

- Atchison, Topeka and Santa Fe (aka, Santa Fe in 1939 on the 6th floor); Santa Fe sales office, the only prominently placed sales office, was located in the lobby (Figure No. 19);
- Seaboard Air Line Railroad (appeared on 12th floor in 1945 and 9th floor in 1965);
- Canadian National Railway (freight and passenger department from 1939 relocated floors several times);
- Grand Trunk Canadian National Railway (9th floor, 1940).²⁵

²⁴ The term "Traffic Agent" was an early title for the individuals who managed local and regional sales offices. This job title is no longer used in the industry.

²³ *Ibid.* The Railway Exchange Building served a similar purpose with Union Pacific being the largest of the rail companies located in the building. According to records at offices of the Kansas City Landmarks Commission Railway Exchange Building was demolished in 1966, thereby leaving the KC Southern Building and Fairfax and the only two remaining corporate business buildings that served the rail companies prior to 1970 as located in the CBD.

²⁵ Ibid.

Section number 8 Page 10

The Fairfax Building
Name of Property
Jackson County, Missouri
County and State
N/A
Name of multiple listing (if applicable)

Beyond the Railroad Industry

Rail transportation began to wane in the area of passenger transport as air travel became more and more acceptable and affordable. By 1950, airline related businesses occupied space in the Fairfax Building beginning with Trans World Airlines (TWA) district sales office on the 12th floor. Trans Canada Airlines was located on the 4th floor. Trans Canada, along with TWA, were the two airlines in the building until 1960 when a third company, KLM Royal Dutch, leased offices on the 4th floor. Delta Airlines Inc. had sales and ticket offices located on the 8th floor. Only Delta remained in the Fairfax Building by 1965.²⁶ Offices occupied by Trans World Airlines in the Fairfax Building included several of its operational divisions: Public Relations, Industrial Relations, Government Relations and Employee Relations. Additionally, the TWA publication, *Skyliner*, was published on the 5th floor while TWA District Sales Office was listed on the 12th floor.²⁷

As noted above, The Woods Brothers had a huge presence in the Fairfax Building from the beginning. A few of the firms, such as MoKan Pipeline, along with one of the largest gas and oil-producing firms, Panhandle Eastern Pipeline Company, with field offices in the airport/industrial area, were among the first to establish regional offices on the 3rd floor, where they remained well into the 1940s.²⁸ The desire of many business concerns to locate in the Fairfax Building stemmed from its close proximity to hotels, department stores, banks, restaurants, theaters and parking. Hence, a variety of businesses and tenants chose the Fairfax Building for their office needs.²⁹

Another desirable feature, as illustrated in the original plans by the open floor design, gave tenants the flexibility to design and finish their own office space, as well as the ability to expand or downsize their offices as needed.

Throughout the years, the building was constantly in flux, as contractors and engineers, real estate brokers, insurance companies, utility companies and investment firms moved in and out of the building. Because of the way in which the building was designed, the floor plate made it possible for several companies to expand within the building.³⁰ Even the Axene Brothers, who had a tailor shop in Fairfax, frequently relocated their shop within the building to make room for new tenants. At one point, a plan to build a penthouse as a permanent location for Alonzo Gentry's office was discussed, but was never realized.³¹

In addition to the rail industry, numerous insurance firms beginning with those that insured commercial goods in transit for both rail and air started to fill office space by 1935. In later years, this expanded to a

²⁶ Ibid. When Mid-Continent Airport was built in 1972, in Platte County, Missouri, airlines relocated their sales offices closer to the new facility; as exemplified by TWA who built their main hub just south and adjacent to the new airport.

²⁷*Ibid.* It is plausible that this list may extend beyond 1965.

²⁸ City Directories, "11th and Baltimore," Various years, 1930-1965. Microfilm, Kansas City Public Library, Kansas City, Missouri. By the 1960s, Panhandle Eastern built their own building on Baltimore Ave. in mid-town, Kansas City, Missouri.

²⁹Pecks Department Store, The Baltimore and Continental hotels, Willis Woods Theatre and the New England Bank, to name a few, were in the immediate area.

³⁰Republic Steel Corporation had offices on the 4th and the 8th floor, with three divisions, from 1950-1965.

³¹ Joe Roberts, "Downtown: Fairfax Building Heads Projects," *The Kansas City Star* (29 August 1971), 3D.

NPS Form 10-900	OMB No. 1024-001
United States Department of the Interior	
National Park Service	The Fairfax Building
National Register of Historic Places Continuation Sheet	Name of Property Jackson County, Missouri County and State N/A
Section number <u>8</u> Page <u>11</u>	Name of multiple listing (if applicable)

variety of insurance carriers including passenger and fire insurance, home mortgage, automobile and life insurance as well as a host of others.

The location of the Fairfax building was within easy access for traveling business professionals and tourists via the local city transportation system. A street car stop, also utilized by workers in the CBD, was located within a block of the building on Main Street. A special bus service (prior to city buses), and a limousine service operated from the Fairfax Airport and Industrial district on a daily schedule. Passenger stops included the Kansas City downtown airport as well as the Fairfax Building. As a convenience, these services were instructed to stop at all downtown hotels as well. The high level of accessibility to this building was an important factor in its desirability.³² Later, the city bus system replaced both the streetcar and the limo services while accessible parking garages and parking lots were expanded in the 1950s and 1960s to accommodate the ever- increasing use of the automobile as a primary source of travel.

Changes in Ownership

While eleven railroad companies were still located in the Fairfax Building in 1965, other types of tenants began occupying the building by 1950. Over the following decade, the Fairfax Building went through several transitions in ownership with little to no turnover in tenancy, which remained stable. In 1955, the building was purchased from the Eleventh and Baltimore Company by a group of investors from New Jersey who called their company the Fairfax Building Company.³³

Under their management, the building received a minor facelift in 1957. In 1959, the Fairfax Building was sold to a New York firm, the First Republic Corporation. Owners, Ira Sands and Jerome Wishner, also invested in several other mid-western properties including the Allis Building in Wichita, Kansas, designed by Alonzo Gentry. The Fairfax deal was closed in a cash purchase transaction worth over one million dollars. The occupants at this time included: the Remington Rand Corporation; Republic Steel; the New York Central Railroad; Portland Cement Company; Mutual Benefit Life Insurance Company and the New York Life Insurance Company. The building remained under New York ownership for only six years.³⁴

In April 1965 Kansas Citian, Robert P. Ingram, as First Republic Corporation of America (FRCA), purchased the Fairfax Building for well over one million dollars.³⁵ The 99-year ground-lease, scheduled to terminate in 2028, remained under the ownership of Mary Woolfolk Richardson until shortly after her death in 1975.³⁶ However, in 1969 Ingram sold the building to American National Insurance of Galveston, Texas. Their intention from the beginning of negotiations was to completely remodel the old building to bring it to "equal quality" of any new building in the downtown area.³⁷ It was at this time that the base of the building was re-cladded to give it a more modern appearance. Throughout the years, the interior office spaces remained tenant finish per the architect's design and intent.

³² "It's the Fairfax Building," *The Kansas City Star* (6 April 1930)

³³ "Unitog Purchases the Fairfax Building," *The Kansas City Star*, 3 August 1975, 1E, 3E.

³⁴ "Fairfax Building To New York Group." *The Kansas City Star*, 6 September 1959, 11D.

³⁵ "Unitog Purchases the Fairfax Building," 3E.

³⁶ "Kansas Citian Buys Building," *The Kansas City Star*, 2 April 1965, 3.

³⁷ "Downtown Office Building Work Cited." The Kansas City Star, 11 March 1973, 15D.

Section number 8 Page 12

The Fairfax Building
Name of Property
Jackson County, Missouri
County and State
N/A
Name of multiple listing (if applicable)

On August 3, 1975, Unitog Company announced its acquisition of the Fairfax Building. Founded by Arthur D. Brookfield in 1932, the Unitog Company manufactured and distributed uniforms and business clothing for both sale and rental. Unitog's custom-made garments were a product of thirty-three separate facilities that were located throughout Missouri, as well as in Arkansas and Canada. The company employed 1,800 people in 1975. It was under Unitog's ownership that the building was renamed the Brookfield Building.³⁸

Key Individuals and Companies Associated with the Fairfax Building

John Lewis Woolfolk and Woolfolk Estate

J. L. Woolfolk was a successful entrepreneur and real estate investor whose policy was to be a buyer of land during times when others needed to sell. The Fairfax Building, with its location in the heart of the CBD, was the most valuable of his downtown properties.³⁹ The land remained in the possession of the Woolfolk family through 1972 with the death of Mary Woolfolk Richardson, daughter and only child of J. L. and Alice Woolfolk. It was placed under the management of a trustee until 1980 when the Unitog Company purchased both the land and building.⁴⁰

Eleventh & Baltimore Corporation

R. L. Rooney, Alonzo Gentry and Clark H. Smith formed the Eleventh & Baltimore Corporation. Each of these men had their offices located in the Fairfax Building between 1930 and 1950. Their offices were often relocated within the building to open space for new tenants. Additionally, the Eleventh and Baltimore Corporation, which also experienced several relocations within the Fairfax, remained in the building until 1960, at which time it was located on the twelfth floor.⁴¹

First Republic Corporation of America (FRCA)

In 1959, the ground-lease deed had been turned over to Fairfax Building Company formed by Ira Sands and Jerome Wishner when they purchased the building from the Eleventh & Baltimore Corporation. Sands and Wishner owned the building for a very short time. In 1961 the building was transferred to First Republic Corporation of America (FRCA) under R. P. Ingrams' control. By 1967 Ingram sold the building for well over \$1 million.⁴²

By 1980, in addition to the building, Unitog Company took possession of the land.⁴³ After 1997, the property went through several more changes of ownership, mostly bank and investment companies, but seems to have remained vacant for nearly a decade.⁴⁴

CONCLUSION

The Fairfax Building, 101 W. 11th Street, Kansas City, Jackson County, Missouri, appears to be eligible for listing in the National Register of Historic Places under Criterion A in the area of TRANSPORTATION. The Fairfax Building was the regional headquarters to some of the most

³⁸ "Unitog Purchases the Fairfax Building." The Kansas City Star, 3 August 1975,3E.

³⁹ Henry County Obituary, "John Lewis Woolfolk," Accessed on-line, 19 January 2014. http://files.usgwarchives.net/mo/henry/obits/wobit/woolfolk.txt⁴⁰ Ibid.

⁴¹ City Directory, "11th and Baltimore," 1960. Microfilm.

⁴² Ibid.

⁴³ Ibid.

⁴⁴ Ibid.

NPS Form 10-900 United States Department of the Interior	OMB No. 1024-00	
National Park Service	The Fairfax Building	
National Register of Historic Places Continuation Sheet	Name of Property Jackson County, Missouri	
	County and State N/A	
Section number <u>8</u> Page <u>13</u>	Name of multiple listing (if applicable)	

significant companies in the transportation industry in the United States. Beginning in 1930 and well into the mid to late 1960s, some of the more notable rail lines including the Atchison, Topeka and Santa Fe Railroad (Santa Fe), and the Frisco Railroad had regional manager offices located in the Fairfax Building. In addition, traffic agents for more than twenty-three major and minor rail lines conducted the daily business of sales, marketing, scheduling and ticket sales for both passenger and freight transporting needs. Their location in the Fairfax Building offered the consumers the convenience of a downtown location, which was in addition to Union Station, Fairfax District in Wyandotte County Kansas, and shortly thereafter, the Kansas City Downtown Airport. The Fairfax Building was also the site of the regional sales office for the intercontinental Canadian National and Seaboard Air Lines Railway.

Kansas City, through the years, had always been known as a railroad hub and has remained as such, even today. The Fairfax Building, over the course of three decades, was clearly connected to an important part of Kansas City's economy and growth, "continuing the tradition of serving the city the railroads helped build."⁴⁵

⁴⁵Sherry Lamb Schirmer and Richard McKinzie, *At The River's Bend: An Illustrated History of Kansas City, Independence and Jackson County.*" (Woodland Hills, California, 1982), 43.

Section number 9 Page 14

Published

Bulletin of the American Library Association. Vol. 32, No. 5 May 1938 American Library Association.

- Ehrlich, George. *Kansas City, Missouri: An Architectural History, 1826-1990.* Columbia, Missouri: The University of Missouri Press, 1992.
- "Wave of Business Building Includes 191 New Stories." The Kansas City Journal Post 4 August 1929.
- *The Kansas City Star.* Clippings. Special Collections, Missouri Valley Room, Kansas City Public Library. Kansas City, Missouri.
 - _____. "Large New Buildings of the City: cost of their permits." 2 October 1930.
- _____. "Improvement Projects Downtown District (1929-1930)." 19 September 1929.
- _____. "A New Downtown." 19 September 1929.
- _____. "It's The Fairfax Building." *The Kansas City Star*, 6 April 1930.
- _____. "Fairfax Building To New York Group." 6 September 1959.
- _____. "Kansas Citian Buys Building." 2 April 1965.
- _____. "Fairfax Building Heads Projects." 29 August 1971.
- _____. "Kansas Citian Buys Building." 2 April 1965.
- _____. "Downtown Office Building Work Cited." 11 March 1973.
- _____. "Unitog Purchases the Fairfax Building." 3 August 1975.
- Lamoree, Dorothy. "Ford: Quitting World's Oldest Automobile Assembly Branch, Moves to New Claycomo Plant." *Kansas Citian* 5 February 1957.
- McCarthy, Hon. Karen. "Tribute to Robert Palmer Ingram," Congressional Record 105th Congress (1997-1998) p. E2343. Accessed on-line January 16, 2014 <u>http://thomas.loc.gov/cgi-bin/z?r105:E12N07-437</u>

"Buildings: Kansas City, Missouri." Mid-Western Contractor. 24 August 1929.

Roberts, Joe. "Downtown: Fairfax Building Heads Projects," The Kansas City Star 29 August 1971.

Schirmer, Sherry Lamb and Richard McKinzie. At The River's Bend: An Illustrated History of Kansas City, Independence and Jackson County." Woodland Hills: California, 1982.

The Fairfax Building
Name of Property
Jackson County, Missouri
County and State
N/A
Name of multiple listing (if applicable)

Section number 9 Page 15

 The Fairfax Building

 Name of Property

 Jackson County, Missouri

 County and State

 N/A

 Name of multiple listing (if applicable)

Unpublished

- AVP Correspondence, "101 W. 11th Street." Deeded Ownership. Commercial Escrow Officer, 2345 Grand Blvd. Suite 690, Kansas City, Missouri 64108, 4 November 2014.
- "11th Street at Baltimore." Gates and Polk Kansas City, Missouri, City Directories. 1930-1965. Microfilm. Special Collections. Missouri Valley Room. Kansas City Public Library, Kansas City, Missouri.
- Kansas City Public Library. "John Adams Prescott." Special Collection, Missouri Valley Room, Kansas City Public Library. Online,accessed 17 March 2015. http://www.kchistory.org/cdm4/item_viewer.php?CISOROOT=/Local&CISOPTR=6864&CISOBOX=1&REC=1
- Landmarks Commission. City of Kansas City, Missouri. Building Permit: 101 W. Eleventh Street, No. 15502.

_____. Building Permits: 101 W. Eleventh Street. No. 30937A 7 September 1951.

- Millstein, Cydney. "The Waltower Building National Register of Historic Places Nomination 2 March 2001.
- "John Lewis Woolfolk." Henry County Obituary. Accessed on-line. 19 January 2014. http://files.usgwarchives.net/mo/henry/obits/wobit/woolfolk.txt
- Schwenk, Sally. "Railroad Related Historic Commercial and Industrial Resources in Kansas City, Missouri." National Register of Historic Places. Multiple Property Documentation Form. November 15, 2010.

National Register of Historic Places Continuation Sheet

Section number <u>10</u> Page <u>16</u>

The Fairfax Building
Name of Property
Jackson County, Missouri
County and State
N/A
Name of multiple listing (if applicable)

VERBAL BOUNDARY DESCRIPTION

Ashburn's Addition, Lots 19 and 20, Block 20.

BOUNDARY JUSTIFICATION

The nominated property includes the entire parcel historically associated with the Fairfax Building, Kansas City, Jackson County, Missouri.

National Register of Historic Places Continuation Sheet

Section number <u>Figures</u> Page <u>17</u>

The Fairfax Building Name of Property Jackson County, Missouri County and State N/A Name of multiple listing (if applicable)



North



Figure 1: Location Map, The Fairfax Building.Source: Google Maps, accessed January 19, 2015.Longitude: 39.100789 Latitude: -94.584390

National Register of Historic Places Continuation Sheet

Section number <u>Figures</u> Page <u>18</u>

The Fairfax Building
Name of Property
Jackson County, Missouri
County and State
N/A
Name of multiple listing (if applicable)





Figure 2: Fairfax Building, 101 W. 11th Location and Parcel View

Source: City of Kansas City, Missouri Parcel Viewer Online. http://maps.kcmo.org/apps/parcelviewer

National Register of Historic Places Continuation Sheet

Section number <u>Figures</u> Page <u>19</u>

The Fairfax Building Name of Property Jackson County, Missouri County and State N/A Name of multiple listing (if applicable)

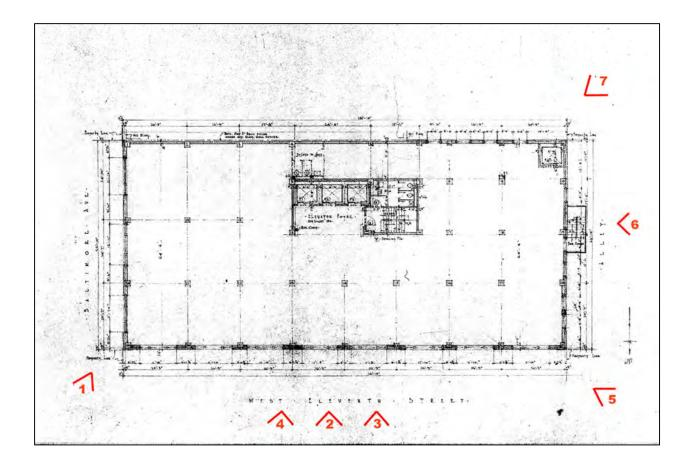


Figure 3: Photo Key, exterior images

National Register of Historic Places Continuation Sheet

Section number <u>Figures</u> Page <u>20</u>

The Fairfax Building Name of Property Jackson County, Missouri County and State N/A Name of multiple listing (if applicable)

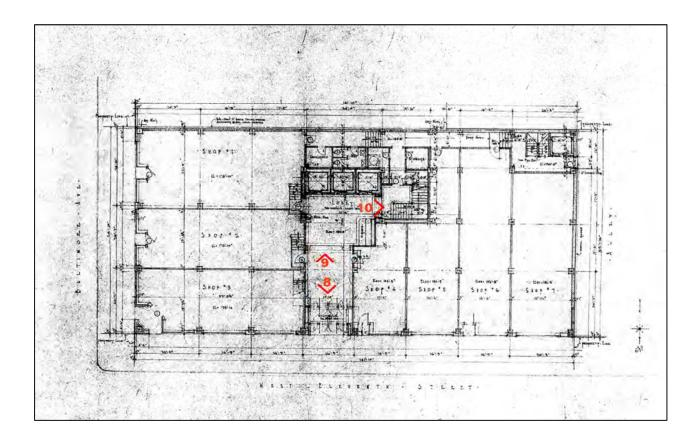


Figure 4: Photo Key ground floor.

National Register of Historic Places Continuation Sheet

Section number _____ Figures ____ Page ____1

The Fairfax Building Name of Property Jackson County, Missouri County and State N/A Name of multiple listing (if applicable)

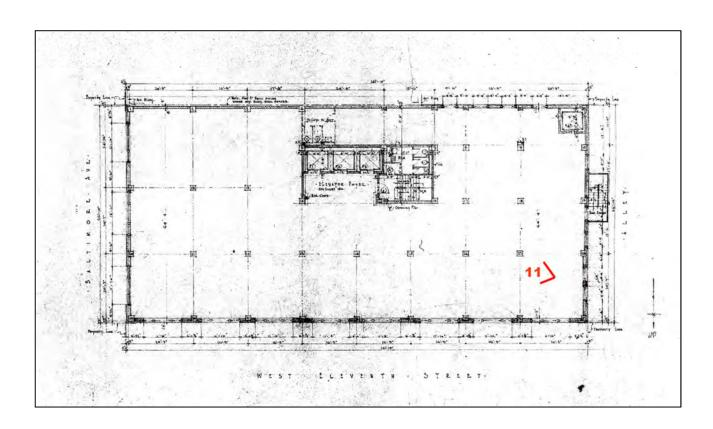


Figure 5: Photo Key, sixth floor

National Register of Historic Places Continuation Sheet

Section number <u>Figures</u> Page <u>22</u>

OMB No. 1024-001

The Fairfax Building
Name of Property
Jackson County, Missouri
County and State
N/A
Name of multiple listing (if applicable)

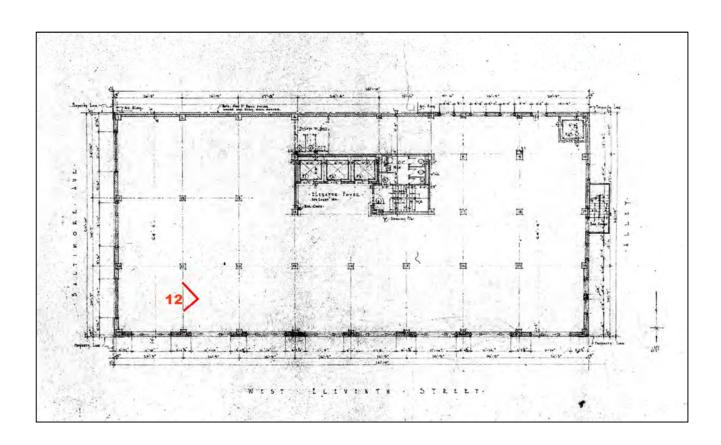


Figure 6: Photo Key eighth floor.

National Register of Historic Places Continuation Sheet

Section number <u>Figures</u> Page <u>23</u>

OMB No. 1024-001

The Fairfax Building Name of Property Jackson County, Missouri County and State N/A Name of multiple listing (if applicable)

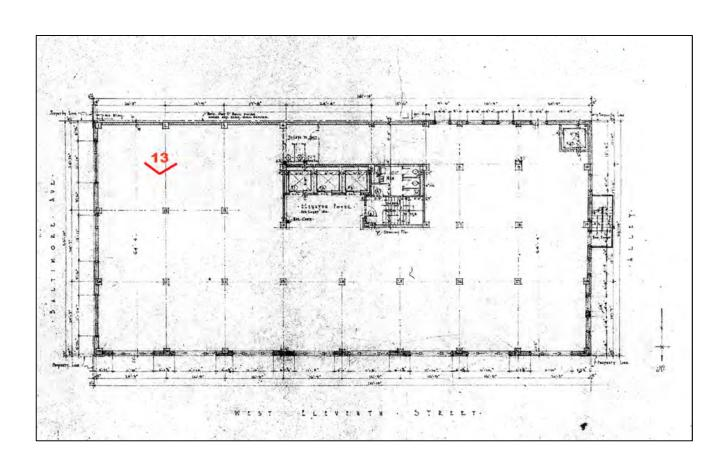


Figure 7: Photo Key, eleventh floor

National Register of Historic Places Continuation Sheet

Section number <u>Figures</u> Page <u>24</u>

The Fairfax Building Name of Property Jackson County, Missouri County and State N/A Name of multiple listing (if applicable)

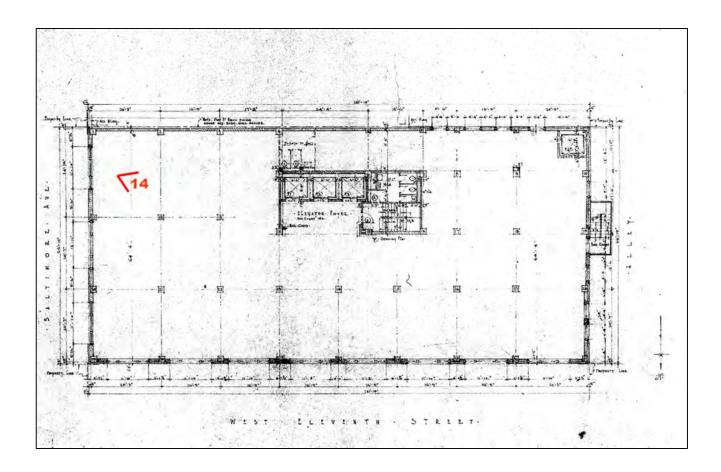


Figure 8: Photo Key, twelfth floor

National Register of Historic Places Continuation Sheet

Section number <u>Figures</u> Page <u>25</u>

The Fairfax Building Name of Property Jackson County, Missouri County and State N/A Name of multiple listing (if applicable)

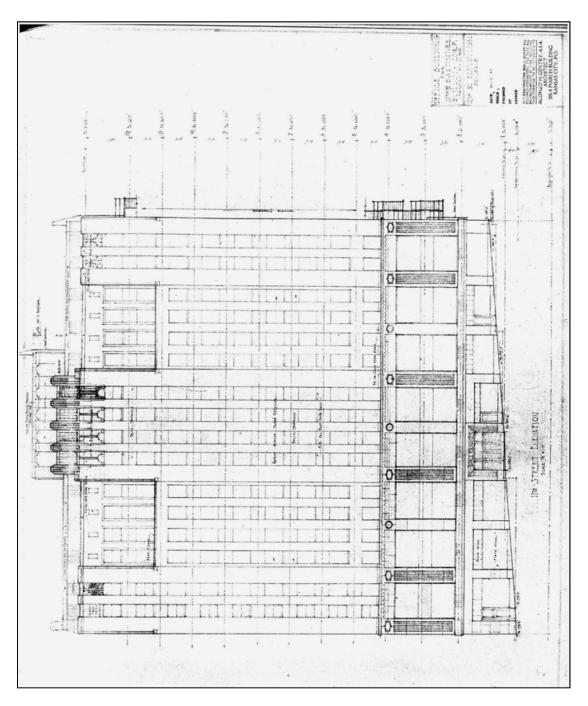


Figure 9: Fairfax Building Plans: North Elevation Plan

Alonzo Gentry, architect. Collection K-0006, Card 43.031. 1929-1930. Source: State Historical Society of Missouri-Kansas City

National Register of Historic Places Continuation Sheet

Section number <u>Figures</u> Page <u>26</u>

The Fairfax Building Name of Property Jackson County, Missouri County and State N/A Name of multiple listing (if applicable)




Figure 10: Fairfax Building, East Elevation Plan

Alonzo Gentry, architect Collection K-0006, Card 43.031. 1929-1930. Source: State Historical Society of Missouri-Kansas City

National Register of Historic Places Continuation Sheet

Section number _____ Figures ____ Page ____ 27

The Fairfax Building Name of Property Jackson County, Missouri County and State N/A

Name of multiple listing (if applicable)

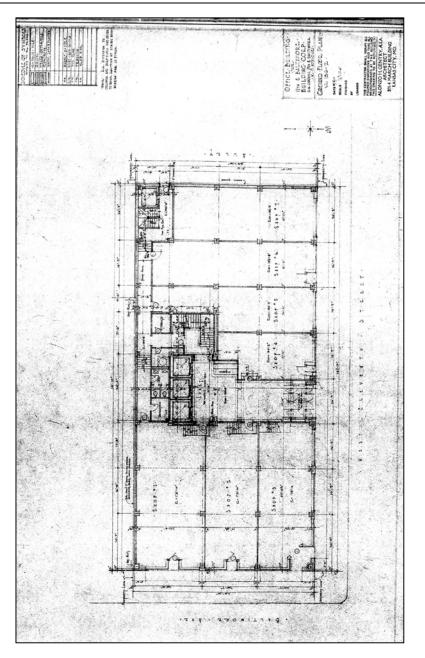


Figure 11: Fairfax Building, Ground Floor.

Alonzo Gentry, architect, Collection K-0006, Card 43.031. 1929-1930. Source: State Historical Society of Missouri-Kansas City

National Register of Historic Places Continuation Sheet

Section number <u>Figures</u> Page <u>28</u>

The Fairfax Building Name of Property Jackson County, Missouri County and State N/A Name of multiple listing (if applicable)

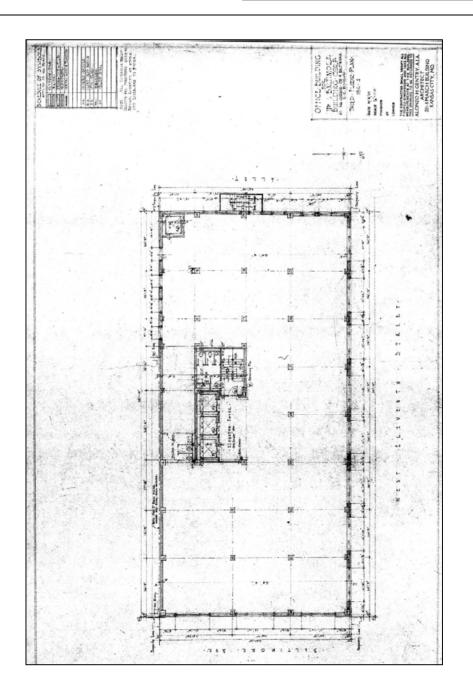


Figure 12: Fairfax Building, Third Floor Plan

Alonzo Gentry, architect Collection K-0006, Card 43.031. 1929-1930. Source: State Historical Society of Missouri-Kansas City

National Register of Historic Places Continuation Sheet

Section number _____ Figures ____ Page ____29

The Fairfax Building Name of Property Jackson County, Missouri County and State N/A Name of multiple listing (if applicable)

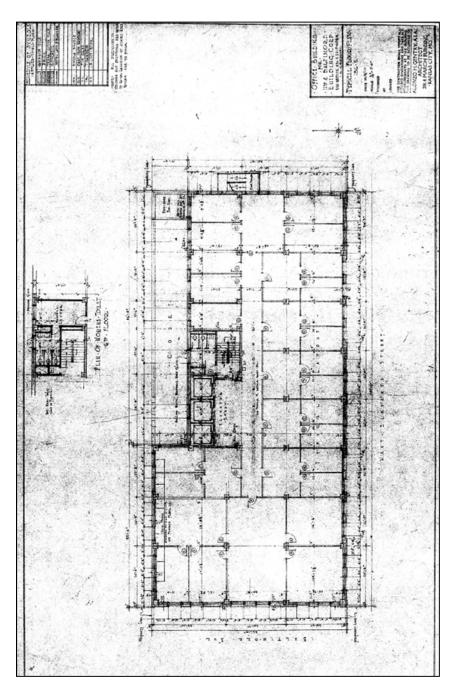


Figure 13: Fairfax Building Typical Floor Plan

Plan Alonzo Gentry, architect Collection K-0006, Card 43.031. 1929-1930. Source: State Historical Society of Missouri-Kansas City

National Register of Historic Places Continuation Sheet

Section number <u>Figures</u> Page <u>30</u>

The Fairfax Building Name of Property Jackson County, Missouri County and State N/A Name of multiple listing (if applicable)

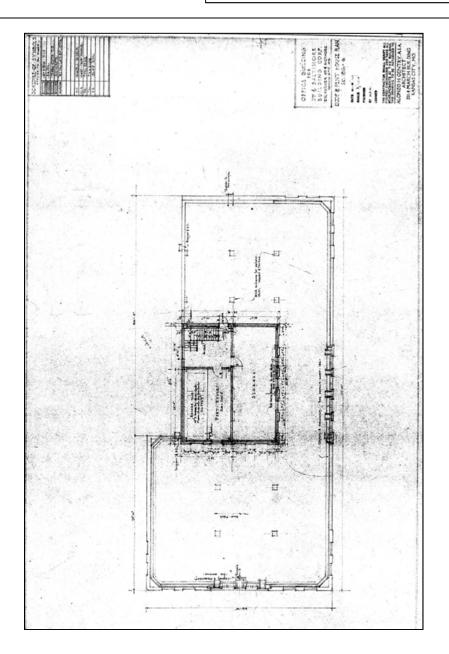


Figure 14: Fairfax Building Roof and Penthouse Plan

Alonzo Gentry, architect Collection K-0006, Card 43.031. 1929-1930. Source: State Historical Society of Missouri-Kansas City

National Register of Historic Places Continuation Sheet

Section number <u>Figures</u> Page <u>31</u>

The Fairfax Building Name of Property Jackson County, Missouri County and State N/A Name of multiple listing (if applicable)

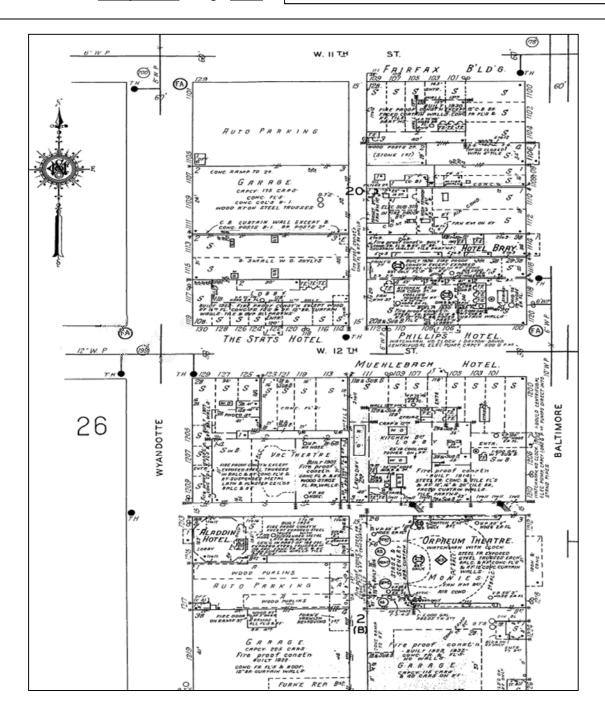


Figure 15: Fairfax Building: 1949 Sanborn Insurance Company Map, Sheet 27.

Source: Sanborn Digital Database, Kansas City Public Library, Kansas City, Missouri.

National Register of Historic Places Continuation Sheet

Section number <u>Figures</u> Page <u>32</u>

The Fairfax Building Name of Property Jackson County, Missouri County and State N/A Name of multiple listing (if applicable)

Waltower Building	12-story	8 th and Walnut	1929
C C		(NR)	
Professional Building	16-story	11 th and Grand	1929-30
-		(NR)	
912 Baltimore Building	10-story	9 th and Baltimore	1929-30
Bryant Building	26-story	12 th and Grand	1930-31
		(NR)	
Fidelity Bank and Trust	36-story	9 th and Walnut (NR)	1929-31
Pickwick Hotel	10-story	10 th and McGee	1929-30
		(NR)	
Office Building	17-story	12 th and Grand <i>demolished</i>	1929-30
Power and Light Co.	34-story	14 th and Baltimore (NR)	1930-31
Carbide and Carbon Bldg.	11-story	Baltimore Avenue (NR)	1930-31
Exchange Building	8-story	12 th and Grand (NR)	1929-30
Telephone Building	28-story	13 th and Oak (altered)	1929-30

Figure 16: Chart identifying the "skyscraper" buildings from the 1929 building boom in Kansas City, Missouri.

National Register of Historic Places Continuation Sheet

Section number <u>Figures</u> Page <u>33</u>

The Fairfax Building Name of Property Jackson County, Missouri County and State N/A Name of multiple listing (if applicable)



Figure 17: Fairfax Building 1943, East and Main Façade facing southwest.

Source: Special Collections, Missouri Valley Room, Kansas City Public Library. Online. http://www.kchistory.org/cdm4/item_viewer.php?CISOROOT=/Montgomery&CISOPTR=3437&CISOBOX=1&REC=8

National Register of Historic Places Continuation Sheet

Section number <u>Figures</u> Page <u>34</u>

OMB No. 1024-001

The Fairfax Building Name of Property Jackson County, Missouri County and State N/A

Name of multiple listing (if applicable)



Figure 18: Fairfax Building 1943, detail of Main or north façade facing south.

Source: Special Collections, Missouri Valley Room, Kansas City Public Library. Online. http://www.kchistory.org/cdm4/item_viewer.php?CISOROOT=/Montgomery&CISOPTR=1939&CISOBOX=1&REC=1

National Register of Historic Places Continuation Sheet

Section number <u>Figures</u> Page <u>35</u>

The Fairfax Building Name of Property Jackson County, Missouri County and State N/A Name of multiple listing (if applicable)



Figure 19: Fairfax Building, 1943; Interior view of lower level office facing northwest, Santa Fe Ticket Office Interior, 1943.

Source: Missouri Valley Special Collections, Kansas City Public Library, Kansas City. Online: http://www.kchistory.org/cdm4/item_viewer.php?CISOROOT=%2FMontgomery&CISOPTR=1944&DMSCALE=100&DMWIDTH=750&DM HEIGHT=615&DMMODE=viewer&DMFULL=0&DMX=375&DMY=307.5&DMTEXT=%2520Fairfax&DMTHUMB=0&REC=18&DMROT ATE=0&x=701&y=699

National Register of Historic Places Continuation Sheet

Section number <u>Figures</u> Page <u>36</u>

The Fairfax Building Name of Property Jackson County, Missouri County and State N/A

Name of multiple listing (if applicable)

	RAILROAD FARES TO KANSAS	Сіту	
From	Coach	First Class	One-Way (Lower) Pullman
Atlanta, Georgia	\$36.20	\$40.75	\$ 6.00
Birmingham, Alabama	20.72	33.45	5.00
Boston, Massachusetts	60.20	80.00	9.75
Buffalo, New York	36.80	52.30	6.75
Chicago	17.50	20.70	3.00
Cincinnati, Ohio	25.16	33.25	4.25
Cleveland, Ohio	31.20	41.20	5.50
Columbia, South Carolina	44.60	50.10	9.25
Denver, Colorado	23.50	28.45	4.25
Detroit, Michigan	28.90	37.80	5.00
Houston, Texas Indianapolis, Indiana	27.70	32.75	6.00
Jacksonville, Florida	20.75	27.45	3.75
Knoxville, Tennessee	46.90	52.80	8.50
Little Rock, Arkansas	30.72	34.60	6.25
Los Angeles, California	18.15	21.50	3.75
Louisville, Kentucky	54-40 23-56	75.60	13.25
Minneapolis, Minnesota	18.65	25.30 22.05	4.25
Montreal, Quebec	\$7.68	02.16	3.75
Nashville, Tennessee	24.62	27.75	5.00
New Orleans, Louisiana	33.65	39.80	6.00
New York City	\$3,50	75.20	9.00
Omaha, Nebraska	7.60	9.00	2.50
Philadelphia, Pennsylvania	40.84	74.76	8.50
Pittsburgh, Pennsylvania	35.65	48.90	6.00
Portland, Maine	60.22	90.32	9.75
Portland, Oregon	\$4.40	75.60	13.25
Quebec, Quebec	67.48	93.46	11.00
Raleigh, North Carolina	48.10	54.05	9.00
Richmond, Virginia	47.84	\$4.20	8.00
St. Louis, Missouri	10.65	12.55	2.50
Salt Lake City, Utah	43.85	51.90	8.50
San Francisco, California Scattle, Washington	54.40	75.60	13.25
Toronto, Ontario	54-40	75.60	13.25
Vancouver, British Columbia	41.28	59.16	6.75
Washington, D.C.	58.52	80.25	13.25
Winnipeg, Manitoba	47.32	67.00	8.00
trinipeg, manitoba	32.80	42.90	6.75
	343		
	343		

Figure 20: Example of data for round trip ticket prices in 1938 as supplied by the Santa Fe Traffic Agents to the American Library Association for their conference held in Kansas City, Missouri, June 13-18, 1938.

Source: *Bulletin of the American Library Association*, Vol. 32, No. 5 MAY 1938 (American Library Association), 343.

National Register of Historic Places Continuation Sheet

Section number <u>Figures</u> Page <u>37</u>

OMB No. 1024-001

The Fairfax Building Name of Property Jackson County, Missouri County and State N/A Name of multiple listing (if applicable)




Figure 21: Fairfax Building, 1950: Fairfax Building, 1950; East and Main façade facing southwest

Source: Missouri Valley Special Collections, Kansas City Public Library, Kansas City. Online. http://www.kchistory.org/cdm4/item_viewer.php?CISOROOT=/Montgomery&CISOPTR=2938&CISOBOX=1&REC=9

National Register of Historic Places Continuation Sheet

Section number <u>Figures</u> Page <u>38</u>

The Fairfax Building Name of Property Jackson County, Missouri County and State N/A Name of multiple listing (if applicable)



Figure 22: Advertisement for Fairfax Building, The Kansas City Star, April 6, 1930, 2D.

National Register of Historic Places Continuation Sheet

Section number <u>Figures</u> Page <u>39</u>

OMB No. 1024-001

The Fairfax Building	
Name of Property	
Jackson County, Missouri	
County and State	
N/A	
Name of multiple listing (if applicable)	



Downtown Activities Will Be in Baltimore Building.

The downtown headquarters of the Fairfax Airport Company, along with other Woods Brothers Corporation interests here, will be centered begining tomorrow in the new Fairfax building, Eleventh street and Baltimore avenue. The former offices in the Security building were being vacated yesterday and today.

The corporation's offices will occupy all the second floor. A consolidated air ticket office is planned for the ground floor of the Fairfax building.

Figure 23: "Fairfax Moves Its Offices," The Kansas City Star, June 15, 1930, 4D

National Register of Historic Places Continuation Sheet

Section number <u>Figures</u> Page <u>40</u>

The Fairfax Building
Name of Property
Jackson County, Missouri
County and State
N/A
Name of multiple listing (if applicable)

OMB No. 1024-001

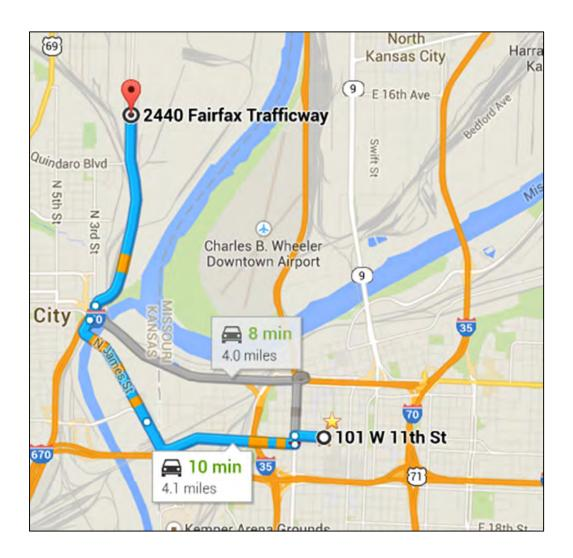


Figure 24: Current map indicating the 4.1 miles route via the 12th Street Viaduct, James Street and Fairfax Trafficway to heart of the Fairfax District where the Fairfax Airport was located c. 1930s.

Source: Google Maps





























UNITED STATES DEPARTMENT OF THE INTERIOR NATIONAL PARK SERVICE

NATIONAL REGISTER OF HISTORIC PLACES EVALUATION/RETURN SHEET

REQUESTED ACTION: NOMINATION

PROPERTY Fairfax Building, The NAME:

MULTIPLE NAME:

STATE & COUNTY: MISSOURI, Jackson

DATE RECEIVED: 6/12/15 DATE OF PENDING LIST: 7/07/15 DATE OF 16TH DAY: 7/22/15 DATE OF 45TH DAY: 7/28/15 DATE OF WEEKLY LIST:

REFERENCE NUMBER: 15000471

REASONS.FOR REVIEW:

APPEAL:NDATA PROBLEM:NLANDSCAPE:NLESS THAN 50 YEARS:NOTHER:NPDIL:NPERIOD:NPROGRAM UNAPPROVED:NREQUEST:NSAMPLE:NSLR DRAFT:NNATIONAL:N

COMMENT WAIVER: N

ACCEPT RETURN

REJECT

ABSTRACT/SUMMARY COMMENTS:

romention has sufficient integrate for the area of significance A

RECOM./CRITERIA	
REVIEWER WERKNickey	DISCIPLINE
TELEPHONE	DATE

DOCUMENTATION see attached comments Y/N see attached SLR Y/N

If a nomination is returned to the nominating authority, the nomination is no longer under consideration by the NPS.

	RECEIVED 2280
	JUN 1 2 2015
	STATE OF MISSOURI Jeremiah W. (Jay) Nixon, Governor - Sara Parker Naty Register of Historic Places DEPARTMENT OF NATURAL RESO WROLES' Service
	www.dnr.mo.gov Memorandum
Date:	June 4, 2015
To:	Keeper, National Register of Historic Places
From:	Toni M. Prawl, Ph.D., Deputy SHPO and Director, Missouri SHPO
Subject:	Fairfax Building, Kansas City, Jackson County, MO, National Register Nomination

Our state review board, the Missouri Advisory Council on Historic Preservation, approved the above nomination on May 15, 2015. All owners and appropriate elected public officials were notified and provided at least thirty (30) days to comment on the above proposed nomination in accordance with Section 36CFR60.6, interim regulations, using the exact notification format recommended by the National Register. The enclosed disc contains the true and correct copy of the nomination to the National Register of Historic Places.

Please find enclosed the following documentation:

1	_ CD with original National Register of Historic Places registration form
_	_Multiple Property Documentation Form
	Photographs
1	_ CD with electronic images
	_ Original USGS map(s)
2	_Piece(s) of correspondence (cover letter and signature page)
	Other:
Comm	ents:
	_ Please ensure that this nomination is reviewed
	_ The enclosed owner objection(s) do do not constitute a majority of property owners.
	Other: