Form No. 10-300 (Rev. 10-74)

UNITED STATES DEPARTMENT OF THE INTERIOR NATIONAL PARK SERVICE

# NATIONAL REGISTER OF HISTORIC PLACES INVENTORY -- NOMINATION FORM

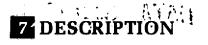
# DATA SHEET

FOR NPS USE ONLY RECEIVED DEC 3 0 1975

DATE ENTERED MAY 1 3 1976

# SEE INSTRUCTIONS IN HOW TO COMPLETE NATIONAL REGISTER FORMS TYPE ALL ENTRIES -- COMPLETE APPLICABLE SECTIONS

Cit	y of St. Marys				
LOCATION	J	· · · · · · · · · · · · · · · · · · ·			
STREET & NUMBER	munded by water front		1. toak Grove a	metising	
roughly b	muded by Weelenfinit	rea, Marris, alerta	NOT FOR PUBLICATION	, not	
St. Mar		VICINITY OF	lst - Bo Ginn		
STATE		CODE	COUNTY	CODE	
Georgia		13	Camden	039	
CLASSIFIC	ATION				
CATEGORY OWNERSHIP		STATUS	PRESENTUSE		
X DISTRICT	PUBLIC			MUSEUM	
BUILDING(S)	PRIVATE	UNOCCUPIED		XPARK	
STRUCTURE SITE	<b>X</b> BOTH <b>PUBLIC ACQUISITION</b>	WORK IN PROGRESS	EDUCATIONAL	XPRIVATE RESIDENC	
OBJECT			ENTERTAINMENT	XRELIGIOUS	
		XYES: RESTRICTED	X.GOVERNMENT	SCIENTIFIC	
	BEING CONSIDERED	YES: UNRESTRICTED NO	INDUSTRIAL MILITARY	TRANSPORTATION OTHER:	
$M_{11} = 1 + 1$	ple Owners				
STREET & NUMBER	<u></u>				
STREET & NUMBER			STATE	·	
		VICINITY OF	STATE Georgia	 	
STREET & NUMBER CITY. TOWN St. M.				· · · · · · · · · · · · · · · · · · ·	
STREET & NUMBER CITY. TOWN St. M. LOCATION COURTHOUSE.	arys			: .	
STREET & NUMBER	arys	RIPTION		: .	
STREET & NUMBER CITY. TOWN St. M. LOCATION COURTHOUSE. REGISTRY OF DEEDS, STREET & NUMBER	arys	RIPTION	Georgia	: · . ·	
STREET & NUMBER CITY. TOWN St. M. LOCATION COURTHOUSE. REGISTRY OF DEEDS,	arys	RIPTION		· · · · · · · · · · · · · · · · · · ·	
STREET & NUMBER CITY. TOWN St. M. LOCATION COURTHOUSE. REGISTRY OF DEEDS, STREET & NUMBER CITY. TOWN	arys	Courthouse	Georgia		
STREET & NUMBER CITY. TOWN St. M. LOCATION COURTHOUSE. REGISTRY OF DEEDS, STREET & NUMBER CITY. TOWN	arys NOF LEGAL DESCE ETC. Camden County	Courthouse	Georgia		
STREET & NUMBER CITY, TOWN St. M. LOCATION COURTHOUSE REGISTRY OF DEEDS, STREET & NUMBER CITY, TOWN REPRESEN	arys NOF LEGAL DESCE ETC. Camden County	Courthouse	Georgia		
STREET & NUMBER CITY. TOWN St. M. LOCATION COURTHOUSE. REGISTRY OF DEEDS, STREET & NUMBER CITY. TOWN REPRESEN TITLE	arys NOF LEGAL DESCE ETC. Camden County	Courthouse	Georgia STATE Georgia		
STREET & NUMBER CITY. TOWN St. M. LOCATION COURTHOUSE. REGISTRY OF DEEDS, STREET & NUMBER CITY. TOWN REPRESEN TITLE None DATE	arys NOF LEGAL DESCE ETC. Camden County	Courthouse	Georgia		
STREET & NUMBER CITY. TOWN St. M. LOCATION COURTHOUSE. REGISTRY OF DEEDS, STREET & NUMBER CITY. TOWN REPRESEN TITLE None	arys NOF LEGAL DESCE ETC. Camden County	Courthouse	Georgia STATE Georgia		



CONDITION		CHECK ONE	CHECK O	NE	
LEXCELL X.GOOD LFAIR	R	DETERIORATED RUINS JNEXPOSED	UNALTERED XALTERED	<u>X</u> ORIGINAL S MOVED	DATE

## DESCRIBE THE PRESENT AND ORIGINAL (IF KNOWN) PHYSICAL APPEARANCE

St. Marys, once Georgia's fifth largest city, lies in the southeastern-most corner of the state at the termination point of Georgia highway 40. The town today stands much as it did nearly two hundred years ago when it was initially laid out in 1788. Several early maps of St. Marys are still in existence and most indicate that the present town plan has had few, if any, major alterations.

Laid out in a square grid pattern, the original town occupies a site of some 1620 acres in area, although presently, the corporate limits of the city far exceed the area of developed streetwork and stretch out into what can only be considered as wilderness. The original maps show the town to have included a fort, swamp-marshland, some streets running north-south and running east-west, and a cemetery.

St. Marys is rich in history and most of its key monuments stand as witnesses to the events that have long since passed in this almost forgotten seaport. Osborn Street, now a two-lane avenue divided by a green-belt median, is probably <u>one of the only</u> altered streets in the entire community and one of the best displays of the city. Along this thoroughfare , named after a local circuit judge - supposedly the first to hold court in the State of Georgia according to local tradition - one finds several of the town's more important structures including the Washington Oak and Pump, Orange Hall (already on the National Register), the Rudolph and Archibald Clarke Houses, the Sandiford and Randolph-Riggins Houses, the St. Marys Catholic Church (formerly the local bank), the Spencer House and the Riverview Hotel. Representative of various phases of the town's history are:

## The Washington Oak and Pump (1799)

Originally on the site of four oaks, planted as a tribute to George Washington on the day he was buried of which only one oak remains, the Washington pump is made of cyprus with a hand-forged iron handle. This pump is the sole survivor of an original six pump group, as one pump was initially to be found in each square of the town.

## The Archibald Clarke House (1801-1805)

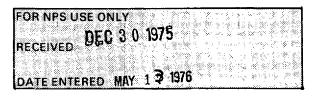
This house, originally owned by a Mr. Jackson was bought and completed by Archibald Clarke (1782-1849) as a variation of the plantation plain. Not long after construction was completed, a ten room addition was added to the building's north side. As it stands today, the house is two stories in height with a rather off-balanced facade due to the early alterations, has a pine weatherboard exterior finish and nine over nine windows. Aaron Burr, on his way to east Florida following his duel with Alexander Hamilton, in late 1804, visited this house according to a 1930's W.P.A. plaque on the facade as did General Winfield Scott who stopped here on his way to Florida in the late 1830's to fight the Seminoles

## The Rudolph House (c.1880)

A variation of the plantation plain style, this two-story house built-by John Rudolph sports a full veranda on both floors complete with turned balusters and a shed roof.

## UNITED STATES DEPARTMENT OF THE INTERIOR NATIONAL PARK SERVICE

# NATIONAL REGISTER OF HISTORIC PLACES INVENTORY -- NOMINATION FORM



#### CONTINUATION SHEET Description ITEM NUMBER 7 PAGE 2

The plan is that of two rooms over two rooms and the house has a two story addition off the rear, which gives the overall plan a "T" shape. The front facade, divided into three bays by the columns of the porch, contains six over six windows topped with simple entablatures that are symmetrically placed in each end bay while a door with sidelights and transom is found in each center bay. The house, clad in pine clapboard, painted blue with white trim, is terminated on each end by brick chimneys that externally runs through the total height of the house.

#### The Riverview Hotel (1914)

This two-story brick building with a full veranda on each floor was built in 1914 on the site of what had once been St. Marys' commissary and railroad office. Shops and the hotel lobby are found on the ground floor while the actual hotel rooms are located on the second floor off a central hall.

Wheeler, Ready and Norris Streets are three north-south streets that also possess a rather large number of notable structures. On Wheeler Street, some of the more outstanding structures are the Pratt-Gillican House, Christ Episcopal Church (1869), the Arnow-Bunkley House (1910-1915) and the Russell-Lovell House (1915). The most notable of these is the Pratt-Gillican House:

#### Pratt-Gilican House (1825)

Central hall in plan, with the entrance on the second floor, this house is one of the earliest dwellings in the county and representative of many of the "Sand Hills" raised cottages found in the Savannah area. The ground floor is stuccoed while the top floor is clad in pine clapboard painted white. The front porch is not original (the original wrapped around three sides of the house with rounded corners) and was probably altered around the turn of the century. Built by the Reverend Horace Pratt as his library or study, (it is not quite clear which, precisely) this cottage was built before Orange Hall.


Along Ready Street are found seven structures that stand out in the St. Mary's community. Among others, these are the Buddell House, Flood House, Tompkins House (c.1890), Miller House, Stone House (c.1880), and the Frohock-Bauknecht House (altered c.1901).

#### Buddell House

The Buddell House is a two story front-end gable frame with a classically inspired treatment of the facade. Plain, square columns on the two-story porch contrast vividly with the elaborate jig-saw work of the upper porch rail-guard. The house possesses a one-story side hall.

## UNITED STATES DEPARTMENT OF THE INTERIOR NATIONAL PARK SERVICE

# NATIONAL REGISTER OF HISTORIC PLACES INVENTORY -- NOMINATION FORM



CONTINUATION SHEET Description ITEM NUMBER 7 PAGE 3

#### Frohock-Bauknecht House

The Frohock-Bauknecht House is actually not one house, but two: earlier in this century (probably around 1900-1901) two plantation plains were combined to form a single structure in the shape of a "T". Heavy ionic columns support a porch which extends from the original east front of one plantation plain to the original (old) front on the southern-oriented plantation plain; a second floor, classically inspired porch on the east front has now been enclosed, forming a strange projection of the main block of the house over the front porch. This house has apparently been much-altered and little information is available to explain its present state. Photographs from 1890 show the house to have been a <u>three</u> storied elevated plantation plain with a two story porch.

Norris Street contains several typical residences but 212 East Conyers, on the corner with Norris Street probably is the most unusual:

### Oliver Residence, 212 East Conyers (1900-1905)

A raised cottage executed in pine and resting on brick piers, this house stands a full story above ground with only open space beneath. The house is, indeed, unusual in appearance; in plan it is square with a central chimney, yet the north-east corner for seemingly no reason (it is not the entrance) has been "bevelled" off. A small entrance porch reached by a long flight of stairs reflects the bevelling of the corner of the house. The building was erected around 1900-1905 by Dr. Oliver.

Another interesting St. Marys' structure is the Presbyterian Church on West Conyers built in 1808:

#### Presbyterian Church (1808)

A white, pine, clapboard structure with a projecting wooden bell-tower, which also acts as an entrance portal, is not as outstanding for its architecutre as it is for its "historic" bell. Cast by Paul Revere, this bell is one of 389 that were made by Paul and Joseph Warren Revere from 1792 to 1826. Only 78 were still in use by 1911 (since most had been badly hung and tone injured) as 88 had been destroyed by fire, lightening or by cracking and 5 were in museums.

Two of St. Mary's other interesting features are the waterfront and the Oak Grove Cemetery. The waterfront, now much deteriorated, has all but vanished as a significant, working harbor. Consisting of a narrow strip of land which today runs for only a portion of the town's width, the only elements remaining in the area are contemporary:

## UNITED STATES DEPARTMENT OF THE INTERIOR NATIONAL PARK SERVICE

# NATIONAL REGISTER OF HISTORIC PLACES INVENTORY -- NOMINATION FORM

FOR NPS USE	ANIX	~ 90,00,000
run mra uac	CONARCE AND A CONTRACT OF A	
	- 200 M 1999 - 127 M 1999 - 127 - 127 - 127 - 127 - 128 - 128 - 128 - 128 - 128 - 128 - 128 - 128 - 128 - 128 -	9 W Y Y
- 승규는 아파로 - 소전 관계 관계 성장이	성용 X222 (1996) 전 가지 않는 것 않는 것 같은 것 않는 것 같은 것 같	1 9 2 Y A .
	. 변경성과 제가 수요 한다는 것도 다 한다. 그는 소문을 선물을	- 1801 A - 320
	A MA A 4695	a hhan taras
RECEIVED	DEC 3 0 1975	e 1993 yn 24
		here to
N 96600 ( J. K.	279 279 279 2010 - Child Children Antonio - State Activity	5 - 20 - 20 Mar
안 안 같은 것 같은 것이 같은 것	안 없는 것에서 말 같아요. 것은 것은 것이 같이 많이 많이 많이 했다.	C 384 Sei 44
는 가슴에 가슴을 가슴을 가지 않는 것이다. 가슴 가슴을 가슴을 가슴을 가슴을 가슴을 가슴을 가슴을 가슴을 가슴을	anna an	전 사람이 안을 잘 못 했다.
NGR (1808) 20 20 20 20 20 20 20 20 20 20 20 20 20	1 1 1 107C	$b \approx b + A \gamma M$
DATE ENTERE	- MAY 1 <b>3</b> 1976	49, 797 A - 23
DWIT FILTETTE		i saide de la d

CONTINUATION SHEET Description ITEM NUMBER 7 PAGE 4

new docks, new buildings and the like. A cannon, remmant of the day when St. Marys was a fortified area, still stands aimed at the river, just in front of the Riverview Hotel at the south end of Osborne Street. Oak Grove Cemetery, some of whose unmarked graves probably pre-date the oldest marked grave, (that of Richard Gascoigne, a native of Warwickshire, England; 1801), is the major burial place for residents of St. Marys. Here, among the many leading citizens, Revolutionary War, Civil War and more recent graves, stand what are probably the most significant tombs in the area - those of the Acadians - French Hugenots who, driven from their homeland and persecuted for their religious beliefs, settled in and around St. Marys and found in this cemetery in a new country, their final resting place.

CONTINUATION Verbal Boundary Description ITEM NUMBER 10 PAGE 2

of West Weed in westerly direction to Oak Grove Cemetery; proceed south along Western boundary of Oak Grove Cemetery to the St. Marys River.

	LA	LATITUDE		LONGITUDE		
NW	30°	44'	36"	81°	33'	24"
NE	30°	44'	36"	81°	32'	39"
SE	30°	44'	00"	81°	32'	39"
SW	30°	44'	00"	81°	33'	24"

# 8 SIGNIFICANCE

PERIOD	AR	EAS OF SIGNIFICANCE CH	IECK AND JUSTIFY BELOW	
PREHISTORIC	ARCHEOLOGY-PREHISTORIC	XCOMMUNITY PLANNING	-LANDSCAPE ARCHITECTURE	RELIGION
1400-1499	X_ARCHEOLOGY-HISTORIC	CONSERVATION	LAW	SCIENCE
1500-1599	AGRICULTURE	ECONOMICS	LITERATURE	SCULPTURE
1600-1699	* ARCHITECTURE	EDUCATION	MILITARY	SOCIAL/HUMANITARIAN
<u>X</u> 1700-1799	ART	ENGINEERING	MUSIC	THEATER
X1800-1899	COMMERCE	XEXPLORATION/SETTLEMENT	-PHILOSOPHY	TRANSPORTATION
<u>X</u> 1900-	COMMUNICATIONS	INDUSTRY	POLITICS/GOVERNMENT	OTHER (SPECIFY)
		INVENTION		· · · · · ·

#### SPECIFIC DATES

BUILDER/ARCHITECT

### STATEMENT OF SIGNIFICANCE

Early claims purport that the French explorer Jean Ribault, who sailed from Haure de Grace, France in 1562, was responsible for the first settlement at St. Mary's, which today is located on a river that bears the same name and constitutes the official border between Georgia and Florida. Ribault, in the course of his explorations, abandoned the Indian name for the river, Thalthlothlaguphka, meaning "rotten fish", and called it the Seine; sailing the Georgia coast for years, the adventurous Frenchman went on to discover the Satilla, Altamaha, Ogeechee and Savannah Rivers. According to local tradition, the present name of the river and town, St. Marys, is derived from that of a Spanish mission which was located nearby, in 1566.

Built on the north bank of the St. Marys River at a place called Buttermilk Bluff, the original town was built on a tract of land some 1620 acres in size that had been purchased on December 12, 1787 by the town proprietors from Jacob Week for a paltry \$38. The town's proprietors were a body of twenty men who acted as both "founding fathers" and as "overseers" of the community's well-being. These men were: Issac Wheeler, William Norris, Nathaniel Ashley, William Ashley, Lodowick Ashley, James Seagrove, James Finley, John Fleming, Robert Seagrove, Henry Osborne, Thomas Norris, Jacob Weed, John Alexander, Langley Bryant, Jonathan Bartlett, Stephen Conyers, William Ready, Prentis Gallup, Simeon Dillingham and Richard Cole.

The city of St. Mary's was first laid out, in a square grid fashion with six city plazas or "squares" by James Finley, County Surveyor, in August 1788; it was officially recorded on January 5, 1789. Laid out a second time, by a legislative act of December 5, 1792, the town was surveyed again by James Parker and recorded in map form (still in existence) by Parker, Hopkins and Meers. One of Georgia's oldest towns, the city was eventually incorporated by an act of the legislature and officially chartered as St. Marys in 1802.

St. Marys was the first seat of Camden County (1792-1800) and its third seat (1871-1923); an act of August 11, 1923 authorized removal of the county seat from the town to Woodbine. A bustling seaport from 1787 until the mid 1840's St. Marys, only nine miles upriver from the Atlantic Ocean, was harbor to many a steamship and frigate plying the Atlantic coast and especially for those on the Savannah to Fernandina run. A short railroad, originally built at the turn of the century and later connected to the Savannah-Jacksonville tracks of the Seaboard Airline, increased St. Marys importance as a commercial town which did considerable trade for years in lumber, fruit, vegetables and seaisland cotton.

Architecturally, St. Marys is significant as an excellent example of an early port city and a typical out-post in an area of low inhabitance. Many of its individual structures are highly significant as good examples of early residential and religious structures in Georgia.

# 9 MAJOR BIBLIOGRAPHICAL REFERENCES

Records of the Office of the Surveyor General, Georgia State Archives, Atlanta Camden County Newspaper Clippings File, Georgia Department of Natural Resources, Historic Preservation Section

The Bells of Paul Revere, 1941.

# **10 GEOGRAPHICAL DATA**

.

VERBAL BOUNDARY DESCRIPTION

C

Starting at a point on the south bounded by the St. Marys River and running east to the centerline of Norris Street; proceed north to the centerline of East Alexander Street at which point proceed west to centerline of Ready Street; proceed south along Ready Street to East Conyers; proceed along rear lot lines of structures on North side of Conyers in a westerly direction to the western-most lot lines of the structures at Seagrove and Conyers; proceed along centerline of Conyers east to the rear lot lines of structures on Wheeler Street: proceed south to centerline of Weel Street: proceed along centerline of Weel Street Street Street centerline of Conyers week Street Street Street centerline of Conyers week Street Street Street centerline of Conyers week Street Street centerline of Conyers week Street centerline centerline of Conyers week Street centerline centerline of Conyers week Street centerline centerli

LIST ALL STATES AND COUNTIES FOR PROPERTIES OVERLAPPING STATE OR COUNTY BOUNDARIES (cont.)

D

STATE	CODE	COUNTY		CODE
STATE	CODE	COUNTY		CODE
<b>11</b> FORM PREPAR	ED BY			
H. Lee Dunagan, Int	ern (Elizabeth Z. Mac	gregor, Archi	itectural Historiar DATE	, Consultant)
Historic Preservati	on Section, Dept. Nat	ural Resource	es <u>( Septemb</u> TELEPHONE	er 11, 1975
	et, S.W., Room 703C	<b></b>	404-656-284 STATE	0
Atlanta			Georgia	· · · · · ·
	IC PRESERVATIO			<b>N</b>
NATIONAL		TE <u>X</u>	LOCAL	
hereby nominate this proper				
TITLE STATE HIST	David ORIC PRESERVATION OFF	M. Sherman CER	DATE	
FOR NPS USE ONLY I HEREBY CERTEY THAT		) IN THE NATIONA		13/26
DIRECTOR OFFICE OF A ATTEST	AL REGISTER	BESERVATION	DATE D	12:74
				<u></u>

GPO 092.453

