UNITED STATES DEPARTMENT OF THE INTERIOR NATIONAL PARK SERVICE

FOR NPS USE ONLY

New Jersey

SEEI	NSTRUCTIONS IN HOW T TYPE ALL ENTRIES (			3
NAME				
HISTORIC Holme	es-Tallman House			
AND/OR COMMON Brown	n's Corner House		And the second s	
LOCATION	NW of gam	eoburg at		
STREET & NUMBER	Gerner-South River -	Cranbury Road and B	rown's Corner Road	ls.
CITY, TOWN T			NOT FOR PUBLICATION  CONGRESSIONAL DISTRICT	
Sout	ames burg vic. th-Brunswick-Township	VICINITY OF	4th	
STATE	New Jersey	CODE 34	county Middlesex	CODE 023
CLASSIFIC	ATION			
CATEGORY	OWNERSHIP	STATUS	PRESENTUSE	
X DISTRICT	X_PUBLIC	XOCCUPIED	AGRICULTURE	MUSEUM
BUILDING(S)	PRIVATE	UNOCCUPIED	COMMERCIAL	<b>▼</b> PARK
STRUCTURE	ВОТН	WORK IN PROGRESS	EDUCATIONAL	PRIVATE RESIDEN
SITE	PUBLIC ACQUISITION	ACCESSIBLE	ENTERTAINMENT	RELIGIOUS
OBJECT	IN PROCESSBEING CONSIDERED	YES: RESTRICTED	GOVERNMENT	SCIENTIFIC
	BEING CONSIDERED	X YES: UNRESTRICTED	INDUSTRIAL MILITARY	TRANSPORTATIONOTHER:
OWNER OI	FPROPERTY			
	Mrs. George Baker			
STREET & NUMBER				
RFD, Sou	th River- Cranbury Ros	ad		
CITY, TOWN			STATE	
Jamesbur		VICINITY OF	New Jez	rsey
LOCATION	I OF LEGAL DESCR	IPTION		
COURTHOUSE, REGISTRY OF DEEDS,		Administration Bui	lding	
STREET & NUMBER	John F. Kennedy	Square		
CITY, TOWN			STATE	
	New Brunswick		New J∉rs	ev
REPRESEN	TATION IN EXIST	ING SURVEYS		
	x County Inventory of		te <b>ctural</b> Resources	1
DATE				
1979		FEDERALS	TATE *COUNTY _LOCAL	
DEPOSITORY FOR SURVEY RECORDS	Middlagay County C	1]+11ma] and Ha-4+	. Commissie	
	Middlesex County Co	Trans and Hellrage	STATE	

841 Georges Road, North Brunswick

#### CONDITION

CHECK ONE

**CHECK ONE** 

XEXCELLENT \_\_GOOD

\_\_FAIR

\_\_DETERIORATED
\_\_RUINS

\_\_UNEXPOSED

\_\_UNALTERED

X ORIGINAL SITE

MOVED DATE

#### DESCRIBE THE PRESENT AND ORIGINAL (IF KNOWN) PHYSICAL APPEARANCE

The Holmes-Tallman House is a Carpenter's Italianate large farmhouse or villa. Of wood, on a brick foundation, it originally consisted of a 3-story cubical main section, with a 2-story wing to the rear. A 1-story addition, consistent in style with the original construction, was made to the wing at the end of the nineteenth century.

There are five bays on the front of the main section and four on the sides. A 1-story porch surrounds the front and both sides. Its roof, with bracketed eaves, is carried on tapered paneled piers, square in section, which rest on high, square, paneled bases. The piers have a necking of eyelet jigsaw work. Matching pilasters mark the building's corners.

Entrance is through a doorway with corsetted architrave and segmental transom. There is a double-leafed paneled door. All other openings on the first floor are French windows with projecting lintels decorated with eyelet work similar to that on the piers. Similar lintels surmount the 2/2 sash of the second floor. Fenestration of the attic story consists of paired, arched single-pane windows. All openings, except the door, are hung with movable louvered shutters.

The house is covered with a shallow hip roof, crowned by a square cupola pierced by double arched windows. Two brick chimneys rise on either side. Wide overhanging eaves on both roof and cupola rest, like those of the veranda, on open brackets with acorn drops.

Trim on the wing repeats that of the main section at smaller scale. There is a small conservatory on the southwest side of the wing.

In plan, the first floor of the main section features a conventional central stairhall. To the left are a pair of square rooms separated by sliding doors, each with a fireplace. To the right is a double parlor, also with two fireplaces, but open through its entire length, although marked at the center by a segmental arch resting on floriated consoles. There are four rooms and a bath on the second floor and six in the attic. The 2-story wing has two rooms on the first floor, one, according to the present owner, the original dining room, the other the kitchen, with a back stair running along the wall dividing the wing from the main section. The 1-story wing, added by the present owner's grandfather, consists of a single room, the present kitchen, with adjacent pantry. There is a cellar under all of the house except the 1-story wing. It still contains the hot-air furnance installed c.1870. This consists of a square brick chamber containing a cast-iron firebox. The door to the stokehole is inscribed "Janes/Patent N.Y.".

### 8 SIGNIFICANCE

	PERIOD	AREAS OF SIGNIFICANCE CHECK AND JUSTIFY BELOW						
_	_PREHISTORIC	ARCHEOLOGY-PREHISTORIC	COMMUNITY PLANNING	LANDSCAPE ARCHITECTURE	RELIGION			
_	_1400-1499	ARCHEOLOGY-HISTORIC	CONSERVATION	LAW	SCIENCE			
_	_1500-1599	AGRICULTURE	ECONOMICS	LITERATURE	SCULPTURE			
<b>x</b> _17	_1600-1699	X_ARCHITECTURE	EDUCATION	MILITARY	_SOCIAL/HUMANITARIAN			
	_1700-17 <b>99</b>	ART	ENGINEERING	MUSIC	THEATER			
	_1800-1899	COMMERCE	EXPLORATION/SETTLEMENT	PHILOSOPHY	TRANSPORTATION			
_	_1900-	COMMUNICATIONS	INDUSTRY	POLITICS/GOVERNMENT	_OTHER (SPECIFY)			
_		·	INVENTION					
SPECIFIC DATES		ES	BUIL DER/ARCHITECT					

STATEMENT OF SIGNIFICANCE

The Holmes-Tallman House is an outstanding example of the large, square "Carpenter's Italianate" farmhouse elaborated with full attic and cupola. It is unique in Middlesex County and one of the finest of its type in New Jersey. It is all the more significant for its remarkable state of preservation. Not only are the exterior and setting intact, but so is all the interior architectural decor, including lighting fixtures, carpets, and some furnishings purchased for the house by Jacob Tallman over a century ago.

Such houses were ultimately derived from the wedding of Italianate villa and palazzo forms with a plan type utilized since the eighteenth century. They translated into wood designs featured for masonry construction in pre-Civil War pattern books. The closeset parallel to the Holmes-Tallman House ia Villa #3 in Riddell's Architectural Design of 1861.

A building appears at approximately the location of the Holmes-Tallman House on the 1850 map of Middlesex County, belonging to A. Gulick. However, according to family tradition, the house was built by Francis Holmes, c. 1860, and purchased by the present owners great-great grandfather, Jacob B. Tallman in Stylistically the 1860 date is certainly more likely, and it may be assumed that the present house replaced an earlier building on the same site.

Tradition is confirmed by title transfers. Francis Holmes purchased two parcels of property from the estate of Aaron Gulick, executor, in 1858 and 1860. In 1869 these were sold by, Holmes to James Gulick, who resold them the following year to Jacob B. Tallman.2 The house has remained in the hands of his decendants ever since.

Although no specific threat to the Holmes-Tallman House is imminent, it is located at the junction of roads serving two of the fastest-growing municipalities in Middlesex County, South Brunswick and Monroe. Pressure to ease traffic congestion in the southern portion of the county is growing and proposals to widen the roads or redesign the intersection are expected to surface in the near future.

Ibid.: 119, 680; 124, 628

 $<sup>^{1}</sup>_{\circ}$ Middlesex County deeds: 86, 110; 86, 112

### 9 MAJOR BIBLIOGRAPHICAL REFERENCES

Jamesburg

4,416,818,4,0

10 GEOGRAPHICAL DATA

ACREAGE OF NOMINATED PROPERTY

2 \*\*\*

1514519.9.0

QUADRANGLE NAME UTM REFERENCES

al 1, 81

Junior Leagues of New Jersey. New Jersey: A Heritage for Now and Tomorrow. N.P. (1976).

See Continuation Sheet

QUADRANGLE SCALE 1:24000

Riddell, John. Architectural Designs for Model Country Residences. Philadelphia (1861).


VERBAL BOUNDARY DESCRIPTION Beginning at the intersection of South River-Cranbury and Brown's Corner Road, thence southeast 1300 meters along Brown's Corner Road, thence southwest 800 meters, thence northwest 1000 meters, then along South River-Cranbury to the place of beginning. LIST ALL STATES AND COUNTIES FOR PROPERTIES OVERLAPPING STATE OR COUNTY BOUNDARIES STATE CODE COUNTY CODE COUNTY CODE STATE CODE FORM PREPARED BY NAME / TITLE Constance M. Greiff, Director DATE ORGANIZATION Heritage Studies, Inc. STREET & NUMBERD #4, Box 864, Mapleton Road TELEPHONE 609-452-1754 CITY OR TOWN STATE Princeton New Jersey 12 STATE HISTORIC PRESERVATION OFFICER CERTIFICATION THE EVALUATED SIGNIFICANCE OF THIS PROPERTY WITHIN THE STATE IS: STATE. X NATIONAL \_\_ LOCAL As the designated State Historic Preservation Officer for the National Historic Preservation Act of 1966 (Public Law 89-665), I hereby nominate this property for inclusion in the National Register and certify that it has been evaluated according to the criteria and procedules set forth by the National Park Service Deputy , STATE HISTOR TITLE Commissioner. Department of Environmental Protection FOR NPS USE ONLY HERÈBY CERTIFY THAT THIS PROPERTY IS INCLUDED IN THE NATIONAL REGISTER TEST 1000be GPO 921-803

FHR-8-300A (11/78)

UNITED STATES DEPARTMENT OF THE INTERIOR HERITAGE CONSERVATION AND RECREATION SERVICE

# NATIONAL REGISTER OF HISTORIC PLACES INVENTORY -- NOMINATION FORM

Holmes - Tallman House South Brunswick Township Middlesex County New Jersey 034 CONTINUATION SHEET



ITEM NUMBER

7 PAGE 1

### 7. DESCRIPTION (continued)

Decorative devices on the first floor are rich. There is a tessellated tile floor in the hall. The stair, with turned balusters, paneled polygonal newel, and floriated ends, rises through three stories, curving at the landings. There is a statuary niche at the first landing. The hall and all first floor rooms have richly molded composite cornices floral centerpieces. All fireplaces throughout the house are supplied with arched, marbleized slate mantels, only two of which have been repainted. There are original wideboard floors throughout, except on the first floor of the wing.

The setting for the house is evocative of the era of its construction. Curving drivies and randomly distributed specimen trees characterize the land-scaping. A relatively modern garage has been erected southwest of the house. However, further to the southwest is the original carriage house, a simple gable-roofed building. Along the road front to the northwest are distributed three cast-iron urns with griffon handles, resting on square cast-iron bases with applied lions' heads.

Form No. 10-300a (Rev. 10-74)


UNITED STATES DEPARTMENT OF THE INTERIOR NATIONAL PARK SERVICE

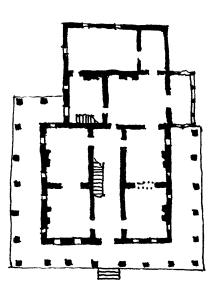
# FOR NPS USE ONLY RECEIVED JUL 2 3 1979 DATE ENTERED

## NATIONAL REGISTER OF HISTORIC PLACES INVENTORY -- NOMINATION FORM

Holmes-Tallman House
Sputh Brunswick Township
Middlesex County New Jersey 034
CONTINUATION SHEET HOlmes-Tallmanitem NUMBER

7 PAGE 2





FHR-8-300A (11/78)

UNITED STATES DEPARTMENT OF THE INTERIOR HERITAGE CONSERVATION AND RECREATION SERVICE

### NATIONAL REGISTER OF HISTORIC PLACES INVENTORY -- NOMINATION FORM

Holmes- Tallman House South Brunswick Township Middlesex County RECEIVED JUL 2 3 879
SEP , 1 2

FOR HCRS USE ONLY

ITEM NUMBER PAGE

9. MAJOR BIBLIOGRAPHICAL REFERENCES (continued)

"Map of Middlesex County, New Jersey." J. W. Otley and J. Keily. Camden (1850).
Interview with Mrs. George H. Baker. January 1979.