OMB No. 10024-0018

United States Department of the Interior National Park Service

NOV 1 6 1992

National Register of Historic Places Registration Form

NATIONAL REGISTER

This form is for use in nominating or requesting determinations for individual properties and districts. See instructions in *How to Complete the National Register of Historic Places Registration Form* (National Register Bulletin 16A). Complete each item by marking "x" in the appropriate box or by entering the information requested. If an item does not apply to the property being documented, enter "N/A" for "not applicable." For functions, architectural classification, materials, and areas of significance, enter only categories and subcategories from the instructions. Place additional entries and narrative items on continuation sheets (NPS Form 10-900a). Use a typewriter, word processor, or computer, to complete all items.

. Name of Property						-			
istoric name	South Atla	ntic	Investr	ment Corpo	oration	Building	3		
ther names/site number	8DU5591								
. Location									<u>_</u>
reet & number	35-39 West	. Moni	roe Stre	æt		n/	/a	☐ not for	publication
ty or town	Jacksonvil	lle				n/	/a	_ 🗆 vicir	nity
ateFlorida	code	FL	_ county _	Duval		code	031	_ zip code	32202
. State/Federal Agenc	y Certification								
meets does not a pationally statewing signature of certifying of Edocrida Division	ide 🔀 locally. (🗆 :	See con	Depui	eet for addition SH Date	190	11/12/9		varation	
ationally \square statewi	ide 🖾 locally. (🗆 : Walk	See con	Depui	eet for addition ty SH Date ces, Bure	PO au of Hi	11/12/9	rese		
Signature of certifying of comments.)	ide Mocally. (Compared to the story and bureau erty meets deficial/Title	See con	Depui	eet for addition ty SH Date ces, Bure	PO au of Hi	11/12/9	rese		
Signature of certifying of Fdorida Divisity State of Federal agency In my opinion, the proper comments.) Signature of certifying of State or Federal agency	ide Mocally. (Con of Histor and bureau fficial/Title and bureau	See con	Depui	eet for addition Ly SH Date Date Des, Burea ational Register	PO au of Hi	11/12/9	rese		
Signature of certifying of Fdorida Division State of Federal agency In my opinion, the proper comments.) Signature of certifying of State or Federal agency National Park Service ereby certify that the proper entered in the National	ide Mocally. (Con of Histor and bureau erty meets deficial/Title and bureau erty terms to deficial/Title and bureau erty Register.	See con	Resource	Date Date Date Date Date	e Keeper	11/12/9	erese	neet for addi	
Signature of certifying of Fdorida Division State of Federal agency In my opinion, the proper comments.) Signature of certifying of State or Federal agency National Park Service ereby certify that the proper	ide I locally. (See con	Resource	eet for addition Ly SH Date Date Date Date	e Keeper	II/I2/9 Storic F	erese	neet for addi	tional
Signature of certifying of Fdorida Division State of Federal agency In my opinion, the proper comments.) Signature of certifying of State or Federal agency National Park Service entered in the National See continuation determined eligible for National Register	ide I locally. (See con	Resource	Date Date Date Date Date	e Keeper	II/I2/9 Storic F	erese	neet for addi	tional
Signature of certifying of Fdorida Division State of Federal agency In my opinion, the proper comments.) Signature of certifying of State or Federal agency National Park Service the Park Ser	ide Ideally. (Ideally. Ideally. (Ideally. Ideally. (Ideally. Ideally. (Ideally. Ideally.	See con	Resource	Date Date Date Date Date	e Keeper	II/I2/9 Storic F	erese	neet for addi	tional

South	Atlant	ic	Invest	tment
Corpo	ration Property	Bui	lding	
Name of	Property			

Duval	œ.,	FL
County ar	nd State	

Ownership of Property (Check as many boxes as apply)	Category of Property (Check only one box)	Number of Re (Do not include pr	sources within Property eviously listed resources in the	count.)
😾 private	☑ building(s)	Contributing	Noncontributing	
☐ public-local	☐ district	1	0	buildings
☐ public-State☐ public-Federal	☐ site ☐ structure	0	0	sites
— ,	□ object	0	0	structure
		0	0	objects
		1	0	Total
Name of related multiple p (Enter "N/A" if property is not part Historic Buildings of	Downtown	Number of co in the Nationa	ntributing resources pre I Register	eviously listed
Jacksonville, Florida		0		
6. Function or Use				
Historic Functions (Enter categories from instructions)		Current Function (Enter categories from		
commerce/Trade: Busi	ness	Vacant: No	t in use	
				to allow a second
	si v.			
	4			
7. Description				
Architectural Classification (Enter categories from instructions)		Materials (Enter categories from	n instructions)	
Late 19th & 20th Cen	tury Revivals:	foundation	Concrete	
<u>Italian Renaissa</u>	nce	walls	Brick	
		roof	Asphalt	1.000
			Ceramic Tile	
			Polychromatic Til	e

Narrative Description (Describe the historic and current condition of the property on one or more continuation sheets.)

Record # ___

Duval	œ.,	FL
County an	d State	

8. Statement of Significance **Applicable National Register Criteria** Areas of Significance (Mark "x" in one or more boxes for the criteria qualifying the property (Enter categories from instructions) for National Register listing.) Architecture -☐ A Property is associated with events that have made a significant contribution to the broad patterns of our history. ☐ **B** Property is associated with the lives of persons significant in our past. C Property embodies the distinctive characteristics of a type, period, or method of construction or represents the work of a master, or possesses high artistic values, or represents a significant and Period of Significance distinguishable entity whose components lack individual distinction. 1925 □ D Property has yielded, or is likely to yield, information important in prehistory or history. And single of an all the state of the **Criteria Considerations** Significant Dates (Mark "x" in all the boxes that apply.) 1925 Property is: ☐ A owned by a religious institution or used for religious purposes. Significant Person (Complete if Criterion B is marked above) ☐ **B** removed from its original location. n/a C a birthplace or grave. **Cultural Affiliation** D a cemetery. n/a ☐ **E** a reconstructed building, object, or structure. ☐ **F** a commemorative property. Architect/Builder \square G less than 50 years of age or achieved significance within the past 50 years. Marsh & Saxelbye, architects .Davis, Charles J., Jr., builder **Narrative Statement of Significance** (Explain the significance of the property on one or more continuation sheets.) 9. Major Bibliographical References **Bibilography** (Cite the books, articles, and other sources used in preparing this form on one or more continuation sheets.) Primary location of additional data: Previous documentation on file (NPS): ☐ preliminary determination of individual listing (36 State Historic Preservation Office ☐ Other State agency CFR 67) has been requested previously listed in the National Register ☐ Federal agency previously determined eligible by the National □ Local government ☐ University Register □ Other ☐ designated a National Historic Landmark Name of repository: ☐ recorded by Historic American Buildings Survey ☐ recorded by Historic American Engineering

Name of Property	County and State
10. Geographical Data	
Acreage of Property Less than 1 acre	
UTM References (Place additional UTM references on a continuation sheet.)	
1 1 7 4 3 7 2 9 0 3 3 5 5 1 9 0 Northing	Zone Easting Northing 4
Verbal Boundary Description (Describe the boundaries of the property on a continuation sheet.)	☐ See continuation sheet
Boundary Justification (Explain why the boundaries were selected on a continuation sheet.)	
11. Form Prepared By	
name/title Stephen Olausen/Barbara E. Mattick	, Historic Sites Specialist
organization Bureau of Historic Preservation	date November 1992
street & number R.A. Gray Blg., 500 S. Bronon	ugh Street telephone (904) 487-2333
city or town	state Florida zip code 32399-0250
Additional Documentation	
Additional Documentation Submit the following items with the completed form:	
Submit the following items with the completed form: Continuation Sheets	
Submit the following items with the completed form: Continuation Sheets Maps	utho proporty's location
Submit the following items with the completed form: Continuation Sheets Maps A USGS map (7.5 or 15 minute series) indicating	Temperatura
Submit the following items with the completed form: Continuation Sheets Maps A USGS map (7.5 or 15 minute series) indicating	Temperatura
Submit the following items with the completed form: Continuation Sheets Maps A USGS map (7.5 or 15 minute series) indicating	Temperatura
Submit the following items with the completed form: Continuation Sheets Maps A USGS map (7.5 or 15 minute series) indicating A Sketch map for historic districts and properties	s having large acreage or numerous resources.
Submit the following items with the completed form: Continuation Sheets Maps A USGS map (7.5 or 15 minute series) indicating A Sketch map for historic districts and properties Photographs Representative black and white photographs of	s having large acreage or numerous resources.
Submit the following items with the completed form: Continuation Sheets Maps A USGS map (7.5 or 15 minute series) indicating the complete series and properties of the complete series and properties. A Sketch map for historic districts and properties.	s having large acreage or numerous resources.
Submit the following items with the completed form: Continuation Sheets Maps A USGS map (7.5 or 15 minute series) indicating A Sketch map for historic districts and properties Photographs Representative black and white photographs of Additional items	s having large acreage or numerous resources.
Submit the following items with the completed form: Continuation Sheets Maps A USGS map (7.5 or 15 minute series) indicating A Sketch map for historic districts and properties Photographs Representative black and white photographs of Additional items (Check with the SHPO or FPO for any additional items)	s having large acreage or numerous resources.
Submit the following items with the completed form: Continuation Sheets Maps A USGS map (7.5 or 15 minute series) indicating A Sketch map for historic districts and properties Photographs Representative black and white photographs of Additional items (Check with the SHPO or FPO for any additional items) Property Owner (Complete this item at the request of SHPO or FPO.) Joseph, Larose	s having large acreage or numerous resources.
Submit the following items with the completed form: Continuation Sheets Maps A USGS map (7.5 or 15 minute series) indicating A Sketch map for historic districts and properties Photographs Representative black and white photographs of Additional items (Check with the SHPO or FPO for any additional items) Property Owner (Complete this item at the request of SHPO or FPO.) name Joseph Larose	s having large acreage or numerous resources. the property.

South Atlantic Investment

Paperwork Reduction Act Statement: This information is being collected for applications to the National Register of Historic Places to nominate properties for listing or determine eligibility for listing, to list properties, and to amend existing listings. Response to this request is required to obtain a benefit in accordance with the National Historic Preservation Act, as amended (16 U.S.C. 470 et seq.).

Estimated Burden Statement: Public reporting burden for this form is estimated to average 18.1 hours per response including time for reviewing instructions, gathering and maintaining data, and completing and reviewing the form. Direct comments regarding this burden estimate or any aspect of this form to the Chief, Administrative Services Division, National Park Service, P.O. Box 37127, Washington, DC 20013-7127; and the Office of Management and Budget, Paperwork Reductions Projects (1024-0018), Washington, DC 20503.

United States Department of the Interior National Park Service

National Register of Historic Places Continuation Sheet

ection number7	Page	1	South Atlantic Investment Corporation Building,
Gection Hamber	raye		Jacksonville, Duval Co., FL

SUMMARY

The South Atlantic Investment Corporation Building is a 1925 two-story, masonry, commercial edifice located at 35-39 West Monroe Street in downtown Jacksonville, Florida. The edifice is a noteworthy Italian Renaissance commercial building in downtown Jacksonville. It contributes to the Historic Buildings of Downtown Jacksonville multiple property group under associated property type F.1, Historic Commercial Buildings of Downtown Jacksonville, 1901-1927.

PRESENT AND ORIGINAL APPEARANCE

Setting

The South Atlantic Investment Building is located on West Monroe Street and occupies the west sixty feet of lot 2 of block 34H of the Jax Hart's Map subdivision. Two-story masonry commercial buildings abut it on either side. Neighboring to the east is the Buckman and Ulmer Building, one of the four Italian Renaissance commercial buildings in Jacksonville, designed by Marsh & Saxelbye.

Present Appearance

Exterior

Rising two-stories to a pent roof, the <u>south (main)</u> <u>elevation</u> of the South Atlantic Investment Corporation Building consists of a lower storefront and upstairs office space (Photo 1). Possessing overall symmetry, the two storefronts are divided by a central bay which is accentuated with a cast stone arch. The arch is detailed with stylized dolphin motifs (Photo 2). The two storefronts consist of fixed plate glass show windows and recessed center entrances. An overhanging cornice divides the first and second levels. The second level has a series window openings finished with paired or single 6/6 double-hung sash. The two center single windows have arched surrounds (Photo 3). Other features include occuli, a heavily ornamented pent roof with elaborate cast stone work, a polychromatic tile frieze, dentils, cornice molding, and a pantile surface (Photo 4).

United States Department of the interiorNational Park Service

National Register of Historic Places Continuation Sheet

Section number	7	Page	2	South Atlantic	Investment	Corporation	Building,
		. ago		Jacksonvil:	le, Duval Co)., FL	

The <u>east elevation</u> is visible through an extremely small air space between it and the neighboring building to the east. The <u>west elevation</u> is completely obscured from view, as it abuts the neighboring building for its entire length. The <u>north (rear) elevation</u> is asymmetrical. It is surfaced with a brick exterior and has rectangular window openings finished with 2/2 double-hung sash (Photos 5 & 6). An offset entrance is located at the west corner of the facade.

Interior

Patrons enter the ground level through the recessed storefront doors (Photo 7). The showrooms open into each other behind the enclosed center stair to the second story. Square piers, which support the second story, form a grid across the entire showroom area. The remainder of the ground level consists of storerooms, baths, and a dressing room which are located at the rear of the building (Photo 8). Stairs, located in each storeroom ascend to more storage space on the second story (Photo 9). The second story office space, now serves as a stockroom for the shoe store in the adjoining building.

ALTERATIONS

Exterior

Changes to the south elevation are limited to the modern fixed plate glass show windows with metal frames. There are no detectable changes to any of the other facades.

Interior

The ground level was initially two retail spaces. The two spaces are now adjoined, as the center partition was removed. The storage spaces in the rear of the ground level are intact for the most part.

United States Department of the Interior National Park Service

National Register of Historic Places Continuation Sheet

Section number8	Page1	South Atlantic Investment Corporation Building, Jacksonville, Duval Co., FL
-----------------	-------	--

SUMMARY

The South Atlantic Investment Corporation Building is significant at the local level under National Register Criterion C as an excellent example of the Italian Renaissance style used for a commercial purpose. Constructed in 1925, it is one of two adjoining Italian Renaissance buildings on West Monroe Street designed by the locally prominent architecture firm of Marsh and Saxelbye. The twostory commercial building with cast stone, polychromatic tile, and cornice detailing was constructed by contractor Charles J. Davis, Jr. The South Atlantic Investment Corporation Building contributes to the Historic Buildings of Downtown Jacksonville multiple property group under historic context, Jacksonville During the Great Florida Land Boom, 1921-1927 and associated property type F.1, Historic Commercial Buildings of Downtown Jacksonville, 1901-1927.

HISTORICAL CONTEXT

The South Atlantic Investment Corporation Building is significant as an example of the type of small commercial buildings constructed in Downtown Jacksonville during the Florida Land Boom period of the mid 1920s. The building was designed for the South Atlantic Investment Corporation by Marsh & Saxelbye, one of Jacksonville's most prominent architectural firms during the Florida Land Boom years.

ARCHITECTURAL SIGNIFICANCE

Italian Renaissance buildings are based on earlier Italian revival designs, most recently the Italianate, popular in the U.S. before the Civil War. The Italian Renaissance style got its start in the Villard Houses designed by McKim, Mead, and White in New York in 1883. The style remained popular until the Great Depression.

Although Florida has a number of fine examples of the style, it was not as popular as the contemporary eclectic Spanish styles. Most of the state's Italian Renaissance style buildings were built in the decade preceding the collapse of the Florida land boom. Identifying features of the style include decorative brackets and cornice treatment, curvilinear parapets, facade symmetry, and use of cast stone detailing.

United States Department of the InteriorNational Park Service

National Register of Historic Places Continuation Sheet

ection number8 Page2	South Atlantic Investment Corporation Building, Jacksonville, Duval Co., FL
----------------------	--

The firm Marsh & Saxelbye was a dominant force in progressive architectural design for residential and commercial buildings in Jacksonville during the 1920s. Among the numerous commercial designs produced by the firm are another abutting pair of two-story Italian Renaissance commercial buildings. The 1923 Slappy Building and the 1925 Hamby Building, located at 317 and 325 West Forsyth Street respectively, employ variations of the distinctive cast stone window and door surrounds applied to the main facade of the South Atlantic Investment Corporation Building. These cast stone decorative details and overall facade symmetry, constitute the character defining features of the two-story Italian Renaissance style commercial buildings in Jacksonville designed by the firm of Marsh & Saxelbye.

United States Department of the interior National Park Service

National Register of Historic Places Continuation Sheet

Section number	<u>9</u> P	age1	South Atlantic Investment Corporation Building,
			Jacksonville, Duval Co., FL

BIBLIOGRAPHY

Wood, Wayne W. <u>Jacksonville's Architectural Heritage</u>. Jacksonville, Florida: University of North Florida Press, 1989.

Sanborn Company Maps. Fire Insurance Maps of Jacksonville, Florida, 1949, 1924, 1913.

United States Department of the Interior National Park Service

National Register of Historic Places Continuation Sheet

Section number 10 Page 1 South Atlantic Investment Corporation Building, Jacksonville, Duval Co., FL

VERBAL BOUNDARY DESCRIPTION

West 60' of lot 2, block 34H of Jax Hart's Map subdivision, Jacksonville, Florida.

BOUNDARY JUSTIFICATION

The boundary includes the part of the city lot has been historically associated with the property.

United States Department of the InteriorNational Park Service

National Register of Historic Places Continuation Sheet

Photographs	1	South Atlantic Investment Corporation Building,
Section number	Page	Jacksonville, Duval Co., FL

INVENTORY OF PHOTOGRAPHS

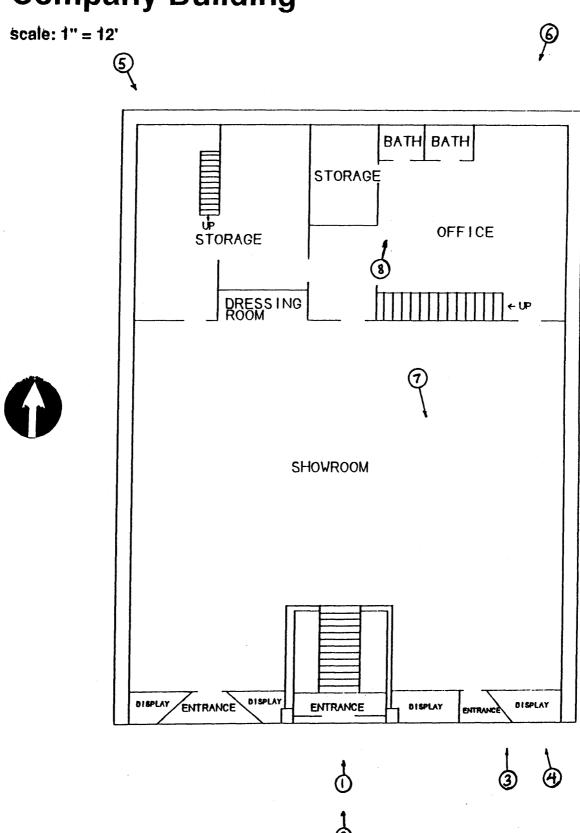
- 1. SOUTH ATLANTIC INVESTMENT CORPORATION BUILDING
- 2. JACKSONVILLE, FLORIDA
- 3. ROBERT BENNETT
- 4. 1991
- 5. HISTORIC PROPERTY ASSOCIATES
- 6. LOOKING NORTH AT SOUTH ELEVATION
- 7. PHOTO NO. 1 OF 9

Numbers 1-5 are the same for the remaining photographs.

- 6. LOOKING NORTH AT CAST STONE ARCH
- 7. PHOTO NO. 2 OF 9
- 6. LOOKING NORTH AT SECOND LEVEL ARCHED WINDOW HOODS
- 7. PHOTO NO. 3 OF 9
- 6. LOOKING NORTH AT PENT ROOF DETAIL
- 7. PHOTO NO. 4 OF 9
- 6. LOOKING SOUTHEAST AT NORTH ELEVATION
- 7. PHOTO NO. 5 OF 9
- 6. LOOKING SOUTHWEST AT NORTH ELEVATION
- 7 PHOTO NO. 6 OF 9
- 6. LOOKING SOUTH AT EAST SHOWROOM INTERIOR
- 7. PHOTO NO. 7 OF 9
- 6. LOOKING NORTH AT GROUND LEVEL STORAGE SPACE
- 7. PHOTO NO. 8 OF 9
- 6. LOOKING SOUTH AT SECOND STORY STORAGE SPACE
- 7. PHOTO NO. 9 OF 9

PHOTOGRAPH KEY 1st Floor

South Atlantic Investment Company Building

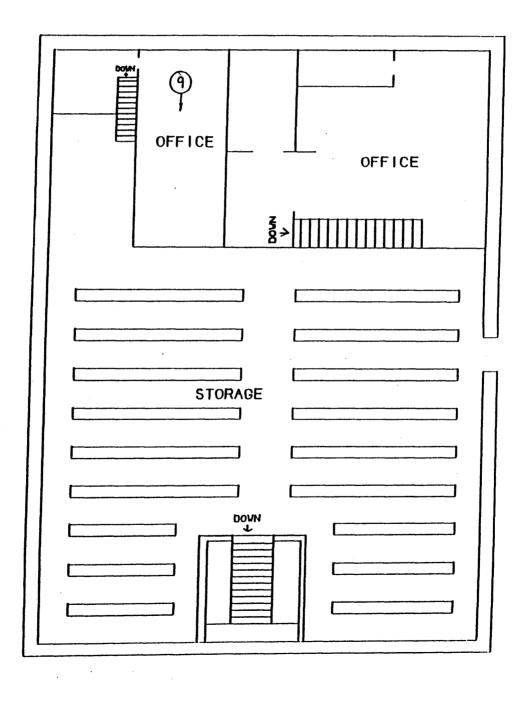


PHOTOGRAPH KEY

2nd Floor

South Atlantic Investment Company Building

scale: 1" = 12'

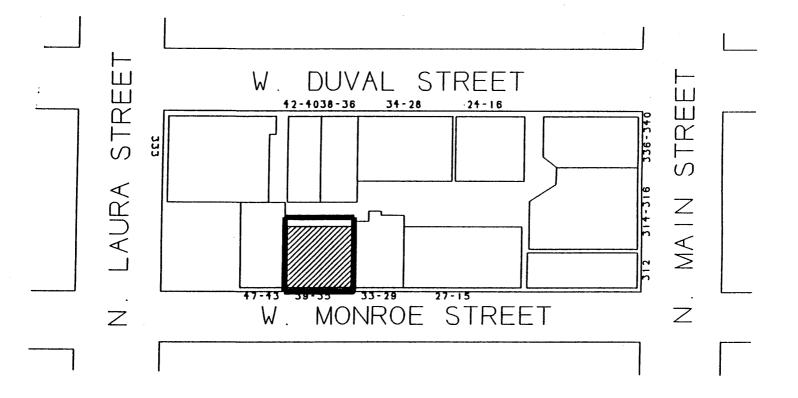




Site Plan

South Atlanitc Investment Company Building

35-39 West Monroe Street



1 N

