UNITED STATES DEPARTMENT OF THE INTERIOR NATIONAL PARK SERVICE

DATA SHEET

RECEIVEDUL 1 7 1975

DATE ENTERED MAY 4 1976

NATIONAL REGISTER OF HISTORIC PLACES **INVENTORY -- NOMINATION FORM**

	NTRIES COMPLETE APPLICA	NAL REGISTER FORMS BLE SECTIONS	
1 NAME			100
		the same and	" DEC
Henry J. Wheeler farm	gette fill out if finance to	NOT THE HE RESIDEN	
AND/OR COMMON	The state of the state of	the second second	A Law
A STATE WILL ST	A DESCRIPTION OF THE PARTY AND		
2 LOCATION	avija krozi sitijat jeb	Kativ Wolv 2 17	kao eu
STREET & NUMBER	Turation of the account	March Commission	a transfer
6343 South 900 East		NOT FOR PUBLICATION	
CITY, TOWN		CONGRESSIONAL DISTRIC	Transition 2
Salt Lake City	VICINITY OF	2 COUNTY	CODE
Utah Utah	49 ve m	Salt Lake	035
3 CLASSIFICATION			CARL AND
CATEGORY OWNERSHIP	The State of the state of	Parent	A TOTAL
A STATE OF COMMAND AND		X. CRIGHT TURE	
The same and the s	X_OCCUPIED		MUSEUM
	UNOCCUPIED	COMMERCIAL	PARK
ALEGIS MELLS IN CONTRACTOR OF THE CONTRACTOR OF	WORK IN PROGRESS	EDUCATIONAL	PRIVATE RESIDEN
	The second state of the second		RELIGIOUS
_OBJECTIN PROCESS	X.YES: RESTRICTED	GOVERNMENT	SCIENTIFIC
BEING CONSIDER	REDYES: UNRESTRICTED	INDUSTRIAL	_TRANSPORTATION
4 OWNER OF PROPERT			
NAME Salt Lake County (c/o Mr. STREET & NUMBER	Charles Baugh)	ne grand Tollows	K 1987 - CH 1
NAME Salt Lake County (c/o Mr. STREET & NUMBER 3383 South 300 East	Charles Baugh)	ne grand del marco	
NAME Salt Lake County (c/o Mr. STREET & NUMBER	Charles Baugh)	TE VITAL STATE Utah	
NAME Salt Lake County (c/o Mr. STREET & NUMBER 3383 South 300 East CITY. TOWN	VICINITY OF		
NAME Salt Lake County (c/o Mr. STREET & NUMBER 3383 South 300 East CITY.TOWN Salt Lake City 5 LOCATION OF LEGAL COURTHOUSE.	VICINITY OF	id y jee Utah	
NAME Salt Lake County (c/o Mr. STREET & NUMBER 3383 South 300 East CITY.TOWN Salt Lake City 5 LOCATION OF LEGAL COURTHOUSE. REGISTRY OF DEEDS, ETC. Salt L STREET & NUMBER	VICINITY OF L DESCRIPTION Lake City and County Build	id y jee Utah	
NAME Salt Lake County (c/o Mr. STREET & NUMBER 3383 South 300 East CITY.TOWN Salt Lake City 5 LOCATION OF LEGAL COURTHOUSE. REGISTRY OF DEEDS, ETC. Salt I STREET & NUMBER 450 So	VICINITY OF L DESCRIPTION	ling Francisco	
NAME Salt Lake County (c/o Mr. STREET & NUMBER 3383 South 300 East CITY.TOWN Salt Lake City 5 LOCATION OF LEGAL COURTHOUSE. REGISTRY OF DEEDS, ETC. Salt I STREET & NUMBER 450 SO	VICINITY OF LOUITY OF Lake City and County Build Outh State Street	id y jee Utah	ah
NAME Salt Lake County (c/o Mr. STREET & NUMBER 3383 South 300 East CITY.TOWN Salt Lake City 5 LOCATION OF LEGAL COURTHOUSE. REGISTRY OF DEEDS,ETC. Salt I STREET & NUMBER 450 So	VICINITY OF L DESCRIPTION Lake City and County Build outh State Street Lake City	ling STATE	ah
Salt Lake County (c/o Mr. STREET & NUMBER 3383 South 300 East CITY.TOWN Salt Lake City 5 LOCATION OF LEGAL COURTHOUSE. REGISTRY OF DEEDS,ETC. Salt I STREET & NUMBER 450 SO CITY.TOWN Salt I	VICINITY OF L DESCRIPTION Lake City and County Build outh State Street Lake City	ling STATE	ah
Salt Lake County (c/o Mr. STREET & NUMBER 3383 South 300 East CITY.TOWN Salt Lake City 5 LOCATION OF LEGAL COURTHOUSE. REGISTRY OF DEEDS,ETC. Salt I STREET & NUMBER 450 SO CITY.TOWN Salt I	VICINITY OF L DESCRIPTION Lake City and County Build outh State Street Lake City NEXISTING SURVEYS	ling STATE	ah
Salt Lake County (c/o Mr. STREET & NUMBER 3383 South 300 East CITY.TOWN Salt Lake City 5 LOCATION OF LEGAL COURTHOUSE. REGISTRY OF DEEDS,ETC. Salt I STREET & NUMBER 450 SO CITY.TOWN Salt I	VICINITY OF L DESCRIPTION Lake City and County Build outh State Street Lake City NEXISTING SURVEYS	ling STATE	ah
Salt Lake County (c/o Mr. STREET & NUMBER 3383 South 300 East CITY. TOWN Salt Lake City 5 LOCATION OF LEGAL COURTHOUSE. REGISTRY OF DEEDS, ETC. Salt I STREET & NUMBER 450 SO CITY. TOWN Salt I 6 REPRESENTATION IN TITLE State Register of Histori	VICINITY OF L DESCRIPTION Lake City and County Build outh State Street Lake City NEXISTING SURVEYS LC Sites	ling STATE	ah
Salt Lake County (c/o Mr. STREET & NUMBER 3383 South 300 East CITY. TOWN Salt Lake City 5 LOCATION OF LEGAL COURTHOUSE. REGISTRY OF DEEDS, ETC. Salt I STREET & NUMBER 450 SO CITY. TOWN Salt I 6 REPRESENTATION IN TITLE State Register of Histori DATE March 14, 1974 DEPOSITORY FOR	VICINITY OF L DESCRIPTION Lake City and County Build outh State Street Lake City NEXISTING SURVEYS LC Sites	STATE Utah	ah

CONDITION

__EXCELLENT

X FAIR

_DETERIORATED

__RUINS

CHECK ONE

__UNALTERED

CHECK ONE

XORIGINAL SITE

MOVED DATE

DESCRIBE THE PRESENT AND ORIGINAL (IF KNOWN) PHYSICAL APPEARANCE

Description:

Situated on the 75 acre Henry J. Wheeler farm is an adobe and brick home and several outbuildings, all constructed in 1898. There is, in addition to the home, a granary, ice house, chicken house, wood house and work shed. (A barn, also built in 1898, burned down in 1973.) Together, this complex of buildings, along with the fences, trees, stream, ice ponds, roads, etc., constitutes one of the few complete and operating historic farmsteads in the county.

The House--

Built upon a granite foundation, the interior walls were made of adobe, much of which was taken from a previous residence, while the exterior walls were of ochre brick, later painted white. There were eleven rooms in the house. The bottom floor had a pantry, kitchen-dining area, formal dining room, bathroom with walk-in closets, living room, parlor, large staircase and hall. Upstairs were four bedrooms with walk-in closets and one large central storage closet.

The interior was distinguished by its fine fireplaces, high ceilings, cherry and oak woodworking and beautiful staircase.

Changes made by the Madsen family included painting the fireplaces and staircase, combining the pantry and kitchen, dividing the living room and parlor and installing a central heating system.

The Wheeler home is modestly Victorian in style. The building is roughly "L" shaped and has an entry tower at the nexus of the "L," The tower has a steep hipped roof, while the main roof is gabled. An extensive porch covers the main entry into the tower while a smaller porch extends out from a side entry. A one-story hip roofed addition is situated at the rear of the home.

Decorative features include shingle siding and solid bargeboards with a wood-carved fan motif on the upper ends of the main gable. The second gable end is half octagonal and is covered with a hipped extension of the gabled roof. All window bays are square with 1/1 double hung sash windows. Painted white, the home is unpretentious but quietly stately.

The granary, wood house and work shed are adobe structures while the ice house and chicken house are wood.

8 SIGNIFICANCE

PERIOD	AF	REAS OF SIGNIFICANCE CH	IECK AND JUSTIFY BELOW	
PREHISTORIC	_ARCHEOLOGY-PREHISTORIC	COMMUNITY PLANNING	LANDSCAPE ARCHITECTURE	RELIGION
_1400-1499	_ARCHEOLOGY-HISTORIC	CONSERVATION	_LAW	SCIENCE
_1500-1599	XAGRICULTURE	ECONOMICS	LITERATURE*	SCULPTURE
_1600-1699	ARCHITECTURE	EDUCATION	MILITARY	_SOCIAL/HUMANITARIAN
_1700-1799	_ART	ENGINEERING	MUSIC	THEATER
X1800-1899	COMMERCE	_EXPLORATION/SETTLEMENT	PHILOSOPHY	_TRANSPORTATION
_1900-	COMMUNICATIONS	_INDUSTRY	POLITICS/GOVERNMENT	_OTHER (SPECIFY)
	2 Tel 1979 4 5 7 1	INVENTION		

SPECIFIC DATES 1898 (home & outbuildings BUILDER/ARCHITECT Sid Gills, Hans Yorgenson, Mr. Hayes

STATEMENT OF SIGNIFICANCE

The Henry J. Wheeler farm is one of the few remaining turn-of-the-Century farmsteds in the Salt Lake Valley that has not been lost to the expanding housing developments of metropolitan Salt Lake City.

The farm was established by Henry J. Wheeler, the third son of English converts who journied to Utah in 1852 as converts to the Mormon Church, Born February 18, 1866, Henry grew up on his father's farm in the South Cottonwood area. In 1886, at the age of twenty, he married Sariah Pixton and established his own farm in the vicinity of his father's farm. The present brick home and several outbuildings were constructed in 1898 by Sid Gills and Hans Yorgensen. A Mr. Hayes, employed by the Sugar House Lumber Company, was the carpenter for the interior woodwork. The home, according to the 1902 publication, Biographical Record of Salt Lake City and Vicinity, "...was planned by Mrs. Wheeler and reflects great credit upon her knowledge of architecture, as it is not only homelike and convenient, but one of the prettiest little farm houses to be found in the county."

The seventy-five acre farm is now owned by the Salt Lake County Recreation Department, who plan to develop the site as an early 1900 farmsted as a recreational and educational center for Salt Lake Valley's school children.


The farm, with its home, outbuildings, corrals, fields, wooded areas and stream, remains as the best preserved example of an 1890-1910 farmsted in Utah's most populated county.

9 MAJOR BIBLIOGRAPHICAL REFERENCES

Beverly Wheeler Mastrim, "History of the Henry J. Wheeler Farm," Manuscript, Utah State Historical Society, Salt Lake City, Utah.

Biographical Record of Salt Lake City and Vicinity: Containing Biographies of Well-Known Citizens of the Past and Present, National Historical Record Company, Chicago, 1902.

	A	San Control of the Co
O GEOGRAPHICAL DATA ACREAGE OF NOMINATED PROPERTY	75 acres	a profit
UTM REFERENCES	CONTRACTOR	NE correr
411 21 14 2 6 8 6 5 14	41986660 -112	142736014499560
A 1,2 4 2 6 8 6 5 4.	THING ZONE	EASTING NORTHING
C 112 4 2 14 4 No. 41	41918100d PL12	1424860 44498990
VERBAL BOUNDARY DESCRIPTION	TO THE PARTY OF TH	
1005 and	and the state of t	a. e almeri devad ini adir.
LIST ALL STATES AND COUNT	TIES FOR PROPERTIES OVERLAPPI	ING STATE OR COUNTY BOUNDARIES
		TO SELECT A PROPERTY OF THE COLUMN
STATE	CODE	CODE
STATE	CODE COUNTY	CODE
a like the at Carofater.	te all the like to	and the state of the state of
Kent Powell/Preservation ORGANIZATION	Historian and Allen D.	Roberts/Architectural Histori
Kent Powell/Preservation ORGANIZATION	to deligible to the period of	
Kent Powell/Preservation	to deligible to the period of	April 21, 1975
Kent Powell/Preservation ORGANIZATION IItah State Historical Soc STREET & NUMBER 603 E. South Temple CITY OR TOWN	to deligible to the period of	April 21, 1975 TELEPHONE 801-328-5755 STATE
Kent Powell/Preservation ORGANIZATION Iltah State Historical Soc STREET & NUMBER 603 E. South Temple CITY OR TOWN Salt Lake City	ciety de addition	April 21, 1975 TELEPHONE 801-328-5755 STATE Utah
Kent Powell/Preservation ORGANIZATION Iltah State Historical Soc STREET & NUMBER 603 E. South Temple CITY OR TOWN Salt Lake City 2 STATE HISTORIC PRE	ciety de addition	April 21. 1975 TELEPHONE 801-328-5755 STATE Utah R CERTIFICATION
Kent Powell/Preservation ORGANIZATION Iltah State Historical Soc STREET & NUMBER 603 E. South Temple CITY OR TOWN Salt Lake City 2 STATE HISTORIC PRE	SERVATION OFFICE	April 21. 1975 TELEPHONE 801-328-5755 STATE Utah R CERTIFICATION
Kent Powell/Preservation ORGANIZATION IItah State Historical Soc STREET & NUMBER 603 E. South Temple CITY OR TOWN Salt Lake City Z STATE HISTORIC PRESE THE EVALUATED NATIONAL	SERVATION OFFICE SIGNIFICANCE OF THIS PROPERTY STATE	April 21, 1975 TELEPHONE 801-328-5755 STATE Utah R CERTIFICATION Y WITHIN THE STATE IS: LOCAL _x_
Kent Powell/Preservation ORGANIZATION Iltah State Historical Soc STREET & NUMBER 603 E. South Temple CITY OR TOWN Salt Lake City 2 STATE HISTORIC PRE THE EVALUATED NATIONAL As the designated State Historic Preservat	SERVATION OFFICE SIGNIFICANCE OF THIS PROPERT STATE tion Officer for the National Historic	April 21, 1975 TELEPHONE 801-328-5755 STATE Utah R CERTIFICATION Y WITHIN THE STATE IS: LOCAL_x Preservation Act of 1966 (Public Law 89-665).
Kent Powell/Preservation ORGANIZATION Iltah State Historical Soc STREET & NUMBER 603 E. South Temple CITY OR TOWN Salt Lake City 2 STATE HISTORIC PRE THE EVALUATED NATIONAL As the designated State Historic Preservat	SERVATION OFFICE SIGNIFICANCE OF THIS PROPERT STATE tion Officer for the National Historic on in the National Register and cert	April 21, 1975 TELEPHONE 801-328-5755 STATE Utah R CERTIFICATION Y WITHIN THE STATE IS: LOCAL _x_
Kent Powell/Preservation ORGANIZATION IItah State Historical Social Street & NUMBER 603 E. South Temple CITY OR TOWN Salt Lake City 2 STATE HISTORIC PRESERVATIONAL NATIONAL As the designated State Historic Preservation hereby nominate this property for inclusion criteria and procedures set forth by the National State Historic Preservation in the National State Historic Preservation and procedures set forth by the National State Historic Preservation in t	SERVATION OFFICE SIGNIFICANCE OF THIS PROPERT STATE tion Officer for the National Historic on in the National Register and cert	April 21, 1975 TELEPHONE 801-328-5755 STATE Utah R CERTIFICATION Y WITHIN THE STATE IS: LOCAL_x Preservation Act of 1966 (Public Law 89-665).
Kent Powell/Preservation ORGANIZATION IItah State Historical Social Street & NUMBER 603 E. South Temple CITY OR TOWN Salt Lake City 2 STATE HISTORIC PRESENTATIONAL As the designated State Historic Preservathereby nominate this property for inclusion criteria and procedures set forth by the National Representative Signature	SERVATION OFFICE SIGNIFICANCE OF THIS PROPERTY STATE tion Officer for the National Historic on in the National Register and cert ational Park Service.	April 21. 1975 TELEPHONE 801-328-5755 STATE Utah R CERTIFICATION Y WITHIN THE STATE IS: LOCAL _x Preservation Act of 1966 (Public Law 89-665). ify that it has been evaluated according to the
Kent Powell/Preservation ORGANIZATION Iltah State Historical Social Street & NUMBER 603 E. South Temple CITY OR TOWN Salt Lake City 2 STATE HISTORIC PRESENTATIONAL As the designated State Historic Preservation hereby nominate this property for inclusion criteria and procedures set forth by the National Representative Signature TITLE Melvin T. Smith, States	SERVATION OFFICE SIGNIFICANCE OF THIS PROPERTY STATE tion Officer for the National Historic on in the National Register and cert ational Park Service.	April 21, 1975 TELEPHONE 801-328-5755 STATE Utah R CERTIFICATION Y WITHIN THE STATE IS: LOCAL_x Preservation Act of 1966 (Public Law 89-665).
Kent Powell/Preservation ORGANIZATION Iltah State Historical Social Street & NUMBER 603 E. South Temple CITY OR TOWN Salt Lake City 2 STATE HISTORIC PRESERVATIONAL As the designated State Historic Preservation hereby nominate this property for inclusion criteria and procedures set forth by the National Representative Signature TITLE Melvin T. Smith, State OR NPS USE ONLY	SERVATION OFFICE SIGNIFICANCE OF THIS PROPERTY STATE tion Officer for the National Historic on in the National Register and cert ational Park Service. The Warm Service of the Historic Preservation	April 21. 1975 TELEPHONE 801-328-5755 STATE Utah R CERTIFICATION Y WITHIN THE STATE IS: LOCAL_X_ Preservation Act of 1966 (Public Law 89-665), ify that it has been evaluated according to the control of the control
Kent Powell/Preservation ORGANIZATION Iltah State Historical Social Street & NUMBER 603 E. South Temple CITY OR TOWN Salt Lake City 2 STATE HISTORIC PRESERVATE THE EVALUATED NATIONAL As the designated State Historic Preservate hereby nominate this property for inclusion criteria and procedures set forth by the National Representative Signature TITLE Melvin T. Smith, State OR NPS USE ONLY I HEREBY CERTIFY THAT THIS PROPE	SERVATION OFFICE SIGNIFICANCE OF THIS PROPERTY STATE tion Officer for the National Historic on in the National Register and cert ational Park Service. The Warm Service of the Historic Preservation	April 21. 1975 TELEPHONE 801-328-5755 STATE Utah R CERTIFICATION Y WITHIN THE STATE IS: LOCAL_X_ Preservation Act of 1966 (Public Law 89-665), ify that it has been evaluated according to the control of the control
Kent Powell/Preservation ORGANIZATION IItah State Historical Social Street & NUMBER 603 E. South Temple CITY OR TOWN Salt Lake City 2 STATE HISTORIC PRESERVATIONAL As the designated State Historic Preservation hereby nominate this property for inclusion criteria and procedures set forth by the National Representative signature TITLE Melvin T. Smith, State OR NPS USE ONLY I HEREBY CERTIFY THAT THIS PROPERTING	SERVATION OFFICE SIGNIFICANCE OF THIS PROPERTY STATE tion Officer for the National Historic on in the National Register and certational Park Service. The Historic Preservation of the National Park Service of the Historic Preservation of the National Park Service.	April 21. 1975 TELEPHONE 801-328-5755 STATE Utah R CERTIFICATION Y WITHIN THE STATE IS: LOCAL_X_ Preservation Act of 1966 (Public Law 89-665), ify that it has been evaluated according to the control of the control
Kent Powell/Preservation ORGANIZATION Iltah State Historical Social Street & NUMBER 603 E. South Temple CITY OR TOWN Salt Lake City 2 STATE HISTORIC PRESERVATE THE EVALUATED NATIONAL As the designated State Historic Preservate hereby nominate this property for inclusion criteria and procedures set forth by the National Representative Signature TITLE Melvin T. Smith, State OR NPS USE ONLY I HEREBY CERTIFY THAT THIS PROPE	SERVATION OFFICE SIGNIFICANCE OF THIS PROPERTY STATE tion Officer for the National Historic on in the National Register and certational Park Service. The Historic Preservation of the National Park Service of the Historic Preservation of the National Park Service.	April 21. 1975 TELEPHONE 801-328-5755 STATE Utah R CERTIFICATION Y WITHIN THE STATE IS: LOCAL_X_ Preservation Act of 1966 (Public Law 89-665), ify that it has been evaluated according to the control of the control



	1 1 1 1 5
Title:	Wheeler, Kenry J. Farm
	Salt Lake Cty, Utah
Loc	Front view / west
	to east

1410

UNITED STATES DEPARTMENT OF THE INTERIOR NATIONAL PARK SERVICE

NATIONAL REGISTER OF HISTORIC PLACES PROPERTY PHOTOGRAPH FORM

FOR NPS USE ONLY
RECIEVED MAR 2 3 1976
MAY 4 1976

SEE INSTRUCTIONS IN HOW TO COMPLETE NATIONAL REGISTER FORMS

TYPE ALL ENTRIES -- ENCLOSE WITH PHOTOGRAPH

1 NAME

HISTORIC

Henry J. Wheeler Farm

AND/OR COMMON

Same

2 LOCATION

Salt Lake City

___VICINITY OF

STATE Utah Lake

COUNTY Salt Lake

3 PHOTO REFERENCE

PHOTO CREDIT Harold Carpenter

DATE OF PHOTO December 1975

NEGATIVE FILED AT Utah State Historical Society

4 IDENTIFICATION

DESCRIBE VIEW, DIRECTION, ETC. IF DISTRICT, GIVE BUILDING NAME & STREET Front view of house looking from west to east

PHOTO NO. 1 410



Title:	Wheeler, Henry J. Farm
-	Sout Lake Oty, Utal
Loc.	Jor to view booking
	north to south

UNITED STATES DEPARTMENT OF THE INTERIOR
NATIONAL PARK SERVICE

NATIONAL REGISTER OF HISTORIC PLACES PROPERTY PHOTOGRAPH FORM

FOR NPS USE ONLY
MAR 2 3 1976
RECIEVED

DATE ENTERED MAY 4 1976

SEE INSTRUCTIONS IN HOW TO COMPLETE NATIONAL REGISTER FORMS

TYPE ALL ENTRIES -- ENCLOSE WITH PHOTOGRAPH

1 NAME

HISTORIC

Henry J. Wheeler Farm

AND/OR COMMON

Same

2 LOCATION

CITY, TOWN

Salt Lake City

___VICINITY OF

STATE

COUNTY

Salt Lake

3 PHOTO REFERENCE

PHOTO CREDIT Harold Carpenter

DATE OF PHOTO December 1975

NEGATIVE FILED AT Utah State Historical Society


4 IDENTIFICATION

DESCRIBE VIEW, DIRECTION, ETC. IF DISTRICT. GIVE BUILDING NAME & STREET

View of north side of house looking from north to south

PHOTO NO.

2 6 10



Title:	Wheeler, Henry J Farn
	Sout Lake Cty, Utah
Loc	View of south and rear/
_	southeast to porthuest

UNITED STATES DEPARTMENT OF THE INTERIOR NATIONAL PARK SERVICE

NATIONAL REGISTER OF HISTORIC PLACES PROPERTY PHOTOGRAPH FORM

FOR NPS USE ONLY

MAR 2 3 1976

RECIEVED

DATE ENTERED MAY 4 1976

SEE INSTRUCTIONS IN HOW TO COMPLETE NATIONAL REGISTER FORMS TYPE ALL ENTRIES -- ENCLOSE WITH PHOTOGRAPH

1 NAME

HISTORIC

Henry J. Wheeler Farm

AND/OR COMMON

Same

2 LOCATION

CITY, TOWN

Salt Lake City

___VICINITY OF

STATE

COUNTY Salt Lake

3 PHOTO REFERENCE

PHOTO CREDIT Harold Carpenter

DATE OF PHOTO December 1975

NEGATIVE FILED AT Utah State Historical Society

4 IDENTIFICATION

DESCRIBE VIEW, DIRECTION, ETC. IF DISTRICT, GIVE BUILDING NAME & STREET

РНОТО NO.

3 0/10

View of south side and rear of house looking from southeast to northwest



NPS Number 5.4.76	
Title: Juheeler, Houry & Farm	
Sall Lake Cty, Utah	
Loc. south view and rear & soul	h
side of summer house/	
southeast to northwest	2
4 ap 10	

UNITED STATES DEPARTMENT OF THE INTERIOR
NATIONAL PARK SERVICE

NATIONAL REGISTER OF HISTORIC PLACES PROPERTY PHOTOGRAPH FORM

RECIEVED MAY 4 1976

SEE INSTRUCTIONS IN HOW TO COMPLETE NATIONAL REGISTER FORMS TYPE ALL ENTRIES -- ENCLOSE WITH PHOTOGRAPH

1 NAME

HISTORIC

Henry J. Wheeler Farm

AND/OR COMMON

Same

2 LOCATION

CITY, TOWN

___VICINITY OF

STATE

COUNTY

Salt Lake

3 PHOTO REFERENCE

Salt Lake City

PHOTO CREDIT Kent Powell

DATE OF PHOTO January 1976

NEGATIVE FILED AT Utah State Historical Society

4 IDENTIFICATION

DESCRIBE VIEW, DIRECTION, ETC. IF DISTRICT, GIVE BUILDING NAME & STREET

View of south side and rear of house and south side of the summer house looking from southeast to northwest.

PHOTO NO.

40/10

GPO 892-454



NPS Number 5.4.76	100
Title: Wheeler, Kenry	1 Fam
Sout Lake Coty,	Utak
Loc. South view of su	miner
house, looking	3oun
to gov on	
	50/10

UNITED STATES DEPARTMENT OF THE INTERIOR
NATIONAL PARK SERVICE

NATIONAL REGISTER OF HISTORIC PLACES PROPERTY PHOTOGRAPH FORM

FOR NPS USE ONLY
MAR 2 \$ 1976
RECIEVED

DATE ENTERED MAY 4 1976

SEE INSTRUCTIONS IN HOW TO COMPLETE NATIONAL REGISTER FORMS

TYPE ALL ENTRIES -- ENCLOSE WITH PHOTOGRAPH

1 NAME

HISTORIC

Henry J. Wheeler Farm

AND/OR COMMON Same

2 LOCATION

CITY. TOWN
Salt Lake City

___VICINITY OF

STATE

Salt Lake

3 PHOTO REFERENCE

PHOTO CREDIT Kent Powell

DATE OF PHOTO January 1976


NEGATIVE FILED AT Utah State Historical Society

4 IDENTIFICATION

DESCRIBE VIEW, DIRECTION, ETC. IF DISTRICT, GIVE BUILDING NAME & STREET

View of south side of summer house looking from south to north.

PHOTO NO. 5 4 10



NPS N	umper 5,4.76
Title	: Wheeler, Henry & Fare
	Salt lake Coly, Vtal
Loc.	Cast Shed and fence
	view looking west
	to east.
	6 0/10

UNITED STATES DEPARTMENT OF THE INTERIOR
NATIONAL PARK SERVICE

NATIONAL REGISTER OF HISTORIC PLACES PROPERTY PHOTOGRAPH FORM

FOR NPS USE ONLY
MAR 2 8 1976
RECIEVED

DATE ENTERED MAY 4 1976

SEE INSTRUCTIONS IN HOW TO COMPLETE NATIONAL REGISTER FORMS

TYPE ALL ENTRIES -- ENCLOSE WITH PHOTOGRAPH

1 NAME

HISTORIC

Henry J. Wheeler Farm

AND/OR COMMON

Same

2 LOCATION

CITY, TOWN

____VICINITY OF

STATE

COUNTY Salt Lake

Salt Lake City

PHOTO REFERENCE

PHOTO CREDIT Kent Powell

DATE OF PHOTO January 1976

NEGATIVE FILED AT Utah State Historical Society

4 IDENTIFICATION

DESCRIBE VIEW, DIRECTION, ETC. IF DISTRICT, GIVE BUILDING NAME & STREET

View of calf shed and fence, looking from west to east.

РНОТО NO.

6 of 10



PROPERTY OF THE NATIONAL REGIS. ...

NPS Number 5 4.16	
Title: Wheeler, Henry & Farm	
Salt Lake Gty, Utah	
Loc. front and north side of)
abobe garary looking-	r
northwest to southeast	ė

UNITED STATES DEPARTMENT OF THE INTERIOR
NATIONAL PARK SERVICE

NATIONAL REGISTER OF HISTORIC PLACES PROPERTY PHOTOGRAPH FORM

FOR NPS USE ONLY

RECIEVED

MAR 2 8 1976

DATE ENTEREMAY 4

1976

SEE INSTRUCTIONS IN HOW TO COMPLETE NATIONAL REGISTER FORMS TYPE ALL ENTRIES -- ENCLOSE WITH PHOTOGRAPH

1 NAME

HISTORIC

Henry J. Wheeler Farm

AND/OR COMMON

Same

2 LOCATION

CITY, TOWN

VICINITY OF

STATE

COUNTY

Salt Lake

3 PHOTO REFERENCE

Salt Lake City

PHOTO CREDIT Kent Powell

DATE OF PHOTO January 1976

NEGATIVE FILED AT Utah State Historical Society

4 IDENTIFICATION

DESCRIBE VIEW, DIRECTION, ETC. IF DISTRICT, GIVE BUILDING NAME & STREET

View of front and north side of adobe granary looking from northwest to southeast.

PHOTO NO. 7 4/10



NPS 1	Number 5,4 16
Title	: Wheeler, Henry J. Farm
	Salt Lake Gty, Utal
Loc.	Corral with out house +
	south side of garage (to
	picture left) (southwest to
	northeast such

UNITED STATES DEPARTMENT OF THE INTERIOR NATIONAL PARK SERVICE

NATIONAL REGISTER OF HISTORIC PLACES PROPERTY PHOTOGRAPH FORM

FOR NPS USE ONLY

MAR 2 3 1976

RECIEVED

MAY 4 1976

DATE ENTERED

SEE INSTRUCTIONS IN HOW TO COMPLETE NATIONAL REGISTER FORMS

TYPE ALL ENTRIES -- ENCLOSE WITH PHOTOGRAPH

1 NAME

HISTORIC

Henry J. Wheeler Farm

AND/OR COMMON

Same

2 LOCATION

Salt Lake City

CITY, TOWN

VICINITY OF

STATE

COUNTY

Utah

Salt Lake

3 PHOTO REFERENCE

PHOTO CREDIT Kent Powell

DATE OF PHOTO January 1976

NEGATIVE FILED AT Utah State Historical Society

4 IDENTIFICATION

DESCRIBE VIEW, DIRECTION, ETC. IF DISTRICT, GIVE BUILDING NAME & STREET

View of corral with outhouse in the background and south side of the garage to the left of the picture, looking from southwest to northeast. РНОТО НО.

8410

GPO 892-454



NPS N	lumber 5.4.16
Title	: whoeler, Henry J Farm
	Salt Lake Cty, Utah
Loc.	outhouse to night; raif
	shed to left in background
	wood and tool shed to
10	right . southwest to north

UNITED STATES DEPARTMENT OF THE INTERIOR NATIONAL PARK SERVICE

NATIONAL REGISTER OF HISTORIC PLACES PROPERTY PHOTOGRAPH FORM

FOR NPS USE ONLY

MAR 2 8 1978

RECIEVED

MAY 4 1976

SEE INSTRUCTIONS IN HOW TO COMPLETE NATIONAL REGISTER FORMS TYPE ALL ENTRIES -- ENCLOSE WITH PHOTOGRAPH

1 NAME

HISTORIC

Henry J. Wheeler Farm

AND/OR COMMON

Same

2 LOCATION

CITY, TOWN

__VICINITY OF

STATE

COUNTY

Salt Lake City

Utah

Salt Lake

3 PHOTO REFERENCE

PHOTO CREDIT Kent Powell

DATE OF PHOTO January 1976

NEGATIVE FILED AT Utah State Historical Society

4 IDENTIFICATION

DESCRIBE VIEW, DIRECTION, ETC. IF DISTRICT, GIVE BUILDING NAME & STREET

View of outhouse to the right, calf shed to the left in the background and wood and tool shed to the right of the calf shed--looking from southwest to northeast.

PHOTO NO. 9 4/10


GPO 892-454



NPS Nur	
Title:	wheeler, Henry J. Fare
	Salt Lake Cty, Utah
Loc.	View of home
	for west to east.

UNITED STATES DEPARTMENT OF THE INTERIOR
NATIONAL PARK SERVICE

NATIONAL REGISTER OF HISTORIC PLACES PROPERTY PHOTOGRAPH FORM



SEE INSTRUCTIONS IN HOW TO COMPLETE NATIONAL REGISTER FORMS

TYPE ALL ENTRIES ENCLOSE WITH PHOTOGRAPH

1 NAME

HISTORIC Henry J. Wheeler Farm

AND/OR COMMON

2 LOCATION

CITY TOWN Salt Lake City

____VICINITY OF

COUNTY Salt Lake

STATE Utah

3 PHOTO REFERENCE

PHOTO CREDIT Harold Carpenter

DATE OF PHOTO June 1975

17.

NEGATIVE FILED AT Utah State Historical Society
603 East South Temple, Salt Lake City, Utah

4 IDENTIFICATION

DESCRIBE VIEW, DIRECTION, ETC. IF DISTRICT, GIVE BUILDING NAME & STREET

View of home looking from west to east

PHOTO NO. KLY 10

UNITED STATES DEPARTMENT OF THE INTERIOR
NATIONAL PARK SERVICE

NATIONAL REGISTER OF HISTORIC PLACES PROPERTY MAP FORM

FOR NPS USE ONLY

RECEIVEDUL 1 7 1975

DATE ENTERED MAY 4 1976

SEE INSTRUCTIONS IN HOW TO COMPLETE NATIONAL REGISTER FORMS TYPE ALL ENTRIES -- ENCLOSE WITH MAP

1 NAME

HISTORIC

Henry J. Wheeler Farm

AND/OR COMMON

2 LOCATION

CITY. TOWN Salt Lake City

VICINITY OF

COUNTY Salt Lake

STATE

Utah

3 MAP REFERENCE

SOURCE U.S.G.S.

SCALE 1:24000

DATE 1963 Photorevised 1969

4 REQUIREMENTS

TO BE INCLUDED ON ALL MAPS

- 1. PROPERTY BOUNDARIES
- 2. NORTH ARROW
- 3. UTM REFERENCES

UNITED STATES DEPARTMENT OF THE INTERIOR
NATIONAL PARK SERVICE

NATIONAL REGISTER OF HISTORIC PLACES PROPERTY MAP FORM

FOR NPS USE OF		
RECEIVED		
DATE ENTERED	MAY 4	1976

SEE INSTRUCTIONS IN HOW TO COMPLETE NATIONAL REGISTER FORMS

TYPE ALL ENTRIES -- ENCLOSE WITH MAP

1	NAME
12.3	TANTATT

HISTORIC

Henry J. Wheeler Farm

AND/OR COMMON

Same

2 LOCATION

CITY, TOWN

__VICINITY OF

COUNTY

STATE

Salt Lake City Salt

Salt Lake

Utah

3 MAP REFERENCE

SOURCE Sketch Map

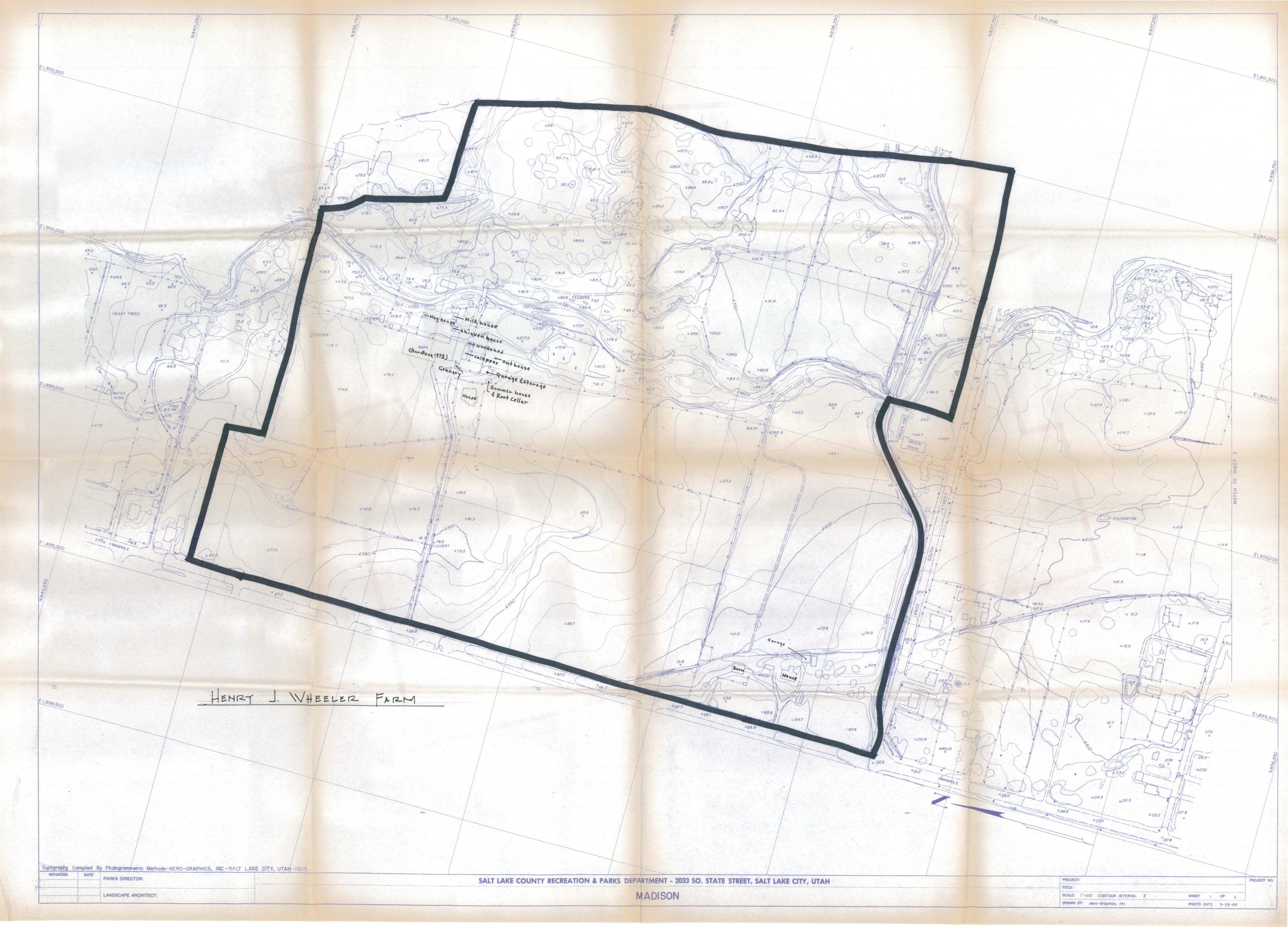
scale None

DATE January 1976

4 REQUIREMENTS

TO BE INCLUDED ON ALL MAPS

- 1. PROPERTY BOUNDARIES
- 2. NORTH ARROW
- 3. UTM REFERENCES



National Register of Historic Places

Note to the record

Additional Documentation: 2018

National Register of Historic Places Registration Form

This form is for use in nominating or requesting determinations for individual properties and districts. See instructions in National Register Bulletin, How to Complete the National Register of Historic Places Registration Form. If any item does not apply to the property being documented, enter "N/A" for "not applicable." For functions, architectural classification, materials, and areas of significance, enter only categories and subcategories from the instructions.

 Name of Property Historic name: _Wheeler, Henry J., Farm_(Additional) 	DEC 2 0 2917
Other names/site number: Name of related multiple property listing:	100
(Enter "N/A" if property is not part of a multiple property	erty listing
2. Location Street & number: 6343 South 900 East	
	Salt Lake County
3. State/Federal Agency Certification	
As the designated authority under the National Histori	c Preservation Act, as amended,
I hereby certify that this <u>X</u> nomination <u>request</u> request the documentation standards for registering properties. Places and meets the procedural and professional requ	in the National Register of Historic
In my opinion, the property X meets does no recommend that this property be considered significant level(s) of significance:	
nationalstatewideX_local Applicable National Register Criteria:	
_X_AB _X_CD	
Now V	12.18.17
Signature of certifying official/Title:	Date
Utah Division of State History/Office of Historic	Preservation
State or Federal agency/bureau or Tribal Gove	rnment
In my opinion, the property meets does no	ot meet the National Register criteria.
Signature of commenting official:	Date
Title:	State or Federal agency/bureau or Tribal Government

National Park Service / National Register of Historic Places Registration Form NPS Form 10-900 OMB No. 1024-0018

Name of Property	County and State
4. National Park Service Certification	
I hereby certify that this property is:	
entered in the National Register	
determined eligible for the National Register	
determined not eligible for the National Registe	er
removed from the National Register	
other (explain:) Accept Appir. Document.	
Signature of the Keeper	2/5/2018 Date of Action
5. Classification	
Ownership of Property	
(Check as many boxes as apply.) Private:	
Public – Local	
Public – State	
Public – Federal	
Category of Property (Check only one box.)	
Building(s)	
District	
Site	
Structure	
Object	

United States Department of the Interior National Park Service

National Register of Historic Places Continuation Sheet

	and the same of		
Section number	7	Page	1
		_	

Wheeler, He	nry J., Farm
Name of Prop	erty
Salt Lake Cou	nty, Utah
County and S	ate
Name of multi	ple listing (if applicable)

The Henry J. Wheeler Farm was initially located on unincorporated land in Salt Lake County when it was listed in 1976. Recently, the property on which the farmstead is located was annexed into Murray City, Salt Lake County boundaries. This amendment updates the City location on the form.

National Register of Historic Places Memo to File

Correspondence

The Correspondence consists of communications from (and possibly to) the nominating authority, notes from the staff of the National Register of Historic Places, and/or other material the National Register of Historic Places received associated with the property.

Correspondence may also include information from other sources, drafts of the nomination, letters of support or objection, memorandums, and ephemera which document the efforts to recognize the property.

Property Wheeler, Henry Jr., Farm	Salt Lake
State Utah Working Number 7, 17. 75, 1397	76001832
Photos 10 Chattery incorrect	CONTROL
Maps	OK 7,22.75
Talked w/Allen Roberts 10/18/75 - well send wel. called Kent Powell 10/30/75	return then Accep
_photos Cook good _ 1/8/76 1.	w.R.Luce
wish they had included more description but identified other house other House in related	The Blace 7 8/75
Finished which well the developed ARCHITEC	TURAL HISTORIAN
WE NEED PHOTOS/DESCRIPTIONS OF OTHER BUILDINGS	Choviel LEBOUICH
	ARCHEOLOGIST
	ARCHEOLOGIST
	OTHER
	HAER
	Inventory
	Review
RI	EVIEW UNIT CHIEF
	Accept Cole 4-23-76
	4-23-76
	BRANCH CHIEF
	KEEPER
	Hurry
	5.3.76
National Register Write-up Send-back	Entered MAY 4 1976
Federal Register Entry <u>6-1-76</u> Re-submit	- INT:2106=74

United States Department of the Interior National Park Service WASO No. 7

ENTRIES IN THE NATIONAL REGISTER

STATE

JAME

Date Entered

MAY 4 1976

Name

Location

Wheeler, Henry J., Farm

Salt Lake City Salt Lake County

Also Notified

Hon. Prank E. Moss
Hon. E. J. (Jake) Garn
Hon. Allan T. Howe
Regional Director, Rocky Mountain Region
VPR:M Mott:coc 5/6/76

State Historic Preservation Officer Mr. Milton L. Weilenmann Executive Director Dept. of Development Services Room 420, State Capitol Salt Lake City, Utah 84114 Advisory Council On Historic Preservation

1522 K Street NW. Washington D.C. 20005

Reply to:

P. O. Box 25085 Denver, Colorado 80225

January 23, 1980

SALL LAKE W

Mr. Thomas J. Ptak
Division Administrator
Federal Highway Administration
P. O. Box 11563
Salt Lake City, Utah 84147

Dear Mr. Ptak:

COPY

By letter of January 8, 1980, Robert F. Crecco, the Federal Liaison Officer for Historic Preservation, Department of Transportation, informed this office that the Federal Highway Administration has determined that construction of I-215 in Salt Lake City, Utah, will have "no effect" on the Henry I. Wheeler Farm, a property included in the National Register of Historic Places. Pursuant to Section 106 of the National Historic Preservation Act of 1966 (16 U.S.C. Sec. 470f, as amended, 90 Stat. 1320) and in accordance with Section 800.4 of the Council's regulations, "Protection of Historic and Cultural Properties" (36 CFR Part 800) we request that you provide the Council a copy of the Utah State Historic Preservation Officer's concurrence in a determination of "no effect".

Your assistance in providing this documentation so that we may close our case file will be appreciated.

Sincerely,

Louis & Wall

Chief, Western Division of Project Review

& NATIONAL RE	GISTER	DAIA	
NAME as it appears on federal register: Wheeler, Henry J., Farm	②OTHER NAMES:		3) date of entry: (4) county code: 035
5 LOCATION street & number Soft Lown		TUT Salt La	unty (6) NPS REGION: 1/4e Rocky Mountain
OWNER PRIVATE STATE MUNICIPAL COUNTY MULTIPLE FEDERAL (agency nam		(B) ADI	MINISTRATOR:
(9) EXISTING SURVEYS HABS HAER NHL 10) FUNDED? DYES 110 100 CONG	RESS. DISTRICT 2 12 SOUR	CE of NOMINATION	E FEDERAL
SWITHIN NATIONAL REGISTER HISTORIC DISTRICT?	HISTORIC LANDMARK?	EMO (15) ACREAGE 75	If state who prepared form?
© CONDITION deteriorated	od · Sipro Lown Ei⊓un ≧□no	T INTACT-O . ON NOT INT IKNOWN-4. ED UNKNOW IT APPLICABLE-7 ON NOT APP	VN-5 SOUNKHOWN-6
BACCESS PYES-Restricted TYES-Unrestricted No Access Tun	AKNOWN DA ADAPTIVE USE YES NO	SAVED? TYES IS PRO	OPERTY A HISTORIC DISTRICT? Yes Geno
□ARCHEOLOGY-prehistoric-2 □COMMERCE-6 □ENTERTAINMENT-26 □ LAW	OSCAPE ARCH 15 POLITICS/GOVT 21 - 16 RELIGION - 22 RATURE- 17 SCIENCE - 23	SETTLEMENT-29	CLAIMS: explain
CSARCHITECTURE-4 □ ECONOMICS-9 □ INDUSTRY-13 □ MUSI	C-19 SOCIAL / CULTURAL-3	N-24 OTHER (SPECIFY)	nly'
□ ART-5 □ EDUCATION-10 □ INVENTION-14 □ PHIL	OSOPHY - 20 TRANSPORTATION - 2	5	
WHEN HISTORICALLY SIGNIFICANT: Farm CURRENTLY: A (slammed as recuefions selections)	dates of initial construction major alterations:	on: 4898	ETHNIC GROUP ASSOCIATION
architectural style(s):	David Pixton Wheele 3	master builder:	engineer:
nlandscape architect/garden designer: interior decorat	or: artist:	m. Haye	abuilder/contractor:
NAMES give role & date PERSONAL: Henry J. Wheelle - owner of the for EVENTS: Lariah Pixton Wheele - designin 3+ INSTITUTIONAL:	eru , 1898 Ku house , 1898 .		
MATIONAL REGISTER WRITE-UP T. 7 75 - Acre form buildings on 75 server: 2 1	ncludes the /2-story brick and adope	farmhouse, adobe go	nary, woodhouse,
Gomplex of farm huildings on 75 server: 2 1 workshed, and wood icehouse and chickenhouse	e; barn burned, 1973. L	the century farmstea	ds.
best-preserved of county's few remaining co	omplete turn-oi-	Olicaccinom,	
gh date 13	FADDITIONAL SPACE MEEDS	D. NUMBER & PUT ON PEVERSI	

& NA	TIOP	VAL I		STER	DATA			World
	ppears on federal		(S) 0.	THER NAMES:			te of entry; -4-76	@ county code:
5 LOCATION S	Henry J. Fa treet & number 900 East	Selt Sel	Lake City	vicinity of	state Salt	county La/Le	BNPS REGIO	
OWNER PRIVATE	STATE MUNICIPAL DE	OUNTY MULTIPLE FEDER	AL (agency name)	4 10		ADMINISTRATOR:		
~		10 FUNDED? DYES			10	STATE FEDERAL	ho prepared form	13/
Tyes, NAME.	TER HISTORIC DISTRICT?		HIN NATIONAL HISTORIC LA ES. NAME	NDMARK?	15 ACREAGE 7	5 DLOCAL	PRIVATE OF	
© CONDITION □ excellent □ good Ø fair	□ deteriorated □ ruins □ unexposed □ unexcavated	Baltered □unaltered □reconstructed □excavated		NI I NOT THE STATE OF THE STATE	INTACT-O .	STANTIALLY INTACT-2 T Intact-0 Known-5 T applicable-8	S ON OL APP	1-6
~	S-Restricted YES-I	Unrestricted No Ac	cess Unknown 19	ADAPTIVE USE TYES THE &		PROPERTY A HIS		RICT? yes Geno
AREAS OF SI ARCHEOLOGY-prehistor ARCHEOLOGY-histor GARCHICULTURE-3 CARCHITECTURE-4 ART-5	toric-2 COMMERCE-6	-8 ☐ HEALTH-27 ☐ INDUSTRY-13		POLITICS/GOVT21 RELIGION-22 SCIENCE-23 SOCIAL/HUMANITARIAN SOCIAL/CULTURAL-30 TRANSPORTATION-25	SETTLEMENT-29 URBAN PLANNING-31 -24 OTHER (SPECIFY)	②CLAIMS: ex 'first'□ 'oldest'□ 'only' □		
functions when historically signi currently:	٨	Golamed as recu	ation reductil center				ASSOCIA	ROUP TION
architectural	style(s):			Pixton Whule	master builder:	⊗ _{ent}	gineer:	
•		signer: ainterior	decorator:	@ artist:	m. Haye	35: L Gil	ontractor:	Jorgensun
NAMES give PERSONAL: EVENTS: INSTITUTIONAL:		While - dear	the farm, give & the ho	1898 me, 1898				
MATIONAL R	EGISTER WRITE	E-UP				•	1	
			se, frame; wo	od howse, work s	hed, granary,	adobe; 2-sto	ny farmi	house,
adobe inter	rior, brick et	krior, granite	foundation, L	- Shaped with en	trance town in	the nexus	and an	
harmed o	adition in the	e Mar. dis.	hnetwe with	us woodwork.	Best-pusew	ed and one	of the	Leu,
Complete	and operati	ing turn- oz.	the century	farusteds in	the county.		8	
eviewers initials (MW)	5/3		The state of the s	DITIONAL PRACE NEEDER		- Por		The second second

UNITED STATES DEPARTMENT OF THE INTERIOR NATIONAL PARK SERVICE

NATIONAL REGISTER OF HISTORIC PLACES EVALUATION/RETURN SHEET

Requested Action:	Additional Documentation				
Property Name:	Wheeler, Henry J., Farm				
Multiple Name:					
State & County:	UTAH, S	alt Lake			
Date Rece 12/20/20		Date of Pending List: 1/29/2018	Date of 16th Day: 1 2/13/2018	Date of 45th Day: 2/5/2018	Date of Weekly List:
Reference number:	AD7600	1832			
Nominator:	State				
Reason For Review					
X Accept	8	Return R	eject <u>2/5/2</u>	018 Date	
Abstract/Summary Comments:	The Addi	tional Documentation a	mends the location of	f the property to re	ead Murray City.
Recommendation/ Criteria	Accept A	dditional Documentatio	n		
Reviewer Paul Lu	usignan		Discipline	Historian	
Telephone (202)3	54-2229	-	Date	2/5/2018	·
DOCUMENTATION	: see a	attached comments : No	see attached SL	R : No	

If a nomination is returned to the nomination authority, the nomination is no longer under consideration by the National Park Service.



GARY R. HERBERT Governor

SPENCER J. COX Lieutenant Governor

Jill Remington Love Executive Director Department of Heritage & Arts



Brad Westwood Director



December 18, 2017

TO:

Mr. J. Paul Loether, Keeper and Chief National Register of Historic Places

Mail Stop 7228 1849 C St, NW

Washington, D.C. 20240

FROM:

J. Cory Jensen, National Register Coordinator

Utah State Historic Preservation Office

RE:

Additional Documentation for Henry J. Wheeler Farm (NRIS #76001832) and

Wesley and Frances Walton House (NRIS #95000983)

Mr. Loether,

Phank you.

The enclosed forms contain additional documentation updates for the above-noted National Register of Historic Places-listed properties. Should you have any questions, please contact me at coryiensen@utah.gov or 801/245-7242.

J. Coly Jenser	
Enclosures:	CD with DDE of the NDUD nomination form and corresponde
	CD with PDF of the NRHP nomination form and corresponde CD with digital images (tif format)

CD with PDF of the NRHP nomination form and correspondence/additional info
CD with digital images (tif format)
Physical Transmission Letter
Physical Signature Page, with original signature
Other:

Comments:
Please ensure that this nomination receives substantive review
The enclosed owner(s) objection(s) do______ do not____
constitute a majority of property owners.



Other: