# **National Register of Historic Places Continuation Sheet**

ection number Page	
SUPPLEMENTARY LISTING RE	CORD
NRIS Reference Number: 94001112 Dat	ce Listed: 9/23/94
Property Name: Brown Street Historic Distr	rict
County: Johnson State: Iowa	
none	
Multiple Name	
notwithstanding the National Park Service of in the nomination documentation.  Signature of the Keeper	Sept. 23, 1994 Date of Action
Amended Items in Nomination:	
Section 8: Significance	
Criterion A is hereby added to the criteria documented as significant.	for which property is
Beth Foster of the Iowa State Historic Pres notified of this amendment on Sept. 23, 199	
DISTRIBUTION:	

National Register property file Nominating Authority (without nomination attachment) NPS Form 10-900 (Oct. 1990)

United States Department of the Interior National Park Service

# National Register of Historic Places Registration Form

RECEIVE OMB. No. 10024-0018

1112-1

AUG 1 0 1994

### INTERAGENCY RESOURCES DIVISION NATIONAL PARK SERVICE

This form is for use in nominating or requesting determinations for individual properties and districts. See instructions in How to Complete the Notional Register of Historic Places Registration Form (National Register Bulletin 16A). Complete each item by marking "x" in the appropriate box or by entering the information requested. If an item does not apply to the property being documented, enter "N/A" for "not applicable." For functions, architectural classification, materials and areas of significance, enter only categories and subcategories from the instructions. Place additional entries and narrative items on continuation sheets (NPS Form 10-900a). Use a typewriter, word processor, or computer, to complete all items.

er names/site num	Street Historic Dist				
		rict			<del></del>
4:	ber	n/a			•
_ocation				<u> </u>	
				0	A. 13 (1 L
et & number <u>6½ bl</u>	ocks of Brown St. 8	s intersecting stree	ts from west of Li	nn St. to Goverr	nor St. [ ] not for publication
or townlow	a City			[_] vicin	ity
e <u>lowa</u>	code <u>IA</u> co	ounty <u>Johnson</u>	code <u>103</u>	zip code <u>5224</u>	0
state/Federal Ager	ncy Certification				
the procedural an National Register L nationally L s Signature of certi State Hist State or Federal a	nd professional requirement reciteria. I recommend the statewids of locally. ([] statewids official/Title torical Society agency and bureau	ents set forth in 36 CFR nat this property be consisee continuation sheet for Date  y of Iowa	Part 60. In my opinic sidered significant or additional comment	on, the property <b>(X)</b> rr	ster of Historic Places and meets eets [_] does not meet the
Signature of certif	fying official/Title	_ Date			
State or Federal a	agency and bureau				
eby certify that the proper certify that the proper certify that the Nation Continu See continu Continu Continu Continu Continue	erty is: nal Register. uation sheet. or the	Signature of the Ke	n Calla	Date of Action	13/94 

Brown St. Historic District Name of Property	<u></u>	Johnson County, County and State	lowa		
5. Classification			-		
Ownership of Property (Check as many boxes as apply)	Category of Property (Check only one box)	Number of Re (Do not include pr	sources withir eviously listed resou	Property process in the count.)	
<ul><li>[X] private</li><li>[X] public-local</li><li>[ ] public-State</li></ul>	[_] building(s) [X] district [ ] site	Contributing N 86	Contributing Noncontributing 86 9		
☐ public-State ☐ public-Federal	☐ structure ☐ object	. 0	0	sites	
•		1	0	structures	
		0	0	objects	
		87	9	Total	
Name of related multiple pro (Enter "N/A" if property is not part of a		Number of co in the Nationa		ources previously listed	
Historic Resources of Iowa	4	·			
6. Function or Use					
Historic Functions (Enter categories from instructions)		Current Funct (Enter categories f			
DOMESTIC: single dwelling		DOMESTIC: single dwelling			
TRANSPORTATION: road-re	lated	DOMESTIC: multiple dwelling			
		•	•		
			· · · · · · · · · · · · · · · · · · ·		
7. Description					
Architectural Classification (Enter categories from instructions)		Materials (Enter categories f	rom instructions)		
MID-19TH CENTURY/Greek I	Revival	foundation ST	ONE:limestone		
LATE VICTORIAN/Italianate		walls WC	OD:weatherboa	ard	
LATE VICTORIAN/Queen Ann	<u>ne</u>	WO	OD:shingle		
	•	roof ASI	PHALT		
		other			
<b></b>					

Narrative Description (Describe the historic and current condition of the property on one or more continuation sheets.)

Brown St. Historic District Name of Property	Johnson County, Iowa County and State
8. Statement of Significance	
Applicable National Register Criteria (Mark "x" in one or more boxes for the criteria qualifying the property for National Register listing.)	Areas of Significance (Enter categories from instructions)
A Property is associated with events that have made a significant contribution to the broad patterns of our history.	TRANSPORTATION
B Property is associated with the lives of persons significant in our past.	EDUCATION
[X] C Property embodies the distinctive characteristics of a type, period, or method of construction or represents the work of a master, or possesses high artistic values, or represents a significant and distinguishable entity whose components lack Individual distinction.	Period of Significance
<ul> <li>D Property has yielded, or is likely to yield, information important in prehistory or history.</li> </ul>	10010 1929
Criteria Considerations (Mark "x" in all the boxes that apply.)	Significant Dates
Property is:	
□ A owned by a religious institution or used for religious purposes.	
B removed from its original location.	Significant Person (Complete if Criterion B is marked above) n/a
C a birthplace or grave.	Cultural Affiliation
D a cemetery.	n/a
□ E a reconstructed building, object, or structure.	
☐ F a commemorative property.	
G less than 50 years of age or achieved significance within the past 50 years.	Architect/Builder n/a
Narrative Statement of Significance (Explain the significance of the property on one or more continuation sheets.)	
9. Major Bibliographical References	
<b>Bibliography</b> (Cite the books, articles, and other sources used in preparing this form on one or	more continuation sheets.)
Previous documentation on file (NPS):    preliminary determination of individual listing (36 CFR 67) has been requested   previously listed in the National Register   previously determined eligible by the National Register   designated a National Historic Landmark   recorded by Historic American Buildings Survey #	Primary location of additional data:  [X] State Historic Preservation Office  [ ] Other State agency  [ ] Federal agency  [ X] Local government  [ ] University  [ ] Other  Name of repository:
Record #	

Name of Property		County and State	
10. Geographical Data			
Acreage of Property			
UTM References (Place additional UTM references on a continuation sheet.)	)		
1 [15] [6] [6] [6] [6] [6] [6] [6] [6] [7] [6] [6] [7] [6] [7] [6] [7] [7] [7] [7] [7] [7] [7] [7] [7] [7	Zone Easti 0] 4 [15] [6 [] S	1221110 [4]6]139]10] ting Northing 6]2[2]9[9] [4]6]1[3]9[2]0 See continuation sheet	
(Describe the boundaries of the property on a continuation	sheet.)		
<b>Boundary Justification</b> (Explain why the boundaries were selected on a continuation	on sheet.)		
11. Form Prepared By name/title Marlys Svendsen, Svendsen Tyler, organization City of Iowa City (Robert Miklo street & number Civic Center, 410 E. Was city or town Iowa City  Additional Documentation Submit the following items with the complete form:	, Assoc. Planner)	88, Sarona, WI 54870) date2/94 telephone319/356-5240 zip code52240	
Continuation Sheets			
Maps			
A USGS map (7.5 or 15 minute series	s) indicating the proper	rty's location.	
A Sketch map for historic districts and	d properties having larg	ge acreage or numerous resources.	
Photographs			
Representative black and white phot	tographs of the prope	erty.	
Additional items (Check with the SHPO or FPO for any additional items)		,	
Property Owner			
(Complete this item at the request of SHPO or FPO.)			
name various - list of property owners a			
street & number	telepho	one	
city or town	state	zip code	
Paperwork Reduction Act Statement: This information is isting or determine eligibility for listing, to list properties, and the National Historic Preservation Act, as amended (16 U.S.)	d to amend existing listings.	ations to the National Register of Historic Places to nominate pro. Response to this request is required to obtain a benefit in acco	operties for ordance wit

Johnson County, Iowa

Brown St. Historic District

Estimated Burden Statement: Public reporting burden for this form is estimated to average 18.1 hours per response including time for reviewing instructions, gathering and maintaining data, and completing and reviewing the form. Direct comments regarding this burden estimate or any aspect of this form to the Chief, Administrative Services Division, National Park Service, P.O. Box 37127, Washington, DC 20013-7127; and the Office of Management and Budget, Paperwork Reductions Projects (1024-0018), Washington, DC 20503.

### NATIONAL REGISTER OF HISTORIC PLACES Continuation Sheet

RECEIVED 413

AUG 1 0 1994

INTERAGENCY RESOURCES DIVISION NATIONAL PARK SERVICE

			,	
Section Number	<u> </u>	Page	1	

Brown Street Historic District
Name of Property

Johnson County, Iowa
County and State

#### **Architectural Classification** (continued)

LATE VICTORIAN/Stick/Eastlake

LATE 19TH AND 20TH CENTURY REVIVALS/Mission/Spanish Colonial Revival

LATE 19TH AND 20TH CENTURY REVIVALS/Colonial Revival

LATE 19TH AND EARLY 20TH CENTURY AMERICAN MOVEMENTS/Bungalow/Craftsman

LATE 19TH AND EARLY 20TH CENTURY

### Materials (continued)

foundation: CONCRETE

walls: BRICK

walls: STUCCO

roof: METAL: tin

### NATIONAL REGISTER OF HISTORIC PLACES Continuation Sheet

Section Number	7	Page	2		
Brown Street Historic [	District		Johnson Count	y, lowa	
Name of Property			County and S	State	

### Narrative Description:

The Brown Street Historic District is a linear neighborhood extending along nearly seven brick-paved blocks from just east of Dubuque Street on the west to Governor Street on the east. Brown Street lies just below a ridge that runs along the northern edge of lowa City's original 1839 town plan. The original plat had a series of full-block outlots laid out along the north block faces opposite four 150' by 80' lots laid out on the south block faces. The terrain along the north side of the street was wooded and irregular and, except for a roadway cut through at Gilbert Street, the natural boundary created by these topographic features remains intact more than 150 years later.

The original delineation of outlots along the north side of Brown Street was being abandoned by the turn-of-the-century as demand for residential building sites saw the outlots subdivided into a patchwork of parcels with depths ranging from 150' to 320' and widths from 40' to 160'. Corner lots were further divided during the 1920s and 30s creating small lots (widths of 40' to 75' and depths of 60' to 80') facing the intersecting streets of Linn, Gilbert, Van Buren, Johnson, Dodge and Lucas. Van Buren and Johnson were dead end streets north of Brown; Lucas Street was platted but never built north of Brown due to the use of Outlot 13 as a brick yard.

At the western end of Brown Street, Linn Street was extended to the north terminating with a private, circular drive through Bella Vista Place. This small residential subdivision eventually saw eight houses built on relatively small flat lots. The land drops off sharply to the east and north and more gradually to the west. Large shade trees dot the private yards and natural areas ring the perimeter of the area. The narrow, one-way paved drive runs very near several of the houses and between the garage and house of one property. The difficult topography of the area in part accounts for its late development.

The balance of the Brown Street Historic District retains the characteristics of a neighborhood developed over more than eight decades extending from before the Civil War through the 1920s. The area's irregular terrain required terracing or sloping front yards for most of the houses on the north side of Brown. Elevations above street level range from 2 to 10 feet. Houses on the south side have generally flat lots with little or no elevation above the public sidewalks. Mature oak and maple trees arch over Brown Street and a mixture of deciduous trees, including some ornamentals, and conifers dot the heavily landscaped lots. Hedges and foundation shrubs are abundant with most rear yards containing either small vegetable gardens, flower beds, rhubarb patches or grape vines. Side yard fences are uncommon and when they are present, are usually constructed of wood pickets or chain link covered with vines.

A 20' alley is located at the rear of the lots along the south side of Brown Street. Dead end, half-block alleys are located west of Gilbert Street, north of Brown and east of Johnson Street, north of Brown. A majority of the lots feature garages with access generally from the alley. High stone curbs and original brick streets are retained along the length of the district. Beginning in 1990, the City of lowa City began repairing asphalt utility patches in the brick streets with salvaged brick in an effort to reestablish the historic character of Brown Street.

Two sources of construction material were readily available for building houses and terracing the sloping

### NATIONAL REGISTER OF HISTORIC PLACES Continuation Sheet

Section Number	7	Page	3	
Brown Street Histor	ric District		Johnson County, Iowa	
Name of Prope	erty		County and State	

lots of Brown Street homebuilders. At the west end of Brown Street, a public quarry was located below Bella Vista Place to the north and the crest of the hill overlooking the lowa River. Additional quarry sites were located upstream. At the east end of Brown Street, on Outlot 13 between Lucas and Governor streets, a brickyard operated. Extraction of clay for brick making added to the natural depression on this site which is now used as Happy Hollow Park. Together these materials were used in constructing many of the early residences of lowa City's north side. On Brown Street, locally quarried stone is evident in foundations for the district's earliest residences - the Reno House, 1851 (327-329 Brown Street) and Prospect Hill, c.1854 (834 N. Johnson Street). Rubble foundations, some now parged, were fabricated from the quarry by-products.

Local brick and stone were employed in the Berryhill House, c.1850-65 (414-418 Brown Street, National Register); a pair of adjacent brick houses at 713 Brown Street, c.1910-12 and 717 Brown Street, c.1910-12; and the small side-gable residence at 722 North Lucas, c. 1865. Other brick houses in the neighborhood appeared at later dates and cannot be attributed to local brick sources. These included the Vogt House, 1889 (800 N. Van Buren Street); and residences at #8 Bella Vista Place, 1922 (brick lower and stucco upper); 328 Brown Street, 1892; 618 Brown Street, 1922; and 727 N. Lucas (moved to this site in the 1930s and brick veneered).

Most residences in the neighborhood are frame construction with exterior cladding consisting of a combination of 2" to 4" clapboards or decorative shingles (square-cut or fish scale designs). A handful of houses were constructed with stucco finishes over frame, poured concrete or building tile shells including the Arthur Hillyer Ford House, 1908 (228 Brown Street, National Register); 814 N. Linn Street, 1922; 815 N. Linn Street, 1915; #2 Bella Vista Place, 1923 (asbestos shingles over stucco in 1940s); #8 Bella Vista Place, 1922 (brick lower and stucco upper); #12 Bella Vista Place, 1912; 833 N. Johnson Street, c. 1923-25; and 727 N. Dodge Street, 1923. Some residences retain their original scale and massing despite having their original cladding covered with synthetic sidings (vinyl, aluminum, asbestos shingle, or asphalt brick) in recent years.

Roofing materials are mostly asphalt replacement shingles with a few examples of original or early materials surviving. The house at 815 N. Linn Street and the Ford House retain the use of original clay tiles and a handful of more modest houses continue the use of metal standing seam roofs - a practice originating before World War I as a result of a local ban on wood roofs due to the hazard they posed for fires.

Brown Street residences range in size from small one and two-story gable cottages to medium sized Gabled Ell cottages and to large hipped-roofed, two-story Four-Squares and sprawling asymmetrical organic cottages, both one and two-story forms.

The condition of houses in the Brown Street District is good to excellent with only a few exceptions. A substantial number of residences continue as single family homes with subdivision into two and three family residences most common at the west end of the district nearest the University of Iowa campus. The larger residences are the most likely to be converted to apartment use. Conversion to multi-family use sometimes caused the addition of exterior stairs and new entrances on secondary facades. In one instance (414/418 Brown Street, National Register), the house and a series of additions were densely developed as

### NATIONAL REGISTER OF HISTORIC PLACES Continuation Sheet

Section Number _	7	Page4	
Brown Street Historic	District	Johnson County, le	<u>owa</u>
Name of Proper	tv	County and State	e

apartments and sleeping rooms. Over time, similar uses were established in added outbuildings.

Together, the well-kept, large and moderate sized residences along Brown Street and short sections of adjoining streets combine with the densely landscaped private yards and boulevards and an intact brick street to give Brown Street a distinct sense of place.

### NATIONAL REGISTER OF HISTORIC PLACES Continuation Sheet

Section Number8	Page <u>5</u>	
Brown Street Historic District	Johnson County, Iowa	
Name of Property	County and State	

#### **Narrative Statement of Significance:**

#### General:

The Brown Street Historic District is significant for its association with lowa City's neighborhood settlement patterns; the development of a major transportation corridor and its related sub-themes; its affiliation with the growth of the State University of lowa after the turn-of-the-century; and its collection of representative examples of architectural forms and styles from the period extending from the 1850s through the 1920s. <sup>1</sup> Each of these aspects of significance is discussed separately below.

It should also be noted that the Brown Street Historic District already contains four buildings individually listed on the National Register of Historic Places including the Charles Vogt House (800 N. Van Buren, listed July, 1978); the Charles Berryhill House (414 Brown, listed May, 1979); and the Arthur Hillyer Ford House (228 Brown, listed April, 1986); and the Bohumil Shimek House (529 Brown Street, 1992).

#### Neighborhood Identity:

The topography and original town plan of lowa City provided opportunities for the development of distinct neighborhoods and districts. The presence of two waterways, the lowa River and Ralston Creek, created bluffs and gradual ascents. The town plan laid out by Territorial Commissioners included a typical grid system of streets and alleys along with public squares and parks.

Historical events or trends exploited these natural and human-made features in subsequent years. The result for lowa City was a community with distinct neighborhood identities based on topography, planning features, ethnic traditions, residential building styles and forms, University growth, transportation connections, and commercial and industrial land use patterns.

The Brown Street Historic District is one of several neighbor- hoods identified in the "Town and Country Neighborhoods Context (1850 - 1940)," one of five associated historic contexts develop- ed in the "Historic Resources of Iowa City, Iowa" Multiple Property Listing completed in 1993. The Brown Street Historic District contains 90 contributing buildings (including four buildings already listed on the National Register), one contributing structure (Brown Street itself), and nine non-contributing buildings.

The Brown Street neighborhood achieved its distinct neighborhood identity as a result of its physical relationship to the balance of the town. Lying on the north edge of the original 1839 town plan, lack of proximity to both the central business district and the University's early campus precluded the area from

<sup>&</sup>lt;sup>1</sup>The period of significance for the Brown Street Historic District is 1851 to 1929. This period covers the years during which significance was obtained under the themes of transportation, education, and architectural history. These years also bracket construction of all contributing residences in the neighborhood. No residences were constructed prior to 1851 in the area and the construction of residences after 1929 involved only a handful of buildings (including several less than 50 years old).

### NATIONAL REGISTER OF HISTORIC PLACES Continuation Sheet

Section Number	8	Page _	<u>6</u> -	
Brown Street Historic	District		Johnson County, Iowa	
Name of Propert	γ		County and State	

being a neighborhood of choice by lowa City's first residents. Rugged topographic features which included steep, tree-covered hillsides and ravines slowed development of Brown Street. The area's development was further complicated by early plans for the route to serve as a railroad corridor (see below). Later, as the State University of lowa expanded after the turn-of-the-century, Brown Street's proximity relative to the growing east campus made it a favored residential district for individuals affiliated with the University. Together these physical and historical attributes of neighborhood identity set Brown Street apart from other lowa City neighborhoods.

#### Transportation:

The Brown Street neighborhood's linear definition and settlement pattern derive not only from the topographic positioning of the street but also from a series of transportation plans and developments along the Brown Street corridor. The first development involved construction of the Military or National Road. Building of this road between Dubuque and lowa City was ordered as one of the first acts of the new Territorial Assembly. The road - at first nothing more than a plowed furrow - entered lowa City from the northeast along the route of lowa State Highway 1 and then south along Dodge Street and then west on Brown Street. The route followed Brown Street for three blocks before turning south on Gilbert and turning west again on lowa Avenue. By following Brown Street, the in-town route taken by the Military Road successfully avoided the low lands along Ralston Creek and the need to bridge its course. As a result of this route, lowa City's first hotel was established at the intersection of Gilbert and Brown streets (Reno House, 327-329 Brown Street). Several early acreages were established on the north slopes of Brown Street with the presence of the Military Road assuring a maintained roadway into the city's center.

In 1850, a second chapter in Brown Street's transportation history began. Promoters of a new railroad, the Lyons lowa Central R.R., successfully petitioned the State Assembly for a grant of right-of-way across the state from Lyons, part of present day Clinton, to the Missouri River via lowa City and Fort Des Moines. In 1853, voters in Johnson County overwhelmingly approved the issuance of \$50,000 in bonds to support construction of the route through the county. Work began a short time later and grading was completed as far as the lowa River before the company's capital ran out. A high bridge planned over the lowa River was never completed. The route of the Lyons lowa Central entered lowa City from the northeast and traversed the lots which paralleled the south side of Brown Street from Johnson Street to the river. The company failed before track was actually laid leaving behind its crew of unpaid Irish workers. The legal struggle that ensued over payments by the county to bondholders was not resolved for several decades and probably contributed to the minimal development which took place along Brown Street until that time. The positive dimension of the Lyons lowa Central project, however, was that the grading which was completed assisted in the creation of future house sites.

The third transportation development in this corridor involved the installation of brick paving bricks on Brown Street in 1907 from Linn Street east to Oakland Cemetery. The practice of using these streets for funeral processions between churches located along Market, Clinton, lowa and Jefferson streets and the cemetery was already well established when paving occurred. This existing use served as a catalyst for paving at that time, a relatively early date for lowa City paving projects. In the latter half of the twentieth century, east-west routes along Market and Jefferson streets became arterial streets leaving the brick pavement of Brown Street without overlayment of asphalt or concrete. Utility cuts and random repairs were made with these

### NATIONAL REGISTER OF HISTORIC PLACES Continuation Sheet

Section Number	8	Page _	7	-
Brown Street Historic D	District		Johnson County, Iowa	
Name of Property			County and State	

materials until 1990 when the City of lowa City established a policy of making repairs with brick pavers on Brown Street and other intact brick streets. Inappropriate concrete and asphalt patches have since been removed and replaced with brick on Brown Street. Several sections of original high stone curb exist along Brown Street.

As was already noted, Brown Street was used as a route between lowa City's churches and the cemeteries. City Cemetery appeared on the 1854 map of the city at the eastern terminus of Brown Street and before 1870 was renamed Oakland Cemetery. St. Joseph's Catholic Cemetery was located north of Oakland Cemetery with the paved brick ending at its entrance. The location of these facilities brought cemetery visitors as well as mourners regularly along Brown Street, a practice which strengthened its linear identity for local residents. Neither of these cemeteries are included in the Brown Street Historic District.

Concurrent with the Brown Street paving project in 1907 came the installation of a new municipal sewer extension in the west end of the neighborhood. This project was a major incentive for the construction of new homes before 1920 in the 300 and 400 blocks of Brown Street.

#### University:

The State University of Iowa (SUI)² was located in Iowa City in 1855, shortly before the state capital was removed to Des Moines. In the decades that followed, much of the community's growth rested on the prosperity of SUI and its affiliated research facilities. University expansion was slow and steady in the early years. The tripling of enrollment between 1876 and 1896 prompted the first step towards long-range campus planning in 1898. The Olmsted brothers, sons of Frederick Law Olmsted and important American landscape architects in their own right, were retained to develop a comprehensive plan for the growing university. Plans for the east campus (east of the Iowa River) included the concept of constructing four substantial Beaux Arts style buildings surrounding the former Territorial Capitol. The collection of five buildings became known as the "Pentacrest" (National Register). Attendance quadrupled again by the 1920s, and 40 new buildings were erected between 1899 and 1934.

The growth of lowa City's population paralleled SUI's growth with population increasing from 7,987 in 1900 to 15,340 in 1930. The east campus was extended north with its size growing from 13 to 40 acres between 1900 and 1911. University related growth was also evidenced by the considerable increase of infill construction along established streets such as Brown Street itself. More than 60 residences were built on Brown Street and its adjoining streets between 1900 and 1930. Fully one third of the new houses built during these years were built by university-affiliated individuals. Dozens of existing houses were purchased or rented by university staff as well.

<sup>&</sup>lt;sup>2</sup>The names "State University of Iowa" (SUI) and "University of Iowa" (UI) are used in this nomination to refer to the same state-funded institution of higher education. The name used in the State Constitution, State University of Iowa, was used throughout the historical period of development of the Brown Street Historic District. Beginning in the 1930s and 1940s, the "State" gradually disappeared from references in written materials about the University.

### NATIONAL REGISTER OF HISTORIC PLACES Continuation Sheet

Section Number 8	_ Page <u>8</u>	
Brown Street Historic District	Johnson County, Iowa	
Name of Property	County and State	

One example in particular proves the popularity of the Brown Street area for SUI staff. Ralph Otto built and occupied three separate residences in the neighborhood during his career - 415 Brown Street (1909), 404 Brown Street (1916), and 824 Gilbert Street (1924). His life-long career as a professor of law at SUI saw him connected to the work of the community as well, first as mayor in 1911 and later as a judge.

Another example was the development of Bella Vista Place by Milton Remley, an SUI staff member. The 12 lots making up this subdivision were eventually developed to include eight houses between 1910 and 1924. Three houses were built by SUI professors and others were occupied by SUI faculty shortly after construction. Development of Bella Vista Place encouraged the development of ten additional parcels along Linn Street north of Brown during this same period, five of which were built by SUI faculty members.

A more recent example of a property gaining renown through association with the university is the former Berryhill residence (414 Brown, National Register). Locally known as "Black's Gas Light Village," this rental property obtained notoriety during the 1960s and 1970s as a haven for talented writers associated with the University of Iowa's Writers' Workshop and their bohemian lifestyle.

A list of residences occupied by University affiliated individuals both before and after 1900 follows:

<u>Address</u>	Yr.Built_	Occupant(s)	SUI Affiliation
215 Brown	(1916)	William Bates	SUI Secretary
228 Brown	(1908)	Arthur H. Ford	Prof., Elect. Eng.
721 Linn	(1924)	Chester Phillips	1st Dean, College of Business Admin.
814 Linn	(1922)	Lemuel Raiford	Prof., Chemistry
		Alice Raiford	daughter, librarian at University High
815 Linn	(1915)	Carl Seashore	Prof., Psychology; Dean, Graduate Sch.
819 Linn	(1922)	James Pearce	Prof., Chemistry
6 Bella Vista	(1912)	George Kay	Dean, College of Liberal Arts
10 Bella Vista	(1910)	Forest Ensign	Prof., Education
12 Bella Vista	(1911)	Milton Remley	Professor
304 Brown	(1909)	Frank Titzell	M.D., Prof., Homeopathic Medical Dept.
318 Brown	(1905)	Wm. Bywater	M.D., Prof., Eye, Ear. Nose & Throat;
			Vice-Dean, College of Homeopathic Med.
824 Gilbert	(1924)	Ralph Otto	Prof., Law School; Judge
828 Gilbert	(1885)	Claude Horak	Prof., Law School
401 Brown	(1916)	Jacob Seitsinger	Watchman, SUI
404 Brown	(1916)	Ralph Otto	Prof., Law School
415 Brown	(1909)	Ralph Otto	Prof., Law School; Mayor in 1911
430 Brown	(1913)	Wm. Raymond	Prof., Civil Eng.; Dean, College of
		•	Applied Science
720 Van Buren	(1913)	Ruth Gallaher	Librarian & Editor, State Hist. Society
520 Brown	(1905)	John Semrod	Janitor, SUI Armory
529 Brown	(1893)	Bohumil Shimek	Prof., Botany
	•		

### NATIONAL REGISTER OF HISTORIC PLACES

**Continuation Sheet** 

Section Numb	er <u>8</u>	Page9	
Brown Street Historic District Name of Property		. <u>J</u>	ohnson County, Iowa County and State
Address	Yr.Built	Occupant(s)	SUI Affiliation
825 Johnson 833 Johnson 834 Johnson 621 Brown	(1925) (1923) (1854) (1922)	Roland Williams Ann Sook Hugh Downey George Boss	Asst. Prof. & Head Basketball Coach Supervisor, SUI General Hospital Trustee, First Board, SUI Janitor, SUI

Brown Street's connection to SUI was further evidenced by the role it played in providing rental housing for students and junior faculty in boarding houses. City directories often denote the operators of such establishments as widows. Examples of residences which served as boarding houses included: 730 Linn, 819 Linn, 328 Brown, 409 Brown, 508 Brown, and 603 Brown.

Proximity to the University is one reason that explains the differences in building stock found in the Brown Street neighborhood. East of Dodge Street, the size and scale of residences are more modest than on the five blocks to the west. Houses are more likely to be 1 to 1½-stories in height with small building foot-prints. No examples of rambling Gabled-Ells or Four Squares are present. Proximity to the former brick yard operation along the north side of the 800 block of Brown may have also contributed to the development of the more modest, working class residences east of Dodge Street.

A dramatic increase in housing demand since the late 1960s and 1970s, saw intrusive apartment buildings erected on a number of parcels in the north side neighborhood. Both mid-block and corner properties saw single family residences razed and four or six-family apartment buildings with off-street parking lots constructed in their place. The fact that Brown Street has been spared this less favorable aspect of modern university-related growth enhances its significance.

#### Architecture:

The Brown Street Historic District provides a sampler of architectural styles, house forms, decorative details, and materials used in lowa City from c. 1850 through 1935. During this time period, residential buildings evolved from basic, symmetrical plans with simple decorative trim to more complicated plans, both symmetrical and asymmetrical in design, with complicated roof and porch patterns and decorative millwork. Design elements from the Greek Revival, Italianate, Queen Anne, Craftsman, Georgian or Colonial Revival, Prairie School, Bungalow, Mediterranean, and Mission styles are applied to a range of vernacular house forms and sizes.

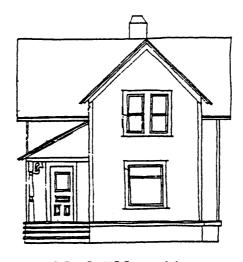
The discussion of architecture which follows is based on building form categories identified by Gottfried and Jennings in *American Vernacular Design*, 1870 - 1940, (New York: Van Nostrand Renhold Company, 1985). They include: Hipped Cottage or Four-Square; Gabeled-Ell; Open-Gable Cottage; Organic Cottage; Bungalow or Bungalow Cottage; Closed Gable Cottage; Gambrel Cottage; One-Story Gable; and Shot-Gun Cottage. Illustrations of these forms taken from Gottfried and Jennings' book appear as part of the discussion which follows.

The most common house form in the Brown Street Historic District is the Hipped Cottage or Four-Square. A total of 22 houses were built in the district between 1899 and 1925 in variations of this form. Common

## NATIONAL REGISTER OF HISTORIC PLACES Continuation Sheet

Section Number8	Page10
Brown Street Historic District Name of Property	Johnson County, Iowa County and State

Hipped Cottage or Four-Square<sup>2</sup>



Gabled-Ell Cottage

### NATIONAL REGISTER OF HISTORIC PLACES

**Continuation Sheet** 

Section Number 8	Page <u>11</u>	•
Brown Street Historic District	Johnson County, Iowa	
Name of Property	County and State	

characteristics of the form evidenced in the examples found on Brown Street include a 2-story, 3-bay configuration; hipped roof of various pitches; centrally placed, hipped roof dormer(s); porches across entire front facade; asymmetrically placed entrance door (common); cottage window on first floor (common); double hung windows or groups of windows on upper floor and secondary facades; and horizontal members separating 1st and 2nd stories (common).

The Hipped Cottage appeared either unadorned with clean lines and decoration confined to material changes between stories and divided window lights (407, 530, 617 and 632 Brown Street; 810 and 821 Linn Street; 821 Gilbert Street and 825 Johnson Street) or with streamlined embellishments of the Prairie School (814 and 818 Linn Street), the Georgian or Colonial Revival (404 Brown Street and 720 Van Buren Street) or the Mediterranean Revival (815 Linn Street). Hipped Cottages are found throughout the west end of the Brown Street Historic District but the lesser valued lots east of Dodge Street saw no Four-Squares built in the east end of the District.

Two other common vernacular house forms found in the Brown Street Historic District are the Gabled-Ell Cottage and the Open-Gable Cottage. Twelve examples of the former built between 1875 and 1903 survive with most of the examples constructed during the 1880s and 90s. The Gabled-Ell form consisted of an ell shape with the inner corner used for placement of a porch and the entrance. A variation saw a T-shape plan with two inner corners used for porches. The roof plan for the main house used intersecting gables with a half gable or hipped roof for the porch. As with the Four-Squares, the Gabled Ells readily accepted ornament. Good examples of Gabled-Ells in the District include 325, 409 and 417 Brown Street - each with Queen Anne decoration, and 529 Brown Street which features a less common wrap- around porch with neo-classical detail. Other examples of the Gabled-Ell form have been altered to a greater or lesser extent.

Thirteen examples of the Open-Gable Cottage were built between the Civil War and the beginning of the Great Depression in 1929. As its name suggests, this house form takes its name from a single dominating feature - the open gable. The front facade has the entrance off-set of center, symmetrical fenestration, and a porch extending across the facade. Along Brown Street, it is found in either 1½ and 2-story sizes and is constructed of frame or brick. As with the other cottage forms found in the District, the Open-Gable Cottage can be left relatively simple or embellished. Two early examples in the District, both constructed of local brick, are 414 Brown Street which features Italianate detailing and 722 Lucas Street, a side-gabled form with minimal decoration. An example built in 1893 at 311 Brown features Queen Anne detailing. Ferdinand Goss, a local brick manufacturer, built three Open-Gable Cottages between 1910 and 1912 in the 700 block of Brown Street All three were solidly built, simple designs without obvious decoration. He used the two brick houses at 713 and 717 Brown Street as rental housing for students and blue-collar workers and sold the frame cottage at 721 Brown a few years later.

Craftsman detailing was the most common architectural expression seen in the Open-Gable Cottages of the Brown Street Historic District. Examples include 304, 603, and 619 Brown Street and 724 Dodge Street The house at 811 Brown features the only example of a clipped gable or pent gable roof and dormer in the District.

The two architectural forms with the briefest lives in the Brown Street District were the Organic Cottage with

## NATIONAL REGISTER OF HISTORIC PLACES Continuation Sheet

Section Number 8 Page 12

Brown Street Historic District
Name of Property

Johnson County, Iowa
County and State



Open-Gable Cottage



Organic Cottage - 21/4 and 11/4-story

## NATIONAL REGISTER OF HISTORIC PLACES Continuation Sheet

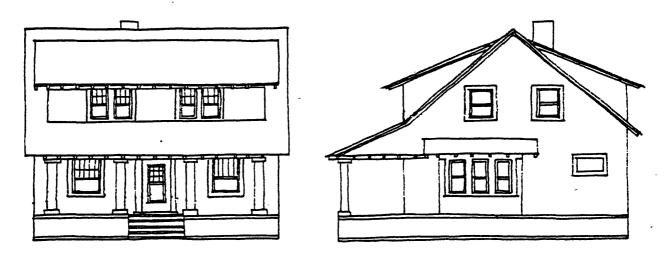
Section Number 8 Page 13

Brown Street Historic District
Name of Property

Johnson County, Iowa
County and State



Bungalow



Bungalow Cottage

### NATIONAL REGISTER OF HISTORIC PLACES Continuation Sheet

Section Number _	8	Page _	14	-	
Brown Street Historic	District	•	Johnso	n County, Iowa	
Name of Propert	v		Cor	unty and State	

examples dating from the 15 years between 1889 and 1904 and the Bungalow and Bungalow Cottage from 1915 to 1930. The Organic Cottage appeared in either 1½ or 2½-story form in the District in both brick and frame (clapboard and shingle) construction. It is characterized by asymmetrical massing and the use of a central hipped roof with gable roofed wings and dormers. Like the Gabled-Ell Cottage, verandas and porches fill the inset corners and in some examples wrap two sides. Decorative treatments generally use the vocabulary of the Queen Anne for porch posts or columns, spindled balustrades, bargeboards, window treatments, and shingled gable ends.

All of the Organic Cottage examples appear in the west half of the District with six of the ten located at highly visible intersection or corner lots. The two brick houses designed by local architect O.H. Carpenter were built at such prominent intersections - 328 Brown Street (1892) and 800 Van Buren Street (1889). Both use the basic Organic Cottage form with Queen Anne detailing - arched window and door openings, bargeboard (328 Brown), elaborately detailed wall and roof dormers, classical porch columns and cornice frieze designs (328 Brown), lattice work porch details (800 Van Buren), corner towers and bay windows, and conical roofed porch section (800 Van Buren).

The Organic Cottage design was used for three houses located at a key intersection in the District at Linn and Brown streets. All three houses (725, 729 and 730 Linn Street) have a central hipped section with gable roof wings. The latter two are situated on corner lots. Decorative fish scale shingles were used for all three with bargeboards and scroll work embellishing the gables at 725 Linn. An intact set of turned posts, turned balusters, and spindle frieze adorn the house at 730 Linn Street Two of the smaller scale Organic Cottage examples include the houses at 730 Van Buren (1904) and 502 Brown (1899). Built on opposite corner lots, both have steeply pitched hipped roofs with similarly pitched wall dormers and wrap around porches.

The Bungalow and Bungalow Cottage began appearing before World War I and continued through the decade of the 1920s. Bungalows were generally modest 1 or 1½-story residences with broad gable roofs for the main building and inset gable roofs for the porches. In the Bungalow Cottage, the gable faced the side and a shed dormer faced the street. Craftsman detailing was frequently used for porch trim, eaves, brackets and interior finishes. The Bungalow (and its variations) was the last house style to be introduced into the Brown Street Historic District and, as a result, the few small lots still available for infill construction were well suited to this compact house form. One can generally assume that a Bungalow style house was the last house built on a particular block except for the Bungalows built in the 800 block of Brown Street. Only the Bungalow Cottage built at the end of Johnson Street (900 Johnson, 1915) with its broad gable roof extending over its porch and its large shed dormer across the front facade had a site of any consequence. The best examples of the classic Bungalow form are at 718 Johnson, 609 Brown, and 833 Johnson streets. The latter employs stucco and shingles for exterior cladding and Craftsman style detailing.

The other house forms found in the District, but which appear infrequently, include the Suburban Cottage, the Gambrel Cottage, and the One-Story Gable or Shot-Gun Cottage. For example, only four examples of the Gambrel Cottage (318, 415, and 430 Brown Street and 810 Johnson Street) were built between the turn-of-the-century and World War I. The District's sole Suburban Cottage is located at 315 Brown Street with a pair of Shot-Gun type houses located nearby at 323 Brown Street and 811 Linn Street.

## NATIONAL REGISTER OF HISTORIC PLACES Continuation Sheet

Section Number 8 Page 15

Brown Street Historic District
Name of Property

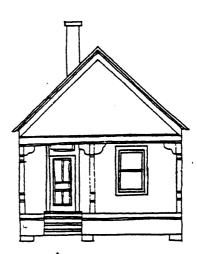
Johnson County, Iowa
County and State



Suburban Cottage



Gambrel Cottage



shot-Gun Cottage

### NATIONAL REGISTER OF HISTORIC PLACES

**Continuation Sheet** 

Section Number 8	Page16
Brown Street Historic Distri	Johnson County, Iowa
Name of Property	County and State

Design elements present in high styles such as the Greek Revival, Italianate, Mission, and Colonial Revival styles are found in isolated examples. Only two examples of the Greek Revival (327-29 Brown Street and 834 Johnson Street) were constructed, both in the mid-1850s. Five Colonial Revival style residences were built during the 1920s at 721 and 819 Linn Street, and another at 427 Brown Street. The district's only example of the Italianate style is at 414 Brown Street, and the singular example of the Mission Style is found at 228 Brown Street.

The listing which follows groups the Brown Street properties by basic design form. Properties are listed as they appear along Brown Street from west to east and its north/south side streets, dates of construction and any stylistic attributes or important features are also noted.

#### List of Properties by Design Form:

#### Four-Squares or Hipped Cottages/2-story

```
215 Brown (1916)
810 Linn (1899)
814 Linn (1922) - Prairie School
815 Linn (1915) - Mediterranean/Mission
818 Linn (1916) - Prairie School/Craftsman
821 Linn (1912)
6 Bella Vista Place (1912) - Colonial Revival
8 Bella Vista Place (1922) - Prairie School
12 Bella Vista Place (1911) - Colonial Revival
821 Gilbert (1901)
404 Brown (1916) - Georgian detail
407 Brown (1917)
422 Brown (1916)
431 Brown (1920)
720 Van Buren (1913) - Georgian detail
721 Van Buren (1922)
514 Brown (1920)
520 Brown (c.1905)
530 Brown (1901)
815 Johnson (1918)
825 Johnson (1925)
617 Brown (1915)
618 Brown (1922) - Villa Form w/Prairie School and Mediterranean
629 Brown (1922)
632 Brown (1912)
```

#### Gabled-Eli Cottages/2-story

222 Brown (1900)

### NATIONAL REGISTER OF HISTORIC PLACES

**Continuation Sheet** 

Section Number 8 Page	17
Brown Street Historic District  Name of Property	Johnson County, Iowa County and State
817 Linn (1882) 325 Brown (1896) 718 Gilbert (1891) 409 Brown (1903) 417 Brown (c.1896) 509 Brown (c.1895) 528 Brown (c.1887) 529 Brown (1893) 802 Dodge (1875) - one-story 727 Brown (1900) 727 Lucas (1875)	
Open-Gable Cottages/2-story	
304 Brown (1909) - Craftsman 311 Brown (1893) - Queen Anne 414 Brown (1866) - Italianate 603 Brown (1910) - Craftsman 619 Brown (1914) - Craftsman 726 Van Buren (1904) 713 Brown (1910-12) 717 Brown (1910-12) 721 Brown (1910) - 722 Lucas (1865) - side-gabled 811 Brown (1922) - clipped gable roof/clipped gable 815 Brown (c.1925)	e dormers
Organic Cottages/2 and 1½-story	-
725 Linn (1891) 729 Linn (1896) 730 Linn (1891) 314 Brown (1892) 328 Brown (1892) - Queen Anne 715 Gilbert (c.1900) 730 Van Buren (1904) 800 Van Buren (1889) - Queen Anne 502 Brown (1899) - Queen Anne 523 Brown (1902)	

### Bungalows and Bungalow Cottages/1½ and 2-story

5 Bella Vista Place (1924)

### NATIONAL REGISTER OF HISTORIC PLACES

**Continuation Sheet** 

Section Number	8,	Page	<u> 18</u>	-	•

#### **Brown Street Historic District**

Name of Property

Johnson County, Iowa
County and State

10 Bella Vista Place (1910) - Craftsman

824 Gilbert (1924)

401 Brown (1916) - Craftsman

718 Johnson (1920)

833 Johnson (1923)

900 Johnson (1915)

609 Brown (1921) - Craftsman

621 Brown (1922)

720 Dodge (1930)

724 Dodge (1929) - Craftsman

727 Dodge (1923)

714 Brown (1922) - Craftsman

827 Brown (c.1916)

831 Brown (1916)

#### **Suburban Cottages**

315 Brown (1896)

#### Gable Cottages or Shot-Guns/1-Story

811 Linn (1900)

323 Brown (1890)

#### Gambrel Cottages/2-story

318 Brown (1905)

415 Brown (1899)

430 Brown (1913)

810 Johnson (1918)

#### Greek Revival/2-story

327-29 Brown (1851)

834 Johnson (1854)

#### 'Italianate/2-story

414 Brown (1866)

#### Mission Style/2-story

228 Brown (1908)

### NATIONAL REGISTER OF HISTORIC PLACES

**Continuation Sheet** 

Section Number	8	Page _	19	

**Brown Street Historic District** 

Name of Property

Johnson County, Iowa
County and State

#### Colonial Revival/2-story

4 Bella Vista Place (c.1921) - side-gabled 721 Linn (1924) 819 Linn (1922) 427 Brown (1921) 508 Brown (1882) - gabled cottage

#### Other

1 Bella Vista Place (date unknown) - hipped cottage 2 Bella Vista Place (1923) - unidentified

#### Contributing and Non-Contributing Properties:

The Brown Street Historic District contains 90 contributing buildings (including four buildings already listed on the National Register), one contributing structure (Brown Street itself), and nine non-contributing buildings.

Integrity requirements used to determine contributing and non-contributing designation were drawn from discussion included under "Section F. Associated Property Types" of the "Historic Resources of Iowa City" multiple property nomination submitted to the National Park Service in 1994. Registration requirements for properties associated with two historic contexts, "The Development of the University of Iowa (1855-1940)" and "Iowa City Neighborhoods: Town and Country (1840-1940)," recognize and accept organic changes to residences in Iowa City's historic neighborhoods. Nevertheless, in these areas, houses are expected to be minimally altered with the most change expected in the earliest buildings. For a building to be designated as "contributing," its integrity will be considered sufficient if principal facades remain relatively intact, window and door openings appear intact, decorative trim survives, and roof lines are unaltered. Synthetic siding will not automatically preclude designation of a building as contributing if it its scale and massing remain, its placement is critical to maintain a sense of streetscape, it is felt the installation of the siding is reversible, and the balance of the building meets the other integrity tests. In a similar fashion, the addition of later porches, unobtrusive additions on non-principal facades, and modern roofing materials will not automatically disallow a building from consideration.

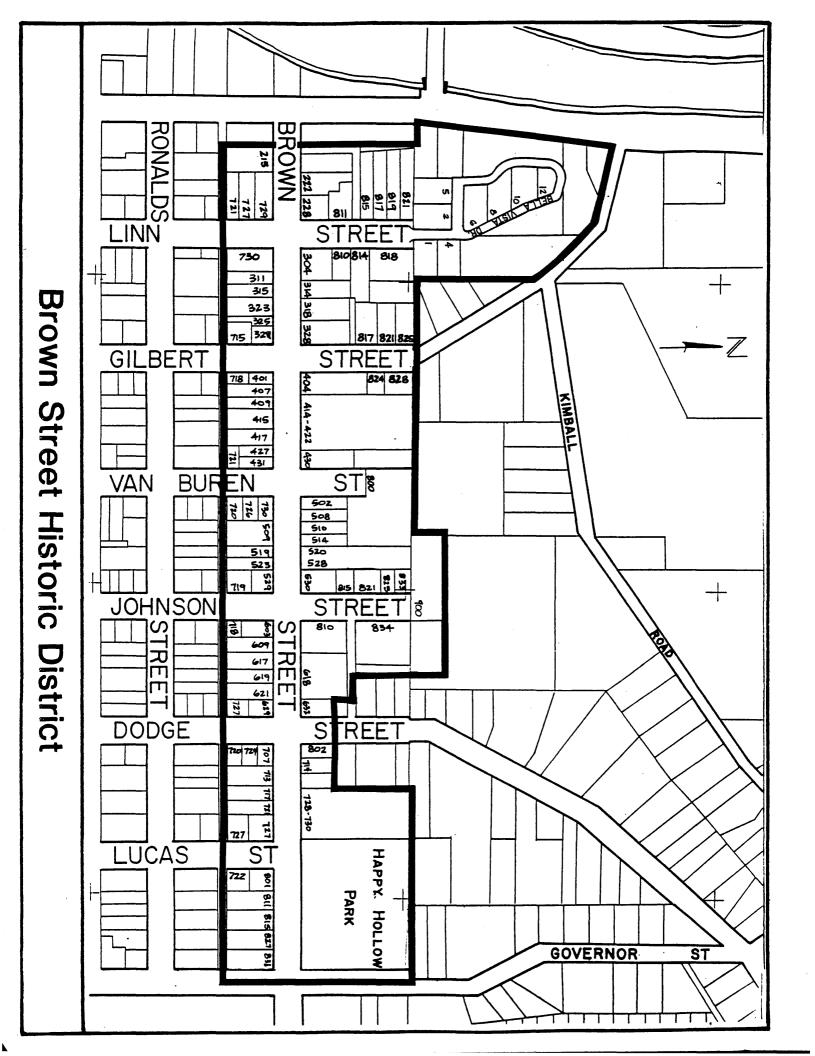
All buildings included in the *List of Properties by Design Form* above are classified as "contributing." Non-contributing buildings listed below and are so designated because their construction falls outside of the period of significance for the Brown Street Historic District, alterations are of a substantial nature, or the building has been moved to the present site.

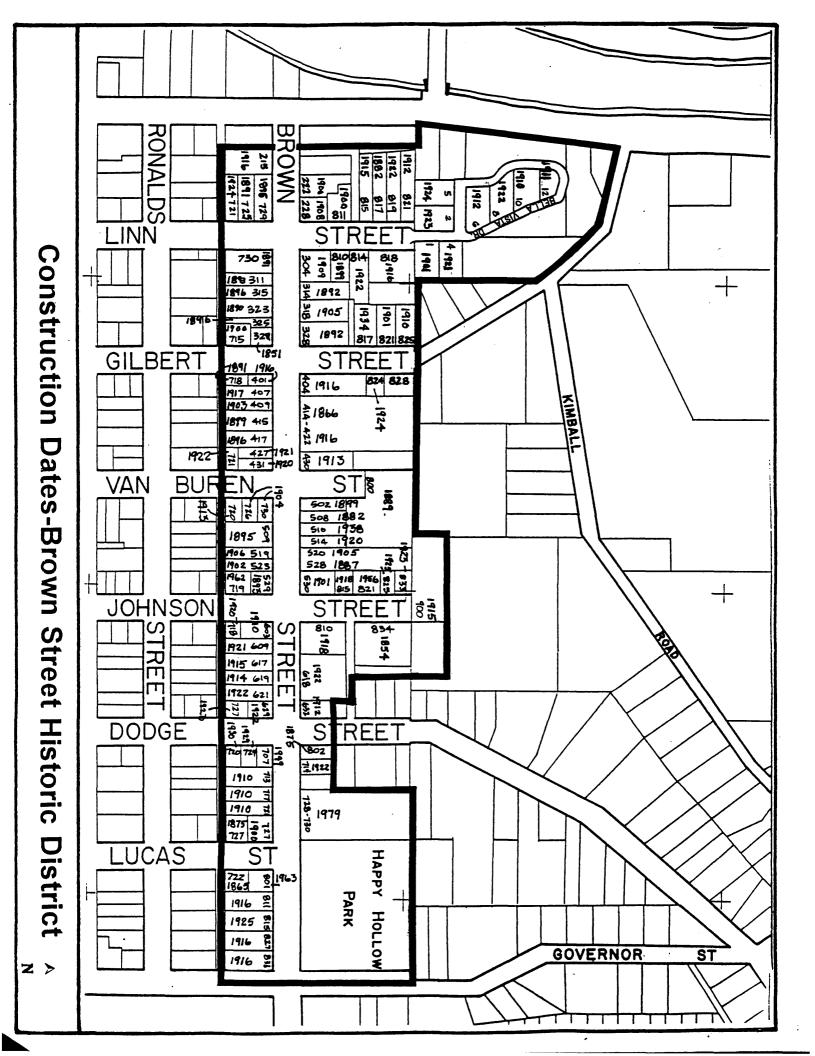
#### Non-contributing buildings:

510 Brown Street (1938)

519 Brown Street (1890; major alterations)

707 Brown Street (1949)





### NATIONAL REGISTER OF HISTORIC PLACES Continuation Sheet

Section Number	8	Page	20	
			<del></del>	 

Brown Street Historic District

Name of Property

Johnson County, Iowa
County and State

728-30 Brown Street (two-family; 1979)

801 Brown Street (1963)

817 Gilbert Street (1934)

828 Gilbert Street (1885; moved to site in 1922)

719 Johnson Street (1962) 821 Johnson Street (1956)

#### **Contributing Structure:**

Due to the significance of Brown Street's association with the theme of transportation (Military Road, railroad corridor, church-cemetery route and brick street) and the brick street's high level of integrity, it is considered a separate contributing structure to the Brown Street Historic District. Portions of the designated street extend between the east and west boundaries of the Brown Street Historic District.

#### Summary:

In summary, the Brown Street neighborhood is a reflection of its topography, the taste of its homebuilders, the story of transportation developments along its corridor, and the growth of the nearby State University of lowa. The house forms and architectural styles selected by its resident builders reflected the trends in both vernacular and high style domestic architecture from before the Civil War to the Great Depression. The combination of visual qualities and historical associations gives the Brown Street Historic District its distinct neighborhood identity and significance.

### NATIONAL REGISTER OF HISTORIC PLACES

**Continuation Sheet** 

Section Number 8 Page 21

Brown Street Historic District Johnson County, Iowa

Name of Property County and State

#### Appendix A: Brown Street Historic District - Occupants

- 215 Brown 1916 William Bates Secretary, SUI
- 222 Brown 1900 William Rittenmeyer dairy, milk dealer 1909 - J. Otto Schulze (Agnes)-Pres, IC Electric Ry
- 228 Brown 1908 Arthur H. Ford Prof., electrical engineering, SUI; nationally known researcher
- 721 Linn 1924 Chester Phillips (Mary), 1st dean of college of business administration; Phillips Hall namesake
- 725 Linn 1891 John Dietz, insurance agent; 1902 to Congregational Society parsonage; Rev. Ira Houston during pre-WWI yrs.
- 729 Linn 1896 Paul Korab, cashier, Iowa State Bank; president, IC Savings Bank; later, lawyer in practice with son; 1948 Edward Korab, lawyer
- 730 Linn 1891 Martin E. Freeman (Frances); by 1898, Frances is widow with boarders; children worked in county auditor's office in various capacities
- 810 Linn 1899 Frank K. Stebbins, mayor; mgr. Hawthorne Glove Co.; retired by 1912; daughters Kate and Lida continued in residence after father
- 811 Linn c.1900 rental housing until David Thomas, 1922
- 814 Linn 1922 Lemuel Charles Raiford (Sarah)-prof.of chemistry, SUI; daughter Alice, librarian at University H.S., SUI
- 815 Linn 1915 Carl E. Seashore (Roberta), prof. of psychology, SUI; dean of graduate school,19081937; internationally known scholar of psychology of music, acoustics, speech
  correction, scientific approaches to various subjects, etc.; first recipient of SUI's
  "Distinguished Service Professor" in 1948
- 817 Linn 1882 Barbara Rittenmeyer (widow Wm.L.)
- 818 Linn 1916 Fred Seemann (Mae), Ruppert & Seemann Furniture
- 819 Linn 1922 James N. Pearce (Martha), prof. chemistry, SUI with English prof. as a boarder
- 821 Linn 1912 Emma Taylor (widow James A. Taylor); 1930-M. Willard Lampe, dir. school of religion, SUI
- 1 Bella Vista date unknown Unknown builder; moved to site

## NATIONAL REGISTER OF HISTORIC PLACES Continuation Sheet

Section Number 8 Page 22
Brown Street Historic District  Name of Property  Johnson County, Iowa  County and State
2 Bella Vista - 1923 - Unknown builder; later occupant - Maude McBroom, prin. of SUI's Experimental School
4 Bella Vista - c.1921 - Hornell Hart, occupation unknown
5 Bella Vista - 1924 - Unknown builder; later occupant Wm. Malamud, prof. of psychiatry, SUI
6 Bella Vista - 1912 - George Kay, Dean, Liberal Arts Coll. from 1917-1941, SUI; noted geologist of glacial history of lowa; head of geology department; State Geologist, 1911-1934
8 Bella Vista - 1922 - Fred Seemann; owner, Rupert & Seemann Furniture Store (prev. at 818 Linn)
10 Bella Vista - c.1910 - Forest Ensign, prof. of education, SUI; distinguished career, founder of Memorial Union; deari of men and SUI registrar
12 Bella Vista - 1911 - Milton Remley; developer of Bella Vista Place subdivision and SUI employee
<ul> <li>304 Brown -</li> <li>1909 - Frank Titzell, MD, Prof. of surgery, Homeopathic Medical Dept., SUI; builder and owner of Summit and Burlington Apartments</li> <li>1920 - John Dunlap (Anna), assoc. prof. of hydraulics, SUI</li> </ul>
311 Brown - 1893 - William Rummelhart, driver Union Bakery, later, grocer
314 Brown - 1892 - Joseph Holub, clerk, Gramling Bros. and later Denecke & Yetter, both drygoods; Holub married Anna Slezak and managed of former Slezak Grocery from 1901 to 1934.
315 Brown - 1896 - J. William Rummelhart (Mary A.), grocer, very similar to 311 Brown
318 Brown - 1905 - Rental property, tenant - dr. Wm. Bywater, prof.of eye, ear, nose & throat, vice-dean of college of homeopathic medicine; later Dr. John Cogswell, prof. gynecology & obstetrics, Howard H. Jones, director of athletics, SUI
323 Brown - 1890 - Catherine Fitzsimmons, widow Michael, remarried Robert Freeman in 1915, trav. salesman
325 Brown - 1896 - Winfield S. Grim (Katie), barber, Grim and Lindeman
328 Brown - 1892 - Joseph Slezak (Eva)-proprietor of Slezak Hall, Hotel and Grocery; leader in local Bohemian community; 1915-1919 house was a fraternity house; later boarding house by Mrs. Amy Littig (widow, Dr. Lawrence Littig)
327-29 Brown - 1851 - two cabins hooked together to form hotel, now form basement of house; Lewis T. Reno (1868-77)

726 Van Buren - 1904 - Fran Vesely (Clara), clerk

## NATIONAL REGISTER OF HISTORIC PLACES Continuation Sheet

Section Number 8 Page 23
Brown Street Historic District  Name of Property  Johnson County, Iowa  County and State
715 Gilbert - c.1900 - Rev. A.B. Leamer (Agnes); pastor English Lutheran Church
718 Gilbert - 1891 - John Cerney (Mary); clothing store clerk
817 Gilbert - 1934 - residence
821 Gilbert - 1901 - rental residence owned by Joseph & Eva Slezak
824 Gilbert - 1924 - Ralph Otto (Alma)
825 Gilbert - 1910 - residence
401 Brown - 1916 - Jacob Seitsinger (Lucy) - watchman, SUI; earlier frame dwelling on this site
404 Brown - 1916 - Ralph Otto, prof. of law, SUI & attorney for Jefferson Hotel; later judge, dist. court
407 Brown - 1917 - George Katzenmeyer (Ella) - Katzenmeyer Bros. flour and feed store , moved from next door @ 409
409 Brown - 1903 - George Katzenmeyer (Ella) - Katzenmeyer Bros. flour and feed store; later, Bertha Shellady, boarding house
414 Brown - 1866 - Charles Berryhill House, merchant, farmer & speculator
415 Brown - 1899 - Joseph Koza, Koza and Co. Meats; real estate 1909-14 - Ralph Otto, prof. of law, SUI; lawyer, mayor in 1911
417 Brown - c.1896 - Frank Konvalinka, Hemmer & Kovalinka drygoods; later, dept. mgr. @ Yetters; later, SUI hospital maintenance worker
422 Brown - 1916 - Jacob Axmear (Rosa), retired
427 Brown - 1921 - J. Elzear Ries (Bertha), clk. Ries Iowa Book Store
430 Brown - 1913 - William G. Raymond (Helen ), prof., civil engineering, SUI; pres., IC School Board; later, dean of college of applied science
431 Brown - 1920 - Cloyde Shellady (Louise)
720 Van Buren - 1913 - Daniel Gallaher (Sarah); later, Ruth Gallaher, daughter, librarian at State Historical Soc., SUI, 1930
721 Van Buren - 1922 - Raymond Pohler (Edna), groceries & meats

### NATIONAL REGISTER OF HISTORIC PLACES

**Continuation Sheet** 

24 **Section Number** 8 Page **Brown Street Historic District** Johnson County, Iowa Name of Property County and State 730 Van Buren - 1904 - Joseph Holubar (Arnostina), clerk Maresh Bros. 800 Van Buren - 1889 - Charles Voght; Jacob Hotz-builder; O.H. Carpenter-architect, N. R. listed 502 Brown - 1899 - William Adams, carpenter (tenant) 1909 - Charles Unash, cigar mkr., band director 508 Brown - 1882 - Carrie Lewis, widow John; teacher; remarries Frank Chapman, dentist; widowed again in 1920 & takes in SUI boarders 509 Brown - c.1895 - James Dvorsky (Anna), insurance and secy. of Commercial Club; Anna teaches school 510 Brown - 1938-40 514 Brown - 1920 - George Hornung (Josephine), carpenter, Hunzinger-Wagner Co. 519 Brown - 1906 - Albert Drews, Jr. (Emma), drugstore clerk 520 Brown - c.1905 - John Semrad (Barbara), janitor, SUI Armory 523 Brown - 1902 - Michael Jirava (Mary) 1907 - Joseph Dvorsky (Ella), retired 528 Brown - c.1887 - Barbara Kosderka (later Semrad) 529 Brown - 1893 - Bohumil Shimek (Anna), prof. of botany, SUI beginning 1899, N.R. listed 530 Brown - 1901 - Frank Sook (Anna), nightwatchman 718 Johnson- 1920 - Unknown owner-builder 719 Johnson- 1962 - Residence 810 Johnson- 1918 - Dr. Theodore L. Hazard 815 Johnson- 1918 - rental residential owned by Frank Sook, adjacent property owner 821 Johnson- 1956 - residence 825 Johnson- 1925 - rental residential owned by Henry Souchek (Gertrude); Roland Williams, asst. prof & head basketball coach in 1930

833 Johnson- 1923 - Robert S. Sook (Ann), carpenter; Ann-supervisor of urology, SUI General Hospital

### NATIONAL REGISTER OF HISTORIC PLACES

**Continuation Sheet** 

Section Number 8 Page 25
Brown Street Historic District  Name of Property  Johnson County, Iowa  County and State
834 Johnson- 1854 - "Prospect Hill," residence of Hugh Downey, attorney, banker, real estate dealer & member of first board of trustees of SUI; later John A. Pickering (Barbara), china & glass store.
900 Johnson- 1915 - Sylvester Critz (Louisa), tailor at The Rex Tailors; duplex by 1930.
603 Brown - 1910 - Julia McElroy, widow with boarders, 1st listing beg. 1917
609 Brown - 1921 - William Reha (Mary), laborer, Smith and Burger, general contractors
617 Brown - 1915 - Albert Drews (Emma), contractor
618 Brown - 1922 - Fred Racine (Ethel), Racine's Cigar Stores
619 Brown - 1914 - rental house initially; 1930 - Ralph and Clara House, prof. romance language
621 Brown - 1922 - George L. Boss (Rosa)-janitor, SUI; and after 1930, also Virgil H. Boss (Helen)- wholesale news dealer
629 Brown - 1922 - Frank Burger (Lula) - Smith & Burger, general contractors
632 Brown - 1912 - J.A. Pickering 1918 - Marcus Deaton (Claire)-dist. mgr. NW Mutual Life Insurance Co.
720 Dodge - 1930 - Blecha family 1935 - Alfred Blecha (Margeurite)-Blecha and Owen Transfer Co.
724 Dodge - 1929 - Mary Prizler (wid. Joseph) - no occupation
727 Dodge - 1923 - Theresa Blecha (wid. Frank)
802 Dodge - c.1875 - after 1899, Charles Hayek (Anna) - tinner
707 Brown - 1949 - unknown
713 Brown - 1910-12 - Ferdinand Goss, brickmaker - rental housing for students and SUI teachers; Goss was brickmaker nearby
714 Brown - 1922 - Will Hayek (Helen), City solicitor, lawyer
717 Brown - 1910-12 - Ferdinand Goss, brickmaker - rental housing - blue collar workers
721 Brown - 1910 - built by Ferdinand Goss; sold to Frank & Anna Neider, 1914; to Fred and Rose Neider, 1915; clerk at Slavata & Eppel

## NATIONAL REGISTER OF HISTORIC PLACES Continuation Sheet

Section Number	8	Page _	26	-	
Brown Street Histo Name of Pro				n Courity, Iowa unty and State	
726 Brown - 1890	- Building razed;	original resid	dence of Mid	chael Goss (Eve), brid	ck manufacturer
727 Brown - 1900	- Matthias Plevka	; beginning 1	1904 - Alber	t Soucek (Barbara), b	oricklayer
728 Brown - 1979	- Rental duplex				
722 Lucas - c.1865	buildir		for Gauloch	22), brickmaker & thir ner & Son Brick Manu	rd ward councilman; Ifacturers (brickyard in
727 Lucas - 1875 -	Albert Soucek ( Mann School si	•	·	site in 1930; house n k at that time	noved from Horace
801 Brown - 1963	- Residence				
811 Brown - 1922	- Fred J. Zinkula	, laborer			
815 Brown - c.192	5 - rental house t	y Ralph Sha	illa; then Jos	seph Shalla, laborer-p	painter
827 Brown - c.1916	6 - rental house o	owned by Ma	ry Shimon		
831 Brown - 1916	- Charles Picha;	1930-John L	emons, SU	I instructor, military	

### NATIONAL REGISTER OF HISTORIC PLACES Continuation Sheet

Section Number 9 Page 27

Brown Street Historic District
Name of Property

Johnson County, Iowa
County and State

#### Major Bibliographical References:

Atlas of Johnson County, Iowa. [Publisher Unknown] 1917.

Atlas of Johnson County, Iowa. Davenport, Iowa: The Huebinger Survey & Map Publishing Co., 1900.

Atlas of Johnson County, Iowa. Iowa City, Iowa: J.J. Novak, 1889.

Aurner, Charles Ray. Leading Events in Johnson County, Iowa History, Vol 1 & 2. Cedar Rapids: Western Historical Press, 1912.

Baxter, Elaine. Historic Structure Inventory, North Side Neighborhood Preservation Study. Iowa City, Iowa: University of Iowa. Institute of Urban and Regional Research, 1977.

The Census of lowa for the years 1856, 1873, 1875, 1880, 1885, 1885, 1887, 1889, 1895, 1905, 1915, and 1925 as printed by various State Printers.

Combination Atlas and Map of Johnson County, Iowa. Geneva, Illinois: Thompson & Everts, 1870.

Directories of Iowa City, Iowa.

Gerber, John C. A Pictorial History of the University of Iowa. Iowa City, Iowa: University of Iowa Press, 1988.

Gottfried, Herbert and Jennings, Jan. *American Vernacular Design, 1870 - 1940.* New York: Van Nostrand Reinhold Company, 1985.

History of Johnson County, Iowa. lowa City, Iowa, 1883.

lowa City and Her Business Men; lowa's Most Enterprising City. lowa City, lowa: Moler's Printery, [Date Unknown].

lowa City, lowa, a City of Homes. Iowa City, Iowa: Iowa City Commercial Club, 1914.

Insurance Maps of Iowa City, Iowa. (New York: The Sanborn Map Company; 1874, 1879, 1883, 1888, 1892, 1899, 1906, 1912, 1920, 1926, 1933, 1933-1970)

Johnson County History. lowa City, Iowa. Iowa Writers Project, Works Progress Administration, 1941.

Keyes, Margaret N. *Nineteenth Century Home Architecture in Iowa City.* Iowa City, Iowa: University of Iowa Press, 1966.

Lafore, Laurence Davis. American Classic. Iowa City, Iowa: State Historical Society of Iowa, 1975.

Mansheim, Gerald. Iowa City: An Illustrated History. Norfolk, Virginia: The Downing Company, 1989.

### NATIONAL REGISTER OF HISTORIC PLACES

**Continuation Sheet** 

**Section Number** Page **Brown Street Historic District** Johnson County, Iowa

County and State

Name of Property

- Perl, Larry. Calm and Secure on the Hill: A Retrospective of the University of Iowa. Iowa City, Iowa: University of Iowa Alumni Association, 1978.
- Persons, Stow. The University of lowa in the Twentieth Century: An Institutional History. lowa City, lowa: University of Iowa Press, 1990.
- Portrait and Biographical Record of Johnson, Poweshiek and Iowa Counties, Iowa. Chicago: Chapman Bros., 1893.
- The Report of Olmsted Brothers, Landscape Architects of Brookline, Massachusetts. (lowa City, lowa: University of Iowa, 1905.)
- Richardson, Jim. The University of Iowa. Louisville, Kentucky: Harmony House Publishers, 1989.
- Shambaugh, Benjamin F. lowa City: A Contribution to the Early History of Iowa. State Historical Society of lowa, 1893.
- Shambaugh, Benjamin F. The Old Stone Capitol Remembers. Iowa City, Iowa: State Historical Society of lowa, 1939.
- Sisson, John R. Johnson County, Iowa Map. [Publisher Unknown] 1859.
- Weber, Irving. Irving Weber's Iowa City Vol. 1, 2, 3, 4, 5, and 6. Iowa City, Iowa: Iowa City Lions Club, 1976, 1979, 1985, 1987, 1989 and 1990.

#### **Newspapers Articles**

Iowa City Press - Citizen Articles:

- "City's First Apartment Building Built in 1914." July 2, 1983.
- "Clinton Street Famous for Many Clothing Stores." July 26, 1980.
- "College Street Downtown: Much as it Was in 1894." July 3, 1982.
- "The Early History of Iowa City." February 10, 1916.
- "Early Newspapers." March 9, 1939.
- "Feed Mills Gave Way to More Modern Business." August 16, 1980.
- "lowa City Chronology." February 17, 1984.
- "lowa City, Founded 90 Years Ago, Shows Progressive Spirit in the Pioneer Days." September 30,
- "lowa City's Puzzling Growth Rate." March 21, 1981.
- "lowa City was Attractive to Railroads in 1854." May 5, 1984.
- "No College on College Street." October 11, 1980.
- "Obtaining the University." March 28, 1939.
- "Old Post Road." April 5, 1945.
- "Pioneer Grocers." December 4, 1940.

### NATIONAL REGISTER OF HISTORIC PLACES Continuation Sheet

Section Number 9 Page 29

**Brown Street Historic District** 

Johnson County, Iowa

Name of Property

County and State

"Ul Inspired Building Boom of 1927-29." July 16, 1983.

"War and Enrollment." May 25, 1939.

"Where did Students Live Before Dormitories?" November 2, 1985.

#### Iowa City Press Citizen Obituaries:

Thomas Caywood, August 23, 1947 Carrie (Mrs. Frank) Chapman, July 31, 1942 Forest Ensign, April 11, 1961 Arthur H. Ford, February 16, 1930 Robert Freeman, September 25, 1927 Winfield Grim, January 18, 1902 Joseph Holub, November 11, 1934 Anna Slezak Holub, March 26, 1963 George Hornung, March 15, 1955 Josephine Hornung, October 29, 1956 Mary Jirava, April 14, 1961 Ellen (Mrs. George) Katzenmeyer, January 22, 1947 George Kay, July 20, 1943 Frank Konvalinka, March 19, 1957 Paul Korab, February 25, 1945 George Koser, November 11, 1942 Tessie Leinbaugh Kozer, March 7, 1974 Joseph Koza, July 12, 1919 Ralph Otto, February 22, 1928 Mathias Plevka, January 12, 1904 Ida Sanders, March 5, 1900 Carl Seashore, October 26, 1949 John Semrad, February 10, 1938 Joseph Shalla, September 17, 1948 Cloyde Shellady, June 9, 1969 Joseph Slezak, January 9, 1912 Frank Titzell, October 20, 1936

"Let There Be a Town, Legislators Said and Presto, Iowa City Sprang Up Around `Old Capitol' Like Magic." Davenport Times, December 22, 1927.

"Semi-Centennial Edition." Iowa City Republican, October 20, 1890.

#### **Articles, Pamphlets and Reports**

Waid Tuttle, January 3, 1969

Brandt, Isaac. "When Iowa's Capital was Moved." Annals of Iowa, Vol. 33, No. 6 (October, 1956).

### NATIONAL REGISTER OF HISTORIC PLACES

**Continuation Sheet** 

Section Number	9	Page30	
Brown Street Histor	ic District	Johnson County, lowa	
Name of Prope	ortv	County and State	

- Ellis, Edwin Charles. "Certain Stylistic Trends in Architecture in Iowa City." Unpublished M.A. Thesis, University of Iowa, 1947.
- Jacobsen, James I. "North Side Neighborhood, Iowa City, Iowa." Iowa City, Iowa: Iowa State Historical Department, Division of Historic Preservation, 1981.
- Magnuson, Linda W. "Sheets and Company: An Iowa City Builder/ Architect Firm, 1870-1906." Unpublished M.A. Thesis, University of Iowa, 1980.
- Petersen, William John. "lowa City Then and Now." The Palimpsest, Vol. 48, No. 2 (February, 1967).
- Rogers, Earl M., "A Bibliography of the History of the University of Iowa, 1847 1978." Preliminary Edition, University of Iowa Libraries, 1979.
- Schroder, Alan M. "Former Homes of the State Historical Society, 1857-1960." *The Palimpsest*, Vol. 63, No. 3 (May/June, 1982), 83-85.
- "State University of Iowa Building Situation. (Iowa City, Iowa: University of Iowa, 1923.)
- Thornton, Harrison John. "Locating the State University of Iowa." *Iowa Journal of History*, Vol. 47, No. 1 (January, 1949), 60-62.
- The University of Iowa Fact Book. (Iowa City, Iowa: Office of University Relations, 1979; updated November, 1987).

### NATIONAL REGISTER OF HISTORIC PLACES Continuation Sheet

Section Number _	10	Page _	31	
Brown Street Historic District		Johnson County, Iowa		•
Name of Proper	tv		County and State	

#### **Verbal Boundary Description:**

An area containing the northern half of Blocks 11, 12, 32, 33, 52 and 53, Original Town, lowa City, lowa as shown on a plat recorded in the Johnson County Recorder's Office in Book 1, Page 116 (hereinafter said plat is referred to as "Original Town").

Block Outlots 13, Outlot 16, Outlot 17 and Outlot 18, all lots fronting Brown Street and Linn Street on Outlot 19 of said Original Town. Said area also containing all lots except Lot 4 of the north half of Block 73, Original Town. Said area also containing Lots 1 through 14 Bella Vista Place.

Said area also to contain the east half of Outlot 14 and the east 10 feet of the south 170 feet of the west half of Outlot 14, Original Town. Also including the south 100 feet by 160 feet of the west half of Outlot 14, Original Town.

Said area also to contain the south half of Outlot 15, except: Commencing 100 feet north of the southeast corner of Outlot 15, in Iowa City, Iowa according to the recorded plat thereof, on the west side of Dodge Street; thence west 60 feet; thence north 70 feet; thence east 60 feet to the west side of Dodge Street; thence south 70 feet to the place of beginning, Original Town, Iowa City, Iowa.

Also including: The west 170 feet by 170 feet of Outlot 15 in Iowa City, Iowa, according to the recorded plat thereof; also commencing at a point on the south line of Section 3, Township 79 North, Range 6 West of the 5th P.M., which point is 150 feet west of the northeast corner of said Outlot 15 in Iowa City, Iowa, thence west 181 feet to a point 11 feet west of the northwest corner of said Outlot 15, thence north 109 feet, thence northeasterly to a point 122.5 feet north of the point of beginning, thence south 122.5 feet to the point of beginning, being a part of Lot 25 in the subdivision of the southeast quarter of Section 3, Township 79 North, Range 6 West of the 5th P.M., according to the plat thereof recorded in Plat Book 1, Page 1, Plat Records of Johnson County, Iowa.

Also including: The following portion of Lot 25 of the subdivision of the southeast quarter of Section 3, Township 79 North, Range 6 West of the 5th P.M. Commencing at a point 11 feet west of the east line of Johnson Street of the Original Town of Iowa City, Iowa, thence north parallel with Johnson Street 109 feet, thence west 248 feet to a point on the west line of Lot 25, thence south 109 feet, thence east along the south line of said Lot 25, 248 feet to point of beginning.

#### **Boundary Justification:**

The southern boundary selected for the Brown Street Historic District is inclusive of the properties facing Brown Street and the intersecting streets (Linn, Gilbert, Van Buren, Johnson, Dodge and Lucas) to one-half block south of Brown Street to the alley. The irregular northern boundary includes all properties visually and historically related to Brown Street which were developed during the period of significance. In addition, the northern boundary along the two through streets in the district - Gilbert and Dodge streets - was based on the integrity of surviving buildings and the presence of moved houses. The fact that Brown Street is paved in brick strengthens the linear nature of these boundaries.

### NATIONAL REGISTER OF HISTORIC PLACES Continuation Sheet

Section Number	10	Page32		
Brown Street Histori	ic District	John	nson County, lowa	
Name of Prope	rtv		County and State	

The western boundary recognizes the pattern of early residential development which saw houses constructed facing Dubuque Street, now a busy arterial street. As a result, the boundary begins at the rear property lines of properties oriented toward Dubuque Street. The eastern boundary was selected for two reasons: first, the historical significance of the former brickyard site now used as Happy Hollow Park and second, the desire to include intact portions of Brown Street extending to but not including Oakland Cemetery (east of Governor Street outside of the Brown Street Historic District). The eastern terminus of the district at Governor Street is reinforced by the fact that this is the first intersecting street not paved in brick east of Dubuque Street.