# 10-300 (Rev. 10-74) UNITED STATES DEPARTMENT OF THE INTERIOR SHEEPHO6666696 KORNESUSEENN

NATIONAL PARK SERVICE

### **NATIONAL REGISTER OF HISTORIC PLACES INVENTORY -- NOMINATION FORM**

RECEIVED APR 12 1978 DATE ENTERED SEP 1 8 1978

### SEE INSTRUCTIONS IN HOW TO COMPLETE NATIONAL REGISTER FORMS **TYPE ALL ENTRIES -- COMPLETE APPLICABLE SECTIONS**

# NAME

HISTORIC Pawtucket Congregat	ional Church		
AND/OR COMMON			
LOCATION		· · · · · · · · · · · · · · · · · · ·	
STREET & NUMBER 40 and 56 Walcot	t Street		
CITY, TOWN Pawtucket	VICINITY OF 1 HON	congressional distr Fernand J. St	Germain
state Rhode Island	CODE 44	county Providence	CODE 007
CLASSIFICATION		,	
CATEGORYOWNERSHIPDISTRICTPUBLICBUILDING(S)X_PRIVATESTRUCTUREBOTHSITEPUBLIC ACQUISITIONOBJECTIN PROCESSBEING CONSIDERED	STATUS & OCCUPIED UNOCCUPIED WORK IN PROGRESS N ACCESSIBLE X_YES: RESTRICTED NO	PRES AGRICULTURE COMMERCIAL EDUCATIONAL ENTERTAINMENT GOVERNMENT INDUSTRIAL MILITARY	ENT USE MUSEUM PARK PRIVATE RESIDENT SCIENTIFIC TRANSPORTATION OTHER:
NAME Pawtucket Congregati	onal Church		$\checkmark$
STREET & NUMBER 40 Walcott Stre	et		
CITY, TOWN Pawtucket	VICINITY OF	STATE	node Island
LOCATION OF LEGAL DESC	RIPTION		<u> </u>
courthouse, REGISTRY OF DEEDS, ETC. Pawtucket (	City Hall		
STREET & NUMBER 167 ROOSEVELT A	lvenue		
CITY. TOWN Pawtucket		state Rł	node Island

TITLE		t Pr -		stand - Sta	lewide Histori	ic Preservation
DATE	1978				FEDERAL X_STATE	COUNTY LOCAL
	ITORY FOR Y RECORDS	Rhode	Island	Historical	Preservation	Commission
CITY, T	own P	rovider	nce	in the second		state Rhode Islar

•



CONDITION		CHECK ONE	CHECK ONE		
EXCELLENT <u>X</u> GOOD FAIR	DETERIORATED RUINS UNEXPOSED	UNALTERED XALTERED	<u>X</u> ORIGINAL SITE MOVED DATE		

#### DESCRIBE THE PRESENT AND ORIGINAL (IF KNOWN) PHYSICAL APPEARANCE

Built in 1867-1868 and designed by Boston architect John Stevens, Pawtucket Congregational Church is a vibrant example of Romanesque and Italianate architectural elements combined in a bold and rather Baroque whole. The church has long been a landmark in Pawtucket, where it is sited commandingly on the flank of a hill facing westward across the Blackstone River to the historic Slater and Wilkinson Mills1 (Photo 2) and beyond to Pawtucket's present heavily "renewed" downtown. East of the church, ascending the hill, is the city's well-heeled, primarily late-nineteenth-century residential neighborhood known as Quality Hill, for which the Church serves as a focal entry point.

The church is a broadly proportioned, gable-roofed, frame building, five-bays deep and three bays wide, with a projecting two-story narthex and heavy foretower on the west and a narrow, two-story gable-roofed service area on the east (Photo 1). It is set on a foundation of ashlar, with cut fieldstone infill, which varies in height from a full story on the north flank to only three feet on the south, due to the slope of the hillside. A small, frame connecting unit and a large brick Federal Revival parish house were added to the east end of the Church in 1936, following designs of Monahan and Meikle, a Pawtucket-based architectural firm. These additions were carefully designed -- the hyphen was clearly intended as a stylistic transition between the old and new sections, with its drip cornice continuing that of the main building and its semi-circular modified fanlight above the entrance echoing Federal details of the parish house -- but it is the architectural distinction of the original section which commends the church for nomination to the National Register.

The church is visually dominant in the Pawtucket city-scape, not only by virtue of its physical siting but also, and especially, because of architect John Stevens' extraordinarily successful combination of bold, heavy massing with a lively mixture of large-scale applied ornament -- label mouldings over doors and windows, corbel tables and running courses of massive flat drips, and a variety of wiry brackets. The four-story foretower, in particular, with its horizontal matched-boarded buttressed corners and cornices, is a hefty blunt visual form, despite the careful graduation in scale of apertures and ornament of the tower as it rises and the angled and graceful consoles of its open belfry. Old photographs (c. 1880)

<sup>1</sup>Both mills have already been entered on the National Register.

See continuation sheet 1

-: 1

Form No. 10-300a (Rev. 10-74)

> UNITED STATES DEPARTMENT OF THE INTERIOR NATIONAL PARK SERVICE

### NATIONAL REGISTER OF HISTORIC PLACES INVENTORY -- NOMINATION FORM

#### CONTINUATION SHEET 1 ITEM NUMBER 7 PAGE 2

showing the original tapering spire (damaged by the hurricane of 1938 and subsequently replaced by a small ogee-curved copper cap) reveal that the tower has always appeared somewhat squat and thickset in proportion to the rest of the church. The ogee-curved roofline of the narthex, swelling out on each side of the tower, adds to the qualities of width and weight.

The sense of heaviness is further increased by the use of buttresslike forms to define the five bays on each flank of the church. These buttresses reflect the architect's conscious attempt to translate into the nineteenth century wooden building tradition Romanesque originals of stone. There is a lively visual tension between wood which is obviously wood, in the rhythm of the narrow clapboarding of the facades of tower and nave, and wood which is used to imitate more solid stone in the buttresses and corbel tables.


The vocabulary of ornament used to define and enliven the various sections of the church displays a similar tension between materials and use. Label mouldings with chiseled spring blocks over doors and windows and the corbel tables on all four sides of the nave have the three dimensional quality and structural characteristics of carved In contrast, the wiry brackets which trim the eaves in several stone. variations (paired and in a running course) and the simple elongated corbels or "drips" which seem to "frost" the entire church indicate the carpenter's materials and skills. The heavy flatness of the applied "drip" courses creates an effective foil for the brackets, which are cut back with such a spring that they seem to resemble snakes arching back their heads. All of the applied moulding is welldefined and thick enough to throw patterns of shadow across the flatter facades of tower and auditorium in the romantic fashion recommended by Downing, Wheeler, and other mid-nineteenth century architectural theorists.

Within, the church follows a plan fairly standard in many aspects but unique in others (see sketch plan). Several remodellings -a major one in 1915 and a relatively minor one in 1968 -- have effected subtle but significant changes; the present style of the interior is essentially of a restrained Federal Revival type. Federal Revival elements were cleverly applied to the original features of the church, once the mid-nineteenth century ornament had been removed, cut off,

See continuation sheet 2

.

## NATIONAL REGISTER OF HISTORIC PLACES INVENTORY -- NOMINATION FORM



<b>CONTINUATION SHEET</b>	2	ITEM NUMBER	7	PAGE	3	
---------------------------	---	-------------	---	------	---	--

or painted over. Lost to twentieth century restraint were such lively features as corbeled tables on the gallery faces, heavy turned balusters and ball finials on the staircases, and the elaborate, ornately stencilled painting of the auditorium ceiling. Despite these changes, the interior of the church retains a strong nineteenth century flavor.

The entrance of the church opens into a broad narthex from which flanking staircases rise to the auditorium (Photo 3). These stairs have been widened, most likely to accommodate the additional space taken up by a one-story interior entry shelter added during remodelling in 1915; the rails and newels of the original stairs were re-used, but crisply turned Federal Revival balusters were inserted. The much heavier balustrade fronting the passage at the auditorium level is the original and provides an instructive contrast. From the passage, at either side, open, Federal Revival staircases give access to the galleries and choir loft. Below the passage, at entry level, stairs descend to what was originally used as a single large lecture room which has subsequently been taken over by Chapel, Sunday School, and kitchen functions.

The rear wall of the auditorium curves slightly as do the present pews of heavy dark wood (installed in 1915 along with new narrow hardwood flooring). Old photographs indicate that this curving arrangement is original, even though the pews themselves are not. A main aisle and two side aisles beneath the galleries lead toward the pulpit (Photo 4 ).

The pulpit area suffered the greatest changes in the church. Originally, an open, incomplete triple-arch motif with heavy pendent bosses rose behind an elaborate wooden pulpit, serving both to ornament the rear wall and to display the handsome organ pipe casings recessed therein (Photo 4 ). In 1915, the triple arch and two flanking applied motifs were removed entirely and a wide square opening with two curved Federal Revival corner volutes (reminiscent of Asher

Benjamin details) was installed. This, at least, still allowed the handsome organ pipe casings to be seen. Remodelling in 1968 has returned the wall treatment to a full triple arch but the pipe casings are now covered with drapery (Photo 5).

One of the unique aspects of the auditorium is the fact that the galleries have stairs at the pulpit end which curve gracefully down

See continuation sheet 3

### NATIONAL PARK SERVICE

### NATIONAL REGISTER OF HISTORIC PLACES INVENTORY -- NOMINATION FORM



CONTINUATION SHEET 3	ITEM NUMBER 7	PAGE	4
----------------------	---------------	------	---

on either side of the pulpit area (Photos 5 and 6 ). Unfortunately, in the 1915 remodelling, the heavy Victorian ball finials, which terminated the octagonal newel posts and put a visual stop to the curve of the stairs, were sawn off. Interestingly, the pulpit built during the 1960s remodelling adapted and combined the curved solid panelled gallery rail and newel posts in its form. The original pulpit had been removed during the 1915 changes.

At the opposite end of the auditorium is the choir loft. Originally open with stairs enclosed in curved corner quadrants, the loft arcades have long since been filled in (presumably to decrease drafts) and the stairs have been opened and fitted with Federal Revival balustrades. The auditorium is lighted by full-height, round-arched windows, five on each side, once probably filled with translucent, faintly colored Belgian glass, but now filled with good twentieth century stained glass memorials.

**UNITED STATES DEPARTMENT OF THE INTERIOR** NATIONAL PARK SERVICE

## NATIONAL REGISTER OF HISTORIC PLACES **INVENTORY -- NOMINATION FORM**

4

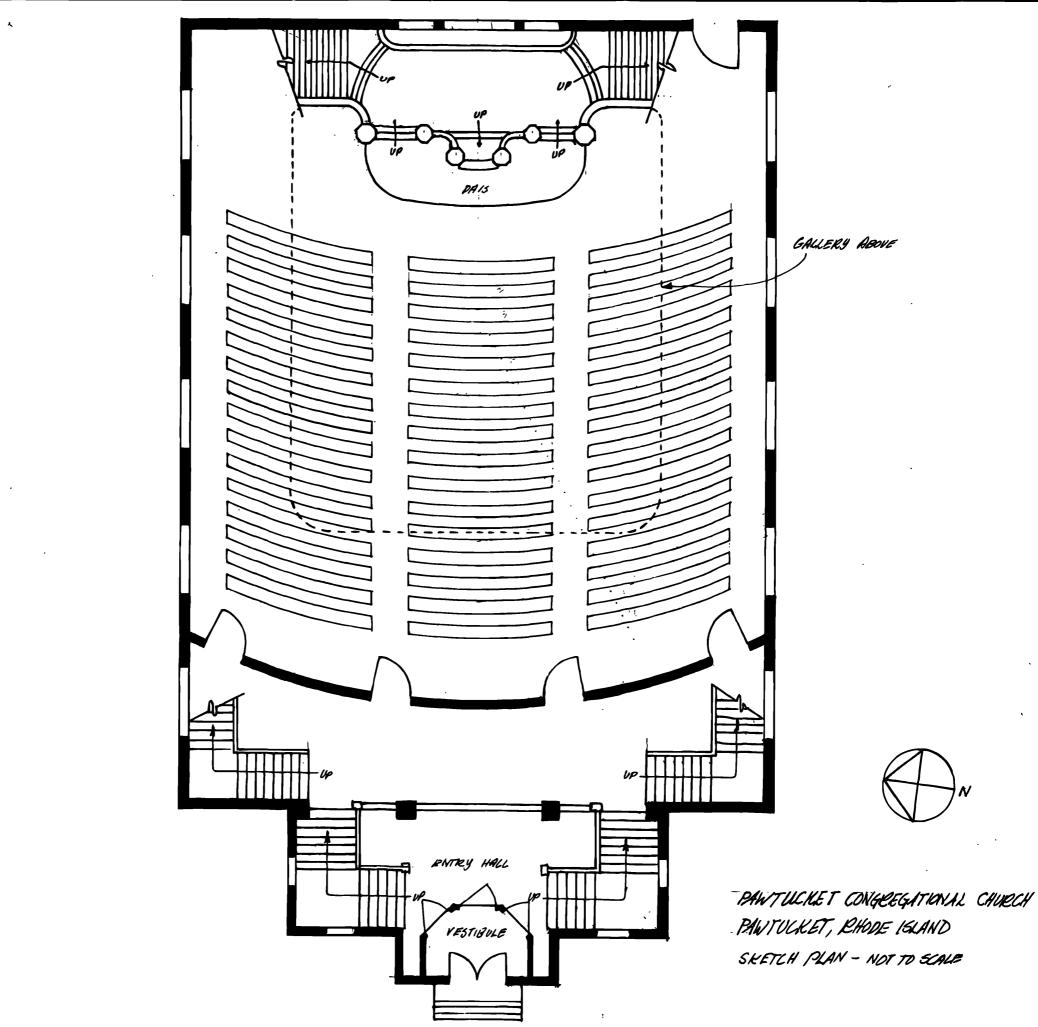


**CONTINUATION SHEET** 

**ITEM NUMBER** 

PAGE 4

7



1

5

# 8 SIGNIFICANCE

PERIOD	AF	REAS OF SIGNIFICANCE CH	IECK AND JUSTIFY BELOW	
PREHISTORIC	ARCHEULUGY-PREHISTORIC	COMMUNITY PLANNING	LANDSCAPE ARCHITECTURE	RELIGION .
1400-1499	ARCHEOLOGY-HISTORIC	CONSERVATION	LAW	
1500-1599	AGRICULTURE	ECONOMICS	LITERATURE	SCULPTURE
1600-1699 <sup>`</sup>	XARCHITECTURE	EDUCATION	MILITARY	SOCIAL/HUMANITARIAN
1700-1799	ART	ENGINEERING	MUSIC	THEATER
<b>X1800-1899</b>	COMMERCE	EXPLORATION/SETTLEMENT	PHILOSOPHY	_TRANSPORTATION
1900-	COMMUNICATIONS	_INDUSTRY	POLITICS/GOVERNMENT	OTHER (SPECIFY)
•		_INVENTION		
· · · · ·			·	· · ·

STATEMENT OF SIGNIFICANCE

**SPECIFIC DATES** 1867 -1868

Despite interior and exterior twentieth century alterations, Pawtucket Congregational Church is unquestionably worthy of preservation and of nomination to the National Register as an architectural landmark of statewide importance. It is, perhaps, the outstanding church in the Romanesque-Italianate style still standing in Rhode Island. The history of the church body and that of the church building, which parallel the development of Pawtucket, are also of some local historical interest.

BUILDER/ARCHITECT

The church was designed by John Stevens (1824-?) an architect whose office was in Boston but whose practice included much of New England. His known buildings, primarily churches and such public structures as schools and town halls, were erected in Maine, Massachusetts, Vermont, and Rhode Island, the majority of them being in Maine and Massachusetts. Stevens' earliest known work was the Punchard Free School in Andover, Massachusetts, designed in the Italianate style in 1855-1856. By the late 1850's Stevens' buildings combined Italianate and Romanesque elements in a highly plastic and distinctive personal style, which Pawtucket Congregational Church embodies. Stevens designed at least four other Congregational Churches in the 1860's which are practically identical in form and detail to the Pawtucket Church.<sup>1</sup> Many of Stevens' subsequent buildings, particularly churches, share the same vocabulary of details as these churches, but vary in the composition of forms.

Pawtucket Congregational Church is the only Rhode Island building positively attributed to Stevens. Although, considering its altered interior and missing spire, the church is not the best preserved of Stevens extant work, its combination of Romanesque and Italianate

<sup>1</sup>The four are: South Congregational Church, Andover, Massachusetts (1860-1861), First Parish Congregational Church, Saco, Maine (1860-1863), Third Congregational Church, Biddeford, Maine (1863-1865), and Trinitarian Congregational Church, North Andover, Massachusetts(1865-1867). All are still standing, although the Third Congregational Church has been converted into a library.


See continuation sheet 5

John Stevens

## 9 MAJOR BIBLIOGRAPHICAL REFERENCES


	ristian Service 1			
Church. E. L.	Freeman Company,	Providence, Rh	ode Island, 192	9.
Johnson, Mrs. J	John E. Interview	w with Mrs. Joh	nson, February,	1978.
•			See continuati	on sheet
<b>10GEOGRAPH</b>	ICAL DATA			
	TED PROPERTY <u>less than</u>	one		(
UTM REFERENCES	<b>A</b> .			
A 1, 9 3 0, 2 ZONE EASTIN	2 31610 416 318 59 G NORTHING			
VERBAL BOUNDA	RY DESCRIPTION			
	arch: Plat 22A, I rish house: Plat		and 84	٩
			·	
LIST ALL STA	ATES AND COUNTIES FOR PRO	PERTIES OVERLAPPING	STATE OR COUNTY BOUND	ARIES
STATE	CODE	COUNTY	· .	CODE
STATE	CODE	COUNTY		CODE
<b>11</b> FORM PREP	ARED BY			·
NAME/TITLE Tudith Sulliva	n and Ancelin Lyn	ch Grants and	National Regie	tor
ORGANIZATION	II and Ancerrit Lyn			ordinators
	listorical Preserv	ration Commissi	on February,	1978
STREET & NUMBER	maat		TELEPHONE 401-277-2678	_
150 Benefit St CITY OR TOWN			401-277-2078 STATE	
Providence		Rhode	Island	
<b>12</b> STATE HIST	ORIC PRESERVAT	ION OFFICER (	ERTIFICATION	
	THE EVALUATED SIGNIFICANC			
NATION		STATE X	LOCAL	
hereby nominate this pr criteria and procedures s	Historic Preservation Officer for roperty for inclusion in the National set forth by the National Park Se	chal Register and certify th	nat it has been evaluated acc	
FEDERAL REPRESENTA	TIVE SIGNATURE INA. A.	V 11 \\\\ AO.	$\sim$	

#### State Historic Preservation Officer DATE March 31, 1978 TITLE



### NATIONAL REGISTER OF HISTORIC PLACES INVENTORY -- NOMINATION FORM

NATIONAL PARK SERVICE



### CONTINUATION SHEET 45 ITEM NUMBER 8 PAGE 2

elements gives it an appearance of unusual power and makes it truly representative of Stevens' finest work.

For its first hundred years, until 1792, the Community which eventually became Pawtucket had no church of its own. Pawtucket east of the falls at that time was part of Rehoboth, Massachusetts, and land lying west of the falls was under the jurisdiction of Rhode Island. Until the erection of Pawtucket's First Baptist Church in 1792, residents attended church services in Providence, Rehoboth, and Smithfield. In 1812, Seekonk (or eastem Pawtucket) was set off from Rehoboth and, in 1828, Pawtucket, Massachusetts was set off from Seekonk. That same year the Pawtucket Congregational Society was formed, purchased a lot, and erected their first building, on the site of the present structure. Designed by noted Rhode Island master builder and Pawtucket resident Clark Sayles, the church stood until destroyed by fire in 1864.

The church Stevens designed to replace this building housed a congregation expanded in numbers but not in ethnic diversity. Most of the congregation were still native born, despite the fact that Pawtucket had experienced a tremendous increase in population (mostly of Irish immigrant laborers) between 1828 and 1862, when Pawtucket, Massachusetts, and Pawtucket, Rhode Island were at last joined into one Rhode Island town. That the congregation maintained into the twentieth century its primarily native-born composition is evidenced not only by membership rosters but also by the fact that alterations made to the church in 1915 were funded almost totally by the prosperous Yankee Darius L. Goff, head of D. Goff and Sons, manufacturers of braid and mohair plush.

The visual importance of Pawtucket Congregational Church, commandingly sited from the first, has recently been underscored by urban renewal clearance projects and the construction in the late 1960's of Interstate Route 95, from which the boldly articulated church is highly visible. The church is, thus, today one of Pawtucket's outstanding visual landmarks, outstanding in impact as well as in architectural quality. Form No. 10-300a (Hev. 10-74)

> UNITED STATES DEPARTMENT OF THE INTERIOR NATIONAL PARK SERVICE

## NATIONAL REGISTER OF HISTORIC PLACES INVENTORY -- NOMINATION FORM

0	R	NPS	USE	ONLY	-
-					

RECEIVED AND DESCRIPTION

DATE ENTERED

9

ייי יי<u>י</u>

CONTINUATION SHEET 6

ITEM NUMBER

page 2

Grieve, Robert. <u>An Illustrated History of Pawtucket, Central Falls</u> and Vicinity... Pawtucket Gazette and Chronicle, Pawtucket, Rhode Island, 1897.

Roper, Steven J. Unpublished research on architect John Stevens.