

National Register of Historic Places Registration Form



This form is for use in nominating or requesting determinations for individual properties and districts. See instructions in *How to Complete the National Register of Historic Places Registration Form* (National Register Bulletin 16A). Complete each item by marking "x" in the appropriate box or by entering the information requested. If any item does not apply to the property being documented, enter "N/A" for "not applicable." For functions, architectural classification, materials, and areas of significance, enter only categories and subcategories from the instructions. Place additional entries and narrative items on continuation sheets (NPS Form 10-900a). Use a typewriter, word processor, or computer, to complete all items.

1. Name of Property
Historic name Coder - Coleman House
Other names/site number
2. Location
street & number 904 Highland Avenue not for publication
city or town Bremerton, vicinity
State Washington code WA county Kitsap code 35 zip code 98337
3. State/Federal Agency Certification
As the designated authority under the National Historic Preservation Act of 1986, as amended, I hereby certify that this X nomination request for determination of eligibility meets the documentation standards for registering properties in the National Register of Historic Places and meets the procedural and professional requirements set forth in 36 CFR Part 60. In my opinion, the property X meets does not meet the National Register criteria. I recommend that this property be considered significant nationally statewide X locally. (See continuation sheet for additional comments.)
Signature of certifying official/Title Date
State or Federal agency and bureau
4. National Park Service Certification
I, hereby certify that this property is: See continuation sheet determined not eligible for the determined not eligible for the
National Register. removed from the National Register other (explain:)

Coder-Coleman House		Kitsap County , WA	Page 2 of 4
5. Classification			
Ownership of Property (Check as many boxes as apply) x private public-local public-State	Category of Property (Check only one box x building(s) district site		ources within Property ously listed resources in the count.) Non-Contributing buildings sites
public-Federal	structure	****	structures
<u> </u>	object		objects
		2	Total
Name of related multiple property lis (Enter "N/A" if property is not part of a m		Number of contribution listed in the Nation	uting resources previously al Register
N/A		None	
6. Functions or Use			
Historic Functions (Enter categories from instructions)		Current Functions (Enter categories from	instructions)
Domestic / Single Dwelling		Domestic / Singl	e Dwelling
	,		
	, a		
	4		
			A A A A A A A A A A A A A A A A A A A
7. Description			
Architectural Classification (Enter categories from instructions)		Materials (Enter categories from	instructions)
Late 19th & Early 20th Century	American	foundationCond	crete
Movements: Craftsman		walls Wood	
		roof Asphalt	
		other	

Narrative Description
(Describe the historic and current condition of the property) SEE CONTINUATION SHEET

Code	er-Coleman House	Kitsap County , WA	Page 3 of 4
8. Stat	tement of Significance		
	cable National Register Criteria 'x" in one or more boxes for the criteria qualifying the	Areas of Significance	
property	/	(Enter categories from instruct	tions)
or Natio	onal Register listing.)	Architecture	
Α	Property is associated with events that have		
	made a significant contribution to the broad patterns		
	of our history.		
В	Property is associated with the lives of persons		
	significant in our past.		
^	December and a state of the distinction of an activities		
<u>x</u> C	Property embodies the distinctive characteristics of a type, period, or method of construction or		
	represents the work of a master, or possesses high	Period of Significance	
	artistic values, or represents a significant	1916	
	and distinguishable entity whose components lack individual distinction.		
D	Property has yielded, or is likely to yield,		
	information important in prehistory or history.		
	a Considerations	Significant Dates	
wark	x" in all the boxes that apply.)	1916	AN
roper	ty is:		
A	owed by a religious institution or used for		
^	religious purposes.		
	.	Significant Person	
В	removed from its original location.	(Complete if Criterion B is mar	rked above)
С	a birthplace or grave.		
		Cultural Affiliation	
D	a cemetery.		
_	a reconstructed building object or structure		
_ E	a reconstructed building, object, or structure.		
F	a commemorative property.		
		Architect/Builder	
G	less than 50 years old or achieving significance	Coder, Frank (builder)	
	within the past 50 years.		
larrat	ive Statement of Significance		AND THE RESIDENCE OF THE PROPERTY OF THE PROPE
	n the significance of the property.) SEE CONTINUA	TION SHEET	
	or Bibliographical References		Water to the second sec
	graphy		
	e books, articles, and other sources used in preparing this form	o.) SEE CONTINUATION SHEET	
	((Alpo)	Duine and a setting of additi	innal data.
revio	ous documentation on file (NPS):	Primary location of addit	
	preliminary determination of individual listing	State Historic Pres	
	(36 CFR 67) has been requested previously listed in the National Register	Other State agency Federal agency	1
	previously determined eligible by the National	Local government	
	Register	University	
	designated a National Historic Landmark	X Other	
	#	Name of repository: F	
	recorded by Historic American Engineering	Kitsap County: A Histo	
	Record#	Kitsap County Historic	
		Bremerton & P.S.N.Y., F	reai Perry

10. Geographica	Data			
Acreage of Prope	rty Less than 1 acre			
UTM References	M References on a continuation sheet.)			
(Flace additional OT	w References on a continuation sneet.)			
1 10 5	28 238 52 68 541	3		
Zone Eas	ting Northing	Zone Easti	ng	Northing
2		4		
Zone Eas	ting Northing	Zone Easti	ng	Northing
Verbal Boundary	Description			
The boundaries of the	property include lots 7 and 8, and 7.25' of lot 6 of	Block 3 of Coders Add	tion to Bremerton, W	/ashington.
The property is bound Boundary Justific	ded on the west by Highland Avenue and on the so	ıth by 9 [™] Street.		
	rty encompasses the entire urban tax lot that is occ	upied by the Coder-Col	eman House.	
11. Form Prepare				
name/title	Wendy Priest / Owner	-		
organization		date	4/21/2008	
street & number	904 Highland Ave.	telephone	360-373 - 27	764
	D	347.4		98337
city or town	Bremerton	state WA	zip code	70001
city or town	Bremerton	state <u>vv A</u>	zip code _	
		state WA	zip code _	<u> </u>
Additional Docun		state WA	zip code _	70307
Additional Docum Submit the following it	nentation ems with the completed form:	stateVA	zip code _	20307
Additional Docum Submit the following it	nentation ems with the completed form:	stateWA	zip code _	70307
Additional Docum Submit the following it Continuation She	nentation ems with the completed form:	stateVA	zip code _	70307
Additional Docum Submit the following it Continuation She	nentation ems with the completed form:		zip code _	20307
Additional Docum Submit the following if Continuation She Maps A USGS n An assess	nentation ems with the completed form: ets nap (7.5 or 15 minute series) indicating the lors plat map	property's location.		
Additional Docum Submit the following if Continuation She Maps A USGS n An assess	nentation ems with the completed form: ets nap (7.5 or 15 minute series) indicating the	property's location.		
Additional Docum Submit the following if Continuation She Maps A USGS n An assess	nentation ems with the completed form: ets nap (7.5 or 15 minute series) indicating the lors plat map	property's location.		
Additional Docum Submit the following it Continuation She Maps A USGS n An assess A Sketch	nentation ems with the completed form: ets nap (7.5 or 15 minute series) indicating the lors plat map	property's location.		
Additional Docum Submit the following it Continuation She Maps A USGS n An assess A Sketch	nentation ems with the completed form: ets nap (7.5 or 15 minute series) indicating the lors plat map map for historic districts and properties having	oroperty's location. ng large acreage o		
Continuation She Maps A USGS n An assess A Sketch Photographs	nentation ems with the completed form: ets nap (7.5 or 15 minute series) indicating the lors plat map	oroperty's location. ng large acreage o		
Additional Docum Submit the following it Continuation She Maps A USGS n An assess A Sketch Photographs Represent	nentation ems with the completed form: ets nap (7.5 or 15 minute series) indicating the lors plat map map for historic districts and properties having	oroperty's location. ng large acreage o		
Additional Docum Submit the following it Continuation She Maps A USGS n An assess A Sketch Photographs Represent	nentation ems with the completed form: ets nap (7.5 or 15 minute series) indicating the lors plat map map for historic districts and properties having the lors and properties having the lors are properties in the lors are properties	oroperty's location. ng large acreage o		
Additional Docum Submit the following it Continuation She Maps A USGS n An assess A Sketch Photographs Represent	nentation ems with the completed form: ets nap (7.5 or 15 minute series) indicating the lors plat map map for historic districts and properties having	oroperty's location. ng large acreage o		
Additional Docum Submit the following it Continuation She Maps A USGS n An assess A Sketch Photographs Represent Additional items (Check with the SHPC)	nentation ems with the completed form: ets nap (7.5 or 15 minute series) indicating the lors plat map map for historic districts and properties having the lors and properties having the lors are properties in the lors are properties	property's location. ng large acreage of property.		
Additional Docum Submit the following it Continuation She Maps A USGS n An assess A Sketch Photographs Represent Additional items (Check with the SHPC)	nentation ems with the completed form: ets nap (7.5 or 15 minute series) indicating the lors plat map map for historic districts and properties having ative black and white photographs of the core of the photographs of the core of the core of the series.)	property's location. ng large acreage of property.		
Additional Docum Submit the following it Continuation She Maps A USGS n An assess A Sketch Photographs Represent Additional items (Check with the SHPC) Property Owner name St	nentation ems with the completed form: ets nap (7.5 or 15 minute series) indicating the lors plat map map for historic districts and properties having ative black and white photographs of the cor FPO for any additional items.) (Complete this item at the request of the SHPO or eve & Wendy Priest	property's location. Inglarge acreage of property.	numerous resou	
Additional Docum Submit the following it Continuation She Maps A USGS in An assess A Sketch Photographs Represent Additional items (Check with the SHPC) Property Owner name St street & number	nentation ems with the completed form: ets nap (7.5 or 15 minute series) indicating the lors plat map map for historic districts and properties having ative black and white photographs of the core of the photographs of the core of the core of the series.)	property's location. Inglarge acreage of property. FPO.)	numerous resour	

National Register of Historic Places Continuation Sheet -

CODER - COLEMAN HOUSE KITSAP COUNTY, WASHINGTON

Section number	 Page 1 of 3		

NARRATIVE DESCRIPTION

Constructed circa 1916, the Coder-Coleman House is an intact example of a Craftsman style Bungalow. The home is located in Coders Addition near the core of downtown Bremerton, Washington. Measuring 67 ¼ feet wide by 110 feet deep and identified as tax parcel number 3737-003-006-0002, it includes Lots 7, 8 and the south 7.25 feet of Lot 6. The house fronts Highland Avenue, faces west and lies on the southeast corner of Highland Avenue and 9th Street. The lot is sloped to the east and is raised above the street level and the rear alley by an original concrete retaining wall. A one-car garage built with the house sits on the northeast corner of the lot and is accessed from the back alley. The home is 1-story with a ¼ basement. Perched above the main thoroughfare of Washington Avenue, the backyard affords views to the Port Washington Narrows and the Manette Bridge as well as east Bremerton and beyond.

Landscaping on site consists of a large Maple tree in the southwest corner of the front yard (original to the house as can be seen in Exhibits A-1&1), foundation plantings and a large Japanese Magnolia (Magnolia x Soulangiana) tree off the northwest corner of the porch. The front yard of the lot is enclosed by a chain link fence encompassed by a Japanese Spindle (Euonymus japonics) hedge. The south side and back of the lot is enclosed with a wood fence. The home retains a high level of architectural integrity inside and outside, and retains a strong sense of the Arts & Crafts design philosophy.

Exterior

Resting on a cement foundation, the Coder-Coleman House has a double facing-gabled roof cover with three-tab asphalt shingles. True to the Craftsman tradition the eaves are exposed (now covered with gutters), and the gable ends are supported by large decorative-cut knee braces. The main body of the home is clad with 4" exposed cedar siding. The dormer areas and gable ends are covered with coursed cedar shingles with an alternating large and small exposure. Wide bands separate the exterior materials.

The home still retains its original divided-light, double-hung windows. The stone and brick chimney is flanked on each side by high, small windows, a characteristic of Craftsman style homes. The stone and brick pattern is repeated on the plinths flanking the stairs leading to the front porch and entry. According to the 1913-1914 Kitsap County Business Directory (Polk & Co.s'), only 2 masons were listed and 1 was located in Bremerton, Christopher Hanson. Assuming the stone work is Hanson's, his particular style with the stone and brick can be seen in several early 1900 structures still remaining in the city. This style uses white bricks made of sand offset at the corners, and filled between with stones set into concrete.

The front (West) porch is approximately 8 feet deep by 20 feet long. Four, 6 foot wide stairs lead up to the porch and are flanked by low, brick and stone walls topped with 4" concrete ledges. Two of the four brick and stone plinths are at the top of the stairs. The other two are on the outside corners of the porch. These are topped with the same 4" concrete ledges. Columns resting on the two outside plinths support a large, arched beam. A fifth plinth and column at the north-west corner, now no longer there, aligned

National Register of Historic Places Continuation Sheet -

CODER - COLEMAN HOUSE KITSAP COUNTY, WASHINGTON

Section number	 Page 2 of 3	

with these four and was connected to the beam over the porch by a second beam and a wood trellis. (Exhibit A-2&3) A 56" deep porch on the east side of the house runs about ¾ the length of the house. The back porch has the original roof structure and the 30" high solid railing, however was raised to 36" in the late 1990's when the wood fence was installed. Six stairs connect the porch to the concrete walkway below.

The concrete outside the front gate at the sidewalk retains a stamp that says 'Coder'. The original concrete pathway to the front porch and the two that branch off right before the stairs to the front porch (Exhibit A-4) are still intact save a small portion of the walkway to the porch that was damaged from the roots of the large maple tree. The repair was done in salvaged brick to accommodate the slope created by the tree roots, and to match the brick patio. A brick patio was added to the south side of the house in 2005. The bricks were salvaged from Washington Avenue when the road was torn up for construction work. These road bricks are the from the original downtown Bremerton street. No photos have been found to indicate what may have existed at the back (east) side of the house.

The majority of the garage is built into the slope of the back yard. A small divided light window is located on the west side. It has a flat roof, and is about 4 feet above the yard on the south side. Stairs on the north side go from the yard to the entrance at the alley.

Interior

The interior of the home has the classic craftsman combined living and dining space partially divided by 5-foot high bookcases. Columns on the bookcases support an arched beam that is the same shape as the one in the entry. The two rooms have coffered ceilings, and the dining room has a large built-in china hutch and buffet. Wood wainscot surrounds the interior walls of the dining room, and a wood swinging door separate the dining room from the kitchen. The original light fixtures are still intact in the living room and dining room, however the chandeliers seen in the original photographs are no longer there. The ceiling height is nine feet, and the walls are lath and plaster. The flooring in all rooms except the kitchen and bathroom are a tight, vertical grain fir, as well as all the millwork. Six inch crown molding with a 2 inch picture rail encompasses the two rooms, and an 8"wood base is used throughout the house. The millwork was painted at some point in time, but restoration projects have shown the wood to be fir. The brick fireplace in the living room is inset with two 6" x 6" arts and crafts style motif tiles on either side, and two 8" \times 5" tiles in the center depicting 2 jousting knights. The hearth is comprised of 6" \times 6" reddish colored tiles, with a border of 3" x 6" reddish-brown tiles. A built-in window seat in the dining room looks out onto the brick patio and garden on the south side of the house. The seat lifts up and has 3 storage compartments underneath. The top has the original leather shown in the early photographs. (Exhibit A-9)

National Register of Historic Places Continuation Sheet - Co

CODER - COLEMAN HOUSE
KITSAP COUNTY, WASHINGTON

Section number	 Page 3 of 3	

The kitchen retains its original cabinets. A brick chimney in the northwest corner is evidence of an early stove. The layers of vinyl kitchen floor were replaced with linoleum in 2005, a material more appropriate to the age of the house. The hallway has an unexplainable curve around this chimney, possibly a "fix" to accommodate its location.

A small office off the dining room is located at the southeast corner of the house. It was more than likely built as an office for Mr. Coder to accommodate his many business activities.

The homes one bathroom has been carefully restored to reflect the character of the early 1900's. The claw-foot tub was re-painted, layers of vinyl flooring replaced with 1" hex tiles, and the 70's style fixtures replaced with fixtures that are more era-specific.

The home has three bedrooms. The largest bedroom, which was used by Frank and his wife Bettie, is located at the front (west) side of the house at the northwest corner. It has a long narrow closet that runs parallel to the bedroom. Exhibit A-10 shows an interior shot of this room. The wall sconces shown in the corner were removed at some point in time. The two smaller rooms are located on either side of the stairway to the basement. Each has a very small closet typical for this era of home.

The basement is about ¼ of the house at the northeast corner under the two smaller bedrooms. Besides the furnace and hot water, it has a laundry and small workshop area. It has three small windows as can be seen on the floor plan and the exterior photos. The floor and walls are concrete.

Original Appearance & Subsequent Modifications

A number of modifications have been made to the home as evidenced from the photos obtained from Frank Coder's grandson, Harry Winsor. The black and white photo from 1916 (Exhibit A-2) shows a fifth plinth and third column, additional beam and a trellis on the front northwest corner of the house. There were also 2 stone columns at the entrance gate and a wrought iron fence around the front of the lot. The original front door had 6 glass panels and was flaked by 2 on either side (Exhibit A-4). The door was replaced with a solid door, and the panels on either side filled in with a solid wood panel. The built-in bookcases in the living room and the buffet in the dining room had leaded glass fronts (Exhibit A-8) with the same design as the home at 611 Highland. There were also two chandeliers, one in each room. The windows in the dining room and office on the south side of the house were replaced with double sash windows, but without the divided lights. The window on the east side of the bedroom at the northeast corner of the home was replaced with a sliding glass door in the 1990's. The original wood shingle roof was recovered with composition shingles at some point in time.

National Register of Historic Places Continuation Sheet - Co

CODER - COLEMAN, HOUSE KITSAP COUNTY, WASHINGTON

Section number	8	Page 1 of 6		
		<u> </u>	 	

NARRATIVE STATEMENT OF SIGNIFICANCE:

The Coder - Coleman House was built circa 1916 in Coder's Addition, the first platted addition to Bremerton just north of the downtown core of the city. Located on a hill above the Manette Bridge and the Port Washington Narrows, it has a commanding view of the ferries, boats and navy ships making their way to the docks in Bremerton. The house was constructed and owned by Frank W. Coder who is considered the first building contactor in Bremerton. The home he built for his family shows his attention to detail and quality of materials. Largely intact to its original condition, the house is significant under criterion "C" as a hallmark example of the Craftsman style. Prominent Craftsman-style architectural elements include the home's low-pitched roof, exposed rafter tails, deep bargeboards, covered front porch with thick square tapered porch supports, wood cladding (shingles and narrow, beveled siding), and original true-divided light windows. Interior Craftsman-style details include builtin furniture - book shelves and cabinets in the dining room, use of wood paneling and wainscoting, boxed ceiling beams, and a spacious living/dining room - all features intended to promote intimacy or coziness and a feeling of living in touch with nature. The homes design, horizontal emphasis, and natural building materials (stone, brick and wood) all work to support the "back to nature" aesthetic that is synonymous with the Craftsman tradition. The house retains a high level of architectural integrity, both inside and out demonstrating the principles of the Arts & Crafts tradition. The period of significance begins and ends in 1916, the date of construction of the home.

Historical Context

Bremerton's development as a city is tied directly to the U.S. Navy. From 1891 to 1901, it was the home of Puget Sound Naval Station. After 1901, it became the Puget Sound Navy Yard and has since been known as Puget Sound Naval Shipyard (PSNS). William Bremer, the founder of Bremerton who also platted the city, sold the navy the property for the shipyard, and after some sizeable congressional funding for work at PSNS in 1901, the town began to boom with general stores, churches, schools, a post-office, saloons, restaurants and laundries. During this boom time, there was an extreme housing shortage, despite the construction of more than 100 homes. "People were living in tents all over town. Some of the tent dwellers had large families and, out of necessity, lived in two tents: one for cooking, the other for sleeping." One of the early builders was Frank Coder. The variety and quality of homes being built in the early 1900's reflect the economic conditions of the town from the early expensive homes on Highland and Washington Avenues and Gregory Way, to the World War I government houses scattered throughout town. Officers quarters built at PSNS built at the turn of the century reflect the Navy's desire to give the officers resplendent homes in lieu of their former civilized lives in the east and California.²

¹ Fredi Perry, Bremerton and PSNY, Bremerton, WA, p.247

² Fredi Perry, Bremerton and PSNY, Bremerton, WA, p.246

National Register of Historic Places Continuation Sheet -

CODER - COLEMAN, HOUSE KITSAP COUNTY, WASHINGTON

Section number	8	Page 2 of	6	

Bremerton's business professionals built expensive homes on Washington and Highland Avenues. The homes on Washington and the homes on the east side of Highland had spectacular views of the water and the Cascade Mountains. They were in close proximity to Bremerton's Central Business District, yet their location on a natural upland brought them above the fray of early Bremerton's rowdy saloon district. As one writer describes the Ward House (622 Highland Ave.), one of the grandest homes on Highland Avenue - "The Ward House is representative of the historic transition of Bremerton from a small settlement surrounded by logged off stump land to a medium-sized city with defined industrial, commercial and residential districts. The Ward House is part of the Highland Avenue neighborhood that was home to some of the early boosters and promoters employed in the naval shipyard." The Ward House has been maintained in good condition, and was used as a Bed & Breakfast for a number of years. Buying property on the edge of William Bremer's plat of Bremerton was considered a good investment. Early settlers to the city purchased land and platted additions in these excellent view properties. Among them was Frank Coder who developed the first such addition 'Coders Addition'. Additional plats were laid out in the surrounding areas in the first three years of the century. The homes styles built in these neighborhoods are diverse, ranging from: Craftsman, Tudor, Colonial Revival, American Four square, Queen Anne, and Mission Revival.

In June of 1902, Frank Coder purchased a parcel of land north of the downtown core and platted it as the first addition to Bremerton, calling it Coder's Addition. In September of that same year, Partition Deed #21955 records the conveying and defining of several lots to family members: Alonzo and Cora Coder, Asa Coder (in 1902 Asa was on the committee to form the first volunteer fire department, relation to Frank Coder unknown), Sherman Coder, and Bessie and George Crawford. A well-known builder in the early days of Bremerton, Coder likely built this home for himself and his wife, Bettie circa 1916.

The exact construction date of the home is unclear. One historic photo, (from decedents of the Coder Family) indicates the dwelling was completed by February of 1916. Tax Assessor records show the home built in 1912. Per Sanborn maps, the current footprint of the home is found on the 1918 map (sheet 10), and a different dwelling is found on the 1911 map (sheet 4). This indicates that the home was built sometime between 1911 and 1918. Further confusing the matter is that Polk Directories don't actually indicate that Coder and his family ever resided at this address, but family photos and memories, as well as stamped concrete on the site, reveal that this is untrue. One scenario may be that the Polk Directories list the wrong address for Coder. Another, more likely scenario might be that Coder and his family resided at the home for a very short time before moving to another dwelling, and hence was not caught by the printing cycle of the Polk Directories.

¹ Leonard Forsman, a paper submitted in fulfillment of course work in Urban History, May, 2001.

National Register of Historic Places Continuation Sheet - Co

CODER - COLEMAN, HOUSE KITSAP COUNTY, WASHINGTON

Section number	8	Page 3 of 6		

Per Polk Directories the Coder's resided at the 1104 Highland (address of nominated house changed to 904 Highland c. 1925) address from 1909 to 1910. However, the 1911-12 directory lists the family at 427 Washington Ave. In 1911-12, Charles H. & Isadore Coleman reside at the nominated address. The Coleman's, who ran the Hutchison, Coleman & Co. clothing store (later Coleman-Derick Shoe Co.), resided at this address through the 1917-18 directory. The 1920-21 directory notes that Octave & Sophia Drouin lived at 1104 Highland. The 1923-24 directory lists Jacob & Harriet Baer at the nominated address. Jacob a former mayor of Bremerton, owned a local dry goods store. The Baer's resided in the nominated home until 1951, by that time Harriet had become a widow.

Regardless of the provenance of the nominated house, records indicate that Frank Coder built several homes and moved a variety of times in the near vicinity of the nominated resource. As previously mentioned he resided at 1104 Highland from 1909-1910; then at 427 Washington from 1911-14; then 425 Washington 1915-18, and finally at 432 Washington in 1920-21. By the 1932-33 directory, Frank is listed with his second wife Maude, at 246 Washington Ave., which was also the address for his grocery store.

Frank Coder

Born in Goshen, Indiana in 1860 and raised in Kansas, Frank W. Coder moved with his family to Oakland, CA in 1874. He left school in 1877 to work with his father in the carpenter trade¹ and homesteading 160 acres in Mendocino County, CA. "Frank planted one of the largest hop fields near Ukiah and it was here that he married Bettie Hepworth in 1881. He worked as a contractor there, and then moved to Nevada City, CA to become a grocer."²

The Coder's moved to Bremerton in February of 1898. He first moved to Decatur (Manette), but in 1900 moved across the narrows to concentrate on contracting and building some of the largest buildings in the downtown core. Among his projects are the Paul Mehner Building (1900), Fraternal Hall, Eagles Temple, and the First Methodist Church (1920). He was considered Bremerton's first real contractor.³ The quality of his work was spoken very highly of as is evidenced by an article in a local newspaper: "F.W. Coder, contractor for the Eagle's temple, deserves special mention for his excellence of his work on that building. Everyone familiar with the work done speaks of it in the highest praise. Mr. Coder has a reputation for always doing his work thoroughly and well. Many of the finest buildings of Bremerton have been erected by Mr. Coder on contract, among them being the Masonic Hall (1903) and McKinley Memorial Church (1902)."⁴

Coder was a very active businessman. He owned Coders Grocery at 246 Washington, the 'Coder Building' at Washington Ave ne cor 2d (listed under Buildings, Blocks and Halls - Public in the 1917-18

¹ Kitsap County History: A Story of Kitsap County and it's Pioneers, Seattle, WA 1977, pg. 23.

² Fredi Perry, Bremerton and PSNY, Bremerton, WA, p.275

³ Ibid.

⁴ The Bremerton News, 15 October 1904.

National Register of Historic Places Continuation Sheet - Co

CODER - COLEMAN, HOUSE KITSAP COUNTY, WASHINGTON

Section number	8	Page 4 of 6		

directory), and the Hotel Roosevelt at 427 Washington. The 1932-33 directory also lists a Coder Apartments.

Very active in his community, Coder was a founding member of the First Methodist church, which was organized in 1899. He would complete the building of the church in 1920 and served as its treasurer until the time of his death in 1938. He held numerous positions with the city, including serving two terms on the city council (1/20/1902 – 1/16/1905), when the granting of the first power, water, and telephone franchises was established, and was a member of the committee on the purchase of Ivy Green Cemetery. He served as justice of the peace for six years and police judge for two years. According to author Fredi Perry: "At one time he held the record for the number of offices held in one year. In 1911 he was police judge, justice of the peace, member of the school board, notary public, and city engineer.\(^1\) (This source and Coder's obituary in the newspaper incorrectly state he was on the city council in 1911.) He also served as president of Bremerton Investment Co., proprietor of the Hotel Roosevelt, and as a notary public. Frank Coder was also said to have cashed the first check in the first bank in Bremerton, and as an avid early motorist, was one of the first in Bremerton to own an automobile.

After being a widower for a number of years, he remarried in 1925 to Maude Stillman.² Coder quit the contracting business several years before his death in 1938 and operated a small grocery store on Washington Avenue. He also was involved in the real estate and insurance business until his death on November 11, 1938. He was survived by his second wife, Maude Coder; son Frank C. Coder; and a daughter, Grace Winsor who lived in Bremerton.³

ARCHITECTURAL SIGNIFICANCE (Criterion C)

The Craftsman Style

The Coder-Coleman House is architecturally significant as a fine example of the Craftsman style designed as a single-family dwelling. Heavily influenced by the 19th century English Arts & Crafts Movement, which was a reaction to the degradation of the dignity of human labor resulting from the Industrial Revolution and the over-decorated aesthetic of the Victorian era. The Craftsman style developed in America in the last years of the 19th century through the early ears of the 20th century. The style incorporated clean lines, sturdy structure and natural materials such as native fieldstone, irregular brick, hand-split wood shingles, and smooth-finished hand-polished natural woodwork were revered and used.

¹ Fredi Perry, Bremerton and PSNY, Bremerton, WA, p.276

³ The American Guide, Pioneer Personal History of Frank W. Coder, Bremerton Public Library

⁴ The Bremerton Sun, 3 November 1938

National Register of Historic Places Continuation Sheet - Co

CODER - COLEMAN, HOUSE KITSAP COUNTY, WASHINGTON

Section number	8	Page 5 of 6		

As a reflection of the environment, the natural building materials were used to help organically integrate the house to its natural site and surroundings. Traditional handcraftsmanship was another hallmark of the Craftsman style.

Identifying Elements of the Craftsman Style

Identifying elements of the Craftsman style were popularized as broad house forms with a strong horizontal design emphasis which was achieved by low-pitched roofs, widely overhanging eaves, exposed rafter tails, deep bargeboards, horizontal bands the separate different wall claddings, decorative brackets, covered front porches, and thick square and tapered porch piers, posts and pillars. The porch is typically constructed by resting the portico on a crossbeam span, which is supported by two concrete or brick columns. Horizontal lines were further achieved by narrow-width clapboard siding, porch walls, and horizontal shadows cast by widely overhanging eaves. The Craftsman style quickly spread throughout the United Stated by builder's pattern books, pre-cut house packages, and home design magazines, especially Gustav Stickley's publication called *The Craftsman* (1901-1916). As a design movement, it's popularity remained strong until the 1930's, although in the decorative arts it continues to experience numerous revivals until the present day.

Craftsman-style Elements Depicted on the Coder House

The Coder-Coleman House is an excellent example of these architectural design features common to the craftsman style:

- Horizontal design emphasis
- Narrow-width clapboard siding
- Wide horizontal bands separating different wall cladding
- Hand-split wood shingles
- Low-pitched gabled roof
- Deeply over-hanging eaves
- Exposed rafters and decorative brackets under the eaves
- Front porch beneath roof
- Cross beam span supported by two tapered columns and brick/stone plinths
- Tapered, square columns supporting the roof
- Divided light double-hung windows
- Spacious floor plan
- "Natural" building materials of wood clapboard siding, wood shingles, brick and stone
- Hand-crafted stone and millwork
- Built-ins (window seat, cupboards, closets and bookshelves)
- Glass in cabinet doors
- Fine quality vertical-grain fir woodwork

National Register of Historic Places Continuation Sheet -

CODER - COLEMAN, HOUSE KITSAP COUNTY, WASHINGTON

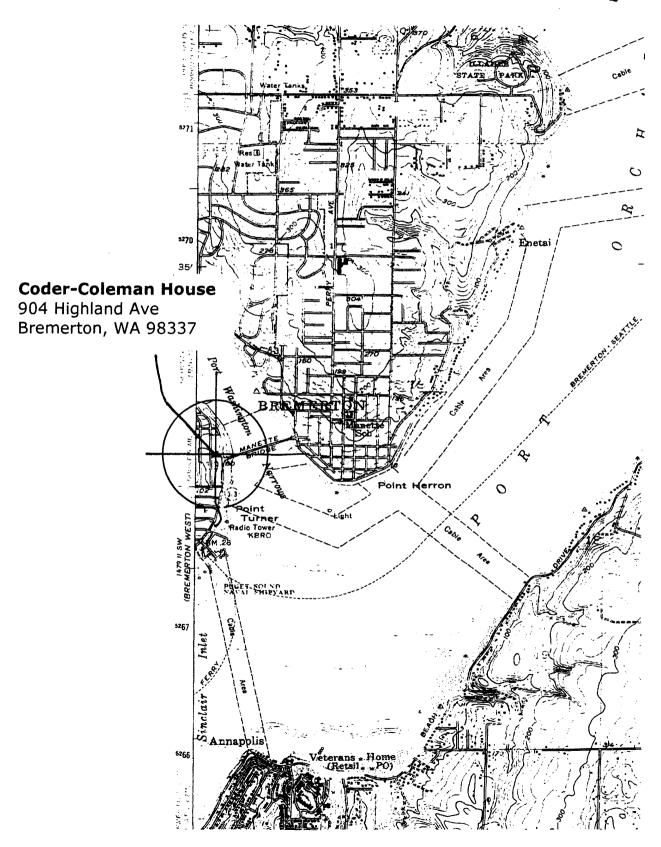
Section number	8	Page 6 of 6	•	

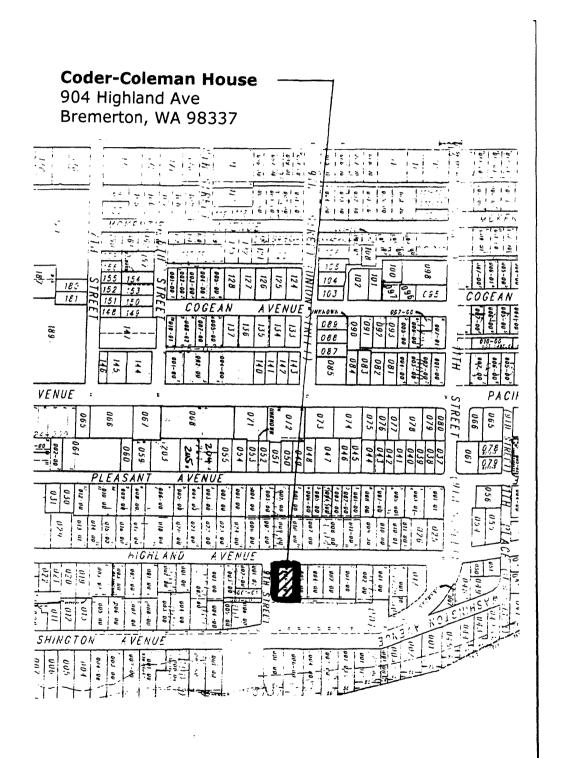
The City of Bremerton in it's 1986 Comprehensive Plan Land Use Element identified the Coder-Coleman House as a 'key structure' and landmark example of the Craftsman style in a structure survey taken in the 'Highland District'. The definition of 'key structure' for this survey had one of the following criteria: "portrays the environment of a group of people in an era of history characterized by a distinctive architectural style; embodies those distinguishing characteristics of an architectural-type specimen; is the work of an architect or master-builder whose individual work has influenced the development of Bremerton; or contains elements of architectural design, materials or craftsmanship which represents a significant innovation.

In the Highland neighborhood and Washington Ave. (which is one block over), there are 4 other homes identified in this survey as key Craftsman structures: 611 Highland Avenue, 620, 920 and 930 Washington Avenue. At the opposite end of the Highland block from the Coder-Coleman home, 611 Highland has a very similar floor plan, built-in cabinetry and the same masonry of brick and stone for the columns and fireplace. The original leaded glass in the bookcases and dining room is the same as seen in the early photos of the interior of the Coder-Coleman House. It is quiet possible this home was built by Frank Coder as well.

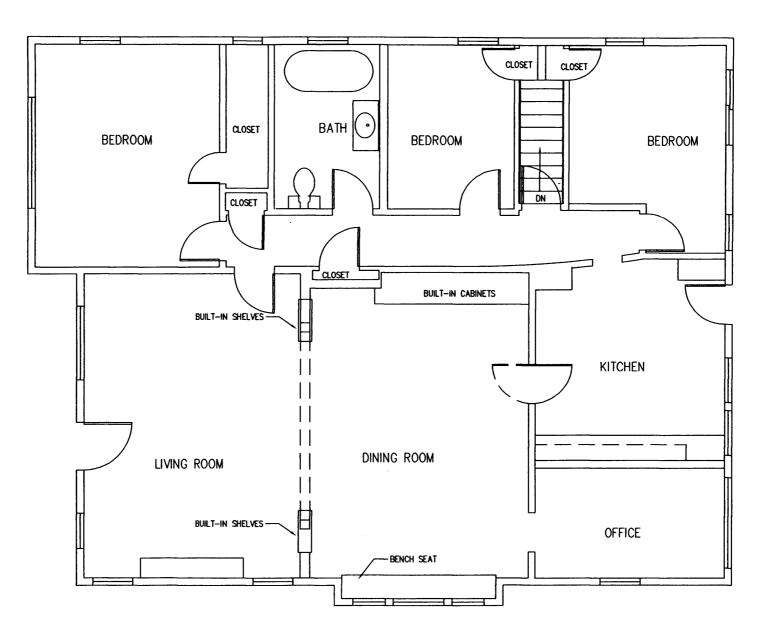
Conclusion

Architecturally significant, the Coder-Coleman House retains excellent exterior and interior integrity and is able to convey through its original essential physical features early 20th century building materials, original construction methods, and its significance as a hallmark rendition of the Craftsman style. The Coder-Coleman House appears to meet registration requirements for listing on the National Register of Historic Places under Criterion C at the local level of significance.



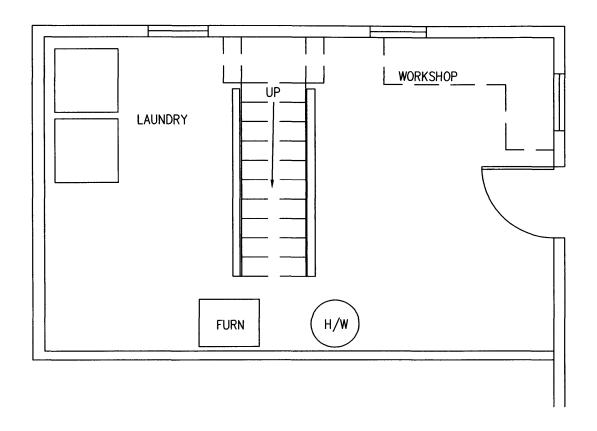


SITE PLAN - 904 HIGHLAND AVENUE SCALE NTS

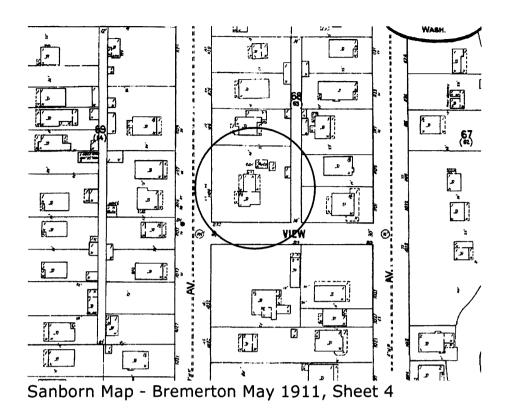


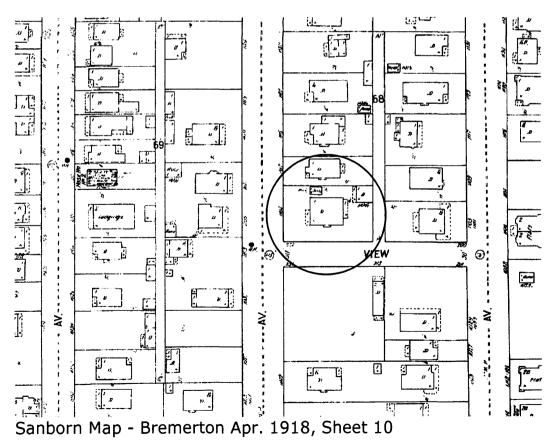
FLOOR PLAN — 904 HIGHLAND AVENUE SCALE: NTS

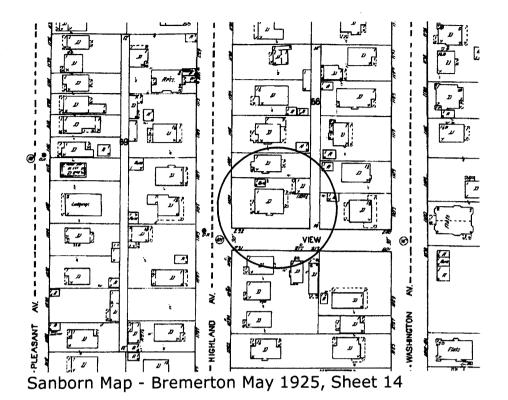
N

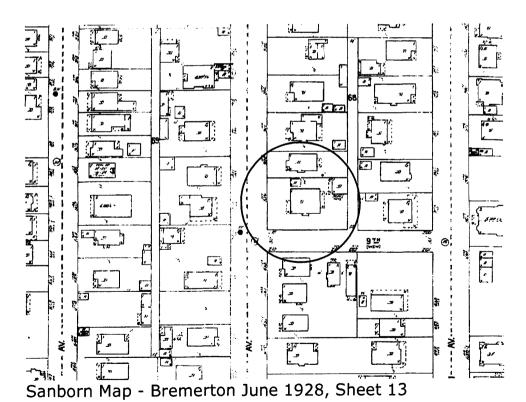


BASEMENT FLOOR PLAN - 904 HIGHLAND AVENUE SCALE: NTS












904 Highland Ave.

POLKS NEW HOUSE

APR 2 IQI6

904 Highland Ave. - East side




904 Highland Ave. - East/South corner

A-3



Frank Coder (center), Bettie Coder (right)

A-4






904 Highland Ave. - views of Living Room



Frank Coder in Living Room

A-7



904 Highland Ave. - Dining Room

A-8



904 Highland Ave. - Dining Room

A-9



Bedroom - East side of house

A-10




Methodist Church - Corner stone laying

A-11



Frank Coder laying last brick of Methodist church

A-12




Methodist Church

Exhibit C

News 6.7.1902

Tor news fruit

McKinley Temorial Church



The above cut represents the general style and appearance of the new Methodist Episcopal Church, to be known as the McKinley Memorial-Church, which is now under course of construction on Pacific avenue. The cut is in exact accordance with the original plans, but these plans have been enlarged upon to a considerable extent, and the architecture somewhat changed. The floor plan remains the same as shown.

Work on the church is being forwarded as rapidly as possible. The foundation consists of brick piers under the posts at close intervals, while under the tower a solid brick wait is built. The frame is now up and the roof about completed. When the church is completed in all particulars in the same manner as that which is already done it will be a credit to those having the matter in hand and an honor to the town. A large amount above present subsections will be necessary to complete the building.

The children of the sunday school are raising funds for some of the windows. One class has signified ther intention of presenting one of the "ladow. The children have been supplied with barrels to solicit funds for this purpose.

Exhibit D

Kitsap County Review 6.20.1903



THE NEW MASONIC TEMPLE.

The Completion of a Fine Edifice -- A Credit to Bremerton.

There has just been completed on Third street a building that is a credit to this young and shriving city. The Masonic Temple ispectered to. The conner stone of this new meeting place was laid on Washington's Blitchiday anniversary, Februang 22, 1903, and work steadily pushed by the contractor until it has now been turned over to the Masons and ready for use.

The building is two stories, and 29x76 feet in outside dimensions. The first floor has been fitted up as a hall with a stage in one end for renting out for public entertainments. It will seat comfortably 300 or 400. The upper floor is for the use of a lodge room only and will be elegantly fitted up. Entering at the top of the stairs is a tyler.s room and a preparation room. Then comes the main lodge room and in the rear of this a small kitchen for use at banquets. The lodge room is to be carpeted with a fine Wilton carpet costing about \$300 and fitted with appropriate furniture and other para-phernalia. The side walls are kalsomined in sky blue. The dedication of the temple will occur some time this

When it is considered that Escenerical Lodge No. 117 only received its charter one year ago the present month the erection of such a temple is remarkable as showing the push of the members. The building is owned by the Lodge as a body and its affairs are conducted through a board of trustees composed of R. C. Martin, W. B. 58ymour and C. P. Rituball. These gentlemen have had the erection of the buildings it heart all the way through and to them is due the credit of adding this fine structure to the town.

The contractor on the building was Mr. F. W. Coder and it is hardly necessary to say that the job is a good one and highly satisfactory to the board of trustees.

Exhibit E

News 10.15.1904

incomplete article courtesy of Russ Warren

F. W. Codor, contractor for the Engles' temple, deserven special mention for the excellence of his work on that building. Everyone familiar with the work done speaks of it in the highest praise. Mr. Coder has a reputation for always doing has work thoroughly and well. Many of the finest buildings of Bremerton have been erected by Mr. Coder on contract, among them being the Masonie half, McKinkay menorial obserb. Fra-

Exhibit F

Bremerton Sun? 9.28.1935 article courtesy of Russ Warren

You Should Know

Frank W. Coder

- who in the owner of Coder's grocery store at 246 Washington, and the Coder apartments adjacent to this location.

-was born Nov. 30, 1860 - at Gosben, Ind.

-spent childbood in Kansas.

-received grade school education at Oakland, Cal., moving there in 1874.

- left school in 1877 to work with his father in homesteading 160 acres of land in the heart of the 'Redwood country in Mendocino county, Cal.



in 1880 planted one of the inrgest hop fields near Ukish Cal.

was married in 1881 to Miss Bettle Hepworth at Ukiah City.

moved to Oate Hill, then the Derryess Valley, where he burned kiln of brick, later building the notel (still standing) in the resert near Berryess Valley.

in 1896 moved to Nevada City, Cal., to engage in grocery

husiness.

then moved to Bremerton, Feb. 15, 1898, to enter building and contract business.

purchased land north of the business section at that time, and nicted the first addition, to Bromerton, called Coder's Kddl-tion, part of which is the site of the almette bridge west driveway, and at one time owned the Roosevelt hotel.

served for two terms on the city council, being a member when first power, water and telephone franchises were granted was a member of the committee on purchase of Ivy Green cometery; served as justice of the prace for six years and police tudge for two terms.

built the first Methodist Episcopal church on the present

site in 1902.

was again married in 1925 to Mrs. Maude Stillman. Scattle.

has one daughter. Mrs. Grace Winsor, who resides on Gregory way, and a son, Frank, a navy ward employe, who home is on Callow ave.

has been a member of the Methodist church succe.coming to Bremerton, and has served as tressurer of the congregation since 1899.

his principal interest are in the church, and his honly is baseball.

Exhibit G

Bremerton Sun? 10.12.1938

article courtesy of Kitsap Regional Library collection



If Frank W. Coder were to drive this 1911 Overland past the Roosevelt Hotel today its antinquity would not create the furore its newness did in the Fourth of July parade of 1911. In the background may be seen the Roosevelt Hotel, of which Coder was the proprietor, shortly after its evection, when it was "Bremerton's finest."

40 Years In Bremerton Leave Coder No Regrets

Bremerton was a lusty, squaling habe in the infancy of its development as a naval base and afflicted with growing pains in the period that Frank W. Coder. Dionest business man 'today refinition of the period that Frank W. Coder. Dionest business man 'today refinition of the period that Frank W. Coder. Town the good old days."

Mr. Coder, now 78 years old and Bremerton resident for the past 40 years, came here in 1898 and for a number of years was an important factor in the growth of the city. He at one time held the record for the number of offices beld in one year. In 1911 he was politic ludge, lustine of the peace, member of the whool board, member of the they countil, notary public and city engineer.

At that time Mr. Coder and Dr. Taggart were the only owners of automobiles in this section. Mr. Coder recalls with a chuckle how in making a trip fo Charleston it was necessary to carry a rake to clear the road of stones. "In fact." at he said with a broad smile, "a rake and ax were standard equipment for cars in those days.

"Mrs. Coder and I made a trip to Olympia to kee Mr. Beach, former principal of the city school,

mer principal of the city school,

HEART ATTACK TAKES LIFE OF FRANK CODER

Pioneer Stricken on Business Mission to Seattle

Death from a heart attack today claimed the life of Frank W. Coder, 78 - year - old Brimerton



FRANK W. CODER

pioneer business man and pillar of the Methodist church.

Coder's death this morning in a Seattle hospital after a heart attack suffered during a business irip to the neighboring city yesterday cut the last thread or life connecting the Methodist church here with its charter members.

The last remaining charter member of the church, Coder had served as treasurer of the institution since the Methodists organized their first congregation here in 1899.

Collapses on Midewalk While walking between the County-City building and an uptown furniture store in Seattle yesterday, Coder collapsed on the sidewalk in the grip of a heart attack. He was taken to the Seattle General hospital, where he died this morning about 9 o'diock with his wife and son-in-law, T. W. Winson, 1427 Gregory Way, at his bedside.

The pioneer's death closed a long and faithful career of service to city, church and family. Coder's life was one of industry, and he died as he desired at work. Coder was born Nov. 30, 1880, at Goshen, Ind., and spent his boyhood in Kanass. Blucated at Oakland, Calif., where his family moved in 1874. Coder left school in 1877 to work with his father in homesteading 180 acres of land in the heart of the Redwood country is Mendocino county.

Going into farming, in 1880, Coder planted one of the largest hop fields near Utiah, Calif., and it was here that he married Miss Bettle Hepworth the following year. After working in the contracting business in Oat Hill and the Berryess Valley, Coder moved his home to Nevada City, Calif., to engage in the grocery business, a pursuit with which he was identified here until recent

Returning again to the contracting business. Coder moved to Breinerton on Feb. 15. 1898, and purchased land north of the business section of that time. He plotted the first addition to Bremerton, called Coder's Addition, part of which is now the alle of the west approach to the Manette brisipe.

Two terms Coder served on the city council, having a part in granting of the first power, water and telephone tranchises. He was a member of the committee on purchase of Ivy Green cemetery, served for justice of the peace for six years and police judge for two terms.

Coder, who was a basehall enthusiast and a familiar figure at the garies in the early days and during the recent season slike, built the first Methodist Epiacopal church on the present site in

1802. He was married a second time in 1925 to Mrs. Maude Stillman. Seattle.

Survivors include, besides Mrs. Coder, the following: Sherman Coder, Seattle, a brother; Mrs. Elmira Casey, Chehalia, a sister; Mrs. Grace Winnor, 1427 Gregory Way, a daughter, and Frank

Coder, 322 N. Callow ave., a son No arrangements have been made as yet for the funeral.

Exhibit H

Kitsap News 11.3.1938

Exhibit I

Bremerton Sun 11.3.1938

Atrola.

rank W.Coder, 78, Dies In Seattle Hospital; Pioneer In Bremerton

Resident of City for 40 Years Succumbs to Heart Attack While Visiting; Led Business Growth Here

Stricken with a heart attack while visiting in Seattle, Frank W. Coder, pioneer Bremeron business man and a former city councilman, died in Seattle General Hospital this morning. He was 78 years old.

rs old.

At years and one of its early business and citic leaders, came to Bremerton from California in 1898 when the community was a siruggling, dirly and ramsbackle town, surrounded by heavy woods.

He entered the contracting business and built nimerous business.

He entered the contracting business and buildings and homes, many of which are still standing. Many of the Highland Avenue dwellings are efforts of his work, for he played an important part in development. oping that section as a residential area

Coder served in various capaci-

(Continued on Page Ten)

(Continued From Page One)

ties in the city government, including councilman justice of the peace, police indge and city engineer. He was also a member of the school board for several years. One of his longest services was to the Methodist Church of which he was the last living charter member. He became treasurer of the church when he first moved to Bremerton and filled that position to the time of his death. He constructed the first Methodist Church, on the site of the present Church, on the site of the present and newer structure, and had been a trustee of the church board for nearly 40 years.

Coder quit the contracting busicoder quit the contracting business several years ago and operated a small grocery store on Washington Avenue. More recently he had entered the real estate and insurance business in which he was engaged when he died.

Survivors include his widow, Mrs. Msude S. Coder; a son, Frank C. Coder, and a daughter, Mrs. T. W. Winsor, all of Brem-

The body was to be returned to the Stelts Funeral Chapel this afternoon where arrangements afternoon where arrangements will be mad for services.