

UNITED STATES DEPARTMENT OF THE INTERIOR NATIONAL PARK SERVICE

NATIONAL REGISTER OF HISTORIC PLACES PROPERTY PHOTOGRAPH FORM

(Type all entries - attach to or enclose with photograph)

1. NAME		
соммон	AND/OR HISTORIC	NUMERIC CODE (Assigned by NPS)
Building No. 3, Post		
Chapel(St. Mary's Chapel)	Old Post Chapel	20-061 1874
2. LOCATION		
STATE	COUNTY	TOWN
Kansas	Geary	Junction City
STREET AND NUMBER	Pros ()	
	"LLEIVED.	
$4\ \mathrm{miles}\ \mathrm{northeast}\ \mathrm{of}\ \mathrm{Junction}$	City on Kansas Hwy K-1/8	
3. PHOTO REFERENCE	NAT. 19/4	
PHOTO CREDIT Audio-Visual Division	DATE	Audio-Visual Division Director of Com-Elec
Director of Com-Elec	CG/ST	Director of Com-Elec
Fort Riley, Kansas	1973 😂	Fort Riley, Kansas
4. IDENTIFICATION	\$//1811100	
7. IDENTIFICATION		

DESCRIBE VIEW, DIRECTION, ETC.

View from Barry Avenue in a northeasterly direction. Constructed in 1855 for Post Chapel.

(See Continuation Sheet)

PROPERTY OF THE NATIONAL REGISTER

zoteda Pi ta



UNITED STATES DEPARTMENT OF THE INTERIOR NATIONAL PARK SERVICE

NATIONAL REGISTER OF HISTORIC PLACES PROPERTY PHOTOGRAPH FORM

(Type all entries - attach to or enclose with photograph)

1. NAME		
COMMON	AND/OR HISTORIC	NUMERIC CODE (Assigned by NPS)
Buffalo Corral	Hay Corral (Storage)	20-061 MAX 1
2. LOCATION		
STATE	COUNTY	TOWN
Kansas	Geary	Junction City
STREET AND NUMBER		
4 miles northeast of Junction	City on Kansas Hwy K-18	
3. PHOTO REFERENCE	APR TILL	
Audio-Visual Division Director of Com-Elec	DATE NATION 6 1974	NEGATIVE FILED AT Audio-Visual Division Director of Com-Elec
Fort Riley, Kansas	1973) "EG/SVA/ /5"/	Fort Riley, Kansas
4. IDENTIFICATION		
DESCRIBE VIEW, DIRECTION, ETC.		
View from K-18 in a southeast	erly direction. Constructed	orior to 1878 for
Hay Storage. The Stables were	e then wooden and there were	loose animals on Post.
The stone wall was to keep our	t these and other animals.	
(See Continuation Sheet)		·

PROPERTY OF THE NATIONAL REGISTER

2 of 19 photos



FORM 10-301 A (6/72)

UNITED STATES DEPARTMENT OF THE INTERIOR NATIONAL PARK SERVICE

NATIONAL REGISTER OF HISTORIC PLACES PROPERTY PHOTOGRAPH FORM

(Type all entries - attach to or enclose with photograph)

1. NAME					
соммон	AND/OR HIS	AND/OR HISTORIC		NUMERIC CODE (Assigned by NPS)	
Ogden Monument	0gden	Monument	20-061	MAY 1 1974	
2. LOCATION					
state Kansas	Geary		Junction (City	
STREET AND NUMBER	1		N. Company		
4 miles northeast of Junc	tion City on	Kansas Hwy K-18			
3. PHOTO REFERENCE		CY APR 2		·	
PHOTO CREDIT Audio-Visual Division	DATE	NATIO 1974	Audio-Visua Director of	AT Division	
Director of Com-Elec	1956	REGISTE	Director of Fort Riley.		
Fort Riley, Kansas 4. IDENTIFICATION		(A)	0/		
			/		

DESCRIBE VIEW, DIRECTION, ETC.

View from Hwy K-18 in a southerly direction. Constructed in 1926 (approx) of native limestone and named in honor of Major E. A. Ogden, the man appointed to build the Post. PROPERTY OF THE NATIONAL REGISTER

(See continuation Sheet)

#3 of 19 photos



UNITED STATES DEPARTMENT OF THE INTERIOR NATIONAL PARK SERVICE

NATIONAL REGISTER OF HISTORIC PLACES PROPERTY PHOTOGRAPH FORM

(Type all entries - attach to or enclose with photograph)

1. NAME		
COMMON Quarters No. 123, Field	AND/OR HISTORIC	NUMERIC CODE (Assigned by NPS)
Grade Officers's Quarters	Old Chaplain's Quarters	20-061 MAY 1 1974
2. LOCATION		
STATE	COUNTY	TOWN
Kansas	Geary	Junction City
STREET AND NUMBER	MECEIVED	
4 miles northeast of Junction	City on Kansas Hwy K-18	
3. PHOTO REFERENCE	NATIO 19	
Audio-Visual Division Director of Com-Elec	DATE REGISTONAL	Audio-Visual Division Director of Com-Elec
Fort Riley, Kansas	1958	Fort Riley, Kansas
4. IDENTIFICATION	11110	• • • • • • • • • • • • • • • • • • • •


DESCRIBE VIEW, DIRECTION, ETC.

View from Hwy K-18 in a northwesterly direction. Constructed in 1855 as the Chaplain's Quarters.

(See Continuation Sheet)

PROPERTY OF THE NATIONAL REGISTER

#5 of 19 photos



FORM 10-301 A (6/72)

UNITED STATES DEPARTMENT OF THE INTERIOR NATIONAL PARK SERVICE

NATIONAL REGISTER OF HISTORIC PLACES

PROPERTY PHOTOGRAPH FORM

(Type all entries - attach to or enclose with photograph)

1. NAME		
Building 108, Post Head-	AND/OR HISTORIC	NUMERIC CODE (Assigned by NPS)
quarters (Summerall Hall)	Old Post Hospital	20-061 MAY 1 1974
2. LOCATION		
STATE	COUNTY	TOWN
Kansas	Geary	Junction City
STREET AND NUMBER		
4 miles northeast of Junct	ion City on Kansas Hwy	Ķ €1 8 -7
3. PHOTO REFERENCE	Oil APR)
Audio-Visual Division Director of Com-Elec	DATE	Audio-Visual Division Director of Com-Elec
Fort Riley, Kansas	1961 REGIS	Fort Riley, Kansas
4. IDENTIFICATION	Y	
DESCRIBE VIEW, DIRECTION, ETC.	1977	1. 18th > 1

The view is from Hwy K-18 in a northeasterly direction. Constructed in 1889 as the Post Hospital and converted to current use in 1948. This replaced Bldg 30 (now the Cavalry Museum) as the Post Hospital in 1890.

(See Continuation Sheet)

PROPERTY OF THE NATIONAL REGISTER

#6 of 19 photos



UNITED STATES DEPARTMENT OF THE INTERIOR

NATIONAL REGISTER OF HISTORIC PLACES PROPERTY PHOTOGRAPH FORM

(Type all entries - attach to or en close with photograph)

1. NAME		
(L/R) Bldg No. 92, Bde HQ	Bldg No. 92, Custer Hall	NUMERIC CODE (Assigned by NPS)
Bldg.; Bldg 90, EM Barracks	Bldg No. 90, Rose Hall	20-061 MAY 1 1974
2. LOCATION		
STATE	COUNTY	TOWN
Kansas	Geary	Junction City
STREET AND NUMBER		
4 miles northeast of Junctic	on City on Kansas Hwy K-18	
3. PHOTO REFERENCE	APR	
Audio-Visual Division	DATE NATE 6 1974	Audio-Visual Division
Director of Comm-Elec	2 SAPOALS	Director of Com-Elec
Fort Riley, Kansas	1973	Fort Riley, Kansas
4. IDENTIFICATION		•


DESCRIBE VIEW, DIRECTION, ETC.

View from Godfrey Avenue across Artillery Parade Field in a southwesterly direction. Bldg No. 92, constructed in 1889, Artillery Administration, Bldg No. 90 in 1903, Artillery Barracks.

(See Continuation Sheet)

PROPERTY OF THE NATIONAL REGISTER

sobold 61 to LM



UNITED STATES DEPARTMENT OF THE INTERIOR NATIONAL PARK SERVICE

NATIONAL REGISTER OF HISTORIC PLACES PROPERTY PHOTOGRAPH FORM

(Type all entries - attach to or enclose with photograph)

1. NAME	·	
Building No. 60, Cavalry	AND/OR HISTORIC	NUMERIC CODE (Assigned by NPS)
Stable	Cavalry Stable	20-061 MAY 1 1974
2. LOCATION		
STATE	COUNTY	TOWN
Kansas	Geary	Junction City
STREET AND NUMBER	REFEREN	
4 miles northeast of Junction	City on Kansas Hwy K-18	,
3. PHOTO REFERENCE	6 197	
Audio-Visual Division	DATE	Audio-Visual Division
Director of Com-Elec	VA CGIS	Director of Com-Elec
Fort Riley, Kansas	1973	Fort Riley, Kansas
4. IDENTIFICATION	CAR TWO	

DESCRIBE VIEW, DIRECTION, ETC.

View from Cameron Avenue in a southeasterly direction. Constructed in 1889 for a Cavalry Stable. This was a part of the Main Cavalry Stable line.

(See Continuation Sheet)

PROPERTY OF THE NATIONAL REGISTER

#8 of 19 photos



FORM 10-301 A (6/72)

UNITED STATES DEPARTMENT OF THE INTERIOR NATIONAL PARK SERVICE

NATIONAL REGISTER OF HISTORIC PLACES PROPERTY PHOTOGRAPH FORM

(Type all entries - attach to or enclose with photograph)

1. NAME		
COMMON	AND/OR HISTORIC	NUMERIC CODE (Assigned by NPS)
Commissary (Main)	West Riding Hall	20-061 MAY 1 1974
2. LOCATION	9	
STATE	COUNTY	TOWN
Kansas	Geary	Junction City
STREET AND NUMBER 4 miles northeast of Junc	tion City on Kansas Huy Kall	(57)
3. PHOTO REFERENCE	LIOII CITY OII RAISAS HWY K-19	1879
Audio-Visual Division Director of Comm-Elec	DATE	Audio-Visual Division Director of Comm-Elec
Fort Riley, Kansas	1973	Fort Riley, Kansas
4. IDENTIFICATION	VI 011	
DESCRIBE VIEW, DIRECTION, ETC.		

DESCRIBE VIEW, DIRECTION, ETC.

View from Custer Avenue in a northwesterly direction. Constructed for Equestrian Training (riding hall) in 1908. Converted to present use in 1972. This was one of the two larger riding halls in the world and permitted all winter mounted instruction.

(See Continuation Sheet)

PROPERTY OF THE NATIONAL REGISTER

#9 of 19 photos



**ORM 10-301 A

UNITED STATES DEPARTMENT OF THE INTERIOR NATIONAL PARK SERVICE

NATIONAL REGISTER OF HISTORIC PLACES PROPERTY PHOTOGRAPH FORM

(Type all entries - attach to or enclose with photograph)

1. NAME					
COMMON	AND/OR HI	AND/OR HISTORIC		NUMERIC CODE (Assigned by NPS)	
Bldg No. 165, EM Barracks					
(w/mess facilities)	Thorne	Hall		20-061	MAY 1 1874
2. LOCATION					
STATE	COUNTY			TOWN	·
Kansas	Geary			Junction Ci	ty
STREET AND NUMBER		Ring	7		
4 miles northeast of Junction	n City on	Kansas Affry k	K-18		
3. PHOTO REFERENCE		- NAT. 6	1970 -		
Audio-Visual Division	DATE	REGION.	11 -0	Audio-Visual	ATDivision
Director of Com-Elec	j	19/87	14	Director of	Com-Flac
Fort Rilev. Kansas	19	56		Fort Riley.	
4. IDENTIFICATION		Curin 1	31/2	1.0.0	110110
					····

DESCRIBE VIEW, DIRECTION, ETC

View from Custer Avenue in a northeasterly direction. Constructed in 1908 as a 2-Company Barracks for cooks and bakers.

(See Continuation Sheet)

PROPERTY OF THE NATIONAL REGISTER

zerterla PI tro OI#



UNITED STATES DEPARTMENT OF THE INTERIOR NATIONAL PARK SERVICE

NATIONAL REGISTER OF HISTORIC PLACES PROPERTY PHOTOGRAPH FORM

(Type all entries - attach to or enclose with photograph)

1. NAME		
(L/K) Bldgs Nos. 146, 38 &	AND/OR HISTORIC	NUMERIC CODE (Assigned by NPS)
39, EM Barracks	None	20-061 MAY 1 1974
2. LOCATION		
STATE	COUNTY	TOWN
Kansas	Geary 15,7	Junction City
STREET AND NUMBER	RECEIVED	\
4 miles northeast of Junction	City on Kansas Hwy K-18	
3. PHOTO REFERENCE	APR 2 6 1974	3
Audio-Visual Division Director of Com-Elec	NATIONAL	NAGGIOE-VILSUA1 Division Director of Com-Elec
Fort Riley, Kansas	1973 REGIST	Fort Riley, Kansas
4. IDENTIFICATION	Comment of the second	
DESCRIBE VIEW, DIRECTION, ETC.		

View from Sheridan Avenue across Cavalry Parade Field in a southwesterly direction. Construction: Bldg No. 39, 1886; Bldg 38, 1887 and Bldg No. 146, 1903, all were constructed for Cavalry Barracks.

(See Continuation Sheet)

PROPERTY OF THE NATIONAL REGISTER

Ecteda Pl 70 11#



FORM 10-301 A (6/72)

UNITED STATES DEPARTMENT OF THE INTERIOR NATIONAL PARK SERVICE

NATIONAL REGISTER OF HISTORIC PLACES PROPERTY PHOTOGRAPH FORM

(Type all entries - attach to or enclose with photograph)

1. NAME		
COMMON	arters Academic Building, Cavalry School	NUMERIC CODE (Assigned by NPS) MAY 1 1974
2. LOCATION		144-
Kansas	COUNTY Geary	Junction City
STREET AND NUMBER		
4 miles northeast of Junc	tion City on Kansas Hwy K-18	
3. PHOTO REFERENCE	1,20	
Audio-Visual Division Director of Com-Elec	DATE 974	Audio-Visual Division Director of Com-Elec
Fort Riley, Kansas	Unknown	Fort Riley, Kansas
4. IDENTIFICATION		:
DECODINE WEW DIDECTION FOR		

View from Henry Avenue in an easterly direction. Constructed in 1940 as an Academic Building and has been used as a headquarters building since 1950 (approx).

(See Continuation Sheet)

PROPERTY OF THE NATIONAL REGISTER

Ecteda Pl 70 SIE



UNITED STATES DEPARTMENT OF THE INTERIOR

NATIONAL REGISTER OF HISTORIC PLACES PROPERTY PHOTOGRAPH FORM

(Type all entries - attach to or enclose with photograph)

1. NAME		
Building No. 30, Cavalry	Old Post Hospital	NUMERIC CODE (Assigned by NPS)
Museum	01d Post Headquarters	20-061 MAY 1 1974
2. LOCATION		
STATE	COUNTY	TOWN
Kansas	Geary	Junction City
STREET AND NUMBER	(D. A.)	`
4 miles northeast of Junct	ion City on Kansas Hwy K-18	
3. PHOTO REFERENCE	A, 6/192	
Audio-Visual Division Director of Com-Elec	DATE REGIONAL	Ättatio Total Division Director of Com-Elec
Fort Riley, Kansas	1956	Fort Riley, Kansas
4. IDENTIFICATION	V4.57	

DESCRIBE VIEW, DIRECTION, ETC.

View from Sheridan Avenue in a southerly direction. Constructed in 1855 as Original Hospital of the Post; converted in 1890 to Post Headquarters; briefly after WWII the library, and since 1957 the U. S. Cavalry Museum.

(See Continuation Sheet)

PROPERTY OF THE NATIONAL REGISTER

teteda PI ta EIH



FORM 10-301 A (6/72)

UNITED STATES DEPARTMENT OF THE INTERIOR NATIONAL PARK SERVICE

NATIONAL REGISTER OF HISTORIC PLACES PROPERTY PHOTOGRAPH FORM

(Type all entries - attach to or enclose with photograph)

1. NAME		
Building No. 34, NCO Academy (Wainwright Hall)	Barracks & Mess and before that Academic Bldg, Cav Sch	20-061 MAY 1 1974
2. LOCATION		
STATE	COUNTY	TOWN
Kansas	Geary	Junction City
STREET AND NUMBER	MECEIVED 3	
4 miles northeast of Junction	City on Kansas Hwy 4K418	
3. PHOTO REFERENCE	TATION TO	
Audio-Visual Division Director of Com-Elec Fort Riley, Kansas	1956 REGISTE	Audio-Visual Division Director of Com-Elec Fort Riley, Kansas
4 IDENTIFICATION		,

DESCRIBE VIEW, DIRECTION, ETC.

View from Sheridan Avenue in a southerly direction. Constructed in 1946 as an Academic Building and is currently used as the Fifth Army NCO Academy.

(See Continuation Sheet)

PROPERTY OF THE NATIONAL REGISTER

15 of 19 photos



UNITED STATES DEPARTMENT OF THE INTERIOR NATIONAL PARK SERVICE

NATIONAL REGISTER OF HISTORIC PLACES PROPERTY PHOTOGRAPH FORM

(Type all entries - attach to or enclose with photograph)

1. NAME			
Building No. 24, Quarters	Custer's Home,	NUMERIC CODE (Assigned by NPS)	
Nos. 24-A ε 24-B	Quarters No. 24-A	20-061 MAY 1 1974	
2. LOCATION			
Kansas	Geary	Junction City	
STREET AND NUMBER		A	
4 miles northeast of Juncti	ion City on Kansas Hwy K-18		
3. PHOTO REFERENCE			
Audio-Visual Division Director of Com-Elec Fort Riley, Kansas	1963 NATIONAL	Audio-Visual Division Director of Com-Elec Fort Riley, Kansas	
4 IDENTIFICATION			

DESCRIBE VIEW, DIRECTION, ETC.

View from Sheridan Avenue in a northeasterly direction. Constructed in 1855 for Double Officers Quarters and currently used for Company Grade Officer's Quarters. Quarters 24-A was General Custer's quarters during his assignment at Fort Riley after the Civil War.

(See Continuation Sheet)

PROPERTY OF THE NATIONAL REGISTER

2010/19 PI 70 61#



UNITED STATES DEPARTMENT OF THE INTERIOR NATIONAL PARK SERVICE

NATIONAL REGISTER OF HISTORIC PLACES PROPERTY PHOTOGRAPH FORM

(Type all entries - attach to or enclose with photograph)

1. NAME			
COMMON	AND/OR HISTORIC	NUMERIC CODE (Assigned by NPS) 20-061 MAY 1 1974	
Forsyth Avenue	Forsyth Avenue/Officers Row		
2. LOCATION			
STATE	COUNTY	TOWN	
Kansas	Geary	Junction City	
STREET AND NUMBER	- A A 3 3	<u> </u>	
	14 CFIVED		
4 miles northeast of Juncti	on City on Kansas Hwy K-18	il and the second	
3. PHOTO REFERENCE	NATE 6192		
PHOTO CREDIT Audio-Visual Division Director of Com-Elec	DATE PEGISIVA	Audio-Visual Division Director of Com-Elec	
Fort Riley, Kansas	Unknown	Fort Riley, Kansas	
4. IDENTIFICATION	1111 111		
DESCRIBE VIEW, DIRECTION, ETC.			
View from Old Trooper Monum	ent northerly to Commander's Qu	uarters. Building No. 1.	
	,	,	
(See Continuation Sheet)			

PROPERTY OF THE NATIONAL REGISTER

#18 of 19 photos



FORM 10-301-A (6/72)

UNITED STATES DEPARTMENT OF THE INTERIOR NATIONAL PARK SERVICE

NATIONAL REGISTER OF HISTORIC PLACES PROPERTY PHOTOGRAPH FORM


(Type all entries - attach to or en close with photograph)

1. NAME			
Quarters No. 1, Building No.	AND/OR HISTORI	C	NUMERIC CODE (Assigned by NPS)
Commander's Quarters	None		20-061 MAY 1 1974
2. LOCATION			
STATE .	COUNTY		TOWN
Kansas	Geary		Junction City .
STREET AND NUMBER	C: 1 1 1 1 1 1 1 1 1 1 1 1 1 1 1 1 1 1 1	RECEIVED	
4 miles northeast of Junction	City on Kan	sas Hwy (K+10)	16.
3. PHOTO REFERENCE	lo.	APR 2	
Audio-Visual Division Director of Com-Elec	DATE	NATIONS!	Audio-Visual Division Director of Com-Elec
Fort Riley, Kansas	Unknown	REGIST	Fort Rilev. Kansas
4. IDENTIFICATION			,
DESCRIBE VIEW, DIRECTION, ETC.		Commence of	

View from Barry Avenue in a northeasterly direction. Constructed in 1887 for Commanding Officer's Quarters. The commander's quarters looks down 'Officers Row' in a southerly direction toward 'Old Trooper Monument'.

(See Continuation Sheet)

PROPERTY OF THE NATIONAL REGISTER



Custer's Home, Building #24, Fort Riley, Kensas, looking Northeast.

Prank W. Frasure, DAC Post Photographic Lab Fort Riley, Kansas 20 June 69


plication or communical use of this cotograph requires release by a U. S. way Information Officer. Credit



Custer's Home, Building #24, Fort Riley, Kansas, looking Southwest.

Frank V. Frasure, DAC Post Photographic Lab Fort Riley, Kansas 20 June 68

mulication or commercial use of this contograph requires release by a U. S. ray Information Officer. Credit



Custer's Home, Building #24, Fort Riley, Kansas, looking North.

Frank W. Frasure, DAC Post Photographic Lab Fort Riley, Kansas 20 June 68

photograph requires release by a U. S. Army Information Officer. Credit



Custer's Home, Building #24, Fort Riley, Komsas, looking North.

Frank W. Frasure, DAC Post Photographic Lab Fort Riley, Kansas 20 June 68

ablication or commercial use of this botograph requires release by a U. S. Rmy Information Officer. Credit



Custer's Home, Building #24, Fort Biley, Kansas, looking North.

Frank V. Frasure, DAC Post Photographic Lab Fort Riley, Kansas 20 June 68

habitoation or commercial use of this photograph requires release by a U. S. Army Information Officer. Credit



14040-1942-3292/AL68-

Custer's Home, Building #24, Fort Riley, Kansas, looking Northwest.

Frank W. Frasure, DAC Post Photographic Lab Fort Riley, Kansas 20 June 68


cublication or commercial use of this provingraph requires release by a U. S. Trmy Information Officer. Credit



Custer's Home, Building #24, Fort Riley, Kansas, looking North.

Frank W. Frasure, DAG-Post Photographic Lab Fort Riley, Kansas 20 June 68

Publication or commercial use of this photograph requires release by a U. S. Army Information Officer. Credit



Custer's Home, Building 324, Fort Riley, Easses, looking South.

Frank W. Frasure, DAC Post Photographic Lab Fort Riley, Kansas

20 June 68

ablication or commercial use of this aptograph requires release by a U. S. The Information Officer. Credit 3. S. Army Photograph".