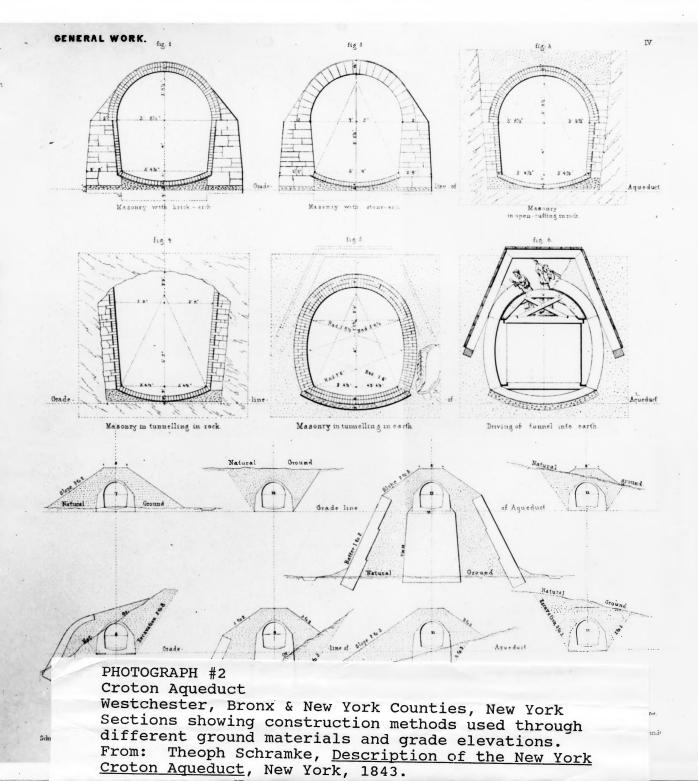
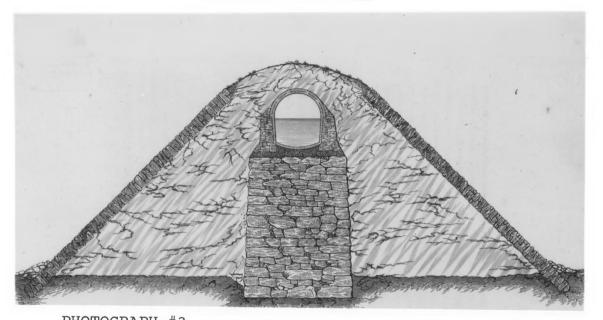



Westchester, Bronx & New York Counties, New York Hydrographic map showing the route of the Aqueduct and an elevation profile of the Manhattan portion. From: Theoph Schramke, <u>Description of the New York Croton Aqueduct</u>, New York, 1843.






PHOTOGRAPH #3
Croton Aqueduct
Westchester, Bronx & New York Counties, New York
Section showing typical bermed construction of Aqueduct
foundation and conduit.

From: F.B. Tower, <u>Illustrations of the Croton</u> <u>Aqueduct</u>, New York, Wiley and Putnam, 1843.




Ossining Vicinity, New York
Indian Creek culvert passing beneath the Aqueduct near
Reservoir and Quaker Bridge Roads.

Jack Boucher, 1978, HAER Photo No. NY-108-4.

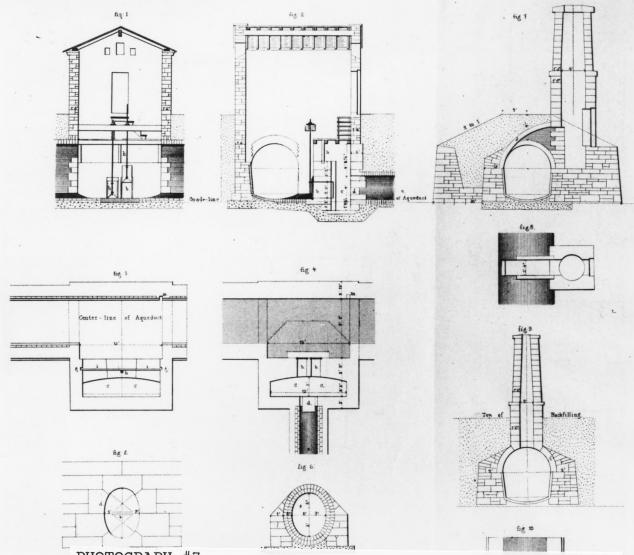


Croton Aqueduct Ossining, New York Ventilator Shaft No. 9 at Spring Street and Everett Avenue.

Jack Boucher, 1978, HAER Photo No. NY-111-1.




Croton Aqueduct
Briarcliff Manor, New York
Ventilator Shaft No. 10, north of Scarborough Road.
Jack Boucher, 1978, HAER Photo No. NY-207-1.



PHOTOGRAPH #7 Croton Aqueduct

Westchester, Bronx & New York Counties, New York Sections showing typical construction of the Aqueduct's waste weirs and ventilator shafts.


From: Theoph Schramke, <u>Description of the New York</u> <u>Croton Aqueduct</u>, New York, 1843.




Croton Aqueduct
Irvington, New York


Ventilator Shaft No. 18 (with access door), south of Main Street.

Jack Boucher, 1978, HAER Photo No. NY-208-1.

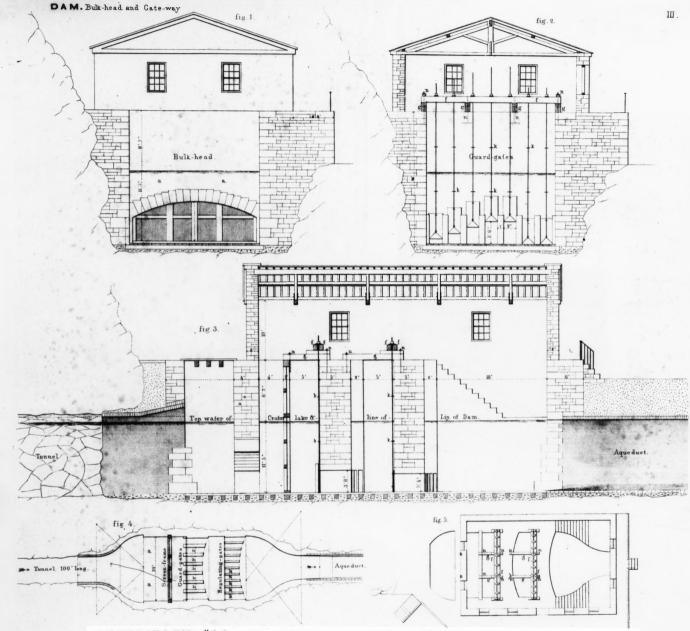


Croton Aqueduct
Ossining, New York
Western elevation of the waste weir atop the Aqueduct
and its discharge conduit at Snowden Avenue and Van
Wyck Street in Ossining.
Jack Boucher, 1978, HAER Photo No. NY-109-4.





PHOTOGRAPH #11
Croton Aqueduct
Croton, New York
Engraving of the (now submerged) Croton dam and gatehouse.
From: F.B. Tower, <u>Illustrations of the Croton Aqueduct</u>, New York, Wiley and Putnam, 1843.




PHOTOGRAPH #12 Croton Aqueduct Croton, New York


Croton, New York Sections and plans of the (now submerged) Croton dam

gatehouse.
From: Theoph Schramke, <u>Description of the New York</u>
<u>Croton Aqueduct</u>, New York, 1843.


Schramke.

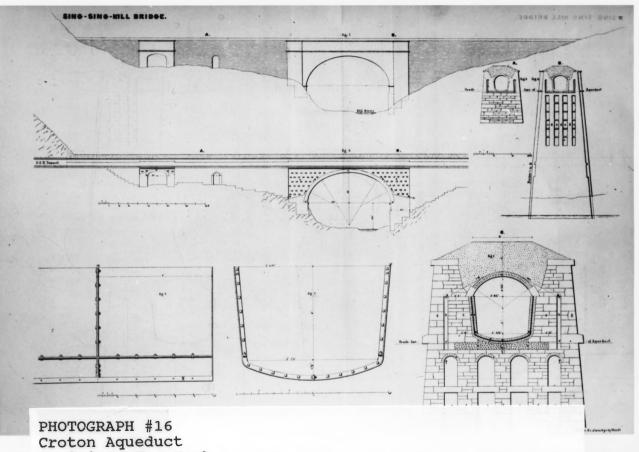
c & pr by Mundi






PHOTOGRAPH #14
Croton Aqueduct
Ossining, New York
Engraving of Sing-Sing Kill Bridge, showing the
existing bridges the Aqueduct was required to cross.
From: F.B. Tower, <u>Illustrations of the Croton</u>
Aqueduct, New York, Wiley and Putnam, 1843.







Ossining, New York
Sections of Sing-Sing Kill Bridge showing iron lining
and hollow space internal construction.
From: Theoph Schramke, <u>Description of the New York</u>

Croton Aqueduct, New York, 1843.





and the Station Road and Jewells Brook culvert arches. Jack Boucher, 1978, HAER Photo No. NY-114-6.



PHOTOGRAPH #21
Croton Aqueduct
Bronx and Manhattan, New York
Aerial view of the Aqueduct's High Bridge crossing the
Harlem River from the Bronx (foreground) to Manhattan.
Note High Bridge Water Tower left of center.
Jack Boucher, 1978.

