







Form No. 10-301a. (Rev. 10-74) UNITED STATES DEPARTMENT OF THE INTERIOR FOR NPS USE ONLY **NATIONAL PARK SERVICE** NATIONAL REGISTER OF HISTORIC PLACES RECIEVED PROPERTY PHOTOGRAPH FORM DATE ENTERED SEE INSTRUCTIONS IN HOW TO COMPLETE NATIONAL REGISTER FORMS TYPE ALL ENTRIES -- ENCLOSE WITH PHOTOGRAPH NAME Downtown Atlanta Historic District HISTORIC AND/OR COMMON **LOCATION** 

Atlanta CITY, TOWN

**PHOTO CREDIT** 

NEGATIVE FILED AT

**PHOTO REFERENCE** 

VICINITY OF

**DATE OF PHOTO** Historic Preservation Section

Georgia Department of Natural Resources

STATE Georgia

IDENTIFICATION

DESCRIBE VIEW, DIRECTION, ETC. IF DISTRICT, GIVE BUILDING NAME & STREET

David Kaminsky

Georgia Railroad Freight Depot

PHOTO NO.

COUNTY Fulton

February, 1976

Three-quarter view from the southwest



Form No. 10-301a (Rev. 10-74)	
UNITED STATES DEPARTMENT OF THE INTERIOR NATIONAL PARK SERVICE	FOR NPS USE ONLY
NATIONAL REGISTER OF HISTORIC PLACES PROPERTY PHOTOGRAPH FORM	RECIEVED
	DATE ENTERED .
SEE INSTRUCTIONS IN HOW TO COMPLETE NAT  TYPE ALL ENTRIES ENCLOSE WITH P  NAME  HISTORIC Downtown Atlanta Historic Distri	HOTOGRAPH
AND/OR COMMON	
<b>IDENTIFY</b>	
city town · Atlanta — Vicinity of	STATEGeorgia COUNTY Fultor.
PHOTO REFERENCE	
рното сперіт David Kaminsky	DATE OF PHOTO February, 1976
NEGATIVE FILED AT Historic Preservation Section	agoumo og

**IDENTIFICATION** 

DESCRIBE VIEW, DIRECTION, ETC. IF DISTRICT, GIVE BUILDING NAME & STREET L and N Terminal Building

View looking north

PHOTO NO.



Form No. 10-301a (Rev. 10-74) UNITED STATES DEPARTMENT OF THE INTERIOR FOR NES USE ONLY **NATIONAL PARK SERVICE** RECIEVED NATIONAL REGISTER OF HISTORIC PLACES PROPERTY PHOTOGRAPH FORM DATE ENTERED SEE INSTRUCTIONS IN HOW TO COMPLETE NATIONAL REGISTER FORMS . TYPE ALL ENTRIES -- ENCLOSE WITH PHOTOGRAPH NAME Downtown Atlanta Historic District HISTORIC AND/OR COMMON LOCATION CITY, TOWN VICINITY OF stateGeorgia. COUNTY Fulton Atlanta

February, 1976

PHOTO REFERENCE

David Kaminsky NEGATIVE FILED AT Historic Preservation Section

· Georgia Department of Natural Resources

DATE OF PHOTO

## DENTIFICATION

PHOTO CREDIT

DESCRIBE VIEW, DIRECTION, ETC. IF DISTRICT, GIVE BUILDING NAME & STREET No. 50-52 Alabama Street

PHOTO NO 3a

North facade, lower level.



Form No. 10-301a (Rev. 10-74)		3 -
UNITED STAT	IES DEPARTMENT OF THE INTERIOR NATIONAL PARK SERVICE	FOR NPS USE ONLY
•	EGISTER OF HISTORIC PLACES TY PHOTOGRAPH FORM	RECIEVED
IKOIEA	ATT THO TOGRALITY ORIVI	DATE ENTERED
SEE	INSTRUCTIONS IN HOW TO COMPLETE NA TYPE ALL ENTRIES ENCLOSE WITH	
NAME HISTORIC	Downtown Atlanta Historic Dist	rict
AND/OR COMMON		
LOCATION	1	
CITY. TOWN	AtlantaVICINITY OF	STATE Georgia county Fult
PHOTORI	FERENCE	CONTROL CONCERNMENT OF THE WINDOWS AND ARREST TO HAVE THE STREET OF THE
PHOTO CREDIT	David Kaminsky	DATE OF PHOTO February, 19
NEGATIVE FILED AT	Historic Preservation Section Georgia Department of Natural	Resources
IDENTIFIC	ATION	
. Nos.	ction.etc.if district. give building name & street 54-56 Alabama Street th facade, lower level	е рното NO. 3b



Form No. 10-301a (Rev. 10-74) UNITED STATES DEPARTMENT OF THE INTERIOR FOR NPS USE ONLY **NATIONAL PARK SERVICE** RECIEVED NATIONAL REGISTER OF HISTORIC PLACES PROPERTY PHOTOGRAPH FORM DATE ENTERED SEE INSTRUCTIONS IN HOW TO COMPLETE NATIONAL REGISTER FORMS TYPE ALL ENTRIES -- ENCLOSE WITH PHOTOGRAPH NAME Downtown Atlanta Historic District HISTORIC AND/OR COMMON LOCATION county Fulton **STATE**Georgia CITY, TOWN VICINITY OF Atlanta PHOTO REFERENCE DATE OF PHOTO **PHOTO CREDIT** February, 1976 David Kaminsky

### Georgia Department of Natural Resources

**NEGATIVE FILED AT** 

Historic Preservation Section

PHOTO NO. 30

**IDENTIFICATION** DESCRIBE VIEW, DIRECTION, ETC. IF DISTRICT, GIVE BUILDING NAME & STREET Nos. 50-52. 54-56 Alabama Street

North facades, viaduct level



orm No. 10-301a Rev. 10-74)		
UNITED STATES DEPARTMENT NATIONAL PARK SEI		FOR NPS USE ONLY
NATIONAL REGISTER OF I PROPERTY PHOTOG		DATE ENTERED
	N HOW TO COMPLETE NTRIES ENCLOSE WI	NATIONAL REGISTER FORMS TH PHOTOGRAPH
NAME  HISTORIC DOWNTOWN Atla	anta Historic Dis	strict
AND/OR COMMON		
LOCATION  city.town · Atlanta	VICINITY OF	state Georgia cou
PHOTO REFERENCE		

**PHOTO CREDIT** 

**NEGATIVE FILED AT** 

David Kaminsky

COUNTY Fulton

DATE OF PHOTO February,

Historic Preservation Section Georgia Department of Natural Resources



IDENTIFICATION DESCRIBE VIEW, DIRECTION, ETC. IF DISTRICT, GIVE BUILDING NAME & STREET

Old Tripod Paint Company Building, Alabama Street North facade, lower level



(Rev. 10-74) UNITED STATES DEPARTMENT OF THE INTERIOR FOR NPS USE ONLY **NATIONAL PARK SERVICE** RECIEVED NATIONAL REGISTER OF HISTORIC PLACES PROPERTY PHOTOGRAPH FORM DATE ENTERED SEE INSTRUCTIONS IN HOW TO COMPLETE NATIONAL REGISTER FORMS TYPE ALL ENTRIES -- ENCLOSE WITH PHOTOGRAPH NAME Downtown Atlanta Historic District HISTORIC AND/OR COMMON LOCATION CITY, TOWN \_VICINITY OF STATE Georgia COUNTY Fulton Atlanta PHOTO REFERENCE

## **NEGATIVE FILED AT**

IDENTIFICATION

### **PHOTO CREDIT**

Form No. 10-301a

David Kaminsky

DATE OF PHOTO

February, 1976

PHOTO NO 52

Lower level

DESCRIBE VIEW, DIRECTION, ETC. IF DISTRICT, GIVE BUILDING NAME & STREET

Historic Preservation Section Georgia Department of Natural Resources

Block Building, Alabama and Pryor Streets, southeast corner



Form No. 10-301a (Rev. 10-74) UNITED STATES DEPARTMENT OF THE INTERIOR **NATIONAL PARK SERVICE** NATIONAL REGISTER OF HISTORIC PLACES

RECIEVED

PROPERTY PHOTOGRAPH FORM

TYPE ALL ENTRIES -- ENCLOSE WITH PHOTOGRAPH

DATE ENTERED

FOR NPS USE ONLY

SEE INSTRUCTIONS IN HOW TO COMPLETE NATIONAL REGISTER FORMS

NAME

Downtown Atlanta Historic District

HISTORIC AND/OR COMMON

LOCATION

Atlanta

VICINITY OF

CITY, TOWN

PHOTO CREDIT

**PHOTO REFERENCE** 

David Kaminsky

**NEGATIVE FILED AT** 

Historic Preservation Section Georgia Department of Natural Resources

IDENTIFICATION

DESCRIBE VIEW, DIRECTION, ETC. IF DISTRICT, GIVE BUILDING NAME & STREET Block Building, Alabama and Pryor Streets, southeast corner

Three-quarter view looking southeast, viaduct level

STATE Georgia

**DATE OF PHOTO** 

COUNTY Full ton

February, 1976

рното по 55



Form No. Rev. 10-	10-301a 74)
	UNITED STATES DEPARTMENT OF THE INTERIOR
	NATIONAL PARK SERVICE
N.	ATIONAL REGISTER OF HISTORIC PLA

**PECIEVED** CES

FOR NES USE ONLY

DATE ENTERED

#### SEE INSTRUCTIONS IN HOW TO COMPLETE NATIONAL REGISTER FORMS TYPE ALL ENTRIES -- ENCLOSE WITH PHOTOGRAPH

PROPERTY PHOTOGRAPH FORM

### NAME

HISTORIC

AND/OR COMMON

CITY, TOWN

PHOTO CREDIT

**NEGATIVE FILED AT** 

Downtown Atlanta Historic District

LOCATION

Atlanta VICINITY OF

state Georgia COUNTY Fulton

### PHOTO REFERENCE

David Kaminsky

Historic Preservation Section

DATE OF PHOTO February, 1976

Georgia Department of Natural Resources



DESCRIBE VIEW, DIRECTION, ETC. IF DISTRICT, GIVE BUILDING NAME & STREET PHOTO NO. 7 Gate City National Bank Building, Alabama and Pryor Streets, southwest corner Extant ground level facades, looking southwest



Form No. 10-301a (Rev. 10-74)  UNITED STATES DEPARTMENT OF THE INTERIOR  NATIONAL PARK SERVICE	FOR NPS USE ONLY			
NATIONAL REGISTER OF HISTORIC PLACES PROPERTY PHOTOGRAPH FORM	RECIEVED  DATE ENTERED			, atr
SEE INSTRUCTIONS IN HOW TO COMPLETE NAT TYPE ALL ENTRIES ENCLOSE WITH P			RFORMS	
NAME HISTORIC Downtown Atlanta Historic Dist	rict		ŠAL,	
LOCATION  dity. town Atlantavicinity of	STATE	Georgi	a county	Fulton
PHOTO REFERENCE  PHOTO CREDIT David Kamingky	DATE O	<b>F</b> РНОТО	Februar	7. 1976

### **PHOTO CREDIT**

**IDENTIFICATION** 

NEGATIVE FILED AT

Hotel Jackson (Bentley), Alabama and Pryor Streets, northeast corner

Historic Preservation Section

Georgia Department of Natural Resources

David Kaminsky

DESCRIBE VIEW, DIRECTION, ETC. IF DISTRICT, GIVE BUILDING NAME & STREET

Three-quarter view, looking northeast, lower level

PHOTO NO. Ba



UNITED STATES DEPARTMENT OF THE INTERIOR NATIONAL PARK SERVICE	FOR NPS USE ONLY RECIEVED  DATE ENTERED		
NATIONAL REGISTER OF HISTORIC PLACES PROPERTY PHOTOGRAPH FORM			
SEE INSTRUCTIONS IN HOW TO COMPLETE NAT  TYPE ALL ENTRIES ENCLOSE WITH P  NAME			
HISTORIC Downtown Atlanta Historic Dist	rict		
	rict		

# PHOTO REFERENCE

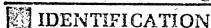
David Kaminsky

**DATE OF PHOTO** 

February, 1976

PHOTO NO.

Historic Preservation Section Georgia Department of Natural Resources



**PHOTO CREDIT** 

DESCRIBE VIEW, DIRECTION, ETC. IF DISTRICT, GIVE BUILDING NAME & STREET Hotel Jackson (Bentley). Alabama and Pryor Street, northeast corner

Three-quarter view, looking northeast, viaduct level



Form No. 10-301a (Rev. 10-74) UNITED STATES DEPARTMENT OF THE INTERIOR FOR NPS USE ONLY **NATIONAL PARK SERVICE** RECIEVE NATIONAL REGISTER OF HISTORIC PLACES PROPERTY PHOTOGRAPH FORM DATE ENTERED SEE INSTRUCTIONS IN HOW TO COMPLETE NATIONAL REGISTER FORMS TYPE ALL ENTRIES -- ENCLOSE WITH PHOTOGRAPH NAME HISTORIC Downtown Atlanta Historic District AND/OR COMMON LOCATION county Fulton STATE Georgia Atlanta CITY, TOWN VICINITY OF PHOTO REFERENCE PHOTO CREDIT David Kaminsky February, 1976 **DATE OF PHOTO** Historic Preservation Section


Georgia Department of Natural Resources

### IDENTIFICATION

**NEGATIVE FILED AT** 

West facades

DESCRIBE VIEW, DIRECTION, ETC. IF DISTRICT, GIVE BUILDING NAME & STREET Atlanta Fixture and Sales Company Buildings. Pryor Street



Form No. 10-301a (Rev. 10-74)

> UNITED STATES DEPARTMENT OF THE INTERIOR NATIONAL PARK SERVICE

#### NATIONAL REGISTER OF HISTORIC PLACES PROPERTY PHOTOGRAPH FORM

RECIEVED

FOR NPS USE ONLY

DATE ENTERED

SEE INSTRUCTIONS IN HOW TO COMPLETE NATIONAL REGISTER FORMS TYPE ALL ENTRIES -- ENCLOSE WITH PHOTOGRAPH



#### NAME

Downtown Atlanta Historic District

HISTORIC

AND/OR COMMON

same



#### LOCATION

CITY. TOWN Atlanta

VICINITY OF

STATE Georgia

DATE OF PHOTO

March, 1976

COUNTYFulton

#### PHOTO REFERENCE David Kaminsky PHOTO CREDIT

Historic Preservation Section

Georgia Department of Natural Resources

DENTIFICATION


DESCRIBE VIEW, DIRECTION, ETC. IF DISTRICT, GIVE BUILDING NAME & STREET

Eiseman Building, Peachtree Street, South (Whitehall)

PHOTO NO

**NEGATIVE FILED AT** 

East facade



Form No. 10-301a (Rev. 10-74) UNITED STATES DEPARTMENT OF THE INTERIOR FOR NPS USE ONLY **NATIONAL PARK SERVICE** RECIEVED NATIONAL REGISTER OF HISTORIC PLACES PROPERTY PHOTOGRAPH FORM DATE ENTERED SEE INSTRUCTIONS IN HOW TO COMPLETE NATIONAL REGISTER FORMS TYPE ALL ENTRIES -- ENCLOSE WITH PHOTOGRAPH NAME

HISTORIC

CITY, TOWN

Downtown Atlanta Historic District

AND/OR COMMON

LOCATION

Atlanta

STATE Georgia

Fulton

PHOTO REFERENCE **PHOTO CREDIT** 

David Kaminsky

Historic Preservation Section

DATE OF PHOTO

February, 1976

**NEGATIVE FILED AT** 


Georgia Department of Natural Resources

DENTIFICATION

**DESCRIBE VIEW. DIRECTION, ETC. IF DISTRICT, GIVE BUILDING NAME & STREET** Century (Atlanta National Bank) Building, Peachtree Street, South (Whitehall) Three-quarter view, looking northeast

PHOTO NO

Northeast corner, Alabama St



Form No. 10-301a (Rev. 10-74)		
UNITED STA	TES DEPARTMENT OF THE INTERIOR NATIONAL PARK SERVICE	FOR NFS USE ONLY
	EGISTER OF HISTORIC PLACES	RECIEVED  DATE ENTERED
SE	E INSTRUCTIONS IN HOW TO COMPLETE N.  TYPE ALL ENTRIES ENCLOSE WITH	
NAME HISTORIC	Downtown Atlanta Historic Dis	trict
LOCATION		
CITY, TOWN •	Atlantavicinity of	STATE Georgia county Fulton
PHOTO RE	FERENCE	
PHOTO CREDIT	David Kaminsky	DATE OF PHOTO February, 1976
NEGATIVE FILED AT	Historic Preservation Section Georgia Department of Natural	
IDENTIFIC	CATION Pot Co	revalled in foreground
	ection etc. if district. Give building NAME & STREET (Mark) Building. Feachtree Street. So	PHOTO NO. 12 uth (Whitehall), southeast corner

Alabama Street

Three-quarter view, looking southeast



Form No. 10-301a (Rev. 10-74) UNITED STATES DEPARTMENT OF THE INTERIOR FOR NPS USE ONLY **NATIONAL PARK SERVICE** RECIEVED NATIONAL REGISTER OF HISTORIC PLACES PROPERTY PHOTOGRAPH FORM DATE ENTERED SEE INSTRUCTIONS IN HOW TO COMPLETE NATIONAL REGISTER FORMS . TYPE ALL ENTRIES -- ENCLOSE WITH PHOTOGRAPH NAME HISTORIC Downtown Atlanta Historic District AND/OR COMMON LOCATION CITY, TOWN **STATE**Georgia VICINITY OF Atlanta **PHOTO REFERENCE** 

COUNTY

David Kaminsky DATE OF PHOTO

February, 1976

(Whitehall)

Historic Preservation Section

## **NEGATIVE FILED AT**

East facade

IDENTIFICATION

PHOTO CREDIT

### Georgia Department of Natural Resources

DESCRIBE VIEW, DIRECTION, ETC. IF DISTRICT, GIVE BUILDING NAME & STREET

Bass Department Store (Mary Jane Shoes) Building, Peachtree Street, South







Form No. 10-301a (Rev. 10-74) UNITED STATES DEPARTMENT OF THE INTERIOR FOR NPS USE CNLY **NATIONAL PARK SERVICE** RECIEVED NATIONAL REGISTER OF HISTORIC PLACES PROPERTY PHOTOGRAPH FORM DATE ENTERED

NAME

HISTORIC Downtown Atlanta Historic District

LOCATION

PHOTO CREDIT

AND/OR COMMON

CITY, TOWN

**PHOTO REFERENCE** 

Atlanta

David Kaminsky

NEGATIVE FILED AT Historic Preservation Section

VICINITY OF

SEE INSTRUCTIONS IN HOW TO COMPLETE NATIONAL REGISTER FORMS. TYPE ALL ENTRIES -- ENCLOSE WITH PHOTOGRAPH

**DATE OF PHOTO** 

**STATE** Georgia

February, 1976


county Fulton

Georgia Department of Natural Resources

DENTIFICATION

DESCRIBE VIEW DIRECTION ETC. IF DISTRICT. GIVE BUILDING NAME & STREET RICH'S (W.T. Grant) Building, Peachtree Street, South(Whitehall)

West facade



Form No. 10-301a (Rev. 10-74) UNITED STATES DEPARTMENT OF THE INTERIOR FOR NPS USE ONLY **NATIONAL PARK SERVICE** RECIEVED NATIONAL REGISTER OF HISTORIC PLACES PROPERTY PHOTOGRAPH FORM DATE ENTERED SEE INSTRUCTIONS IN HOW TO COMPLETE NATIONAL REGISTER FORMS TYPE ALL ENTRIES -- ENCLOSE WITH PHOTOGRAPH NAME Downtown Atlanta Historic District HISTORIC

AND/OR COMMON



PHOTO CREDIT

**NEGATIVE FILED AT** 

Atlanta

David Kaminsky

VICINITY OF

STATE Georgia

DATE OF PHOTO

February, 1976

Historic Preservation Section

**PHOTO REFERENCE** 

Georgia Department of Natural Resources

DESCRIBE VIEW, DIRECTION, ETC. IF DISTRICT, GIVE BUILDING NAME & STREET

Fulton

Nos. 76-80 Peachtree Street. South (Whitehall) West facades

IDENTIFICATION



Form No. 10-301a (Rev 10-74) UNITED STATES DEPARTMENT OF THE INTERIOR NATIONAL PARK SERVICE

NATIONAL REGISTER OF HISTORIC PLACES PROPERTY PHOTOGRAPH FORM

FOR NPS USE ONLY

RECIEVED

DATE ENTERED

SEE INSTRUCTIONS IN HOW TO COMPLETE NATIONAL REGISTER FORMS

NAME

Downtown Atlanta Historic District

TYPE ALL ENTRIES -- ENCLOSE WITH PHOTOGRAPH

HISTORIC

LOCATION

AND/OR COMMON

CITY, TOWN

NEGATIVE FILED AT

Atlanta

VICINITY OF

**DATE OF PHOTO** 

STATE Georgia

February, 1976

PHOTO NO 17

PHOTO REFERENCE

PHOTO CREDIT David Kaminsky

Historic Preservation Section

Georgia Department of Natural Resources

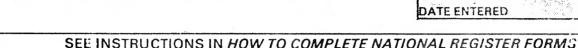
**IDENTIFICATION** 

DESCRIBE VIEW, DIRECTION, ETC. IF DISTRICT, GIVE BUILDING NAME & STREET

Peachtree Street, South (Whitehall), west side of street, looking northwest from Hunter Street toward Eiseman Building.



Form No. 10-301a (Rev 10-74) UNITED STATES DEPARTMENT OF THE INTERIOR FOR NPS USE ONLY **NATIONAL PARK SERVICE** RECIEVED NATIONAL REGISTER OF HISTGRIC PLACES PROPERTY PHOTOGRAPH FORM DATE ENTERED



NEGATIVE FILED AT Georgia Department of Natural Resources

TYPE ALL ENTRIES -- ENCLOSE WITH PHOTOGRAPH NAME

Downtown Atlanta Historic District HISTORIC

AND/OR COMMON LOCATION

CITY, TOWN

Atlanta

STATE

Georgia COUNTY

Fulton

PHOTO REFERENCE PHOTO CREDIT Randolph C. Marks

Historic Preservation Section

VICINITY OF

October, 1975

DENTIFICATION

of Alabama Street

DATE OF PHOTO

18. DESCRIBE VIEW, DIRECTION ETC. IF DISTRICT, GIVE BUILDING NAME & STREET LINE TO Underbround Atlanta showing Viaduct and ground levels PHOTO NO.



Form No. 10-301a (Rev. 10-74)

UNITED STATES DEPARTMENT OF THE INTERIOR NATIONAL PARK SERVICE

# NATIONAL REGISTER OF HISTORIC PLACES PROPERTY PHOTOGRAPH FORM

FOR NPS USE ONLY

RECIEVED

DATE ENTERED

## SEE INSTRUCTIONS IN HOW TO COMPLETE NATIONAL REGISTER FORMS TYPE ALL ENTRIES -- ENCLOSE WITH PHOTOGRAPH



HISTORIC

Downtown Atlanta Historic District

AND/OR COMMON



CITY. TOWN Atlanta

\_\_\_\_VICINITY OF

stateGeorgia

countyFulton



PHOTO CREDIT Sketch by Richard Rothman

DATE OF PHOTO October, 1976

**NEGATIVE FILED AT** 



DESCRIBE VIEW, DIRECTION, ETC. IF DISTRICT. GIVE BUILDING NAME & STREET Cutaway view of Alabama Street viaduct



MAY 1 3 1980

JUL 24 1981

Negatives filed: Georgia Department of Natural Resources Date: January, 1980 43 Description: 1 of 16. Alabama Street (viaduct level) from Central Avenue (viaduct level);

photographer facing west.



#### MAY 1 3 1980

UNDERGROUND ATLANTA HISTORIC DISTRICT Atlanta, Fulton County, Georgia

Photographer: James R. Lockhart Negatives filed: Georgia Department of Natural Resources Date: January, 1980 43 Description: 2 of 16. Alabama Street at Pryor Street (viaduct level); photographer facing west.

JUL 24 198



UNDERGROUND ATLANTA HISTORIC DISTRICT Atlanta, Fulton County, Georgia

Photographer: James R. Lockhart

Negatives filed: Georgia Department of
Natural Resources

Date: January, 1980 /3

Description: 3 of 10. Alabama Street at Pryor

south.

Street (viaduct level); photographer facing

L 24 198



## UNDERGROUND ATLANTA HISTORIC DISTRICT Atlanta, Fulton County, Georgia

Photographer: James R. Lockhart Negatives filed: Georgia Department of Natural Resources Date: January, 1980 43 Description: 4 of 16. Alabama Street at Peachtree Street (viaduct level); photographer facing south.

JUL 2 4 1980

MAY 1 3 1980



MAY : 3 1980
UNDERGROUND ATLANTA HISTORIC DISTRICT
Atlanta, Fulton County, Georgia

Photographer: James R. Lockhart

Negatives filed: Georgia Department of
Natural Resources
Date: January, 1980
Description: 5 of 16. Peachtree Street (grade
or embankment level); photographer facing
southeast.

JUL 2 4 198




### UNDERGROUND ATLANTA HISTORIC DISTRICT Atlanta, Fulton County, Georgia

MAY 1 3 1980

JU 24 M

Photographer: James R. Lockhart Negatives filed: Georgia Department of Natural Resources Date: January, 1980 43
Description: 6 of 16. Georgia Railroad Freight Depot, from Central Avenue viaduct; photographer facing east.



UNDERGROUND ATLANTA HISTORIC DISTRICT Atlanta, Fulton County, Georgia

Photographer; James R. Lockhart

Negatives filed: Georgia Department of Natural Resources Date: January, 1980 45 Description: 7 of 16. Interior, Georgia Railroad Freight Depot; photographer facing east.

JUL 24 19



Date: January, 1980 (3)
Description: 8 of 16. Central Avenue (Old Loyd Street) and Alabama Street (ground level);
Central Avenue viaduct, above; entrance to "Underground Atlanta" entertainment area; photographer facing west.

UNDERGROUND ATLANTA HISTORIC DISTRICT

Atlanta, Fulton County, Georgia Photographer: James R. Lockhart

Natural Resources

Negatives filed: Georgia Department of

JUL 2 4 1980



MAY 1 3 1980 ·

UNDERGROUND ATLANTA HISTORIC DISTRICT Atlanta, Fulton County, Georgia

Photographer: James R. Lockhart

Negatives filed: Georgia Department of
Natural Resources
Date: January, 1980
Description: 9 of 16. Alabama Street, southwest
side (ground level); viaduct above; photographer facing west,

JUL 2 4 1980



# UNDERGROUND ATLANTA HISTORIC DISTRICT Atlanta, Fulton County, Georgia Photographer: James R. Lockhart

Negatives filed: Georgia Department of Natural Resources Date: January, 1980 43 Description: 10 of 16. Alabama Street, northeast side (ground level); reconstructed facades; viaduct above; photographer facing north.

JUL 24 K



UNDERGROUND ATLANTA HISTORIC DISTRICT 3 1980
Atlanta, Fulton County, Georgia

Negatives filed: Georgia Department of
Natural Resources
Date: January, 1980

Photographer: James R. Lockhart

Description: 11 of 16. Alabama Street, southwest side (ground level); cast-iron storefronts; viaduct above; photographer facing south,

JUL 24 1980



# UNDERGROUND ATLANTA HISTORIC DISTRICT Atlanta, Fulton County, Georgia

Photographer: James R. Lockhart

Negatives filed: Georgia Department of
Natural Resources
Date: January, 1980
Description: 12 of 16. Alabama Street, northeast side (ground level); portion of Bentley Hotel; viaduct above; photographer facing northeast.

JUL 2 4 1980

MAY 1 3 1980



### UNDERGROUND ATLANTA HISTORIC DISTRICT

Atlanta, Fulton County, Georgia

Photographer: James R. Lockhart

Negatives filed: Georgia Department of
Natural Resources
Date: January, 1980
Description: 13 of 16. Alabama Street at Pryor
Street (ground level); portion of Bentley
Hotel; viaducts above; photographer facing
east.



UNDERGROUND ATLANTA HISTORIC DISTRICT
Atlanta, Fulton County, Georgia

MAY 1 3 1980

Photographer: James R. Lockhart

Negatives filed: Georgia Department of
Natural Resources
Date: January, 1980
Description: 14 of 16. Pryor Street from Alabama Street (ground level); viaduct above;
photographer facing southwest.

4 198

## CARLOS SOF & CO.

DRINK CONTROL OF THE STATE OF T







UNDERGROUND ATLANTA HISTORIC DISTRICT
Atlanta, Fulton County, Georgia MAY 1 3 1980
Photographer: James R. Lockhart

Negatives filed: Georgia Department of Natural Resources Date: January, 1980

Description: 15 of 16. Pryor Street at Alabama Street (ground level); billboard; viaduct above; photographer facing southeast.



Atlanta, Fulton County, Georgia

MAY 13 1980

Photographer: James R. Lockhart

Negatives filed: Georgia Department of

UNDERGROUND ATLANTA HISTORIC DISTRICT

Natural Resources
Date: January, 1980
Description: 16 of 16. Alabama Street, south-

west side (ground level); viaduct abovegen photographer facing west.



Underground atlanta Historic District 22/39

JUL 2 4 1980



Underground Atlanta Historie District
Fulton Ca. Sp 25/29



JUL 2 4 1980

Underground Atlanta Historic District

29/39



Underground Atlanta Historie District
Futton Ce. Sta 3%9

JUL 2 4 1980



34/39 .111L 2 4 **198**0

Underground Athenta Historic District Fulton Co. Ha



Underground atlanta Hist. District
Inton Co. In 1024 19941



Underground atlanta Historic District JUL 2 4 1980 No- 42

