

FORM 10-301 A

John Calvin Stevens House

(6/72)

2. LOCATION STATE

STREET AND NUMBER

52 Bowdoin Street

Maine

LINITED STATES DEPARTMENT OF THE INTERIOR NATIONAL PARK SERVICE NATIONAL REGISTER OF HISTORIC PLACES

	(Type all entries	- attach to or enclose wit
1. NAME		
COMMON	4110/001	WATO DIA

	(Type all entries - attach to or enclose with photograp		
1. NAME			
COMMON	AND/OR HISTORIC	NUME	

	(Type all entries - attach to or enc	lose with photogra
. NAME		2.2
OMMON	AND/OR HISTORIC	NUME


COUNTY


(Type all entries - attach to or en clos	e with photograp
AND/OR HISTORIC	NUME
	(Type all entries - attach to or enclos


PROPERTY PHOTOGRAPH FORM						
(Type all	entries	- attach	to or	en close	with	photograp
	AND/OR	HISTORIC				NUMER

PROPERTY PHOTOGRAPH FORM					
(Type all	entries	- attach to	or enclos	se with	photograp









DATE	NEGATIVE FILED AT
April 16, 1973	Maine Historic Preservation
	100
	8 PECEINE I

LELLINED JUN 1 5 1973 **NATIONA!** REGIST

3. PHOTO REFERENCE PHOTO CREDIT Mary-Eliza Wengren 4. IDENTIFICATION DESCRIBE VIEW, DIRECTION, ETC. Photo #1: View towards the Southwest.

on



(6/72)

FORM 10-301 A

NATIONAL REGISTER OF HISTORIC PLACES PROPERTY PHOTOGRAPH FORM (Type all entries - attach to or enclose with photograph)

UNITED STATES DEPARTMENT OF THE INTERIOR NATIONAL PARK SERVICE

. NAME		
ОММОИ	AND/OR HISTORIC	NUMI

MERIC CODE (Assigned by NPS) John Calvin Stevens House 23/005

COUNTY

DATE

Cumber land...

April 16, 1973

NEGATIVE FILED AT

TOWN

Portland

Maine Historic Preservation Commission

JUL 1 6 1973

52 Bowdoin St. 3. PHOTO REFERENCE PHOTO CREDIT

STATE

Maine

2. LOCATION

STREET AND NUMBER

Mary-Eliza Wengren

DESCRIBE VIEW, DIRECTION, ETC.

Photo #2: View towards the South

4. IDENTIFICATION

GPO 932-009