


> UNITED STATES DEPARTMENT OF THE INTERIOR NATIONAL PARK SERVICE

NATIONAL REGISTER OF HISTORIC PLACES PROPERTY PHOTOGRAPH FORM



SEE INSTRUCTIONS IN HOW TO COMPLETE NATIONAL REGISTER FORMS TYPE ALL ENTRIES ENCLOSE WITH PHOTOGRAPH

1	NAME		
	HISTORIC	Fort Monroe	
	AND/OR COM	MMON Fort Monroe	
2	LOCA	Hamatan	
3	PHOTO CRED	OREFERENCE DIT Department of the Army, Headquarters Fort Monroe LED AT Dept. of the Army, Headquarters Fort Monroe Fort Monroe, Virginia 23651	Variate in
4	IDENT	TIFICATION	

DESCRIBE VIEW, DIRECTION, ETC. IF DISTRICT, GIVE BUILDING NAME & STREET


PHOTO NO.

Aerial view, facing northeast to Fort Monroe



> UNITED STATES DEPARTMENT OF THE INTERIOR NATIONAL PARK SERVICE

NATIONAL REGISTER OF HISTORIC PLACES PROPERTY PHOTOGRAPH FORM



SEE INSTRUCTIONS IN HOW TO COMPLETE NATIONAL REGISTER FORMS TYPE ALL ENTRIES ENCLOSE WITH PHOTOGRAPH

1. NAME		
HISTORIC Fort Monroe		
AND/OR COMMON Fort Monroe		[
2 LOCATION Old Point Comfort, on U.S. 258		
CITY, TOWNVICINITY OF Hampton	COUNTY Hampton (city)	STATE Virginia
3 PHOTO REFERENCE	-	
PHOTO CREDIT Dept. of the Army, Headquarters Fort Monroe	DATE OF PHOTO Augus	st 1974
NEGATIVE FILED AT Dept. of the Army, Headquarters For Fort Monroe, Virginia 23651	t Monroe	

IDENTIFICATION

DESCRIBE VIEW, DIRECTION, ETC. IF DISTRICT, GIVE BUILDING NAME & STREET PHOTO NO. Facing southeast to unnamed Battery, 10" gun position, southeast bastion, Fort Monroe



> UNITED STATES DEPARTMENT OF THE INTERIOR NATIONAL PARK SERVICE

NATIONAL REGISTER OF HISTORIC PLACES PROPERTY PHOTOGRAPH FORM

FOR NPS				
ron wrs	USE UI	NCI.		
RECEIVED	\			
MEGLIVEL				
DATE ENT	EHED			

SEE INSTRUCTIONS IN HOW TO COMPLETE NATIONAL REGISTER FORMS TYPE ALL ENTRIES ENCLOSE WITH PHOTOGRAPH

COUNTY Hampton (city)	STATE Virginia	,
DATE OF PHOTO Augus	t 1974	
Fort Monroe		
	Hampton (city) DATE OF PHOTO Augus	Hampton (city) Virginia DATE OF PHOTO August 1974

IDENTIFICATION

DESCRIBE VIEW. DIRECTION. ETC. IF DISTRICT. GIVE BUILDING NAME & STREET Facing north to Old Arsenal (Building #27), Fort Monroe



> UNITED STATES DEPARTMENT OF THE INTERIOR NATIONAL PARK SERVICE

NATIONAL REGISTER OF HISTORIC PLACES PROPERTY PHOTOGRAPH FORM

FOR NPS USE	ONLY		
RECEIVED			
	<u>а</u>		
DATE ENTERE	-		

SEE INSTRUCTIONS IN HOW TO COMPLETE NATIONAL REGISTER FORMS TYPE ALL ENTRIES ENCLOSE WITH PHOTOGRAPH

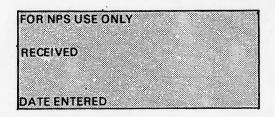
1 NAME		
HISTORIC Fort Monroe		
AND/OR COMMON Fort Monroe		
2 LOCATION 01d Poi	nt Comfort, on U.S. 258	
CITY, TOWN Hampton	VICINITY OF	COUNTY STATE Hampton (city) Virginia
Monroe NEGATIVE FILED AT Dept. of	CE e Army, Headquarters Fort the Army, Headquarters H roe, Virginia 23651	
4 IDENTIFICATION		
	ISTRICT, GIVE BUILDING NAME & STREET	PHOTO NO.

Facing southwest to Battery Parrott, 12" gun position (later 90 mm anti-aircraft) Fort Monroe



UNITED STATES DEPARTMENT OF THE INTERIOR NATIONAL PARK SERVICE

NATIONAL REGISTER OF HISTORIC PLACES PROPERTY PHOTOGRAPH FORM



SEE INSTRUCTIONS IN HOW TO COMPLETE NATIONAL REGISTER FORMS TYPE ALL ENTRIES ENCLOSE WITH PHOTOGRAPH

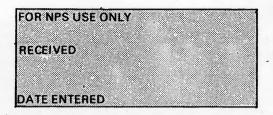
1 NAME			
HISTORIC Fort Monroe			
AND/OR COMMON Fort Monroe			
2 LOCATION Old Point Co	omfort, on U.S. 258		
CITY, TOWN Hampton	VICINITY OF	county Hampton (city)	STATE Virginia
3 PHOTO REFERENCE			
PHOTO CREDIT Dept. of the Army Fort Monroe	7, Headquarters	DATE OF PHOTO Augu	st 1974
NEGATIVE FILED AT Dept. of the Fort Monroe,	Army, Headquarters H Virginia 23651	ort Monroe	
4 IDENTIFICATION			
DESCRIBE VIEW, DIRECTION, ETC. IF DISTRICT,		Fort Monroe	ΡΗΟΤΟ ΝΟ.

position



> UNITED STATES DEPARTMENT OF THE INTERIOR NATIONAL PARK SERVICE

NATIONAL REGISTER OF HISTORIC PLACES PROPERTY PHOTOGRAPH FORM



SEE INSTRUCTIONS IN HOW TO COMPLETE NATIONAL REGISTER FORMS TYPE ALL ENTRIES ENCLOSE WITH PHOTOGRAPH

.1	NAME					
	HISTORIC Fort Monroe					
	AND/OR COMMON Fort Monroe					
2	LOCATION 01d Point	Comfort				
	CITY, TOWN Hampton	VICINITY OF	соимту Hampton	(city)	state Virginia	
3	PHOTO REFERENCE					The Management
	PHOTO CREDIT Dept. of the Arm Fort Monroe	y, Headquarters	DATE OF PHOT	o August	1974	1
	NEGATIVE FILED AT Dept. of the	Army, Headquarters Fort Virginia 23651	Monroe	_		
4	IDENTIFICATION					-
	DESCRIBE VIEW, DIRECTION, ETC. IF DISTRICT	, GIVE BUILDING NAME & STREET		PI	HOTO NO.	

Facing southwest to Administrative and Communications blockhouse, Battery Anderson, 12" mortar position, Fort Monroe



UNITED STATES DEPARTMENT OF THE INTERIOR NATIONAL PARK SERVICE

NATIONAL REGISTER OF HISTORIC PLACES PROPERTY PHOTOGRAPH FORM

FOR NPS US	EONLY		
RECEIVED			
DATE ENTER	ED		

SEE INSTRUCTIONS IN HOW TO COMPLETE NATIONAL REGISTER FORMS TYPE ALL ENTRIES ENCLOSE WITH PHOTOGRAPH

1	NAME

HISTORIC Fort Monroe

AND/OR COMMON Fort Monroe LOCATION 01d Point Comfort, on U.S. 258 VICINITY OF COUNTY STATE CITY, TOWN Virginia Hampton (city) Hampton **PHOTO REFERENCE** August 1974 PHOTO CREDIT Dept. of the Army, Headquarters DATE OF PHOTO Fort Monroe NEGATIVE FILED AT Dept. of the Army, Headquarters Fort Monroe

Fort Monroe, Virginia 23651


IDENTIFICATION

DESCRIBE VIEW, DIRECTION, ETC. IF DISTRICT, GIVE BUILDING NAME & STREET Facing South to Battery deRussy, 12" Disappearing Gun Position, Fort Monroe (paint not historic or accurate)



> UNITED STATES DEPARTMENT OF THE INTERIOR NATIONAL PARK SERVICE

NATIONAL REGISTER OF HISTORIC PLACES PROPERTY PHOTOGRAPH FORM



SEE INSTRUCTIONS IN HOW TO COMPLETE NATIONAL REGISTER FORMS TYPE ALL ENTRIES ENCLOSE WITH PHOTOGRAPH


.1	NAME				
	HISTORIC Fort	t Monroe			
	and/or common Fort	t Monroe			
2	LOCATIO	N Old Point	Comfort, on U.S. 258		· · · ·
		npton	VICINITY OF	COUNTY Hampton (city)	state Virginia
3	PHOTO R	EFERENCE			
		ept. of the Ar ort Monroe	my, Headquarters	DATE OF PHOTO Aug	gust, 1974
•	NEGATIVE FILED AT		e Army, Headquarters Fo Virginia 23651	rt Monroe	
4	IDENTIFI	CATION			

DESCRIBE VIEW DIRECTION, ETC. IF DISTRICT, GIVE BUILDING NAME & STREET PHOTO NO. Facing northeast to Lee's Quarters, Tuilleries (Building #17), Fort Monroe



> UNITED STATES DEPARTMENT OF THE INTERIOR NATIONAL PARK SERVICE

NATIONAL REGISTER OF HISTORIC PLACES PROPERTY PHOTOGRAPH FORM



1			YPE ALL ENTRIES ENCLO			
1	NAME HISTORIC	Fort Monroe				
	AND/OR COMMO	on Fort Monroe				
2	LOCATI	ON 01d Point	Comfort, on U.S. 258			
	CITY, TOWN	Hampton	VICINITY OF	COUNTY Hampton	(Ind. City)	Virginia
3	рното	REFERENCE				
	PHOTO CREDIT	Department of Fort Monroe	the Army, Headquarter	S, DATE OF PHOTO	August 1974	
	NEGATIVE FILED	AT Dept. of t	he Army, Headquarters e, Virginia 23651	Fort Monroe		
4	IDENTIE	FICATION	REMARE CLUB	Fr MANROE	VA	

DESCRIBE VIEW, DIRECTION, ETC. IF DISTRICT, GIVE BUILDING NAME & STREET


PHOTO NO.

Facing south to Flag Bastion and former Casemate Club, Fort Monroe



> UNITED STATES DEPARTMENT OF THE INTERIOR NATIONAL PARK SERVICE

NATIONAL REGISTER OF HISTORIC PLACES PROPERTY PHOTOGRAPH FORM



SEE INSTRUCTIONS IN HOW TO COMPLETE NATIONAL REGISTER FORMS TYPE ALL ENTRIES ENCLOSE WITH PHOTOGRAPH

.1	NAME								
	HISTORIC	Fort Monroe							
	AND/OR COM	MON Fort Monroe							•
2	LOCAT	TION 01d	Point Comfo	ort, on U.S. 2	.58				
	CITY, TOWN	Hampton	-	VICINITY OF	cou I	JNTY Hampton	(city)	state Virginia	
3	РНОТС	OREFERE	NCE						
	PHOTO CREDI	TT Dept. of Fort Monn		leadquarters	D	ATE OF PHOT	o August	: 1974	
	NEGATIVE FIL		of the Army Monroe, Virg	, Headquarter inia 23651	s Fort Mon	nroe			
4	IDENT	IFICATIO	N						

DESCRIBE VIEW, DIRECTION, ETC. IF DISTRICT, GIVE BUILDING NAME & STREET PHOTO NO. Facing southeast to Water Battery, 15" Rodman positions and magazines, Fort Monroe



> UNITED STATES DEPARTMENT OF THE INTERIOR NATIONAL PARK SERVICE

NATIONAL REGISTER OF HISTORIC PLACES PROPERTY PHOTOGRAPH FORM

FOR NPS	USE OI	NLY		
				1
RECEIVE	D			
	-			
DATE EN	TENER			

SEE INSTRUCTIONS IN HOW TO COMPLETE NATIONAL REGISTER FORMS TYPE ALL ENTRIES ENCLOSE WITH PHOTOGRAPH

1 NAME

HISTORIC Fort Monroe

	AND/OR COMMON Fort Monroe				
2	LOCATION 01d Po	oint Comfort, on U.S. 258			
	CITY, TOWN Hampton	VICINITY OF	COUNTY Hampton(city)	state Virginia	
3	PHOTO REFEREN	CE			
	PHOTO CREDIT Dept. of the Fort Monroe	e Army, Headquarters	DATE OF PHOTO August 1974		
	-	E the Army, Headquarters Formore, Virginia 23651	t Monroe		

IDENTIFICATION

DESCRIBE VIEW, DIRECTION, ETC. IF DISTRICT, GIVE BUILDING NAME & STREET Facing North to Old Point Comfort Lighthouse (1802), Fort Monroe



> UNITED STATES DEPARTMENT OF THE INTERIOR NATIONAL PARK SERVICE

NATIONAL REGISTER OF HISTORIC PLACES PROPERTY PHOTOGRAPH FORM

FOR NP	S USE	ONLY		
RECEIV	FD			
IL OLIV				
DATE E	NTERE)		

SEE INSTRUCTIONS IN HOW TO COMPLETE NATIONAL REGISTER FORMS TYPE ALL ENTRIES ENCLOSE WITH PHOTOGRAPH

1 NAME

HISTORIC Fort Monroe

AND/OR COMMON Fort Monroe LOCATION Old Point Comfort, on U.S. 258 CITY, TOWN VICINITY OF COUNTY STATE Hampton (city) Virginia Hampton **PHOTO REFERENCE** PHOTO CREDIT Dept. of the Army, Headquarters August 1974 DATE OF PHOTO Fort Monroe NEGATIVE FILED AT Dept. of the Army, Headquarters Fort Monroe Fort Monroe, Virginia 23651

4

IDENTIFICATION

DESCRIBE VIEW. DIRECTION. ETC. IF DISTRICT. GIVE BUILDING NAME & STREET Facing southwest to Battery Erwin and Engineer Wharf.



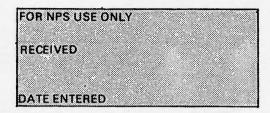
FORT MONROE, Virginia - Main gate to the old fort, looking east from the present Post Headquarters.

Department of the Army photograph



> UNITED STATES DEPARTMENT OF THE INTERIOR NATIONAL PARK SERVICE

NATIONAL REGISTER OF HISTORIC PLACES PROPERTY PHOTOGRAPH FORM



SEE INSTRUCTIONS IN HOW TO COMPLETE NATIONAL REGISTER FORMS TYPE ALL ENTRIES ENCLOSE WITH PHOTOGRAPH

1 NAME		
HISTORIC Fort Monroe		
AND/OR COMMON Fort Monroe		
2 LOCATION 01d Point Comfort, U.S. 258		1
CITY, TOWNVICINITY OF	COUNTY STATE Hampton (city) Vi	rginia
3 PHOTO REFERENCE		
PHOTO CREDIT Dept. of the Army, Headquarters Fort Monroe	DATE OF PHOTO c. 1970 (co August 1974	
NEGATIVE FILED AT Fort Monroe Casemate Museum Box 341, Fort Monroe, Va. 23651		
4 IDENTIFICATION		
DESCRIBE VIEW, DIRECTION, ETC. IF DISTRICT, GIVE BUILDING NAME & STREET Facing southwest to Building Number 50 (c. 1838)	PHOTON Fort Monroe	ю.



> UNITED STATES DEPARTMENT OF THE INTERIOR NATIONAL PARK SERVICE

NATIONAL REGISTER OF HISTORIC PLACES PROPERTY PHOTOGRAPH FORM

FOR NP	S USE C	NLY		
RECEIVI	en			
NECCI VI	-9			10 A
	4			
DATE EN	ITERED			

SEE INSTRUCTIONS IN HOW TO COMPLETE NATIONAL REGISTER FORMS TYPE ALL ENTRIES ENCLOSE WITH PHOTOGRAPH

NAME	
HISTORIC Fort Monroe	
AND/OR COMMON Fort Monroe	
LOCATION 01d Point Comfort, U.S. 258	
CITY, TOWNVICINITY OF	COUNTY STATE Hampton (city) Virginia
PHOTO REFERENCE	·
PHOTO CREDIT Dept. of the Army, Headquarters Fort Monroe	DATE OF PHOTO C. 1970 (confirmed August 1974)
NEGATIVE FILED AT Fort Monroe Casemate Museum Box 341, Fort Monroe, Va. 23651	

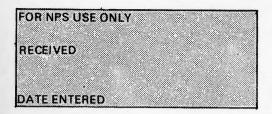
4 IDENTIFICATION

DESCRIBE VIEW, DIRECTION, ETC. IF DISTRICT, GIVE BUILDING NAME & STREET Facing northwest to Quarters #1, Fort Monroe



> UNITED STATES DEPARTMENT OF THE INTERIOR NATIONAL PARK SERVICE

NATIONAL REGISTER OF HISTORIC PLACES PROPERTY PHOTOGRAPH FORM



SEE INSTRUCTIONS IN HOW TO COMPLETE NATIONAL REGISTER FORMS TYPE ALL ENTRIES ENCLOSE WITH PHOTOGRAPH


HISTORIC Fort Monroe		
AND/OR COMMON Fort Monroe		
LOCATION 01d Point Comfort, U.S. 258	· · · · · · · · · · · · · · · · · · ·	100
CITY, TOWNVICINITY OF	COUNTY	STATE
Hampton	Hampton (city)	Virginia
PHOTO REFERENCE		
PHOTO CREDIT Dept. of the Army, Headquarters Fort Monroe NEGATIVE FILED AT Fort Monroe Casemate Museum Box 341, Fort Monroe, Va. 23651	DATE OF PHOTO Apri]	L 1971

DESCRIBE VIEW, DIRECTION, ETC. IF DISTRICT, GIVE BUILDING NAME & STREET PHOTO NO. Facing east to Building 119 (Continental Army Commanding General's Ouarters)

A STATISTICS IN COMPANY Manual and Source I and the The state the naule

> UNITED STATES DEPARTMENT OF THE INTERIOR NATIONAL PARK SERVICE

NATIONAL REGISTER OF HISTORIC PLACES PROPERTY PHOTOGRAPH FORM



SEE INSTRUCTIONS IN HOW TO COMPLETE NATIONAL REGISTER FORMS TYPE ALL ENTRIES ENCLOSE WITH PHOTOGRAPH


COUNTY Hampton (city) Virginia
DATE OF PHOTO c. 1900 (structurally unaltered, 1974)

DESCRIBE VIEW, DIRECTION, ETC. IF DISTRICT, GIVE BUILDING NAME & STREET Facing North to Main Barracks (Building #5), Fort Monroe



UNITED STATES DEPARTMENT OF THE INTERIOR NATIONAL PARK SERVICE

NATIONAL REGISTER OF HISTORIC PLACES PROPERTY PHOTOGRAPH FORM



SEE INSTRUCTIONS IN HOW TO COMPLETE NATIONAL REGISTER FORMS TYPE ALL ENTRIES ENCLOSE WITH PHOTOGRAPH

1 NAME		
HISTORIC Fort Monroe		
AND/OR COMMON Fort Monroe		······································
2 LOCATION Old Point Comfort, U.S. 258		
CITY, TOWNVICINITY OF Hampton	COUNTY Hampton (City)	state Virginia
3 PHOTO REFERENCE		
PHOTO CREDIT Dept. of the Army, Headquarters Fort Monroe	DATE OF PHOTO C. 19 unaltered,	00 (structurally 1974)
NEGATIVE FILED AT Fort Monroe Casemate Museum Box 341, Fort Monroe, Va. 23651		

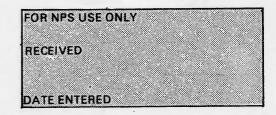
IDENTIFICATION

DESCRIBE VIEW, DIRECTION, ETC. IF DISTRICT, GIVE BUILDING NAME & STREET Facing South to Barracks (Building #100), Fort Monroe

H Π CIOD Post thead quarters and ldings are ... ilding . Depart

UNITED STATES DEPARTMENT OF THE INTERIOR NATIONAL PARK SERVICE

NATIONAL REGISTER OF HISTORIC PLACES PROPERTY PHOTOGRAPH FORM



SEE INSTRUCTIONS IN HOW TO COMPLETE NATIONAL REGISTER FORMS TYPE ALL ENTRIES ENCLOSE WITH PHOTOGRAPH

NAME HISTORIC Fort Monroe	leis	
AND/OR COMMON Fort Monroe		
LOCATION 01d Point Comfort, U.S. 258 CITY. TOWNVICINITY OF Hampton	COUNTY Hampton (city)	state Virginia
PHOTO REFERENCE PHOTO CREDIT Dept. of the Army, Headquarters Fort Monroe NEGATIVE FILED AT Fort Monroe Casemate Museum Box 341, Fort Monroe, Va. 23651	DATE OF PHOTO C. 190 area built up, H same, 1974)	-

4 IDENTIFICATION

DESCRIBE VIEW, DIRECTION, ETC. IF DISTRICT, GIVE BUILDING NAME & STREET PHOTO NO. Facing southeast to Post Headquarters, Fort Monroe (Fire Department Building to left)