


UNITED STATES DEPARTMENT OF THE INTERIOR NATIONAL PARK SERVICE

NATIONAL REGISTER OF HISTORIC PLACES PROPERTY PHOTOGRAPH FORM



SEE INSTRUCTIONS IN HOW TO COMPLETE NATIONAL REGISTER FORMS
TYPE ALL ENTRIES FNCI OSE WITH PHOTOGRAPH

A 100 A 100	
100	NAME
	NAIVIE
	TATATAT
	T AT TYATE

HISTORIC

Newport Historic District

AND/OR COMMON

Newport

LOCATION

CITY, TOWN

__VICINITY OF

COUNTY

STATE

Rhode Island

Newport Newport

PHOTO REFERENCE

PHOTO CREDIT

Patricia Heintzelman

DATE OF PHOTO October 1975

NEGATIVE FILED AT

Historic Sites Survey, National Park Service, 1100 L Street

NW., Washington, D.C. 20240

4 IDENTIFICATION

DESCRIBE VIEW, DIRECTION, ETC. IF DISTRICT, GIVE BUILDING NAME & STREET

PHOTO NO.

Pitts Head Tavern--Bridge Street



UNITED STATES DEPARTMENT OF THE INTERIOR
NATIONAL PARK SERVICE

NATIONAL REGISTER OF HISTORIC PLACES PROPERTY PHOTOGRAPH FORM

FOR NPS USE ONLY
RECEIVED

DATE ENTERED

SEE INSTRUCTIONS IN HOW TO COMPLETE NATIONAL REGISTER FORMS

TYPE ALL ENTRIES -- ENCLOSE WITH PHOTOGRAPH

1 NAME

HISTORIC

Newport Historic District

AND/OR COMMON

Newport

2 LOCATION

CITY, TOWN

__VICINITY OF

COUNTY

STATE

Newport

Newport

Rhode Island

3° PHOTO REFERENCE

PHOTO CREDIT

Patricia Heintzelman

DATE OF PHOTO October 1975

NEGATIVE FILED AT

Historic Sites Survey, National Park Service, 1100 L Street

NW., Washington, D.C.20240

IDENTIFICATION

DESCRIBE VIEW, DIRECTION, ETC. IF DISTRICT, GIVE BUILDING NAME & STREET


PHOTO NO.

Bridge Street west from Third



UNITED STATES DEPARTMENT OF THE INTERIOR
NATIONAL PARK SERVICE

NATIONAL REGISTER OF HISTORIC PLACES PROPERTY PHOTOGRAPH FORM



SEE INSTRUCTIONS IN HOW TO COMPLETE NATIONAL REGISTER FORMS

TYPE ALL ENTRIES -- ENCLOSE WITH PHOTOGRAPH

1 NAME

HISTORIC

Newport Historic District

AND/OR COMMON

Newport

Newport

2 LOCATION

CITY, TOWN

___VICINITY OF

Newport

STATE Rhode Island

3 PHOTO REFERENCE

PHOTO CREDIT

Patricia Heintzelman

DATE OF PHOTO October 1975

NEGATIVE FILED AT

Historic Sites Survey, National Park Service, 1100 L Street

NW., Washington, D.C. 20240

4 IDENTIFICATION

DESCRIBE VIEW, DIRECTION, ETC. IF DISTRICT, GIVE BUILDING NAME & STREET

PHOTO NO.

North Baptist north from Bridge Street



UNITED STATES DEPARTMENT OF THE INTERIOR NATIONAL PARK SERVICE

NATIONAL REGISTER OF HISTORIC PLACES PROPERTY PHOTOGRAPH FORM

FOR NPS USE ONLY
RECEIVED

DATE ENTERED

SEE INSTRUCTIONS IN HOW TO COMPLETE NATIONAL REGISTER FORMS TYPE ALL ENTRIES -- ENCLOSE WITH PHOTOGRAPH

1 NAME

HISTORIC Newport Historic District

AND/OR COMMON

Newp ort

Newport

2 LOCATION

CITY, TOWN

__VICINITY OF

Newport

STATE Rhode Island

3 PHOTO REFERENCE

PHOTO CREDIT

Patricia Heintzelman

DATE OF PHOTO October 1975

NEGATIVE FILED AT

Historic Sites Survey, National Park Service, 1100 L Street

NW., Washington, D.C. 20240

4 IDENTIFICATION

DESCRIBE VIEW, DIRECTION, ETC. IF DISTRICT, GIVE BUILDING NAME & STREET

PHOTO NO.

Elm Street, west from the railroad tracks



UNITED STATES DEPARTMENT OF THE INTERIOR NATIONAL PARK SERVICE

NATIONAL REGISTER OF HISTORIC PLACES PROPERTY PHOTOGRAPH FORM

FOR NPS USE ONLY
RECEIVED

DATE ENTERED

SEE INSTRUCTIONS IN HOW TO COMPLETE NATIONAL REGISTER FORMS

TYPE ALL ENTRIES -- ENCLOSE WITH PHOTOGRAPH

1 NAME

HISTORIC

Newport Historic District

AND/OR COMMON

Newport

Newport

2 LOCATION

CITY, TOWN

___VICINITY OF

COUNTY Newport STATE Rhode Island

3 PHOTO REFERENCE

PHOTO CREDIT

Patricia Heintzelman

DATE OF PHOTO October 1975

NEGATIVE FILED AT

Historic Sites Survey, National Park Service, 1100 L Street

NW., Washington, D.C. 20240

4 IDENTIFICATION

DESCRIBE VIEW, DIRECTION, ETC. IF DISTRICT, GIVE BUILDING NAME & STREET


PHOTO NO.

Bridge Street, west from Corodin Street



UNITED STATES DEPARTMENT OF THE INTERIOR NATIONAL PARK SERVICE

NATIONAL REGISTER OF HISTORIC PLACES PROPERTY PHOTOGRAPH FORM



SEE INSTRUCTIONS IN HOW TO COMPLETE NATIONAL REGISTER FORMS

TYPE ALL ENTRIES -- ENCLOSE WITH PHOTOGRAPH

1 NAME

HISTORIC

Newport Historic District

AND/OR COMMON

Newport

Newport

2 LOCATION

CITY, TOWN

___VICINITY OF

Newport

STATE

Rhode Island

3" PHOTO REFERENCE

PHOTO CREDIT

Patricia Heintzelman

DATE OF PHOTO October 1975

NEGATIVE FILED AT

Historic Sites Survey, National Park Service, 1100 L Street

NW., Washington, D.C. 20240

4 IDENTIFICATION

DESCRIBE VIEW, DIRECTION, ETC. IF DISTRICT, GIVE BUILDING NAME & STREET

PHOTO NO.

Clarke Street--view of Second Congregational Church

INT: 2983-75



UNITED STATES DEPARTMENT OF THE INTERIOR NATIONAL PARK SERVICE

NATIONAL REGISTER OF HISTORIC PLACES PROPERTY PHOTOGRAPH FORM

FOR NPS USE ONLY
RECEIVED

DATE ENTERED

SEE INSTRUCTIONS IN HOW TO COMPLETE NATIONAL REGISTER FORMS TYPE ALL ENTRIES -- ENCLOSE WITH PHOTOGRAPH

1 NAME

HISTORIC

Newport Historic District

AND/OR COMMON

Newport

Newport

2 LOCATION

CITY. TOWN

__VICINITY OF

COUNTY Newport STATE Rhode Island

3 PHOTO REFERENCE

PHOTO CREDIT

Patricia Heintzelman

DATE OF PHOTO October 1975

NEGATIVE FILED AT

Historic Sites Survey, National Park Service, 1100 L Street

NW., Washington, D.C. 20240

4 IDENTIFICATION

DESCRIBE VIEW, DIRECTION, ETC. IF DISTRICT, GIVE BUILDING NAME & STREET

PHOTO NO.

Division Street looking south from Touro Street



UNITED STATES DEPARTMENT OF THE INTERIOR NATIONAL PARK SERVICE

NATIONAL REGISTER OF HISTORIC PLACES PROPERTY PHOTOGRAPH FORM

FOR NPS USE ONLY
RECEIVED

DATE ENTERED

SEE INSTRUCTIONS IN HOW TO COMPLETE NATIONAL REGISTER FORMS

TYPE ALL ENTRIES -- ENCLOSE WITH PHOTOGRAPH

1 NAME

HISTORIC

Newport Historic District

AND/OR COMMON

Newport

2 LOCATION

CITY, TOWN

__VICINITY OF

COUNTY

STATE

Newport

Newport

Rhode Island

3 PHOTO REFERENCE

PHOTO CREDIT

Patricia Heintzelman

DATE OF PHOTO

October 1975

NEGATIVE FILED AT

Historic Sites Survey, National Park Service, 1100 L Street

NW., Washington, D.C.20240

4 IDENTIFICATION

DESCRIBE VIEW, DIRECTION, ETC. IF DISTRICT, GIVE BUILDING NAME & STREET

PHOTO NO.

Spring Street looking south from Mary Street



UNITED STATES DEPARTMENT OF THE INTERIOR NATIONAL PARK SERVICE

NATIONAL REGISTER OF HISTORIC PLACES PROPERTY PHOTOGRAPH FORM

FOR NPS USE ONLY
RECEIVED

DATE ENTERED

SEE INSTRUCTIONS IN HOW TO COMPLETE NATIONAL REGISTER FORMS

TYPE ALL ENTRIES -- ENCLOSE WITH PHOTOGRAPH

1 NAME

HISTORIC

Newport Historic District

AND/OR COMMON

Newport

2 LOCATION

CITY, TOWN

Newport

___VICINITY OF

COUNTY Newport

Rhode Island

3 PHOTO REFERENCE

PHOTO CREDIT

Patricia Heintzelman

DATE OF PHOTO October 1975

NEGATIVE FILED AT

Historic Sites Survey, National Park Service, 1100 L Street

NW., Washington, D.C. 20240

4 IDENTIFICATION

DESCRIBE VIEW, DIRECTION, ETC. IF DISTRICT, GIVE BUILDING NAME & STREET

PHOTO NO.

Second Street looking south from Pine Street



UNITED STATES DEPARTMENT OF THE INTERIOR
NATIONAL PARK SERVICE

NATIONAL REGISTER OF HISTORIC PLACES PROPERTY PHOTOGRAPH FORM

FOR NPS USE ONLY
RECEIVED

DATE ENTERED

SEE INSTRUCTIONS IN HOW TO COMPLETE NATIONAL REGISTER FORMS

TYPE ALL ENTRIES -- ENCLOSE WITH PHOTOGRAPH

1 NAME

HISTORIC

Newport Historic District

AND/OR COMMON

Newport

Newport

2 LOCATION

CITY, TOWN

__VICINITY OF

Newport

STATE Rhode Island

PHOTO REFERENCE

PHOTO CREDIT

Patricia Heintzelman

DATE OF PHOTO October 1975

NEGATIVE FILED AT

Historic Sites Survey, National Park Service, 1100 L Street

NW., Washington, D.C. 20240

IDENTIFICATION

DESCRIBE VIEW, DIRECTION, ETC. IF DISTRICT, GIVE BUILDING NAME & STREET

РНОТО NO.

Thames Street looking north from below intersection with Bridge Street

INT: 2983-75



UNITED STATES DEPARTMENT OF THE INTERIOR
NATIONAL PARK SERVICE

NATIONAL REGISTER OF HISTORIC PLACES PROPERTY PHOTOGRAPH FORM

FOR NPS USE ONLY

DATE ENTERED

SEE INSTRUCTIONS IN HOW TO COMPLETE NATIONAL REGISTER FORMS

TYPE ALL ENTRIES -- ENCLOSE WITH PHOTOGRAPH

1 NAME

HISTORIC

Newport Historic District

AND/OR COMMON

Newport

2 LOCATION

CITY, TOWN

Newport

___VICINITY OF

COUNTY Newport

Rhode Island

3 PHOTO REFERENCE

PHOTO CREDIT

Patricia Heintzelman

DATE OF PHOTO

October 1975

NEGATIVE FILED AT

Historic Sites Survey, National Park Service, 1100 L Street

NW., Washington, D.C. 20240

4 IDENTIFICATION

DESCRIBE VIEW, DIRECTION, ETC. IF DISTRICT, GIVE BUILDING NAME & STREET

PHOTO NO.

Washington Square looking east to Colony House



UNITED STATES DEPARTMENT OF THE INTERIOR
NATIONAL PARK SERVICE

NATIONAL REGISTER OF HISTORIC PLACES PROPERTY PHOTOGRAPH FORM

FOR NPS USE ONLY
RECEIVED

DATE ENTERED

SEE INSTRUCTIONS IN HOW TO COMPLETE NATIONAL REGISTER FORMS TYPE ALL ENTRIES -- ENCLOSE WITH PHOTOGRAPH

1 NAME

HISTORIC

Newport Historic District

AND/OR COMMON

Newport

Newport

2 LOCATION

CITY, TOWN

___VICINITY OF

Newport

STATE Rhode Island

3. PHOTO REFERENCE

PHOTO CREDIT

Patricia Heintzelman

DATE OF PHOTO October 1975

NEGATIVE FILED AT

Historic Sites Survey, National Park Service, 1100 L Street

NW., Washington, D.C. 20240

4 IDENTIFICATION

DESCRIBE VIEW, DIRECTION, ETC. IF DISTRICT, GIVE BUILDING NAME & STREET

PHOTO NO

Brick Market looking west across Washington Square



UNITED STATES DEPARTMENT OF THE INTERIOR NATIONAL PARK SERVICE

NATIONAL REGISTER OF HISTORIC PLACES PROPERTY PHOTOGRAPH FORM

FOR NPS USE ONLY

RECEIVED

DATE ENTERED

SEE INSTRUCTIONS IN HOW TO COMPLETE NATIONAL REGISTER FORMS

TYPE ALL ENTRIES -- ENCLOSE WITH PHOTOGRAPH

1 NAME

HISTORIC

Newport Historic District

AND/OR COMMON

Newport

2 LOCATION

CITY, TOWN

Newport

___VICINITY OF

COUNTY Newport Rhode Island

3 PHOTO REFERENCE

PHOTO CREDIT

Patricia Heintzelman

DATE OF PHOTO October 1975

NEGATIVE FILED AT

Historic Sites Survey, National Park Service, 1100 L Street

NW., Washington, D.C. 20240

4 IDENTIFICATION

DESCRIBE VIEW, DIRECTION, ETC. IF DISTRICT, GIVE BUILDING NAME & STREET

PHOTO NO.

Thames Street looking south from Washington Square showing new redevelopment

INT: 2983-75