


RM. X3 5271 Perce Bale, RI. C. 1905. Warley Terring the Perce Bale Monutaching Campony. Photo #177 Hoxie Collection.

(
	Peace	Dale Kingstown, RI	Photo #1	
	Photog	rapher: Dext		1987
	Date: Negati	c.1905 ve filed at:	Rhode Island Historical Society Library, Hoxie Photographic Collection Hope Street Providence, RI 02906	FEB 8
	View:	leaving the Three histor mill office	anufacturing Company workers mill complex in about 1905. ic structures are visible: the (#37A), the 1856 woolens mill the watering trough at its e (#36).	
1				




	Peace Da South Kt	ale ingstown, RI		Photo #2	~
1	Photogra Date:	apher: David 1986	l Cha s e		1981
	Negative	e filed at:	RI Historical Pr	eservation	00
	Ũ		Commission	eservation	
			150 Benefit Stre	et.	8
	i)		Providence, RI		LL
	View: Peace Dale Manufacturing Company mill complex, general view showing the mill office (#37A), the 1847 mill (#37B), the wing added to the 1847 mill (#37C), and the laboratory-storehouse (#37D).				

.




Peace Dale South Kingstown, RI	Photo #3	1987
Photographer: Walter Nebiker Date: 1984		00
Negative filed at: RI Historical Pres Commission 150 Benefit Street Providence, RI 02		EB
View: The Hazard Memorial (1890-91; m	ap #38).	



Peace Dale	Photo #4	
South Kingstown, RI	r	
Photographer: David Chase ⁹ Date: 1986		1 11
Negative filed at: RI Historical Prese Commission 150 Benefit Street Providence, RI 029		
View: The Neighborhood Guild (1907-08)		

Columbia Street (#94).



Peace Dale South Kingstown	Photo , RI	Photo #5	
Photographer: Date: 1986	David Chase		
Negative filed	at: RI Historical I Commission 150 Benefit Str Providence, RI	reet	
		H	
View: Peace Da	le Congregational Cl	urch —	
(1870-72	2/1895/1958), Columb:	la Street 🛛 👓	
(#104).		1987	



Peace South	Dale Kingstown, RI	Photo #6
Date:	grapher: David Chase 1986 Eve filed at: RI Historical Presen Commission 150 Benefit Street Providence, RI 0290	
View:	Stepping Stone Kindergarten (1916 16 Spring Street (#124).	



Peace Dale South Kingstown, RI	Photo #7
Photographer: David Chase Date: 1986 Negative filed at: RI Historical Preserv Commission 150 Benefit Street Providence, RI 02903	∞ —
View: 27 Kersey Road (#5) multi-unit housing built c.1890 on Paddy's Hi	mill ill.



Peace I South H	Dale Photo #8 Kingstown, RI	
Date:	rapher: David Chase 1986 ve filed at: RI Historical Preservation Commission 150 Benefit Street Providence, RI 02903	EB 1 8 1987
View:	General view south down Kingstown Road showing typical village houses near the intersection with Broad Rock Road.	LL.



Peace South	Dale Kingstown, R	I	Photo #9
Photog Date:	rapher: Dav 1986	id Chase	
Negati	ve filed at:	RI Historical Pr Commission 150 Benefit Stre Providence, RI	et
View:	company-bui	treet (#139) On lt cottages erecte pical of Peace Dal	d in 1865



Peace Dale Photo #1 South Kingstown, RI	0
Photographer: David Chase Date: 1986	007
Negative filed at: RI Historical Preservation Commission 150 Benefit Street Providence, RI 02903	FEB -
View: 1/ Broad Rock Road (#65. c 1880) This	

iew: 14 Broad Rock Road (#65; c.1880). This is one of the largest and most elaborate of the many L-plan, cross-gabled cottages erected in Peace Dale.



Peace Date Histofici District AD 2004