

UNITED STATES DEPARTMENT OF THE INTERIOR
NATIONAL PARK SERVICE

NATIONAL REGISTER OF HISTORIC PLACES PROPERTY PHOTOGRAPH FORM

FOR NPS USE ONLY

RECIEVED APR 2 8 1976

DATE ENTERED JUN 1 5 1976

SEE INSTRUCTIONS IN HOW TO COMPLETE NATIONAL REGISTER FORMS

TYPE ALL ENTRIES -- ENCLOSE WITH PHOTOGRAPH

1 NAME

HISTORIC

Town of Sanford Architectural District

AND/OR COMMON

2 LOCATION

CITY, TOWN
Sanford

__VICINITY OF

STATE Florida COUNTY Seminole

3 PHOTO REFERENCE

PHOTO CREDIT Sharon Wells & Carl Shiver

DATE OF PHOTO 1976

NEGATIVE FILED AT Div. of Archives, Dept. of State
The Capitol, Tallahassee, Florida

4 IDENTIFICATION

DESCRIBE VIEW, DIRECTION, ETC. IF DISTRICT, GIVE BUILDING NAME & STREET First Street looking east from Park

PHOTO NO. 1 2/17



UNITED STATES DEPARTMENT OF THE INTERIOR NATIONAL PARK SERVICE

NATIONAL REGISTER OF HISTORIC PLACES PROPERTY PHOTOGRAPH FORM

FOR NPS USE ONLY

RECIEVED APR 2 8 1976

DATE ENTERED JUN 1 5 1976

SEE INSTRUCTIONS IN HOW TO COMPLETE NATIONAL REGISTER FORMS TYPE ALL ENTRIES -- ENCLOSE WITH PHOTOGRAPH

1 NAME

HISTORIC

Town of Sanford Architectural District

AND/OR COMMON

2 LOCATION

Sanford

CITY, TOWN

__VICINITY OF

STATE Florida COUNTY Seminole

3 PHOTO REFERENCE

PHOTO CREDIT Sharon Wells & Carl Shiver

DATE OF PHOTO 1976


NEGATIVE FILED AT Div. of Archives, Dept. of State
The Capitol, Tallahassee, Florida

4 IDENTIFICATION

DESCRIBE VIEW, DIRECTION, ETC. IF DISTRICT, GIVE BUILDING NAME & STREET

Palmetto looking north from Second St. toward First. Clockwise from upper right: Building #14, 3, 6, 26, 4.

PHOTO NO. 2 4/1



UNITED STATES DEPARTMENT OF THE INTERIOR NATIONAL PARK SERVICE

NATIONAL REGISTER OF HISTORIC PLACES PROPERTY PHOTOGRAPH FORM

FOR NPS USE ONLY RECIEVED APR 2 8 1976 DATE ENTERED JUN 1 5 1976

SEE INSTRUCTIONS IN HOW TO COMPLETE NATIONAL REGISTER FORMS TYPE ALL ENTRIES -- ENCLOSE WITH PHOTOGRAPH

NAME

HISTORIC

Town of Sanford Architectural District

AND/OR COMMON

LOCATION

CITY, TOWN Sanford VICINITY OF

STATE

COUNTY

Florida

Seminole

PHOTO REFERENCE

PHOTO CREDIT Sharon Wells & Carl Shiver

DATE OF PHOTO 1976


Div. of Archives, History & Records Mgmt.,

Dept. of State, The Capitol, Tallahassee, Florida

IDENTIFICATION

DESCRIBE VIEW, DIRECTION, ETC. IF DISTRICT, GIVE BUILDING NAME & STREFT PICO Hotel (20), 209 N. Oak, south facade

PHOTO NO.



UNITED STATES DEPARTMENT OF THE INTERIOR NATIONAL PARK SERVICE

NATIONAL REGISTER OF HISTORIC PLACES PROPERTY PHOTOGRAPH FORM

FOR NPS USE ONLY

RECIEVED APR 2 8 1976

DATE ENTERED JUN 1 5 1976

SEE INSTRUCTIONS IN HOW TO COMPLETE NATIONAL REGISTER FORMS TYPE ALL ENTRIES -- ENCLOSE WITH PHOTOGRAPH

1 NAME

HISTORIC

Town of Sanford Architectural District

AND/OR COMMON

2 LOCATION

CITY, TOWN Sanford ___VICINITY OF

STATE Florida COUNTY Seminole

3 PHOTO REFERENCE

PHOTO CREDIT Sharon Wells & Carl Shiver

DATE OF PHOTO 1976

Div. of Archives, History & Records Mgmt.,
Dept. of State, The Capitol, Tallahassee, Florida

4 IDENTIFICATION

DESCRIBE VIEW, DIRECTION, ETC. IF DISTRICT, GIVE BUILDING NAME & STREET

South side of First between Park & Magnolia (15)

PHOTO NO.



UNITED STATES DEPARTMENT OF THE INTERIOR NATIONAL PARK SERVICE

NATIONAL REGISTER OF HISTORIC PLACES PROPERTY PHOTOGRAPH FORM

FOR NPS USE ONLY

RECIEVED APR 2 8 1976

DATE ENTERED JUN 1 5 1976

SEE INSTRUCTIONS IN HOW TO COMPLETE NATIONAL REGISTER FORMS TYPE ALL ENTRIES -- ENCLOSE WITH PHOTOGRAPH

1 NAME

HISTORIC

Town of Sanford Architectural District

AND/OR COMMON

2 LOCATION

CITY, TOWN
Sanford

__VICINITY OF

STATE Florida COUNTY Seminole

3 PHOTO REFERENCE

PHOTO CREDIT Sharon Wells & Carl Shiver

DATE OF PHOTO 1976

NEGATIVE FILED AT Div. of Archives, Dept. of State
The Capitol, Tallahassee, Florida


4 IDENTIFICATION

DESCRIBE VIEW, DIRECTION, ETC. IF DISTRICT, GIVE BUILDING NAME & STREET

Looking southeast at east side of Magnolia between First & Second. Buildings 17/18, 19, 2, 15.

PHOTO NO.

5 of 17



Form No. 10-301a
(Rev. 10-74)

UNITED STATES DEPARTMENT OF THE INTERIOR
NATIONAL PARK SERVICE

NATIONAL REGISTER OF HISTORIC PLACES PROPERTY PHOTOGRAPH FORM

RECIEVED APR 2 8 1976

DATE ENTERED JUN 1 5 1976

FOR NPS USE ONLY

SEE INSTRUCTIONS IN HOW TO COMPLETE NATIONAL REGISTER FORMS TYPE ALL ENTRIES -- ENCLOSE WITH PHOTOGRAPH

1 NAME

Town of Sanford Architectural District

AND/OR COMMON

2 LOCATION

city, town Sanford

STATE

Florida

1976

COUNTY

PHOTO NO

Seminole

PHOTO REFERENCE PHOTO CREDIT Sharon Wells & Carl Shiver

NEGATIVE EUED AT Dist of

Div. of Archives, Dept. of State

The Capitol, Tallahassee, Florida

25, 15, 13.

IDENTIFICATION

DESCRIBE VIEW, DIRECTION, ETC. IF

Looking north on Magnolia above Second at north side of First. Clockwise from upper right: 12, 17/18, 19,

__VICINITY OF

NO.

GPO 892-454



UNITED STATES DEPARTMENT OF THE INTERIOR
NATIONAL PARK SERVICE

NATIONAL REGISTER OF HISTORIC PLACES PROPERTY PHOTOGRAPH FORM

RECIEVED APR 2 8 1976

DATE ENTERED JUN 1 5 1976

SEE INSTRUCTIONS IN HOW TO COMPLETE NATIONAL REGISTER FORMS

TYPE ALL ENTRIES -- ENCLOSE WITH PHOTOGRAPH

1 NAME

HISTORIC

Town of Sanford Architectural District

AND/OR COMMON

2 LOCATION

CITY, TOWN

___VICINITY OF

STATE

Florida

COUNTY Seminole

Sanford

PHOTO REFERENCE

PHOTO CREDIT

Sharon Wells & Carl Shiver

DATE OF PHOTO

1976

NEGATIVE FILED AT

Div. of Archives, Dept. of State The Capitol, Tallahassee, Florida

4 IDENTIFICATION

DESCRIBE VIEW, DIRECTION, ETC. IF DISTRICT, GIVE BUILDING NAME & STREET

South side of First at Palmetto. Buildings 3, 4.

PHOTO NO. 7 4 17



UNITED STATES DEPARTMENT OF THE INTERIOR NATIONAL PARK SERVICE

NATIONAL REGISTER OF HISTORIC PLACES PROPERTY PHOTOGRAPH FORM

FOR NPS USE ONLY

RECIEVED APR 2 8 1976

JUN 1 5 1976

SEE INSTRUCTIONS IN HOW TO COMPLETE NATIONAL REGISTER FORMS

TYPE ALL ENTRIES -- ENCLOSE WITH PHOTOGRAPH

1 NAME

HISTORIC

Town of Sanford Architectural District

AND/OR COMMON

2 LOCATION

San ford

___VICINITY OF

STATE Florida

DATE ENTERED

COUNTY Seminole

3 PHOTO REFERENCE

PHOTO CREDIT Sharon Wells & Carl Shiver

DATE OF PHOTO 1976

Div. of Archives, Dept. of State
The Capitol, Tallahassee, Florida

4 IDENTIFICATION

DESCRIBE VIEW, DIRECTION, ETC. IF DISTRICT, GIVE BUILDING NAME & STREET

North side of First between Magnolia & Park looking northwest. Buildings 13, 10, 9, 7, 8, 24.

PHOTO NO. 8 火ハ



UNITED STATES DEPARTMENT OF THE INTERIOR
NATIONAL PARK SERVICE

NATIONAL REGISTER OF HISTORIC PLACES PROPERTY PHOTOGRAPH FORM

FOR NPS USE ONLY

RECIEVED

APR 2 8 1976

DATE ENTERED JUN 1 5 1976

SEE INSTRUCTIONS IN HOW TO COMPLETE NATIONAL REGISTER FORMS

TYPE ALL ENTRIES -- ENCLOSE WITH PHOTOGRAPH

1 NAME

HISTORIC

Town of Sanford Architectural District

AND/OR COMMON

2 LOCATION

CITY, TOWN
Sanford

___VICINITY OF

STATE Florida COUNTY Seminole

3 PHOTO REFERENCE

PHOTO CREDIT Sharon Wells & Carl Shiver

DATE OF PHOTO 1976

NEGATIVE FILED AT Div. of Archives, Dept. of State
The Capitol, Tallahassee, Florida

4 IDENTIFICATION

DESCRIBE VIEW, DIRECTION, ETC. IF DISTRICT, GIVE BUILDING NAME & STREET

Southeast corner of First & Palmetto; east side of Palmetto. Buildings 3, 6, 5.

PHOTO NO. 9 ad 17



UNITED STATES DEPARTMENT OF THE INTERIOR
NATIONAL PARK SERVICE

NATIONAL REGISTER OF HISTORIC PLACES PROPERTY PHOTOGRAPH FORM

FOR NPS USE ONLY

RECIEVED APR 2 8 1976

DATE ENTERED JUN 1 5 1976

SEE INSTRUCTIONS IN HOW TO COMPLETE NATIONAL REGISTER FORMS

TYPE ALL ENTRIES -- ENCLOSE WITH PHOTOGRAPH

1 NAME

HISTORIC

Town of Sanford Architectural District

AND/OR COMMON

2 LOCATION

CITY, TOWN

Sanford

_VICINITY OF

STATE Florida

COUNTY Seminole

3 PHOTO REFERENCE

PHOTO CREDIT Sharon Wells & Carl Shiver

DATE OF PHOTO 1976

NEGATIVE FILED AT Div. of Archives, Dept. of State
The Capitol, Tallahassee, Florida

4 IDENTIFICATION

South side of First between Palmetto & Magnolia. Buildings 4, 17/18, 15, 16.

PHOTO NO. 10 417



UNITED STATES DEPARTMENT OF THE INTERIOR
NATIONAL PARK SERVICE

NATIONAL REGISTER OF HISTORIC PLACES PROPERTY PHOTOGRAPH FORM

FOR NPS USE ONLY

RECIEVED APR 2 8 1976

JUN 1 5 1976

SEE INSTRUCTIONS IN HOW TO COMPLETE NATIONAL REGISTER FORMS

TYPE ALL ENTRIES -- ENCLOSE WITH PHOTOGRAPH

1 NAME

HISTORIC

Town of Sanford Architectural District

AND/OR COMMON

2 LOCATION

CITY, TOWN
Sanford

__VICINITY OF

STATE Florida

DATE ENTERED

county Seminole

3 PHOTO REFERENCE

PHOTO CREDIT Sharon Wells & Carl Shiver

DATE OF PHOTO 1976

NEGATIVE FILED AT Div. of Archives, Dept. of State
The Capitol, Tallahassee, Florida

4 IDENTIFICATION

DESCRIBE VIEW, DIRECTION, ETC. IF DISTRICT, GIVE BUILDING NAME & STREET

South side of First between Palmetto & Sanford, Building #3.

рното NO. 11 √ 17



UNITED STATES DEPARTMENT OF THE INTERIOR NATIONAL PARK SERVICE

NATIONAL REGISTER OF HISTORIC PLACES PROPERTY PHOTOGRAPH FORM

FOR NPS USE ONLY

RECIEVED APR 2 8 1976

DATE ENTERED JUN 1 5 1976

SEE INSTRUCTIONS IN HOW TO COMPLETE NATIONAL REGISTER FORMS TYPE ALL ENTRIES -- ENCLOSE WITH PHOTOGRAPH

1 NAME

HISTORIC

Town of Sanford Architectural District

AND/OR COMMON

2 LOCATION

CITY, TOWN
Sanford

__VICINITY OF

STATE

COUNTY

Florida

Seminole

3 PHOTO REFERENCE

PHOTO CREDIT Sharon Wells & Carl Shiver

DATE OF PHOTO 1976

NEGATIVE FILED AT Div. of Archives, Dept. of State
The Capitol, Tallahassee, Florida

4 IDENTIFICATION

DESCRIBE VIEW, DIRECTION, ETC. IF DISTRICT, GIVE BUILDING NAME & STREET

East side of Park at First; shows buildings 8, 16.

PHOTO NO. 12 より



UNITED STATES DEPARTMENT OF THE INTERIOR NATIONAL PARK SERVICE

NATIONAL REGISTER OF HISTORIC PLACES PROPERTY PHOTOGRAPH FORM

FOR NPS USE ONLY

RECIEVED

APR 2 8 1976

DATE ENTERED JUN 1 5 1976

SEE INSTRUCTIONS IN HOW TO COMPLETE NATIONAL REGISTER FORMS TYPE ALL ENTRIES -- ENCLOSE WITH PHOTOGRAPH

1 NAME

HISTORIC

Town of Sanford Architectural District

AND/OR COMMON

2 LOCATION

CITY, TOWN
Sanford

___VICINITY OF

STATE Florida COUNTY Seminole

3 PHOTO REFERENCE

PHOTO CREDIT Sharon Wells & Carl Shiver

DATE OF PHOTO 1976

NEGATIVE FILED AT Div. of Archives, Dept. of State
The Capitol, Tallahassee

4 IDENTIFICATION

DESCRIBE VIEW, DIRECTION, ETC. IF DISTRICT, GIVE BUILDING NAME & STREET

Southwest corner of Palmetto & First; south side of First. Buildings 4, 17/18.

рното NO. 13 У 17



> UNITED STATES DEPARTMENT OF THE INTERIOR NATIONAL PARK SERVICE

NATIONAL REGISTER OF HISTORIC PLACES PROPERTY PHOTOGRAPH FORM

FOR NPS USE ONLY RECIEVED APR 2 8 1976 JUN 1 5 1976 DATE ENTERED

SEE INSTRUCTIONS IN HOW TO COMPLETE NATIONAL REGISTER FORMS TYPE ALL ENTRIES -- ENCLOSE WITH PHOTOGRAPH

NAME

HISTORIC

Town of Sanford Architectural District

AND/OR COMMON

LOCATION

CITY, TOWN Sanford VICINITY OF

STATE Florida

COUNTY Seminole

PHOTO REFERENCE

Sharon Wells & Carl Shiver PHOTO CREDIT

1976' DATE OF PHOTO

Div. of Archives, Dept. of State NEGATIVE FILED AT The Capitol, Tallahassee, Florida

IDENTIFICATION

DESCRIBE VIEW, DIRECTION, ETC. IF DISTRICT. GIVE BUILDING NAME & STREET

Commercial Street looking northwest between Oak & Park, north side. Buildings 21, 20.

PHOTO NO. 14 417



UNITED STATES DEPARTMENT OF THE INTERIOR NATIONAL PARK SERVICE

NATIONAL REGISTER OF HISTORIC PLACES PROPERTY PHOTOGRAPH FORM

RECIEVED
APR 2 8 1976

DATE ENTERED JUN 1 5 1976

SEE INSTRUCTIONS IN HOW TO COMPLETE NATIONAL REGISTER FORMS

TYPE ALL ENTRIES -- ENCLOSE WITH PHOTOGRAPH

1 NAME

HISTORIC

Town of Sanford Architectural District

AND/OR COMMON

2 LOCATION

CITY, TOWN
Sanford

__VICINITY OF

STATE Florida COUNTY Seminole

3 PHOTO REFERENCE

PHOTO CREDIT Sharon Wells & Carl Shiver

DATE OF PHOTO 1976

NEGATIVE FILED AT Div. of Archives, Dept. of State
The Capitol, Tallahassee, Florida

4 IDENTIFICATION

DESCRIBE VIEW, DIRECTION, ETC. IF DISTRICT, GIVE BUILDING NAME & STREET

Southwest corner First & Park; west side of Park.

Building at corner #23, third building #22.

PHOTO NO. 15 火/フ



UNITED STATES DEPARTMENT OF THE INTERIOR
NATIONAL PARK SERVICE

NATIONAL REGISTER OF HISTORIC PLACES PROPERTY PHOTOGRAPH FORM

RECIEVED APR 2 8 1976

DATE ENTERED JUN 1 5 1976

SEE INSTRUCTIONS IN HOW TO COMPLETE NATIONAL REGISTER FORMS TYPE ALL ENTRIES -- ENCLOSE WITH PHOTOGRAPH

1 NAME

HISTORIC

Town of Sanford Architectural District

AND/OR COMMON

2 LOCATION

CITY, TOWN
Sanford

___VICINITY OF

STATE Florida COUNTY Seminole

3 PHOTO REFERENCE

PHOTO CREDIT Sharon Wells & Carl Shiver

DATE OF PHOTO 1976

Div. of Archives, Dept. of State

The Capitol, Tallahassee, Florida

4 IDENTIFICATION

North side of First St. looking from Magnolia. Building #12.

PHOTO NO.

16 417



UNITED STATES DEPARTMENT OF THE INTERIOR NATIONAL PARK SERVICE

NATIONAL REGISTER OF HISTORIC PLACES PROPERTY PHOTOGRAPH FORM

FOR NPS USE ONLY

RECIEVED APR 2 8 1976

DATE ENTERED JUN 1 5 1976

SEE INSTRUCTIONS IN HOW TO COMPLETE NATIONAL REGISTER FORMS

TYPE ALL ENTRIES -- ENCLOSE WITH PHOTOGRAPH

1 NAME

HISTORIC

Town of Sanford Architectural District

2 LOCATION

Sanford

CITY, TOWN

NEGATIVE FILED AT

_VICINITY OF

STATE Florida

DATE OF PHOTO

COUNTY Seminole

unknown

PHOTO REFERENCE

рното скеріт unknown

Div. of Archives, Dept. of State

The Capitol, Tallahassee, Florida

IDENTIFICATION

DESCRIBE VIEW, DIRECTION, ETC. IF DISTRICT, GIVE BUILDING NAME & STREET Old View, PICO Hotel (20), southwest corner.

РНОТО NO. 17 - 17