

NPS Number 70 - 3 - 10 - 0002



#PS Number 70-3-10.000 2 itle: Central of 2000. (lathan County, Second floor of Louis windows



70-3-10-0002 NPS Number Title: (entral of the Loc. Chatham County X Fust floor of an brake stop slowing truses and beams




NPS Number 70-3-10-0009 Title: Certial of Leongen Loc. Chathan County, Ha First floor of machine shop Showing doors wendows and ceiling beams



7 3 Number 70-3-/0-0005 Title: Central H Heorgia ioc. Chatlan County, Ma. Laterer view of blacksmith Shop showing Ceiling beams



NPS Number 70-3-10-0003 Title: Central H & an County & toude new of smokestack in



70-3-16-0002 NPS Number



#PS Number 70-3-10-0002



NPS Number 70-3-10-0002 Title: Central of Georgia Loc. Chatham County, Ha Inside men af planing mill showing dust work



NPS Number Title: Central of Heorgia Loc. Chatham Courty, Ha. Outside men of boiler room with its crenellated soof and accessory boiler som bulding.



NPS Number hatham Courty, crenellated roof



70-3-10-0002 NPS Number



NPS Number



NPS Number 70 - 3-/0 - 0002 Title: Central of Alargea Loc. Chatham County, Ha Outside meio of the machine shop with abutter blacksmith and are brake spops



70-3-10-1002 NPS Number Title: Central of Georgia Loc. Chathan County, Na. Outside was af machine shop Showing one of the entrances, windows, and lantern in the roof line



70-3-10-0002 NPS Number



NATIONAL REGISTER OF HISTORIC PLACES PROPERTY PHOTOGRAPH FORM (Type all entries - attach to or enclose with photograph)			Georgia COUNTY Chatham FOR NPS USE ONLY	
		ENTRY NUMBER	DATE	
NAME		- Ve and con-	77	
COMMON: Boiler ro	om		-	
	ine room			
2. LOCATION				
STREET AND NUMBER: Centr	al of Georgia Railway Com	pany Shop property		
	et and Louisville Road	run, cusp proposition,		
CITY OR TOWN:	st and Hoursville Road		-	
Savannah				
STATE:	CODE COUNTY		COD	
Georgia	10	Chatham	051	
3. PHOTO REFERENCE	1 1 1	Gnatham	1 331	
PHOTO CREDIT: Chatham	County-Savannah Metropol	itan Planning Commi	ecion	
DATE OF PHOTO: Novemb	ber, 1969	real Framming Commit	SSTUIL	
NEGATIVE FILED AT:		,		
Chatham County-Sa	vannah Metropolitan Plann	ing Commission		
4. IDENTIFICATION		<u> </u>		
DESCRIBE VIEW DIRECTION.	ETC.			
Outside view of boil northward.	er room with crenellated r	oof. The view is faci	ng	



STATE UNITED STATES DEPARTMENT OF THE INTERIOR NATIONAL PARK SERVICE Georgia COUNTY NATIONAL REGISTER OF HISTORIC PLACES Chatham PROPERTY PHOTOGRAPH FORM FOR NPS USE ONLY ENTRY NUMBER DATE (Type all entries - attach to or enclose with photograph) 70.2.2000 Z 1. NAME 0 COMMON: over all view of railroad buildings AND/OR HISTORIC 2. LOCATION street and number: Central of Georgia Railway Company Shop Property O between Jones Street and Louisville Road CITY OR TOWN: α JAN 21 1970 Savannah -STATE: COUNTY: CODE CODE Georgia 10 Chatham 5-0. 051 S 3. PHOTO REFERENCE Z рното скерит: Chatham County-Savannah Metropolitan Planning Commission DATE OF PHOTO: November, 1969 ш NEGATIVE FILED AT: Chatham County-Savannah Metropolitan Planning Commission ш 4. IDENTIFICATION S DESCRIBE VIEW, DIRECTION, ETC. Bird's eye view of Savannah, Georgia in 1891 showing the historic railroad buildings. Drawing by Augustus Koch. Original hanging in Davenport House in Savannah, Georgia.

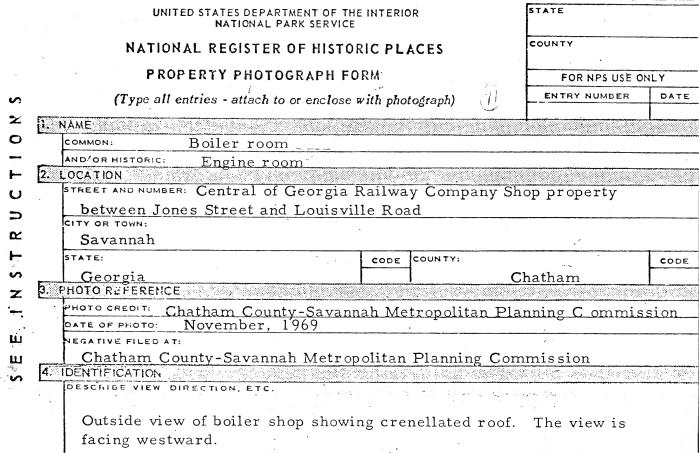


NPS Number entral men of co



NPS Number 70-3-/0-0003

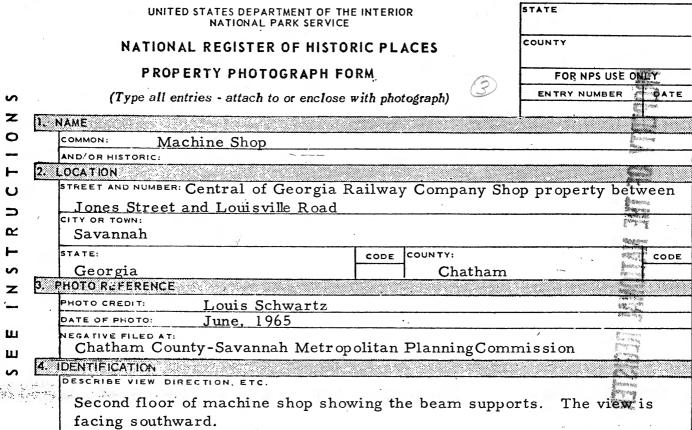






	UNITED STATES DEPARTMENT OF THE INTERIOR NATIONAL PARK SERVICE	STATE			
	NATIONAL REGISTER OF HISTORIC PLACES	COUNTY			
	PROPERTY PHOTOGRAPH FORM	FOR NPS USE ONLY			
S	(Type all entries - attach to or enclose with photograph)	ENTRY NUMBER	DATE		
z j	NAME	<u> </u>	1		
0	COMMON: Boiler room		*****************		
	AND/OR HISTORIC: Engine room		121		
⊢ 2.	LOCATION				
U	STREET AND NUMBER: Central of Georgia Railway Company Sh	op property			
5 .	between Jones Street and Louisville Road				
	CITY OR TOWN:		4.11		
œ	Savannah	F	*		
H	STATE: CODE COUNTY:	~. · · · · · · · · · · · · · · · · · · ·	CODE		
S	Georgia	Chatham			
z 3.	PHOTO REFERENCE		1		
-	PHOTO CREDIT: Chatham County-Savannah Metropolitan Planning Commission				
	DATE OF PHOTO: November, 1969	······································			
m .	NEGATIVE FILED AT:	, '			
ш	Chatham County-Savannah Metropolitan Planning Con	nmission			
S 4	IDENTIFICATION				
अन्तिकेटी न्	DESCRIBE VIEW DIRECTION, ETC.		e i e		
	Outside view of boiler room with crenellated roof. T	he view is facin	1g.		
× - 1	northward.		•		

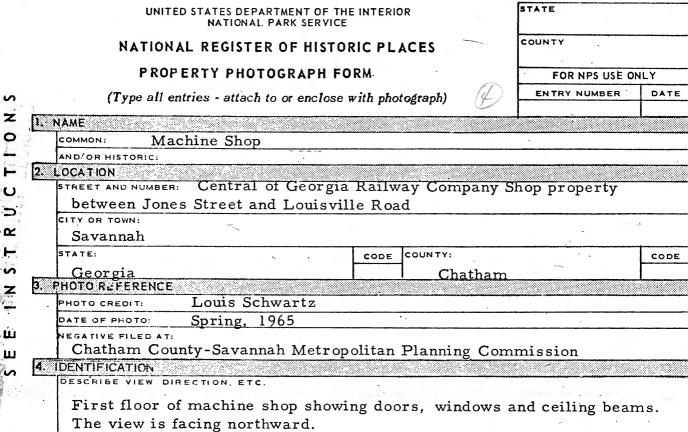




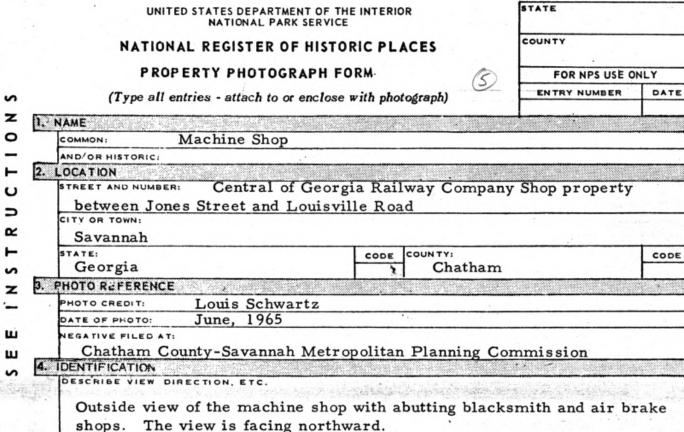



STATE UNITED STATES DEPARTMENT OF THE INTERIOR NATIONAL PARK SERVICE COUNTY NATIONAL REGISTER OF HISTORIC PLACES PROPERTY PHOTOGRAPH FORM FOR NPS USE ONLY ENTRY NUMBER DATE -{Type all entries - attach to or enclose with photograph) 1. NAME COMMON: Compressor room. AND/OR HISTORIC: Brick storage shed 2. LOCATION Central of Georgia Railway Company Shop property U between Jones Street and Louisville Road CITY OR TOWN: Savannah STATE: COUNTY: CODE CODE Georgia Chatham B. PHOTO REFERENCE PHOTO CREDIT: Chatham County-Savannah Metropolitan Planning C ommission November, 1969 DATE OF PHOTO: Li. Chatham County-Savannah Metropolitan Planning Commission ш 4. IDENTIFICATION DESCRIBE VIEW DIRECTION, ETC. Outside view of compressor room. The view is facing southward.

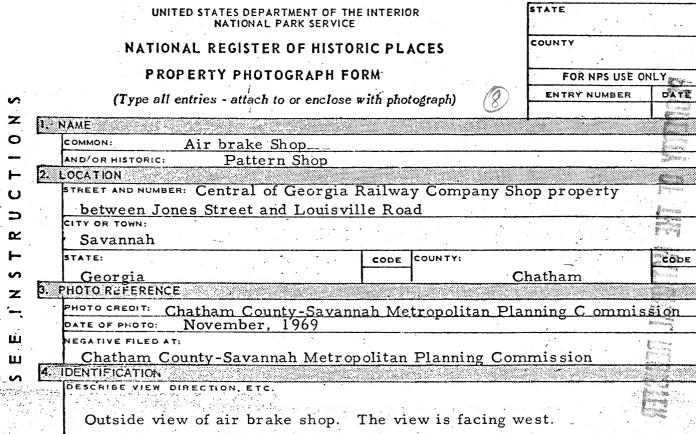




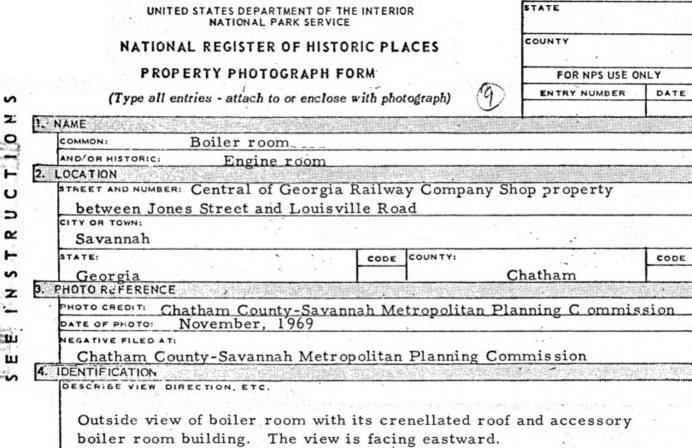




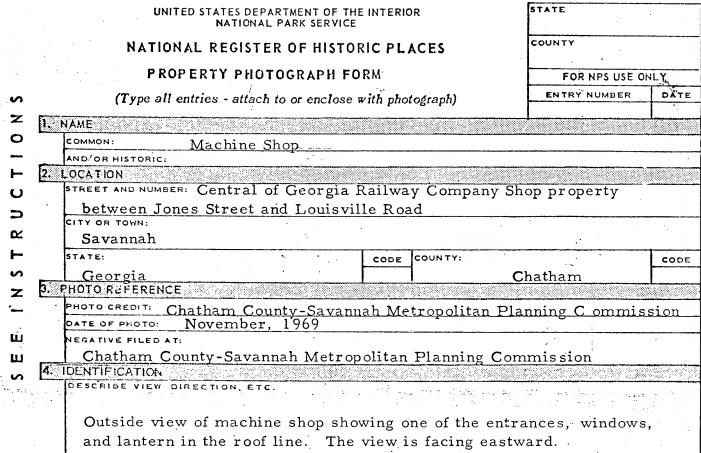








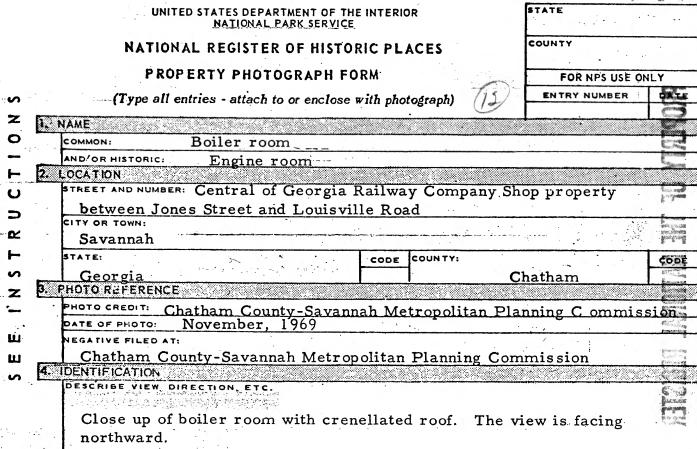




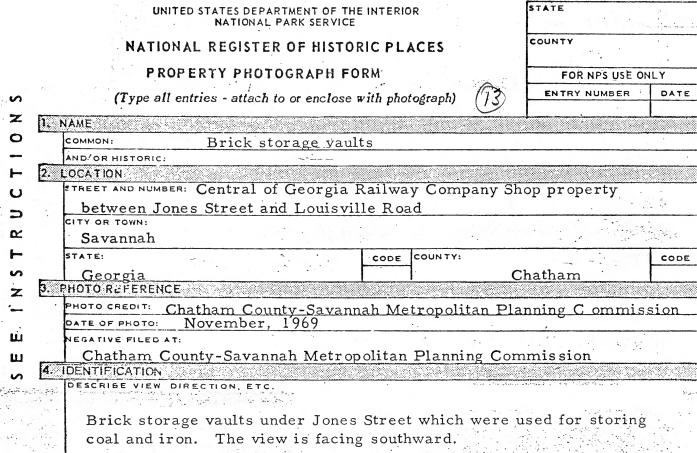



STATE UNITED STATES DEPARTMENT OF THE INTERIOR NATIONAL PARK SERVICE COUNTY NATIONAL REGISTER OF HISTORIC PLACES PROPERTY PHOTOGRAPH FORM FOR NPS USE ONLY ENTRY NUMBER DATE (Type all entries - attach to or enclose with photograph) S . NAME 0 COMMON: Air brake Shop__ AND/OR HISTORIC: Pattern Shop 2. LOCATION STREET AND NUMBER: Central of Georgia Railway Company Shop property between Jones Street and Louisville Road CITY OR TOWN: 2 Savannah STATE: COUNTY: CODE CODE Georgia Chatham 3. PHOTO REFERENCE Chatham County-Savannah Metropolitan Planning Commission November, 1969 DATE OF PHOTO: Li. NEGATIVE FILED AT: Chatham County-Savannah Metropolitan Planning Commission ш 4. IDENTIFICATION DESCRIBE VIEW DIRECTION, ETC. Second floor of air brake shop showing windows, dust work, and diagonal floor boards. The view is facing westward.











	UNITED STATES DEPARTMENT OF THE INTERIOR NATIONAL PARK SERVICE	STATE	194
	NATIONAL REGISTER OF HISTORIC PLACES	COUNTY	
1.7	PROPERTY PHOTOGRAPH FORM	FOR NPS USE OF	NLY
S	(Type all entries - attach to or enclose with photograph)	ENTRY NUMBER	DATE
Z	1. NAME	L	1
0	common: Air Brake Shop		5"
-	AND/OR HISTORIC: Pattern Shop		00
H	2. LOCATION		
U	STREET AND NUMBER: Central of Georgia Railway Company Sh	op property	- 5.5
>	between Jones Street and Louisville Road		ļai-
2	CITY OR TOWN:	7, 5 3	Pr.
	Savannah		April 1
-	STATE: CODE COUNTY:		CODE
S		hatham	
Z	3. PHOTO REFERENCE		
	PHOTO CREDIT: Chatham County-Savannah Metropolitan Pla	nning C ommis	sion
	DATE OF PHOTO: November, 1969		
W.	NEGATIVE FILED AT:		- 1
ш	Chatham County-Savannah Metropolitan Planning Con	ımis sion	
S	4. IDENTIFICATION		
	DESCRIBE VIEW DIRECTION, ETC.		
na njedi	First floor of air brake shop showing trusses and bea	ms. The view	A STATE OF THE PARTY OF THE PAR
	is facing north		
	그 얼마나 나는 그 그 그 그 아이들은 그는 그 그 그 그 그 그 그 그 그 그 그 그 그 그 그 그 그 그		



STATE UNITED STATES DEPARTMENT OF THE INTERIOR NATIONAL PARK SERVICE COUNTY NATIONAL REGISTER OF HISTORIC PLACES PROPERTY PHOTOGRAPH FORM FOR NPS USE ONLY ENTRY NUMBER DATE (Type all entries - attach to or enclose with photograph) NAME COMMON: Blacksmith Shop AND/OR HISTORIC: 2. LOCATION STREET AND NUMBER: Central of Georgia Railway Company Shop property between Jones Street and Louisville Road CITY OR TOWN: 2 Savannah STATE COUNTY: CODE CODE Georgia Chatham 3. PHOTO REFERENCE Z Chatham County-Savannah Metropolitan Planning Commission November, 1969 DATE OF PHOTO: Ŵ. NEGATIVE FILED AT: Chatham County-Savannah Metropolitan Planning Commission 4. IDENTIFICATION DESCRIBE VIEW DIRECTION, ETC. Outside view of blacksmith shop with smokestack in background. The view is facing north westwardly.



STATE UNITED STATES DEPARTMENT OF THE INTERIOR NATIONAL PARK SERVICE COUNTY NATIONAL REGISTER OF HISTORIC PLACES PROPERTY PHOTOGRAPH FORM FOR NPS USE ONLY ENTRY NUMBER DATE (Type all entries - attach to or enclose with photograph) 1. NAME COMMON: Blacksmith Shop___ AND/OR HISTORIC: 2. LOCATION STREET AND NUMBER: Central of Georgia Railway Company Shop property U between Jones Street and Louisville Road CITY OR TOWN: 2 Savannah STATE: CODE COUNTY: CODE Georgia Chatham 3. PHOTO REFERENCE PHOTO CREDIT: Chatham County-Savannah Metropolitan Planning C ommission November, 1969 DATE OF PHOTO. **LÚ** NEGATIVE FILED AT: Chatham County-Savannah Metropolitan Planning Commission ш 4. IDENTIFICATION DESCRIBE VIEW DIRECTION, ETC. and the same is the second and the s Interior view of blacksmith shop showing ceiling beams and door. The view is facing westward.

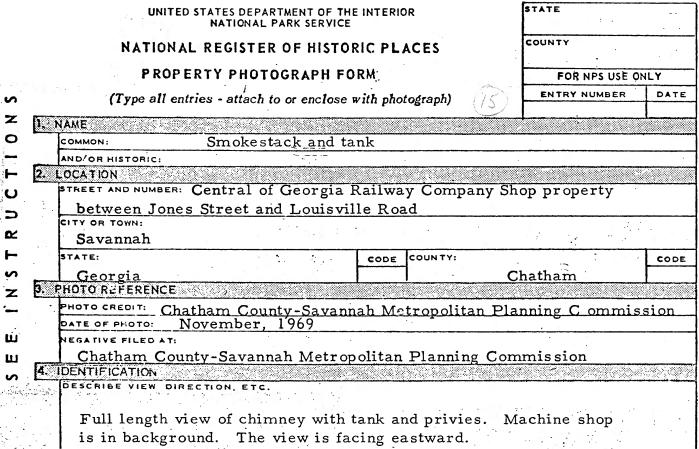


STATE UNITED STATES DEPARTMENT OF THE INTERIOR NATIONAL PARK SERVICE COUNTY NATIONAL REGISTER OF HISTORIC PLACES PROPERTY PHOTOGRAPH FORM FOR NPS USE ONLY ENTRY NUMBER DATE (Type all entries - attach to or enclose with photograph) S 1. NAME 0 COMMON: Planing mill AND/OR HISTORICE Carpenter's shop 2. LOCATION Central of Georgia Railway Company Shop property STREET AND NUMBER: between Jones Street and Louisville Road CITY OR TOWN: 2 Savannah STATE: COUNTY: CODE CODE Chatham Georgia B. PHOTO REFERENCE Z Chatham County-Savannah Metropolitan Planning Commission November, 1969 w NEGATIVE FILED AT: Chatham County-Savannah Metropolitan Planning Commission 4. IDENTIFICATION DESCRIBE VIEW DIRECTION ETC. Inside view of planing mill showing dust work. The view is facing westward.

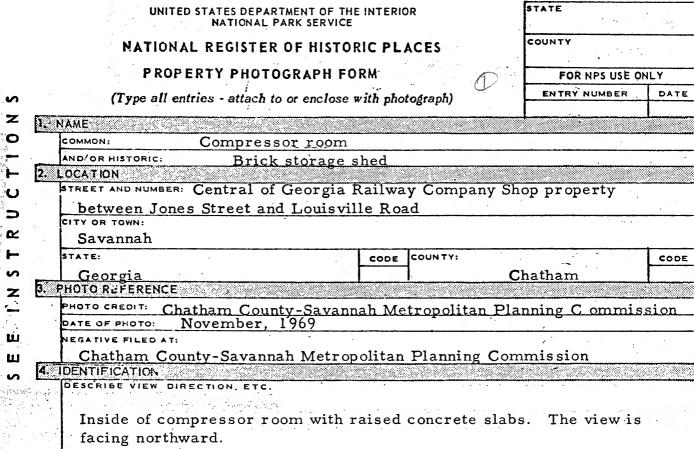


	UNITED STATES DEPARTMENT OF THE INTERIOR NATIONAL PARK SERVICE NATIONAL REGISTER OF HISTORIC PLACES PROPERTY PHOTOGRAPH FORM			COUNTY	
				FOR NPS USE ONLY	
2	(Type all entries - attach to or enclose w	ith pho	tograph) 14	ENTRY NUMBER	DATE
Z	NAME				1 '
)	COMMON: Smokestack and tank with	n priv	ries		
	AND/OR HISTORIC:				
2.					2
)	STREET AND NUMBER: Central of Georgia Railway Company Shop property				
)	_between Jones Street and Louisville Road				
	Savannah	-	,	.*	;
	STATE:	CODE	COUNTY:		CODE
	Georgia		Chatha	m	
3.	PHOTO REFERENCE				
	PHOTO CREDIT: Louis Schwartz				
	DATE OF PHOTO: Spring, 1965				
	NEGATIVE FILED AT: Chatham County-Savannah Metropolitan Planning Commission				
4	IDENTIFICATION		<u> </u>		
Barrie .	DESCRIBE VIEW DIRECTION, ETC.				
				•	
	Deterior of an almost 1 to 1		·		
	Detailed view of smokestack, tank	and p	rivies.	•	
	The view is facing westward.				











Central of Deorgia Shop Property - Savannal, Chatham Co. Red Building - looking west Central of Aleorgia Railway Company, Shop Property




Red Building, looking East Central of Georgia Railway Company, Shop Property



Story Building, looking & W Central of A eorgian Railway
Company Shop Property



Northern Most Berlige , Cooking S. W. Central of Leorgia Railway Company Shop Property




Central of Georgia Railway Company Shop Property Southern Most Budge looking N.E. Chatam County april, 27



Cotton Gard Sates looking west Central of Glorgia Railway Company Shop Property Chatham County.



Central of Deorgia Lailway Company Shop Property Chatham County, Down Treeght Warehouse, looking N.E.



Central of A lorgia Railway Company Shop Property 8 Up Freight Workhouse, looking S.W.



Gentral of Georgia Railway Company Shop Property New Stone House, looking South Chatham County, All



Central of Aleongia Railway Company Stop Property 10 New Store House, booking west



Central of Alorgia Railway Company shop Property 11 Chathan County, Interior, New Store House, looking N.E.



Central of Aeorgia Railway Company shop Property Chatham Country No. Carpentry Shop looking Northeast



Central of Al eorgia Railway Company Shop Property Chatham County AR. Carpentry Shop Interior looking Northwest



Coach Shop Cooking S.W. Central of Seorgia Railway Company shop Property Chatham County, Sa



Interior of Coach Step, looking N.F. Central of Aleongia Railway Company Shop Boperty Chatham County



Paint Shop, looking Northeast Central of Georgia Railway Company Shop Property Chatham County



Central of Steorgia Railway Company Shop Property Chatham County, Ha. Intervi of Paint Sky Bokeng N.J.



Lumber Storage Room, lowbeing Mortheast. Central of Georgia Railway Company Stop Property Chatham County Sta.



Interior - Electrical Shop looking east Central of Heorgia Railway Company Shop Property Chatham County, Ha.