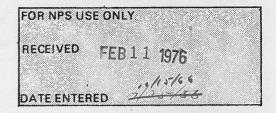


Form No. 10-301a (Pev. 10-7.+)

> UNITED STATES DEPARTMENT OF THE INTERIOR NATIONAL PARK SERVICE

### NATIONAL REGISTER OF HISTORIC PLACES PROPERTY PHOTOGRAPH FORM



#### SEE INSTRUCTIONS IN HOW TO COMPLETE NATIONAL REGISTER FORMS TYPE ALL ENTRIES ENCLOSE WITH PHOTOGRAPH

-		
1	NAME	
10	I WI MIVIAS	

HISTORIC HORSESHOE BEND BATTLE GROUND

AND/OR COMMON

HORSESHOE BEND NATIONAL MILITARY PARK

2 LOCATIO	DN		
CITY, TOWN		COUNTY	STATE
Daviston	and the second	Tallapoosa	Alabama
3 PHOTO F	REFERENCE		
PHOTO CREDIT	Horseshoe Bend NMP	DATE OF PHOTO	8/26/75

NEGATIVE FILED AT Horseshoe Bend National Military Park

18			à.
		14	
1		а.	
-	4	٠	
1	Ξ.		

**IDENTIFICATION** 

DESCRIBE VIEW, DIRECTION, ETC. IF DISTRICT, GIVE BUILDING NAME & STREET

PHOTO NO.

145


Tohopeka Village Site (No. HS-4) - Looking Southeast



Form No. 10-301a (Pev. 10-7.)

#### UNITED STATES DEPARTMENT OF THE INTERIOR NATIONAL PARK SERVICE

# NATIONAL REGISTER OF HISTORIC PLACES PROPERTY PHOTOGRAPH FORM



### SEE INSTRUCTIONS IN HOW TO COMPLETE NATIONAL REGISTER FORMS TYPE ALL ENTRIES ENCLOSE WITH PHOTOGRAPH

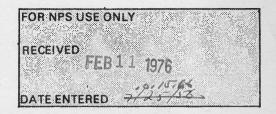
1	NAME				
	HISTORIC	Horseshoe Ben	d Battle Groun	d	
	AND/OR COMMON	Horseshoe Ben	d National Mil	itary Park	
2	LOCATIO				
	CITY. TOWN Daviston			COUNTY Tal lapoosa	state Alabama
3 PHOTO REFERENCE PHOTO CREDIT Horseshoe Bend NMP DATE OF PHOTO 8/26/75					/26/75
		Horseshoe Be			
4	IDENTIFI DESCRIBE VIEW, D	CATION	GIVE BUILDING NAME &	STREET	PHOTO NO. 2 45
	and the second se	Village Site ()			



Form No. 10-301a (Pev. 10-7.)

> UNITED STATES DEPARTMENT OF THE INTERIOR NATIONAL PARK SERVICE

### NATIONAL REGISTER OF HISTORIC PLACES PROPERTY PHOTOGRAPH FORM



			PLETE NATIONAL REGIST		
	ТҮР	E ALL ENTRIES	ENCLOSE WITH PHOTOGR	APH	
1 NAME	S 41				
HISTORIC	Horseshoe Bend	Battle Ground			
AND/OR COMMO	Horseshoe Bend	National Mili	tary Park		
2 LOCATI	ON				
CITY, TOWN Daviston	int C III		COUNTY Tallapoesa	STATE Alabama	
PHOTO	REFERENCE				
PHOTO CREDIT	Horseshoe Be	nd NMP	DATE OF PHOTO	8/26/75	
NEGATIVE FILED	AT Horseshoe Be	nd National Mi	litary Park		
<b>IDENTIF</b>	FICATION		·		
	DIRECTION, ETC. IF DISTRIC	, GIVE BUILDING NAME &	STREET	ΡΗΟΤΟ ΝΟ.	3 efs
	DIRECTION, ETC. IF DISTRIC	r, give building name &	STREET	ΡΗΟΤΟ ΝΟ.	3*

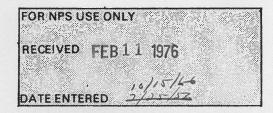
Indian Barricade Site (No. HS-6) - Looking southeast



Form No. 10-301a (Pev. 10-7.)

#### UNITED STATES DEPARTMENT OF THE INTERIOR NATIONAL PARK SERVICE

## NATIONAL REGISTER OF HISTORIC PLACES PROPERTY PHOTOGRAPH FORM



#### SEE INSTRUCTIONS IN HOW TO COMPLETE NATIONAL REGISTER FORMS TYPE ALL ENTRIES ENCLOSE WITH PHOTOGRAPH

1	NAME
1	NAME

HISTORIC Horseshoe Bend Battle Ground

AND/OR COMMON

Horseshoe Bend National Military Park

CITY, TOWN	_X_VICINITY OF	COUNTY	STATE
Daviston		Tal lapoosa	Alabama

PHOTO CREDIT Horseshoe Bend NMP

DATE OF PHOTO

NEGATIVE FILED AT Horseshoe Bend National Military Park

IDENTIFICATION

DESCRIBE VIEW, DIRECTION, ETC. IF DISTRICT, GIVE BUILDING NAME & STREET

PHOTO NO.

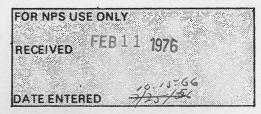
Aerial View of "Horseshoe Bend" area of park Piers of historic Miller Bridge in lower right hand corner of photo



Form No. 10-301a (Pev. 10-7.+)

> UNITED STATES DEPARTMENT OF THE INTERIOR NATIONAL PARK SERVICE

## NATIONAL REGISTER OF HISTORIC PLACES PROPERTY PHOTOGRAPH FORM



	SE			<i>E NATIONAL REGISTE</i> OSE WITH PHOTOGRA		
1	NAME HISTORIC	Horseshoe Bend	Battleground	•		
	AND/OR COMMON	Horseshoe Bend	National Milita	ary Park		
2	LOCATIO	N		-	*	
	CITY. TOWN Daviston	Witt DEPOSIT	X VICINITY OF	COUNTY Tallapoosa	STATE Alabama	
3	PHOTO R	EFERENCE				
	PHOTO CREDIT	Horseshoe Bend NM	IP.	DATE OF PHOTO		
	NEGATIVE FILED AT	Horseshoe Bend	National Milita	ary Park		
4	IDENTIFI	CATION			Serjes su	DIO
	DESCRIBE VIEW DIE	ECTION ETC LE DISTRICT GIVE	BUILDING NAME & STREET		PHOTO NO.	541-

Air view of Horseshoe Bend National Military Park.