

Butchertown Historic District, Louisville, Jefferson County, Ky. Caufield and Shook, Inc., from Metropolitan Preservation Plan (Louisville: FOMCOG, 1973).

Photo 1. The Stockyards Exchange Building located on the corner of East Main Street and Baxter Ave., from the northwest.



Butchertown Historic District, Louisville, Jefferson County, Ky. Caufield and Shook, Inc., from Metropolitan Preservation Plan (Louisville: FOMCOG, 1973).

Photo 2. Front entrance of the Bourbon Stockyards, east of the Exchange Building. JUN 14 1976



Photo 3. L & N Railroad Bridge over Beargrass Creek. Part of Stockyards in background.

JUN 14 1976



Photo 4. 1000 block of Story Ave. looking west. Note business establishments associated with nearby stockyards.

JUN 14 1976



Photo 5. Portion of 1000 block of Story Avenue, looking southwest toward Main Street. House of John W. Story, carpenter-builder of porkhouses.



Butchertown Historic District, Louisville, Jefferson County, Ky. Douglas L. Stern, October 1974, 2111 Eastern Parkway, Louisville

Photo 6. Story Avenue looking east from intersection of Buchanan Avenue.

JUN 14 1976



Butchertown Historic District, Louisville, Jefferson County, Ky. Mark Thompson, 2749 Cliffwood Ave., Louisville, May 1975.

Photo 7. Side of structure showing old sign for "Louisville Butchers Hide & Tallow" on Buchanan north of Story Avenue.

JUN 14 1976



Photo 8. 1500 block Story Avenue at intersection of Adams, looking east, I-64 in background.

JUN 14 1976



Butchertown Historic District, Louisville, Jefferson County, Ky. Douglas L. Stern, October 1974, 2111 Eastern Parkway, Louisville

Photo 9. Story Avenue from Adams toward the southeast.

JUN 14 1976



Butchertown Historic District, Louisville, Jefferson County, Ky. Bob Hutchinson, April 1974, 4225 Norbourne Blvd., Louisville

Photo 10. Hadley Pottery Co., 1570 Story Avenue, from northwest.

JUN 1 4 1976



Butchertown Historic District, Louisville, Jefferson County, Ky. Mark Thompson, May 1975, 2749 Cliffwood Avenue, Louisville, Photo 11. 1600 block of Story Ave.

looking east at the intersection of Ohio, Frankfort, and Story. Kirchner's Cafe was originally Rehm's grocery; Grace Immanuel Chunch in center.



Butchertown Historic District, Louisville, Jefferson County, Ky. Bob Hutchinson, April 1974, 4225 Norbourne Blvd., Louisville,

Photo 12. View from southwest of Colonel Fred Geiger House (Linden Hill) behind southeast corner of Story and Frankfort Avenues.



Photo 13. 200 block of Ohio Ave., looking northeast. Floodwall in right foreground. Note two-story gallery and exterior stair at Center.



Photo 14. 1618-22 Story Avenue looking southeast. The Hadley house (now Arts Center Association) in center. All three houses dates from ca. 1850s.



Photo 15. 1638 and 1642 Story Ave. looking southeast. At left is former Altmann's Saloon, later known as "Last Chance Saloon. JUN 14 1976



Photo 16. 1600 block of Story Ave. looking southeast from 1638 (Last Chance Saloon).

JUN 1 4 1976



Photo 17. Grocers Ice and Cold Storage Company, 609 East Main Street at Hancock, looking north.



Photo 18. Marcus Lindsey United Methodist Church, 80l East Main Street, at Shelby, looking northeast. JUN 14 1976



Photo 19. 900 block of East Main Street, looking west. Note herringbone brick sidewalk. Variant of frame camelback shotgun house in foreground.



Photo 20. 1000 block of Main Street. Intersection of Wenzel looking northwest. Castiron shopfront with residence over, still with original use.



Butchertown Historic District, Louisville, Jefferson County, Ky. Bob Hutchinson, April 1974, 4225 Norbourne Blvd., Louisville

Photo 21. Shopfront with residence ("Whitestone type") above on East Main Street, looking northwest.

Note apse of St. Joseph's Church at left.

JUN 14 1976



Butchertown Historic District. Louisville, Jefferson County, Ky. Mark Thompson, May 1975, 2749 Cliffwood Avenue, Louisville Photo 22. 600 block of Washington St. looking southwest toward Hancock St., I-65 in background. At right is rear of Grocers Ice & Cold Storage Co. bldg. (see photo 17). One of oldest houses

in district at left.



Butchertown Historic District, Louisville, Jefferson County, Ky. Bob Hutchinson, April 1974, 4225 Norbourne Boulevard, Louisville

Photo 23. "Thomas A. Edison House," 729-731 East Washington Street, from the south. (Edison lived in left portion.) JUN 14 1976



Butchertown Historic District, Louisville, Jefferson County, Ky. Douglas L. Stern, October 1974, 2111 Eastern Parkway, Louisville

Photo 24. Washington St. looking

southwest toward downtown Louisville (note office tower in distance), taken from Campbell Street. More substantial dwellings, but of typical mixed scale and material UN 14 1976



Butchertown Historic District, Louisville, Jefferson County, Ky. Bob Hutchinson, 4225 Nourbourne Boulevard, Louisville

Photo 25. Wesley Community House 803 East Washington Street, looking north.

JUN 1 4 1976



Butchertown Historic District, Louisville, Jefferson County, Ky. Douglas L. Stern, October 1974, 2111 Eastern Parkway, Louisville Photo 26. North side of 800 block

of Washington St. looking northwest toward Wesley Community House. Note typical corner market at right. Most unified block in district 1976



Butchertown Historic District. Louisville, Jefferson County, Ky. Bob Hutchinson, April 1974, 4225 Norbourne Blvd. Louisville Photo 27. Residence with

Photo 27. Residence with "Venetian Gothic" porch (asphalt surface recent), at 909 East Washington Street looking north.



Butchertown Historic District, Louisville, Jefferson County, Ky. Mark Thompson, May 1975, 2749 Cliffwood Avenue, Louisville Photo 28. Intersection of East

Washington and Wenzel Streets looking east toward 1000 block of Washington. Note corner store and fine double house at right.



Photo 29. 1000 block of East
Washington looking east; all the houses
on the north side shown here date
from before 1884.

JUN 14 1976



Butchertown Historic District, Louisville, Jefferson County, Ky. Mark Thompson, May 1975, 2749 Cliffwood Avenue, Louisville Photo 30, 1000 block of East

Washington looking northwest.
Example of inappropriate renovation in process at left. Brick camelback shotgun with recessed gallery at right.




Photo 31. 1000 block of East
Washington looking southeast.
Typical combination of residential
and commercial use.



Butchertown Historic District, Louisville, Jefferson County, Ky. Bob Hutchinson, April 1974, 4225 Norbourne Blvd., Louisville Photo 32. Bakery Square (formerly Louisville Silvering & Beveling Co. Hellmueller Baking Co.), 1324 East Washington St. View of east side from southeast. Outstanding example of adaptive restoration.



Photo 33. Looking east on Washington St. at intersection of Wenzel. Bakery Square on right (1870), St. Joseph Church on right (1883), former firehouse on left (1873). Adams, 1976 Street in the distance.



Butchertown Historic District, Louisville, Jefferson County, Ky. Bob Hutchinson, April 1974, 4225 Norbourne Blvd., Louisville Photo 34. Washington at Webster

Streets, looking northeast. Fine group of identical brick camelback shotgun houses.

JUN 14 1976




Photo 35. Intersection of Quincy and Webster Streets looking southeast, St. Joseph Church in background. Note more modest frame camelback shotgun houses directly behind brick examples at right (see photo 34).



Butchertown Historic District, Louisville, Jefferson County, Ky. Bob Hutchinson, April 1974,

4225 Norbourne Blvd., Louisville

Photo 36. St. Joseph's Roman Catholic Church, 1406 East Washington Street, from west.

JUN 1 4 1976



Photo 37. St. Joseph's Roman Catholic Church, 1406 East Washington Street, detail of facade (faces north). JUN 14 1976



Spires and upper part of Photo 38. west (actually north) facade of St. Joseph's Roman Catholic Church, 1406 East Washington Street.



Butchertown Historic District, Louisville, Jefferson County, Ky. Bob Hutchinson, April 1974, 4225 Norbourne Blvd., Louisville Photo 39. Allen House (former

Fire Station No. 10), 1419 East Washington St., facade from south (cornice removed). Note inscription "J. M. Letterle," at top JUN 14 1976



Butchertown Historic District, Louisville, Jefferson County, Ky. Bob Hutchinson, April 1974, 4225 Norbourne Blvd., Louisville Photo 40. 1423 East Washington St.

from southeast. Unusual combination of brick shotgun and frame camelback. (Allen House at left.)

JUN 14 1976



Butchertown Historic District, Louisville, Jefferson County, Ky. Mark Thompson, May 1975, 2749 Cliffwood Avenue, Louisville Photo 41. Cobbled alley with stone

drainage channel behind 1423 East Washington. St. Joseph School in background.

JUN 1 4 1976



Photo 42. E S Tichenor Company, 122 North Adams at Washington Street from northeast.

JUN 14 1976



Butchertown Historic District, Louisville, Jefferson County, Ky. Douglas L. Stern, October 1974, 2111 Eastern Parkway, Louisville

Photo 43. Washington Street looking north(east) toward Adams Street.


St. Joseph Church at right, Allen House at left.

JUN 14 1976



Photo 44. 129 North Adams Street from west. The porch—a later addition—has recently been removed.

JUN 1 4 1976



Butchertown Historic District, Louisville, Jefferson County, Ky, Mark Thompson, May 1975, 2749 Cliffwood Avenue, Louisville

Photo 45. 100 block of Adams Street looking northeast. JUN 14 1976



Photo 46. Butcher's Trade shop, 117 Adams Street, from west 1976



Photo 47. Large early double house, 727-729 Franklin Street, from south.

JUN 14 1976



Butchertown Historic District, Louisville, Jefferson County, Ky. Douglas L. Stern, October 1974, 2111 Eastern Parkway, Louisville

Photo 48. Franklin Street looking east near intersection of Wenzel Avenue.

JUN 1 4 1976



Butchertown Historic District, Louisville, Jefferson County, Ky. Mark Thompson, May 1975, 2749 Cliffwood Avenue, Louisville

Photo 49. 1400 block of Quincy Avenue, north of floodwall looking northwest. Handsome example of brick shotgun house without camelback (unless upper story was

removed), showing typical recessed side gallery. Note herringbone brick sidewalk.

JUN 14 1976



Butchertown Historic District, Louisville, Jefferson County, Ky. Mark Thompson, May 1975, 2749 Cliffwood Avenue, Louisville

Photo 50. 1500 block of Quincy north of floodwall (I-64 in back-ground). Late version of shotgun facades at left.

JUN 14 1976



Butchertown Historic District, Louisville, Jefferson County, Ky. Mark Thompson, May 1975, 2749 Cliffwood Avenue, Louisville

Photo 51. Tri-city Hide & Tallow Co., 927 Geiger Street, looking northeast.



Butchertown Historic District Louisville Jefferson County AUG 23 1976 Kentucky

Mark Thompson May 1975 2749 Cliffwood Avenue, Louisville

Photo 52. 100 block of Campbell Street looking north from floodwall (at right).



Butchertown Historic District Louisville Jefferson County AUG 23 1976 Kentucky

Mark Thompson May 1975 2749 Cliffwood Avenue, Louisville

Photo 53. 1633 Story Avenue (Edward Stoecker House) looking north.



Butchertown Historic District Louisville Jefferson County AUG 23 1976 Kentucky

Mark Thompson May 1975 2749 Cliffwood Avenue, Louisville

Photo 54. Detail of front gate at 927 East Main Street.