

UNITED STATES DEPARTMENT OF THE INTERIOR NATIONAL PARK SERVICE

NATIONAL REGISTER OF HISTORIC PLACES PROPERTY PHOTOGRAPH FORM

RECEIVED DATE ENTERED

FOR NPS USE ONLY

SEE INSTRUCTIONS IN HOW TO COMPLETE NATIONAL REGISTER FORMS TYPE ALL ENTRIES -- ENCLOSE WITH PHOTOGRAPH



CITY, TOWN

PHOTO CREDIT

HISTORIC

Oxford Historic District AND/OR COMMON



0xford

VICINITY OF

COUNTY Newton

STATE Georgia

PHOTO REFERENCE

NEGATIVE FILED AT Department of Natural Resources

David Kaminsky

IDENTIFICATION

DESCRIBE VIEW, DIRECTION, ETC. IF DISTRICT, GIVE BUILDING NAME & STREET

PHOTO NO:

DATE OF PHOTO March, 1975

facing Southwest

Allen Memorial Methodist Church, corner of Pierce and Whatcoat Street; photographer



NATIONAL REGISTER OF HISTORIC PLACES PROPERTY PHOTOGRAPH FORM

FOR NPS USE ONLY

RECEIVEDAPR 1 7 1975

DATE ENTERED JUN 5 1975

SEE INSTRUCTIONS IN HOW TO COMPLETE NATIONAL REGISTER FORMS TYPE ALL ENTRIES -- ENCLOSE WITH PHOTOGRAPH

NAME

HISTORIC

Oxford Historic District

AND/OR COMMON

2 LOCATION

CITY, TOWN

Oxford ____VICINITY OF

COUNTY Newton state Georgia

3 PHOTO REFERENCE

РНОТО CREDIT David Kaminsky

DATE OF PHOTO March, 1975

NEGATIVE FILED AT Department of Natural Resources

IDENTIFICATION

DESCRIBE VIEW DIRECTION ETC. IF DISTRICT. GIVE BUILDING NAME & STREET

Southeast quadrant of Oxford College including Science Hall, Language Hall and Candler Hall; photographer facing Southeast



NATIONAL PARK SERVICE RECEIVED NATIONAL REGISTER OF HISTORIC PLACES PROPERTY PHOTOGRAPH FORM DATE ENTERED SEE INSTRUCTIONS IN HOW TO COMPLETE NATIONAL REGISTER FORMS

TYPE ALL ENTRIES -- IENCLOSE WITH PHOTOGRAPH

NAME HISTORIC

Oxford Historic District

LOCATION

PHOTO CREDIT

AND/OR COMMON

_VICINITY OF

COUNTY Newton

IFOR NPS USE ONLY

STATE

CITY, TOWN 0xford

PHOTO REFERENCE

David Kaminsky

March, 1975 **DATE OF PHOTO**

Department of Natural Resources **NEGATIVE FILED AT**

Georgia

IDENTIFICATION

DESCRIBE VIEW, DIRECTION, ETC. IF DISTRICT, GIVE BUILDING NAME & STREET on Watson Street; photographer facing North

PHOTO NO.



UNITED STATES DEPARTMENT OF THE INTERIOR
NATIONAL PARK SERVICE

NATIONAL REGISTER OF HISTORIC PLACES PROPERTY PHOTOGRAPH FORM

FOR NPS USE ONLY

DATE ENTERED

1975

SEE INSTRUCTIONS IN HOW TO COMPLETE NATIONAL REGISTER FORMS

TYPE ALL ENTRIES -- IENCLOSE WITH PHOTOGRAPH



HISTORIC

Oxford Historic District

2 LOCATION

CITY, TOWN

___VICINITY OF

COUNTY Newton STATE Georgia

3 PHOTO REFERENCE

PHOTO CREDIT David Kaminsky

0xford

DATE OF PHOTO March, 1975

NEGATIVE FILEDAT Department of Natural Resources

4 IDENTIFICATION

DESCRIBE VIEW, DIRECTION, ETC. IF DISTRICT, GIVE BUILDING NAME & STREET

PHOTO NO.

Front facade of Capers-Dickson House; photographer facing North



UNITED STATES DEPARTMENT OF THE INTERIOR NATIONAL PARK SERVICE

NATIONAL REGISTER OF HISTORIC PLACES PROPERTY PHOTOGRAPH FORM

RECEIVED APR 1 7 1975 DATE ENTERED

FOR NPS USE ONLY

SEE INSTRUCTIONS IN HOW TO COMPLETE NATIONAL REGISTER FORMS TYPE ALL ENTRIES -- ENCLOSE WITH PHOTOGRAPH



HISTORIC

Oxford Historic District

LOCATION

PHOTO CREDIT

NEGATIVE FILED AT

AND/OR COMMON

CITY, TOWN 0xford

VICINITY OF

DATE OF PHOTO

Georgia

March, 1975

PHOTO REFERENCE

David Kaminsky


Department of Natural Resources

IDENTIFICATION




DESCRIBE VIEW, DIRECTION, ETC. IF DISTRICT, GIVE BUILDING NAME & STREET Haygood House on Wesley Street; photographer facing West

PHOTO NO:



UNITED STATES DEPARTMENT OF THE INTERIOR NATIONAL PARK SERVICE

NATIONAL REGISTER OF HISTORIC PLACES PROPERTY PHOTOGRAPH FORM



SEE INSTRUCTIONS IN HOW TO COMPLETE NATIONAL REGISTER FORMS TYPE ALL ENTRIES -- IENCLOSE WITH PHOTOGRAPH



NAME

HISTORIC Oxford Historic District

AND/OR COMMON



CITY, TOWN

VICINITY OF

COUNTY Newton

STATE Georgia

PHOTO REFERENCE

PHOTO CREDIT David Kaminsky


Oxford


DATE OF PHOTO March, 1975

NEGATIVE FILED AT Department of Natural Resources



DESCRIBE VIEW, DIRECTION, ETC. IF DISTRICT, GIVE BUILDING NAME & STREET PHOTO NO. View of Rock Store and Yarborogh Oak Tree with photographer facing Northeast





UNITED STATES DEPARTMENT OF THE INTERIOR
NATIONAL PARK SERVICE

NATIONAL REGISTER OF HISTORIC PLACES PROPERTY PHOTOGRAPH FORM

FOR NPS USE ONLY

RECEIVED APR 1 7 1975

DATE ENTERED JUN 5 1975

SEE INSTRUCTIONS IN HOW TO COMPLETE NATIONAL REGISTER FORMS

TYPE ALL ENTRIES -- ENCLOSE WITH PHOTOGRAPH

1	N.	AN	ME
---	----	----	----

HISTORIC *

Oxford Historic District

AND/OR COMMON

2 LOCATION

CITY, TOWN

__VICINITY OF

COUNTY

STATE

Newton

Georgia

3 PHOTO REFERENCE

PHOTO CREDIT David Kaminsky

Oxford

DATE OF PHOTO March, 1975

NEGATIVE FILED AT Department of Natural Resources

4 IDENTIFICATION

DESCRIBE VIEW, DIRECTION, ETC. IF DISTRICT. GIVE BUILDING NAME & STREET

PHOTO NO.

Old Jail, off east side of Emory Street; photographer facing South



NATIONAL REGISTER OF HISTORIC PLACES PROPERTY PHOTOGRAPH FORM

JUN 5

IFOR NPS USE ONLY

SEE INSTRUCTIONS IN HOW TO COMPLETE NATIONAL REGISTER FORMS TYPE ALL ENTRIES -- IENCLOSE WITH PHOTOGRAPH



HISTORIC

Oxford Historic District

AND/OR COMMON



PHOTO CREDIT

NEGATIVE FILED AT

Oxford

VICINITY OF

COUNTY Newton

DATE OF PHOTO

Georgia

PHOTO REFERENCE

David Kaminsky

Department of Natural Resources

March, 1975

STATE

IDENTIFICATION

DESCRIBE VIEW, DIRECTION, ETC. IF DISTRICT, GIVE BUILDING NAME & STREET


PHOTO NO.

Front facade of "Old Church", Wesley Street; photographer facing southwest.



UNITED STATES DEPARTMENT OF THE INTERIOR NATIONAL PARK SERVICE

NATIONAL REGISTER OF HISTORIC PLACES PROPERTY PHOTOGRAPH FORM



SEE INSTRUCTIONS IN HOW TO COMPLETE NATIONAL REGISTER FORMS

TYPE ALL ENTRIES -- ENCLOSE WITH PHOTOGRAPH



HISTORIC

Oxford Historic District

AND/OR COMMON



CITY, TOWN
Oxford

___VICINITY OF

COUNTY Newton STATE

Georgia

PHOTO REFERENCE

РНОТО СПЕDIT David Kaminsky

DATE OF PHOTO March, 1975

NEGATIVE FILED AT Department of Natural Resources

IDENTIFICATION

DESCRIBE VIEW, DIRECTION, ETC. IF DISTRICT, GIVE BUILDING NAME & STREET

PHOTO NO.

View looking south down Wesley Street



NATIONAL REGISTER OF HISTORIC PLACES PROPERTY PHOTOGRAPH FORM

IFOR NPS USE ONLY

RECEIVEDAPR

DATE ENTERED

SEE INSTRUCTIONS IN HOW TO COMPLETE NATIONAL REGISTER FORMS TYPE ALL ENTRIES -- IENCLOSE WITH PHOTOGRAPH



NAME

HISTORIC

Oxford Historic District

AND/OR COMMON



LOCATION

CITY, TOWN

0xford

VICINITY OF

COUNTY Newton STATE

Georgia



PHOTO REFERENCE

PHOTO CREDIT David Kaminsky

March, 1975 DATE OF PHOTO

NEGATIVE FILED AT

Department of Natural Resources



IDENTIFICATION

DESCRIBE VIEW, DIRECTION, ETC. IF DISTRICT, GIVE BUILDING NAME & STREET PHOTO NO.

Circa 1900 Oxford College Fraternity houses along Emory Street; photographer fooking northeast



NATIONAL PARK SERVICE NATIONAL REGISTER OF HISTORIC PLACES

PROPERTY PHOTOGRAPH FORM

JUN 5 DATE ENTERED

FOR NPS USE ONLY

SEE INSTRUCTIONS IN HOW TO COMPLETE NATIONAL REGISTER FORMS TYPE ALL ENTRIES -- IENCLOSE WITH PHOTOGRAPH

NAME

HISTORIC Oxford Historic District

AND/OR COMMON

LOCATION

CITY, TOWN

PHOTO CREDIT

NEGATIVE FILED AT

VICINITY OF

COUNTY

STATE Georgia

PHOTO REFERENCE

David Kaminsky

March, 1975 **DATE OF PHOTO**

Department of Natural Resources

IDENTIFICATION

0xford

DESCRIBE VIEW, DIRECTION, ETC. IF DISTRICT, GIVE BUILDING NAME & STREET

PHOTO NO.

Branham House on Wesley Street; photographer facing Southwest

Newton



NATIONAL REGISTER OF HISTORIC PLACES PROPERTY PHOTOGRAPH FORM

RECEIVED APR 1 7 1975

FOR NPS USE ONLY

DATE ENTERED JUN 5 1975

SEE INSTRUCTIONS IN HOW TO COMPLETE NATIONAL REGISTER FORMS

TYPE ALL ENTRIES -- IENCLOSE WITH PHOTOGRAPH

1 NAME

HISTORIC

Oxford Historic District

AND/OR COMMON

2 LOCATION

CITY. TOWN

____VICINITY OF

COUNTY Newton

DATE OF PHOTO

STATE Georgia

March, 1975

PHOTO REFERENCE

0xford

PHOTO CREDIT David Kaminsky

NEGATIVE FILED AT Department of Natural Resources

4 IDENTIFICATION

DESCRIBE VIEW, DIRECTION, ETC. IF DISTRICT, GIVE BUILDING NAME & STREET

& STREET

РНОТО NO.

President's House on Wesley Street; photographer facing West



NATIONAL REGISTER OF HISTORIC PLACES PROPERTY PHOTOGRAPH FORM

FOR NPS USE ONLY

RECEIVEDAPR 1 7 1975

DATE ENTERED JUN 5 1975

SEE INSTRUCTIONS IN HOW TO COMPLETE NATIONAL REGISTER FORMS TYPE ALL ENTRIES -- ENCLOSE WITH PHOTOGRAPH



NAME

HISTORIC

Oxford Historic District

AND/OR COMMON



LOCATION

CITY, TOWN

Oxford

___VICINITY OF

COUNTY Newton

n

STATE Georgia

PHOTO REFERENCE

PHOTO CREDIT David Kaminsky

DATE OF PHOTO March, 1975

NEGATIVE FILED AT Department of Natural Resources



IDENTIFICATION

DESCRIBE VIEW, DIRECTION, ETC. IF DISTRICT, GIVE BUILDING NAME & STREET

PHOTO NO. Seney Hall, Oxford College of Emory University; photographer facing South



NATIONAL REGISTER OF HISTORIC PLACES PROPERTY PHOTOGRAPH FORM

FOR NPS USE ONLY

ECEIVED APR 1 7 1975

DATE ENTERED

SEE INSTRUCTIONS IN HOW TO COMPLETE NATIONAL REGISTER FORMS

TYPE ALL ENTRIES -- ENCLOSE WITH PHOTOGRAPH



NAME

HISTORIC

Oxford Historic District

AND/OR COMMON



LOCATION

CITY, TOWN

Oxford

___VICINITY OF

COUNTY Newton STATE

Georgia



PHOTO REFERENCE

PHOTO CREDIT David Kaminsky

DATE OF PHOTO March, 1975

NEGATIVE FILED AT Department of Natural Resources



IDENTIFICATION

DESCRIBE VIEW, DIRECTION, ETC. IF DISTRICT, GIVE BUILDING NAME & STREET PHOTO NO.

Oxford Cemetery at Collingsworth and Emory Streets; photographer facing Northeast



Form No. 10-301a

UNITED STATES DEPARTMENT OF THE INTERIOR
NATIONAL PARK SERVICE

NATIONAL REGISTER OF HISTORIC PLACES PROPERTY PHOTOGRAPH FORM

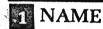
FOR NPS USE ONLY

RECEIVEDAPR 1 7 1975

DATE ENTERED JUN 5 1975

SEE INSTRUCTIONS IN HOW TO COMPLETE NATIONAL REGISTER FORMS

TYPE ALL ENTRIES -- ENCLOSE WITH PHOTOGRAPH



HISTORIC

Oxford Historic District

AND/OR COMMON

2 LOCATION

CITY, TOWN

Oxford Ucinity of

COUNTY Newton

STATE Georgia

3 PHOTO REFERENCE

РНОТО CREDIT David Kaminsky

DATE OF PHOTO March, 1975

NEGATIVE FILED AT Department of Natural Resources

4 IDENTIFICATION

DESCRIBE VIEW, DIRECTION, ETC. IF DISTRICT, GIVE BUILDING NAME & STREET

PHOTO NO.

Zara Fair House (on right), Asbury Street; photographer facing Southwest

INT: 2983-75



Form No. 10-301a (Pev :10-7 a)

UNITED STATES DEPARTMENT OF THE INTERIOR NATIONAL PARK SERVICE

NATIONAL REGISTER OF HISTORIC PLACES PROPERTY PHOTOGRAPH FORM

FOR NPS USE ONLY
RECEIVED MAY 2 1 1975

DATE ENTERED JUN 5 1975

SEE INSTRUCTIONS IN HOW TO COMPLETE NATIONAL REGISTER FORMS

TYPE ALL ENTRIES ENCLOSE WITH PHOTOGRAPH

1 NAME

HISTORIC Oxford Historic District

AND/OR COMMON

2 LOCATION

CITY TOWN Oxford

____VICINITY OF Newton COUNTY Georgia STATE

3 PHOTO REFERENCE

PHOTO CREDIT David Kaminsky

DATE OF PHOTO March, 1975


NEGATIVE FILED AT Department of Natural Resources

4 IDENTIFICATION

DESCRIBE VIEW, DIRECTION, ETC. IF DISTRICT, GIVE BUILDING NAME & STREET

PHOTO NO

View of W. Clarke Street, looking East; Asbury Street is the cross street in the District.



UNITED STATES DEPARTMENT OF THE INTERIOR NATIONAL PARK SERVICE

NATIONAL REGISTER OF HISTORIC PLACES PROPERTY PHOTOGRAPH FORM

FOR NPS USE ONLY

RECEIVED APR 1.7 1975

DATE ENTERED JUN 5 1975

SEE INSTRUCTIONS IN HOW TO COMPLETE NATIONAL REGISTER FORMS

TYPE ALL ENTRIES -- LENCLOSE WITH PHOTOGRAPH

NAME

HISTORIC

Oxford Historic District

AND/OR COMMON

2 LOCATION

CITY, TOWN

____VICINITY OF

COUNTY

STATE

Newton

Georgia

3 PHOTO REFERENCE

Oxford

рното сперит David Kaminsky

DATE OF PHOTO March, 1975

NEGATIVE FILED AT

Department of Natural Resources

4 IDENTIFICATION

DESCRIBE VIEW, DIRECTION, ETC. IF DISTRICT, GIVE BUILDING NAME & STREET

PHOTO NO.

View of Southwest quadrant of Oxford College of Emory University, Old Gym; photographer facing Southwest

INT: 2983-75



UNITED STATES DEPARTMENT OF THE INTERIOR NATIONAL PARK SERVICE

NATIONAL REGISTER OF HISTORIC PLACES PROPERTY PHOTOGRAPH FORM

RECEIVED APR 1 7 1975

DATE ENTERED JUN 5 1975

SEE INSTRUCTIONS IN HOW TO COMPLETE NATIONAL REGISTER FORMS

TYPE ALL ENTRIES -- ENCLOSE WITH PHOTOGRAPH



NAME

HISTORIC

Oxford Historic District

AND/OR COMMON



LOCATION

CITY, TOWN

0xford

___VICINITY OF

COUNTY Newton STATE Georgia

PHOTO REFERENCE

РНОТО СВЕДІТ David Kaminsky

DATE OF PHOTO March, 1975

NEGATIVE FILED AT Department of Natural Resources



IDENTIFICATION

DESCRIBE VIEW, DIRECTION, ETC. IF DISTRICT, GIVE BUILDING NAME & STREET
Phi Gamma Hall; photographer facing West

PHOTO NO.



UNITED STATES DEPARTMENT OF THE INTERIOR NATIONAL PARK SERVICE

NATIONAL REGISTER OF HISTORIC PLACES PROPERTY PHOTOGRAPH FORM

FOR NPS USE ONLY

RECEIVED APR 1 7 1975

DATE ENTERED JUN 5 1975

SEE INSTRUCTIONS IN HOW TO COMPLETE NATIONAL REGISTER FORMS

TYPE ALL ENTRIES -- ENCLOSE WITH PHOTOGRAPH

1 NAME

HISTORIC

Oxford Historic District

AND/OR COMMON

2 LOCATION

CITY, TOWN

___VICINITY OF

COUNTY Newton STATE Georgia

3 PHOTO REFERENCE

PHOTO CREDIT David Kaminsky

Oxford

DATE OF PHOTO March, 1975

NEGATIVE FILED AT Department of Natural Resources

4 IDENTIFICATION

DESCRIBE VIEW, DIRECTION, ETC. IF DISTRICT. GIVE BUILDING NAME & STREET
Photograph of Oxford College campus, Few monument, etc., from bell tower of Seney Hall looking northward down Wesley Street