National Register of Historic Places Registration Form



1. Name of Property							
historic name <u>Spring Mills Historic District</u>							
other names/site number <u>N/A</u>							
2. Location							
street & number <u>Portions of Hammonds Mi</u>	ill Road a	and Harlar	Sprir	ng Road	not	for pub	lication <u>N/A</u>
city or town Martinsburg					vic	inity 🕒	/
state <u>West Virginia</u>	code	WV cour	nty <u> </u>	Berkeley	code_	003	_ zip code_25401
3. State/Federal Agency Certification				·····			
As the designated authority under the National Historic request for determination of eligibility meets the d Places and meets the procedural and professional required does not meet the National Register Criteria, I recomm locally. (locumentati uirements so lend that this nments.)	on standards f et forth in 36 C s property be	or regist FR Part conside	ering prop 60. In my red signific	erties in th opinion, t ant na	ie Nationa he prope	al Register of Historic rty v meets
In my opinion, the property meets does not comments.)	meet the Na	ational Registe	er criteria	a. (Se	e continua	ition shee	et for additional
Signature of commenting official/Title		Date					
State or Federal agency and bureau							
	Λ						
4. National Park Service Certification	Par		- <u>^</u> -		10		
I hereby certify that this property is: entered in the National Register See continuation sheet.		of the Keeper	Æ.	Be	all	/	Date of Action
determined eligible for the National Register See continuation sheet.		_		_	-		-
determined not eligible for the National Register							
removed from the National Register				1.1.1.1.1.1.1.1.1.1.1.1.1.1.1.1.1.1.1.			
other (explain):							

Ownership of Property (Check as many boxes as apply)Category of Property (Check only one box)		Number of Resources within Property (Do not include previously-listed resources in the count)			
X private public-local public-State public-Federal	building(s) Xdistrict site structure object	ContributingNoncontributing527	sites structures objects		
Name of related multiple proper (enter "N/A" if property is not part of a mul N/A	tiple property listing)	Number of contributing resource listed in the National Regist none	er		
6. Function or Use					
Historic Functions (Enter categories from instructions) DOMESTIC/single dwelling		Current Functions (Enter categories from instructions) DOMESTIC/single dwelling			
DOMESTIC/outbuilding		DOMESTIC/outbuilding RELIGION/church			
RELIGION/church					
INDUSTRY/PROCESSING/EX	TRACTION/mill	RELIGION/church-related residence			
RELIGION/church-related res	idence	VACANT/NOT IN USE			
FUNERARY/cemetery		FUNERARY/cemetery			
7. Description					
Architectural Classification (Enter categories from instructions) NO STYLE		Materials (Enter categories from instructions) foundation_ <u>STONE/sandstone</u>			
MID-19TH CENTURY/Greek R	evival	walls <u>STONE/sandstone;WOOD/weatherboard; BRICK</u>			
EARLY REPUBLIC/Federal		SYNTHETICS/vinyl			
LATE 19 th & 20 TH CENTURY REV	IVALS/Colonial Revival	roof ASPHALT; STONE/slate; METAL			
	· · · · · · · · · · · · · · · · · · ·	other			

Narrative Description

(Describe the historic and current condition of the property on one or more continuation sheets)

Refer to Continuation Sheets

Berkeley County, WV County and State

8. Statement of Significance

Applicable National Register Criteria

(Mark "x" in one or more boxes for the criteria qualifying the property for National Register listing)

- ✓ A Property is associated with events that have made a significant contribution to the broad patterns of our history.
 - **B** Property is associated with the lives of persons significant in our past.
- ✓ C Property embodies the distinctive characteristics of a type, period, or method of construction or represents the work of a master, or possesses high artistic values, or represents a significant and distinguishable entity whose components lack individual distinction.
- **D** Property has yielded, or is likely to yield, information important in prehistory or history.

Criteria Considerations

Mark "X" in all the boxes that apply.)

Property is:

- A owned by a religious institution or used for religious purposes.
- **B** removed from its original location.
- **C** a birthplace or a grave.
- **D** a cemetery.
- E a reconstructed building, object, or structure.
- **F** a commemorative property.
- G less than 50 years of age or achieved significance within the past 50 years

Narrative Statement of Significance

(Explain the significance of the property on one or more continuation sheets.)

9. Major Bibliographical References

Bibliography

	5 1 5	
(Cite th	e books, articles, and other sources used in preparing this form on one	or more continuation sheets.)
Previe	ous documentation on file (NPS):	Primary location of additional data:
	preliminary determination of individual listing (36	X State Historic Preservation Office
	CFR 67) has been requested.	Other state agency
	previously listed in the National Register	Federal agency
	previously determined eligible by the National Register	X Local government
	designated a National Historic Landmark	University
	recorded by Historic American Buildings Survey	Other
	#	Name of repository:
	recorded by Historic American Engineering	Berkeley County Historic Landmarks Commission
	Record #	

Areas of Significance

ARCHITECTURE INDUSTRY

Period of Significance

c. 1790-1922

Significant Dates

c. 1790; 1834; c. 1838

Significant Person

(Complete if Criterion B is marked above) N/A

Cultural Affiliation

N/A

Architect/Builder

Unknown

Spring Mills	Historic	District
Name of Property	/	

Berkeley County, WV County and State

10. Geographical Data

Acreage of Property <u>28 acres</u>

U. S. G. S. Quad map: _____Hedgesville, WV-MD____

UTM References

(Place additional UTM references on a continuation sheet)

	Zone	Easting	Northing		Zone	Easting	Northing
1	<u>18</u>	246200	4383100	3	<u>18</u>	246360	4382680
2	<u>18</u>	<u>246440</u>	<u>4383120</u>	4	<u>18</u>	<u>246040</u>	<u>4382740</u>

<u>N/A</u> See continuation sheet.

Verbal Boundary Description

(See Continuation Sheet)

Boundary Justification

(See Continuation Sheet.)

11. Form Prepared By	
name/title David L. Taylor, Principal	
organization Taylor & Taylor Associates, Inc.	date <u>October, 2003</u>
street & number 9 Walnut Street	telephone814-849-4900
city or town Brookville	statePA zip code15825
Additional Documentation	

Submit the following items with the completed form:

Continuation Sheets

Maps

A USGS map (7.5 or 15 minute series) indicating the property's location.

A sketch map for historic districts and properties having large acreage or numerous resources.

Photographs

Representative black and white photographs of the property.

Additional items

(Check with the SHPO or FPO for any additional items)

Property Owner

(Complete this item at the request of the SHPO or FPO.)

Multiple Owners

National Register of Historic Places Continuation Sheet

Spring Mills Historic District Berkeley County, WV

Section Number 7 Page 1

7. Description

The Spring Mills Historic District (Fig. 1-6) is a primarily residential historic district of twentyeight acres located in the Hedgesville District of rural Berkeley County, West Virginia, approximately six miles north of the county seat of Martinsburg, in the state's eastern panhandle. The Spring Mills Historic District contains a total of seven resources, all of which contribute to the character of the district. Five of the properties in the district are buildings and two, the Falling Waters Presbyterian Church Cemetery (Photo 4) and the Dr. Allen Hammonds House site (Photo 2), are contributing sites. The topography of the district slopes downward to the west from the top of a hill containing the cemetery to Harlan Run which marks the western boundary of the nominated area.

The Spring Mills Historic District is bisected by two asphalt-paved county roads. Harlan Spring Road leads into the district from the south and ends at its intersection with Hammond's Mill Road. A paved private road leads southward from Hammond's Mill Road to the Falling Waters Presbyterian Church and cemetery. Mature shade trees are throughout the district and the area surrounding the Dr. Allen Hammonds House Site is densely overgrown.

All of the buildings in the district are of masonry construction. The Stephen-Hammond Mill (Resource No. 1; Photo No. 1; Fig. 1), a small stone spring house (Resource 2, Photo 3), and the miller's house (Resource No. 3; Photo 1) are of stone, the Dr. Allen Hammond House (Resource No. 3; Photo 2), in ruins after a 1979 fire, is of brick, The Falling Waters Presbyterian Church Resource No. 5; Photos 4, 5, and 6; Fig. 5) is of Flemish bond brick, and the Presbyterian Church Manse (Resource No. 7; Photos 7, 8; Fig. 4) is of tile block construction and is presently clad in non-historic siding. All of the buildings in the district are gable-roofed and rest on stone foundations. The cemetery (Resource No. 6; Photo 4) includes a variety of burial monuments which define and contribute significantly to the character of this site but are not included in the resource count for the district. These monuments are of stone, primarily marble and granite, and include examples of traditional tombstone forms including the simple obelisk, the cross-vault obelisk, the block, tablet, and pulpit.¹ The earlier monuments were likely the work of anonymous traditional tombstone carvers, while the later markers appear to be production pieces from commercial monument purveyors.

¹See Richard Francaviglia, "The Cemetery as an Evolving Cultural Landscape," Annals of the Association of American Geographers 61 (1971), 501-509.

National Register of Historic Places Continuation Sheet

Spring Mills Historic District Berkeley County, WV

Section Number 7 Page 2

The architectural influences of the buildings in the district range from the vernacular design² of the mill and miller's house to the Federal-style design of the Presbyterian Church, the Greek Revival design of the Hammond House, and the Colonial Revival design of the Presbyterian Manse.

The Spring Mills Historic District has changed very little throughout much of the period of significance. The most drastic change occurred in 1979 when a fire gutted the Dr. Allen Hammond House, leaving a collapsed roof and a burned-out brick shell (Photo 2). The former mansion remains in that condition; it is a contributing site within the district since it may contain artifacts significant to the early history of the settlement. A store shown on a nineteenth-century map (Fig. 2) is not extant.

Viewed in its entirety, the Spring Mills Historic District consists of an architecturally-cohesive unincorporated rural settlement, primarily residential in character, situated along a stream and anchored by an eighteenth-century mill. The nominated area retains integrity and contains two intact historic residential buildings, one 1830s home in ruins, an 1834 historic church, and one eighteenthcentury mill and spring house.

The following properties lie within the Spring Mills Historic District. The numbering corresponds to the district map submitted with the nomination documents. All properties are contributing to the character of the district and date from within the Period of Significance of the district.

1. Stephen-Hammond Mill:

<u>Description</u>: three-story stone grist mill with gable roof and flat-topped fenestration; pediments of the gables are of wood construction and all other portions of the side walls are of random ashlar stone. The patterns of fenestration appear unaltered form the original but contain no sash. The upper portions of the side walls were reconstructed late in the twentieth century and the existing roof was installed at that time.

<u>Date</u>: c.1790

1 contributing building

²The term, "vernacular," applied in this context corresponds to the definition of the term found in Ward Bucher's **Dictionary of Building Preservation** (New York: John Wiley and Sons, 1996), p.512.

National Register of Historic Places Continuation Sheet

Spring Mills Historic District Berkeley County, WV

Section Number 7 Page 3

2. Spring House

<u>Description</u>: small single-story gable-roofed vernacular spring house of stone construction devoid of notable ornament

<u>Date</u>: c. 1800 1 contributing building

3. Miller's House:

<u>Description</u>: 2-story central-passage single-pile domestic building of random ashlar stone construction with a laterally-oriented gable roof clad in standing-seam metal; a singlestory wood frame ell extends at right angles to the main house at the rear; threebay facade with flat-topped fenestration with multi-light sash.

<u>Date</u>: c. 1790 1 contributing building

4. Dr. Allen C. Hammond House Site

<u>Description</u>: this site incorporates the c. 1838 Greek Revival-style home erected by Allen Hammond which burned in 1978 and whose ruins remain on the site. A 1974 survey description noted that it was a five-bay central passage home, L-shaped in plan, with rubbed brick lintels, chimneys on the ridge line and a 2-course stepped brick cornice. The main entry was shielded by a 2-story portico supported by fluted columns. Although the house is likely beyond salvage, the site may contain significant evidence of life in ante-bellum Berkeley County. But for the aforementioned spring house (Resource No. 2), no outbuildings are extant although some stone foundations are evident within fifty feet of the house

<u>Date</u>: c. 1838

1 contributing site

5. Falling Waters Presbyterian Church

<u>Description</u>: single-story Federal-style Flemish bond brick church building with gable roof and gable-end orientation, with a partial return on the cornice. The main church building measures 45' × 47' and an early-twentieth-century gabled vestibule section of wood construction is appended to the facade, with a double door centered thereon, flanked by two-over-two-light flat-topped windows with a Palladian window in the pediment of the gable. The original church entrance consisted of paired entry doors with semi-circular fanlights, which, with the addition of the vestibule,

National Register of Historic Places Continuation Sheet

Spring Mills Historic District Berkeley County, WV

Section Number 7 Page 4

are now on the interior of the vestibule addition. The church is oriented toward the immediately adjacent cemetery which is east of the church. The facade is penetrated by the two entry doors above which are paired semi-circular lunettes with delicate wood tracery. A 1969 gable-roofed brick addition, 45' square, is appended to the church by a 20' × 20' passage. The interior of the church is little altered from the original, retaining historic wood pews and galleries which are accessed by open stairs at the front of the building and are supported by modest wood columns, extending around three sides of the interior. According to the church history prepared by [M.] Douglass Harlan, historically, the galleries were relegated to slaves and later served as Sunday School meeting space. The cornerstone on the facade is inscribed: Falling Waters Presbyterian Church Erected and Dedicated to the service of Almighty God A. D. 1834. The church was designated a historical site by the Presbyterian Historical Society and a plaque mounted in the vestibule reads, "American Presbyterian and Reformed Historical Site No. 156. Registered by the Presbyterian Historical Society, Philadelphia, Pa."

<u>Date</u>: 1834

1 contributing building

6. Falling Waters Cemetery

<u>Description</u>: this is a cemetery associated with the Falling Waters Presbyterian Church (Resource No. 5). It dates from 1796 when the first Falling Waters church building was built of log construction. The cemetery contains the graves of many of the original settlers of the area, including the Harlans, who were local pioneers; the site of the church and cemetery was acquired from John and Sarah Harlan. Other notable pioneer families interred here include the Cunninghams, Porterfields, and Riners, and Sperows, among others. The cemetery is on a hillside and includes monuments of traditional form and material as well as those produced by commercial monument purveyors.

<u>Date</u>: 1796 and after 1 contributing site

7. Falling Waters Presbyterian Church Manse

<u>Description:</u> a Georgian Revival-style residence of tile brick construction clad in non-historic siding. Three-bay facade with centered entry, suggesting a four-over-four centralpassage, double-pile interior plan. Fenestration is flat-topped, with multi-light

National Register of Historic Places Continuation Sheet

Spring Mills Historic District Berkeley County, WV

Section Number 7 Page 5

sash. Gable roof with two interior brick chimneys and three gable dormers on the facade. A double-gallery porch extends along a portion of the rear (east)elevation.

<u>Date:</u> 1922 1 contributing building

National Register of Historic Places Continuation Sheet

Section Number 8 Page 1

Spring Mills Historic District Berkeley County, WV

8. Significance

The Spring Mills Historic District is significant under National Register Criteria A and C. The district meets National Register Criterion A and is significant for its reflection of early industrial development in Berkeley County for the presence of the c. 1790 Stephen-Hammond Mill (Photos 1, 2; Fig 3) along Harlan Run. In addition to the mill, other properties within the district that are associated with grist milling operations include the stone miller's house, a stone spring house located behind the mill, and the ruins of Dr. Allen Hammond House, who owned the mill for some time. The district meets National Register Criterion C and is significant for *architecture*. Evaluating the physical fabric of the district under this Criterion, the district's five buildings represent significant vernacular³ building traditions interspersed with a limited amount of formally-designed architecture. The architectural styles in the district were popular during the period of significance, which begins c.1790, the approximate date of construction of the district's earliest extant buildings (the Stephen-Hammond Mill, a nearby spring house, and the associated miller's house; Resource Nos. 1, 2, and 3; Photos 1-2; Fig. 3), and ends in 1922, corresponding to the date of construction of the district's historic resources (the Colonial Revival-style Presbyterian Church Manse; Resource No. 7; Photo 8; Fig. 4).

The district contains both vernacular properties and a few examples of properties which draw upon some of the styles of architecture popular from the late-nineteenth through the mid-twentieth century. Among these styles are the Federal, Greek Revival, and Georgian Revival. The mill and miller's house are the of vernacular derivation, and, although executed without reference to formal design tenets, nonetheless represent local building traditions in Berkeley County during the period of significance. The dressed stone quoins of the mill, modest though they are, nonetheless provide a sense of architectural attention to an otherwise simply-articulated building. Specific examples of the architectural styles employed within the district appear in Section 7.

The area around Spring Mills was part of a 1735 patent tract from King George I through colonial Lieutenant Gooch to James Davis, who, in turn sold part of the property to Stephen Harlan. In 1789, Harlan, for whom Harlan Run is named, sold a 276-acre parcel to Robert Stephen for £1,850 in Pennsylvania currency.⁴ Stephen, the brother of Major General Adam Stephen, who founded the city

³The term, "vernacular," when used in this context, conforms to the definition which appears in Ward Bucher's **Dictionary of Building Preservation**: "a building built without being designed by an architect or someone with similar formal training; often based on traditional or regional forms."

⁴Harlan Run forms the western boundary of the district.

Section Number 8

United States Department of the Interior National Park Service

Page 2

National Register of Historic Places Continuation Sheet

Spring Mills Historic District Berkeley County, WV

of Martinsburg, built the mill and the adjacent stone house (Photo No 1; Fig 1) shortly after acquiring the property in 1789. Historic maps illustrate the presence of a small settlement near the mill, including a property noted as the home of D. Miller (not extant) on an 1847 map of the county (Fig. 1). In 1796, the congregation of the Falling Water Presbyterian Church, which previously had a house of worship on a bluff overlooking the Potomac River, came to Spring Mills, erected a log church, and established a cemetery (Resource No. 6; Photo 4) immediately east of the church. By 1820, the Berkeley County (Virginia) land records listed the mill and seven hundred acres under the ownership of Adam Stephen, who may have been the son of Robert Stephen. Both the mill and the church served a comparatively significant population in early Berkeley County.

Local tradition maintains that in 1834 the log church burned. A modest brick church (Resource 4) took its place on the same site, patterned after New England meetinghouses with an interior balcony. The identity of its designer and builder is not known.

The mill and its property remained in the Stephen family throughout the early decades of the nineteenth century. However, in the late 1830s, because of Adam Stephen's indebtedness to his brother, Alexander, he lost the property to Alexander and his brother-in-law, Isaac Lauck. In 1839 Alexander Stephen advertised the mill and four hundred acres for sale. The local newspaper advertisement described the property as

a mill, 45' by 65', three stories, of stone and a hip roof, giving five floors all garnered off complete. There are in the Mill three tun of stone, and all labor-saving machinery, metal gearing from pit to garret, and all nearly new. Within 30 yards of the mill is a large stone distillery with full patent stills, and now in operation.⁵

In October of 1839, the mill property, referred to in the deed as "Spring Mill," was acquired by Dr. Allen C. Hammond of Morgan County for \$18,000. About 1838 Dr. Hammond had erected a Greek Revival-style mansion (Resource No. 4) immediately east of and up the hill from the mill. A prominent businessman in his own right, Dr. Hammond likely employed a miller to run the mill while he lived in the brick mansion and practiced medicine. During the American Civil War, Hammond was a surgeon for the Confederate Army and suffered significant financial losses as a result of the War.

The Spring Mills Historic District and the Dr. Hammond House in particular had several associations with the conflict and with General Thomas Jonathan "Stonewall" Jackson. As reported by Jackson's topographer, Jedediah Hotchkiss, on September 11, 1862, Jackson's forces arrived at the

⁵*Martinsburg Gazette*, January 2, 1839.

National Register of Historic Places Continuation Sheet

Section Number 8 Page 3

Spring Mills Historic District Berkeley County, WV

Maryland shore of the Potomac, "then across the Potomac at Williamsport . . . and on to Hammond's Mill, 1¹/₂ miles from the North Mountain Depot of the Baltimore and Ohio Railroad. We heard the enemy's evening gun at Martinsburg. Took some prisoners at N. Mt. Depot . . . Hd. Qrs. at Hammond's."⁶ A few months later, on December 9, 1862, during the skirmish at Darkesville, the First New York Cavalry "stopped that night in the basement of Dr. Hammond's great brick barn near North Mountain station on the B. & O. R. R."⁷ Two days later, on December 11, Union Lieutenant R. G. Prendergast of Co. M of the First New York Cavalry, wrote to his Captain from "Hammond's House."8 Further, many Civil War historians believe that J. E. B. Stuart camped at Hammond's Mill during his 1862 Chambersburg campaign. An October 1862 letter home from one of his staff officers notes that "we camped about two miles from the ford [across the Potomac] we had to cross."⁹ A map whose title block notes that it illustrates the "Route of Stuart's Cavalry Division Oct. 9th to 12th 1862 & July 25th to July 2nd, 1863" depicts the encampment of October 5, 1862 in close proximity to Hammond's Mill.¹⁰ In the summer of 1864 Confederate General Jubal Early's "Valley Campaign" saw his troops pass Hammond's Mill on July 30 and again on August 6.¹¹ The district's last association with the war occurred in July, 1864; on July 26, in connection with the raids into Pennsylvania which culminated in the burning of Chambersburg, Brigadier General "Tiger" John McCausland joined forces with General Johnson at Hammond's Mill.¹² The historic archaeological potential of the Hammond house site has not been assessed. However, given its recorded association with events during the Civil War, it is recommended that investigations be carried out, and if evidence is discovered, that this nomination be amended to include significance under Criterion D.

As noted above, Dr. Allen Hammond underwent significant financial reversals as a result of the

⁷William H. Beach. *The First New York (Lincoln) Cavalry* (New York: The Lincoln Cavalry Association, 1902), p. 198.

⁸The War of the Rebellion: A Compilation of the Official Record of the Union and Confederate Armies. (Washington: Government Printing Office, 1888), p. 38.

⁹Robert J. Trout, ed. With Pen and Saber: The Letters and Diaries of J. E. B. Stuart's Staff Officers. (Mechanicsburg, Pennsylvania: Stackpole Books, 1995), p. 110.

¹⁰Map showing "Route of Stuart's Cavalry Division Oct. 9th to 12th 1862 & July 25th to July 2nd, 1863."

¹¹McDonald, Op. Cit., p. 219, 221.

¹²Fritz Halsberger. *Confederate Retaliation: McCausland's 1864 Raid.* (Shippensburg, Pennsylvania: Burd Street Press, 2000.

⁶McDonald, Archie P., ed. *Make Me A Map Of the Valley: The Civil War Journal of Stonewall Jackson's Topographer* [Jededia Hotchkiss](Dallas: Southern Methodist University Press, 1973), p. 80.

National Register of Historic Places Continuation Sheet

Spring Mills Historic District Berkeley County, WV

Section Number 8 Page 4

War. In 1866 he disposed of the mill property and the brick house along with four hundred fifteen acres. The purchaser was Joseph Duvall, who paid \$50,000 for the property; it remained in the Duvall family until 1945. It is not known when the mill ceased operations.

The settlement of Spring Mills maintained the character of a tiny unincorporated rural village throughout the balance of the 1790-1922 period of significance, a character which it retains at the time of the nomination. The Falling Waters Presbyterian Church remained the only institutional building in the village, although a store (not extant) appears opposite the church on early maps. About the turn of the twentieth century a vestibule addition was erected on the east gable end of the church (Fig. 5) and in 1969 a brick addition was built just south of the church, accessed by an unobtrusive brick connector.

In 1842, the church acquired 2.5 acres for an expansion of the cemetery. This was followed in 1897 by the acquisition of an additional five acres to increase the cemetery and to build a Manse, the name by which Presbyterians refer to their pastor's home. The Manse (Resource No. 7; Fig 4) is a threestory Georgian Revival-style residence with a symmetrical three-bay facade and gabled roof dormers. It is constructed of tile brick produced at the North Mountain brick plant, which was located a few miles away. It is the only church-related residence in Berkeley County constructed with this locally-produced material.

Summarizing, the Spring Mills Historic District retains integrity and meets National Register Criterion A for its association with the early milling industry in Berkeley County, evidenced by the presence of a late eighteenth-century mill and nearby miller's house. The district's Criterion C for *architecture* is supported by the presence of properties executed in the Federal, Greek Revival and Georgian Revival style as well as locally-significant examples of vernacular design. The presence of the mill within the nominated tract suggests that historical archaeological remains may exist within the nominated area. This has not been substantiated, however, and it is recommended that explorations be carried out to ascertain the presence of archaeological materials associated with the mill. If such testing proves positive, this nomination could be amended to encompass significance within Criterion D.

Viewing the Spring Mills Historic District in the context of other similar resources in Berkeley County, this district is among the smallest in the county. Indeed, the several Martinsburg districts district--including the Downtown Martinsburg Historic District--are considerably larger than is the Spring Mills district and all exhibit a significantly larger concentration of formally-designed architec-

National Register of Historic Places Continuation Sheet

Spring Mills Historic District Berkeley County, WV

Section Number 8 Page 5

ture, commercial, industrial, and domestic alike. The Harlan Spring Historic District, whose name is shared by the stream which is one of the Spring Mills District's boundaries, is not far from Spring Mills Historic District; it is a rural district focused upon a historic family farmstead. The Hedgesville Historic District, located several miles west of Spring Mills, dates from the 1830s and is a compact village containing a number of log homes, a lodge hall, some commercial architecture, and two churches. The Spring Mills Historic District, conversely, is a tiny unincorporated rural hamlet dating from the eighteenth century including only a mill, miller's house, a ruins and its associated spring house, and a church with its associated Manse and cemetery. Those facts notwithstanding, the Spring Mills Historic District is locally significant as an eighteenth-century settlement anchored by a mill and church.

National Register of Historic Places Continuation Sheet

Spring Mills Historic District Berkeley County, WV

Section Number 9 Page 6

9. Major Bibliographical References

BIBLIOGRAPHY

- Beach, William H. The First New York (Lincoln) Cavalry. New York: The Lincoln Cavalry Association, 1902.
- The Church Messenger. 7:10 (October, 1934).Hedgesville, West Virginia [publication of the Falling Waters and Tomahawk Presbyterian Churches].
- Halsberger, Fritz . *Confederate Retaliation: McCausland's 1864 Raid*. Shippensburg, Pennsylvania: Burd Street Press, 2000.

Harlan, [M.] Douglass. Falling Waters Presbyterian Church. Spring Mills, West Virginia, n. d.

Kearfott, J. Baker. "Berkeley County, West Virginia." [map] Martinsburg, 1894.

Kearfott, Johathan P. "Map of Berkeley County, Virginia." [Martinsburg], 1847.

McDonald, Archie P., ed. Make Me A Map Of the Valley: The Civil War Journal of Stonewall Jackson's Topographer [Jededia Hotchkiss]. Dallas: Southern Methodist University Press, 1973.

"Route of Stuart's Cavalry Division Oct. 9th to 12th 1862 & July 25th to July 2nd, 1863." [map]

- Trout, Robert J., ed. With Pen and Saber: The Letters and Diaries of J. E. B. Stuart's Staff Officers. Mechanicsburg, Pennsylvania: Stackpole Books, 1995.
- The War of the Rebellion: A Compilation of the Official Record of the Union and Confederate Armies. (Washington: Government Printing Office, 1888).
- Wood, Don C. "Spring Mills." Undated MS in the collection of the Berkeley County Historical Society Martinsburg, West Virginia.

National Register of Historic Places Continuation Sheet

Spring Mills Historic District Berkeley County, WV

Section Number 9 Page 7

_____. *An Architectural and Pictorial History of Berkeley County, Vol I.* Martinsburg, West Virginia: Berkeley County Historical Society.

- West Virginia Cemetery Inventory Form for Falling Waters Church Cemetery. Collection of the Berkeley County Historical Society, Martinsburg, West Virginia.
- West Virginia Historic Property Inventory Forms, 1973-2001. Collection of the Berkeley County Historical Society, Martinsburg, West Virginia.

National Register of Historic Places Continuation Sheet

Spring Mills Historic District Berkeley County, WV

Section Number 10 Page 8

10. Geographical Data

VERBAL BOUNDARY DESCRIPTION

Beginning at the southeast corner of the intersection of Hammond's Mill Road and Harlan Run, then following the east back of Harlan's Run northward c. 400' to the rear property line of the property containing the mill; then eastward c. 700' along the rear property line of the Dr. Allen Hammond House site to the northeast corner of the Hammond House Site; then southward, crossing Hammond's Mill road and continuing along the east property line of the Falling Waters Presbyterian Church Cemetery c. 1,625' to the southeast corner of the cemetery property; then westward along the south property line of the cemetery and the associated Manse c. 1,250' to the east bank of Harlan Run; then northeasterly along the east back of Harlan run c.1,650' to the place of beginning.

JUSTIFICATION

The boundaries of this nomination consist of the area traditionally known as Spring Mills, including two homes dating from within the c. 1790-1922 Period of Significance, along with one historic grist mill, a historic church and a cemetery, along with the ruins of an 1838 home. The boundaries were selected as the result of a 2001 historic resource survey site completed under the auspices of the Berkeley County Landmarks Commission, with funding provided by the West Virginia State Historic Preservation Office.

National Register of Historic Places Continuation Sheet

Section Number Photo Log Page 9

Berkeley County, WV

Spring Mills Historic District

PHOTOGRAPH LOG

All Photographs:

Spring Mills Historic District Berkeley County, West Virginia Photographer: David L. Taylor Date: 2002 Negatives filed at: West Virginia SHPO Charleston, West Virginia

- 1. View of Mill, southwest perspective, with Miller's house in background, including main house, stone surface finishes, fenestration, and roof structure, along with 1-story ell at rear.
- 2. Ruins of Dr. Allen C. Hammond House, looking west through underbrush which has grown up since the 1979 fire
- 3. Spring house between Hammonds house ruins and mill, looking north
- 4. Failing Waters Presbyterian Church, looking west across cemetery and showing main church building, the c. 1900 addition on the facade, and the 1969 addition to the north elevation
- 5. Interior Falling Waters Presbyterian Church, looking from the rear to the front of the sanctuary, looking west and showing original wood pews, balcony, fenestration, etc.
- 6. Falling Waters Presbyterian Church Manse, looking west and showing facade, including veranda, fenestration, roof and dormers

National Register of Historic Places Continuation Sheet

Section Number Illustrations Page 10

Spring Mills Historic District Berkeley County, WV




Figure 1 The c. 1790 Stephen-Hammonds Mill, shown in a photo published in Fritz Haselberger's **Confederate Retaliation: McCausland's 1864 Raid**. This particular raid was one of several Civil War-related events associated with the mill and the district.

National Register of Historic Places Continuation Sheet

Section Number Illustrations Page 12

Spring Mills Historic District Berkeley County, WV

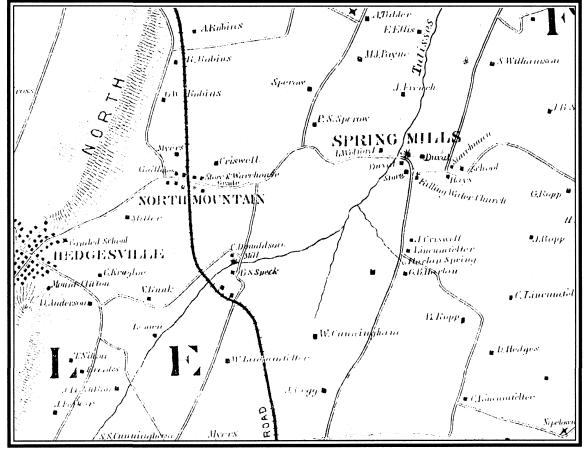


Figure 2 In 1894, Martinsburg mapmaker J. B. Kearfott produced this Berkeley County map, which shows Spring Mills to be little more than a tiny settlement by a mill. The Hammonds House, the mill and the miller's house are shown in the ownership of the Joseph Duvall family, which retained ownership until 1945. The store which is shown west of the church is not extant.

National Register of Historic Places Continuation Sheet

Spring Mills Historic District Berkeley County, WV

Section Number Illustrations Page 13




Figure 3 This view of the 1922 Falling Waters Manse appeared in a 1934 issue of *The Church Messenger*, published monthly by the Falling Waters and Tomahawk Presbyterian Churches.




Figure 4 T his group spoke at a commemorative service at Falling Waters Church and posed in front of the c. 1900 vestibule which was added to the east elevation.

FAMMOND'S MILL ED 4 3 3 Harlan Run [1] 6 HACKAN SCHOOL SC SPRING MILLS HISTORIC DISTRICT Berkeley County, West Virginia Prepared by TAYLOR & TAYLOR ASSOCIATES, INC. **Historic Preservation & Community Development Specialists** 9 Walnut Street Brookville, PA 15825 814-849-4900 December, 2002 **DISTRICT MAP (PHOTOGRAPHY)** 500' 1,000' 0 Legend: **District Boundary:**

Photo number and camera orientation

Numbers correspond to the Resource Inventory which was prepared in conjunction with the National Register documents.