MAR 1 3 1989

#### National Register of Historic Places Registration Form

NATIONAL REGISTER

This form is for use in nominating or requesting determinations of eligibility for individual properties or districts. See instructions in Guidelines for Completing National Register Forms (National Register Bulletin 16). Complete each item by marking "x" in the appropriate box or by entering the requested information. If an item does not apply to the property being documented, enter "N/A" for "not applicable." For functions, styles, materials, and areas of significance, enter only the categories and subcategories listed in the instructions. For additional space use continuation sheets (Form 10-900a). Type all entries.

1. Name of Property

1. Name of Property				
historic name	Reedy Island Range Rear Li	lght		
other names/site number	U.S. Coast Guard Light Lie	st #2195	CRS	#N-5120
2. Location				
street & number	Rt. 9 at Road 453		not f	or publication
city, town	Taylors Bridge - Townsend		_x vicin	ity
state Delaware code	DE county New Castle	code	003	zip code 19734
		- M		••
3. Classification		, , , , , , , , , , , , , , , , , , ,		
Ownership of Property	Category of Property	Number of Re	esources wit	thin Property
x private	x building(s)	Contributing	_	ntributing
public-local	district	3		buildings
public-State	site	0	0_	sites
x public-Federal	x structure	1	0	structures
	object	0	0	objects
		4	2_	Total
Name of related multiple property list  NA	ing:	Number of co	_	esources previously ister NA
4. State/Federal Agency Certific	cation			
Signature of certifying official SHPO, Acting Director, State or Federal agency and bureau	s and meets the procedural and professionets does not meet the National Register Division of Historical & Culets does not meet the National Register does not meet the National Register does not meet the National Register	er criteria. Se	ee continuatic گ Date Lrs	on sheet.
5. National Park Service Certific	eation			
hereby, certify that this property is: entered in the National Register. See continuation sheet. determined eligible for the National Register. See continuation sheet. determined not eligible for the National Register.				3/27/89
removed from the National Registe other, (explain:)				
	Signature of the K	Geoper		Date of Action

6. Function or Use			
Historic Functions (enter categories from instructions) Coast Guard Facility	Current Functions (enter categories from instructions) Coast Guard Facility		
	domestic single dwelling		
	domestic secondary structure		
7. Description			
Architectural Classification (enter categories from instructions)	Materials (enter categories from instructions)		
	foundation Concrete		
Other: Lighthouse	walls Iron		
Colonial Revival			
	roof Iron		
	other Iron		

Describe present and historic physical appearance.

Reedy Island Range Rear Light (U.S. Coast Guard Light List number 2195) is a tall tower of large cast-iron pipe segments. The light is about two miles from the west bank of the Delaware River and is located in an agricultural setting at the rural crossroads known as Taylor's Bridge. Together with the front range light, mounted on a small tower dating from 1951 and not included as part of this nomination, Reedy Island Range Rear Light functions to mark the centerline of a portion of the main channel of the river. Completed in 1910, the facility included not only the light but also several related outbuildings now under private ownership: a keeper's dwelling, small barn, brick oil shed and a small farmshed. A modern (1988) non-contributing fiberglass building at the base of the tower houses an emergency communications and lighting center. It is Coast Guard owned and maintained. The ancillary structures are all part of the nominated property but the small farmshed is a non-contributing building.

The tower is 35' square in plan at the base, diminishing to 10' at the top. The tower's nine legs rest upon 6' feet-high octagonal poured-concrete pads. The pipe sections which make up both the vertical and horizontal members of the tower are held together by diagonal tie rods running between castiron junctions. Horizontal members are in two parts jointed in the middle through large circular flanges. The tower's skeletal frame supports a cylindrical watch-room of 10' diameter which in turn is surmounted by an octagonal lantern room with a pyramidal roof and orb-shaped ventilator-lightning rod. Both the large octagonal deck below the watch-room and the watch-room roof are fitted with simple cast iron railings. The light is reached by means of a 7' diameter central stair cylinder.

The ground entrance is on the south side and provides the only decorative feature of the light. Above the narrow double plate doors is a molded cornice resting on large fluted consoles. The rounded center section of this lintel is decorated with a star.

8. Statement of Significance		***************************************					
Certifying official has considered the	significance of the nationally		erty in i		o other propert	ies:	
Applicable National Register Criteria	xA □B	жС					
Criteria Considerations (Exceptions)	□А □В	□с	□ D	□E	□F □G		
Areas of Significance (enter categorie Maritime History	s from instructio	ns)			of Significance		Significant Dates NA
Engineering							
				Cultural NA	Affiliation		
Significant Person NA				Architec unkr	t/Builder nown		and the second s
				- Co			-

State significance of property, and justify criteria, criteria considerations, and areas and periods of significance noted above.

The light station at Reedy Island Range Rear Light is significant as one of a small number of major Delaware range lights dating back to the first decade of the 20th century. Its construction technique is characteristic of the standardized skeleton towers which had evolved by the 1890s (Criterion C). The cast-iron pipe segments with flanged ends and special joint sockets made for a tower that was adaptable to different heights and other conditions, easy to erect, and capable of being dismantled and moved if needed. light also has significance as part of the early 20th century improvements to the Delaware River channel (Criterion A). The continued growth of shipping to and from the port of Philadelphia, as well as faster and larger ships, made it necessary for the Corps of Engineers to dredge a deeper channel in the river. Consequently, the range lights established in the late 1870's, administered by the U.S. Lighthouse Service, Bureau of Lighthouses, were rebuilt and realigned as part of the project. The significance of Reedy Island Range Rear Light is augmented by the related buildings which surround the tower. The barn, oil shed and keeper's dwelling are important components of the site which reflect the operation of the facility before automatic electric lighting was installed. Relatively unaltered, these secondary structures contribute to the historical integrity of the site.

The Reedy Island Range Rear Light is also important to American Lighthouse history. The light was authorized by the Lighthouse Board but completed by the Bureau of Lighthouses. The latter agency was authorized in 1910. In 1939, the Bureau was absorbed into the U.S. Coast Guard.

Reedy Island Rear is an example of the second-generation of skeleton towers. Previous range lights also had a central cast-iron stair tower, watch-room, and lantern, but their outside bracing consisted of girders rivetted together at the joints. The advantage of the pipe segments at Reedy Island Rear is that

9. Major Bibliographical References	
	-
:	
SEE ATTACHED S	HEET
	X See continuation sheet
Previous documentation on file (NPS):	
preliminary determination of individual listing (36 CFR 67) has been requested	Primary location of additional data:  X State historic preservation office
previously listed in the National Register	Other State agency
previously determined eligible by the National Register	Federal agency
designated a National Historic Landmark	Local government
recorded by Historic American Buildings	University
Survey #	Other
recorded by Historic American Engineering  Record # DE - 11	Specify repository:
Record #DE - 11	
10. Geographical Data	
Acreage of property	
HTM Outcomes	
UTM References A 1 8 4 4 9 1 5 0 4 3 6 1 8 4 0	B   ,       ,   , ,     ,   ,   ,
Zone Easting Northing	Zone Easting Northing
C	
	See continuation sheet
Verbal Boundary Description	
CDE AMMACUAD C	Curr
SEE ATTACHED S	) TEE I
	See continuation sheet
Boundary Justification	
The bounds are the original tax parcels t	that made up the Coast/Light
Service property.	
	See continuation sheet
11 Form Dropprod Py	· · · · · · · · · · · · · · · · · · ·
11. Form Prepared By name/title SEE ATTACHED SHEET	
organization <u>Bureau of Archaeology &amp; Historic Pre</u>	eservationdate January, 1989
street & number 15 The Green	telephone (302) 736 - 5685

DE \_\_\_\_ zip code \_19901

\_ state \_\_\_\_

Dover

city or town \_\_\_\_

#### National Register of Historic Places Continuation Sheet

Section number	Page
	Reedy Island Range Rear Light N-5,120
	In my opinion, the propertymeets/does not meet the National Register criteria.
	n-1 A 11

County Executive New Castle County,

Delaware

# **National Register of Historic Places Continuation Sheet**

Section number	Page	
	Reedy Island Range Rear Light, Townsend, Delaware	
In my opinion Register crite Signature	the property x meets does not meet the National eria.	
Name	Robert F. Crecco	
Title/Agency _	Historic Preservation Officer, U.S. Department of Transportatio	n
Address	400 7th Street, S.W., Washington, D.C. 20590	
Date	2/22/89	

# National Register of Historic Places Continuation Sheet

Section number	7	Page	2
----------------	---	------	---

The stair cylinder is constructed of heavy metal plates bolted together through welded-on interior flanges. Inside, the castiron steps spiral around the central column from which they are The walls of the hollow column are not solid but suspended. instead have a regular pattern of small rectangular openings. Set into the walls of the stair cylinder are cast-iron frames for the widely spaced window openings (fitted with two-over-four sash) and sockets for receiving the vertical members which brace the cylinder from the surrounding tower. The present light, a red beacon with integral lens and reflector, is not the original. It shines through the northeast face of the lantern, the only side not blocked off with metal plates. The tower is painted black, its original color. The light is set at 110 feet above the ground.

The dwelling to the southwest is a two-story hip-roofed clapboarded house of cruciform plan. Along the front part of the house is a porch with Tuscan columns and a rail of turned balusters. The house has a wooden cave cornice. The small hip-roofed barn has dormers front and rear and has a band of boardand batten siding below the eaves. The oil shed with attached privy at the rear is constructed of white glazed brick. It has a hip-roof, and there are remnants of a sheet-metal classical cornice at the eaves. The outbuildings have standing-seam metal roofs. A small non-contributed wooden shed sits to the east of the barn. It is in bad condition and was not associated with the range light.

The light is in generally good condition, with fresh paint both inside and out; only minor penetration of moisture is occurring. Cracks in the foundation pads caused their replacement in January of 1989. The Coast Guard required the contractor to duplicate the original pads in material and size. The appearance of the tower today differs little from that shown in historical photographs. The replacement of the original illuminating apparatus is the chief alteration. Though the paint is in poorer condition, the privately owned dwelling, barn and also retain a high degree of historical integrity. The Coast Guard owned oil house is in good repair.

# National Register of Historic Places Continuation Sheet

Contina	number	8	Page	2
Section	Hallingi	-	i ago	

they could simply be fitted into the junctions, with only the tie rods needed to hold the structure together. Thus both design and erection of the tower were simplified.

Pipe-segment towers were used not only for range lights but also whenever a fairly protected land-based tower was needed. Coney Island Light (1891) in New York harbor and Cape Charles Light-house (1894) at the entrance to Chesapeake Bay are of similar age and construction. Unlike the earlier light towers, which had extensive Classical detailing, these later towers had only a vaguely Eastlake-inspired lintel over the entry as stylistic embellishment. The tower at Reedy Island represents the refined engineering and standardization of design which typified turn-of-the-century lighthouse construction. As such, it is very different in character from the Liston Range Rear Ligh (1877) located about five miles from the Reedy Island Range Rear Light.

Range lights like Reedy island Rear function in pairs to indicate the centerline of the channel. The front light is lower in height and lines up with the higher rear light only when viewed from a ship on course. Reedy Island Range Light was one of several built or rebuilt following the 1901 dredging of a 30' - deep shipping channel to Philadelphia. Some of the pre-existing range lights, such as the Liston Range Rear Light were moved, others simply retained in place, and still other sections were marked by new lights such as Reedy Island Rear Light. The Reedy Island Range is used by ships leading down river. It is 6775 yards long and 200 feet wide.

The close cooperation between the Army Corps of Engineers and the various agencies responsible for the aids-to-navigation has a long history in the Delaware Bay and River. The Corps of Engineers built the Delaware Breakwater and the National Harbor of Refuge in Lewes and provided platform for the erection of light-houses on both breakwater. The Corps of Engineers and the Coast Guard continue to cooperate in maintaining a safe and clear shipping channel.

# National Register of Historic Places Continuation Sheet

Section number _	8 Page	3	
Section number _	<u> </u>		

#### COMPREHENSIVE PLANNING

The Reedy Island Range Rear Light as a federal constructed aid to navigation is important to the historic theme of transportation and communication. As an example of a specific solution to an engineering problem, i.e. the permanent display of a fixed point of light, the light and its related buildings is significant to the theme of architecture, engineering and decorative arts.

Constructed in a modern era of Delaware's history, the light and its outbuildings fall within the urbanization and suburbanization period in Delaware's history.

Geographically the light and its related buildings fall within the coastal zone.

# National Register of Historic Places Continuation Sheet

Section	number	9	Page	1
OCCION	HUHHDO		· wgc	

#### Bibliography:

Holland, Francis Ross, Jr. <u>America's Lighthouses: An Illust-rated History</u> (New York: Dover, Publications, 1988)

Lankton, Larry D. "Reedy Island Range Rear Light,: Typescript, Historic American Engineering Record (HAER DE-11)

National Archives, Still Picture Branch, photograph, 1910

U.S. Coast Guard, Third Coast Guard District, Governors Island, Civil Engineering Section, drawing file.

U.S. Lighthouse Board, Annual Report, 1903 - 1910.

# National Register of Historic Places Continuation Sheet

Section number	<u> 10</u>	Page	1
----------------	------------	------	---

#### VERBAL BOUNDARY DESCRIPTION

The bounds of this nomination are the bounds of the original parcel of land which is today held by the U.S. Coast Guard and a private individual.

Deed references, recorded at the New Castle County Recorder's Office, Wilmington, DE.

Book D-19, page 97 (original 5.7 acre lighthouse parcel, September 11, 1901)

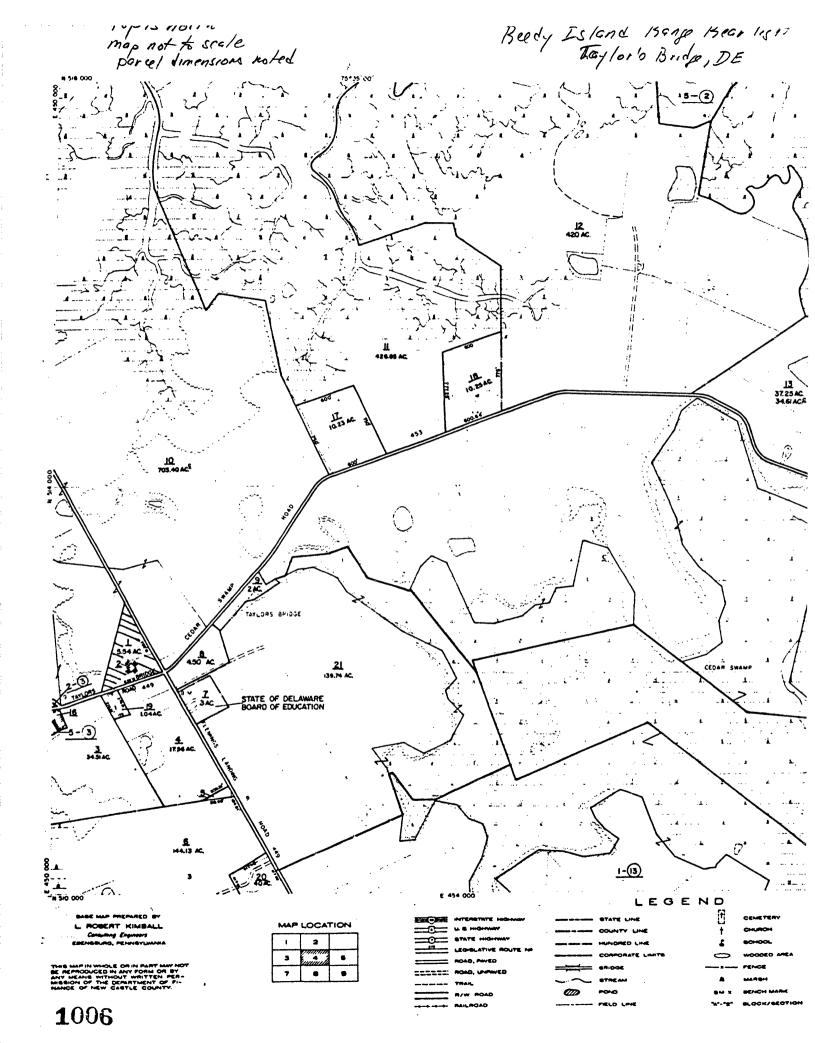
Book S-054, page 498 (portion of parcel sold in 1954)

# National Register of Historic Places Continuation Sheet

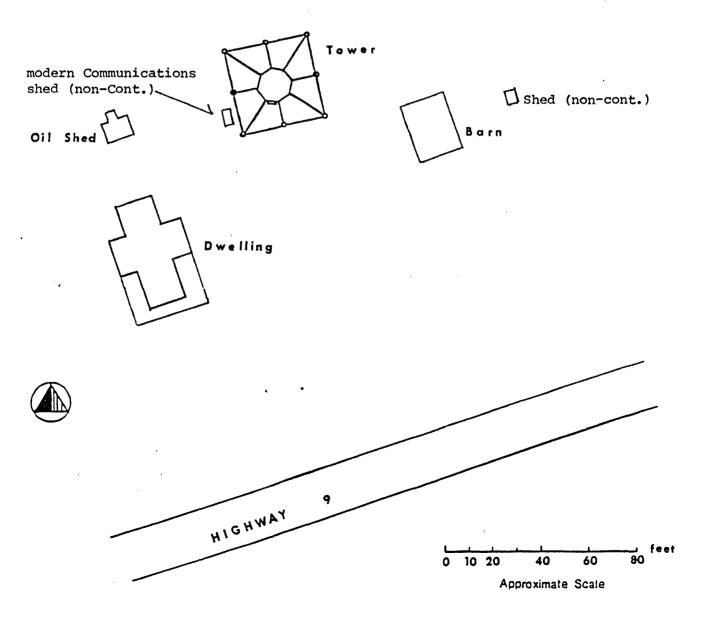
Section number \_\_\_\_\_1 Page \_\_\_1

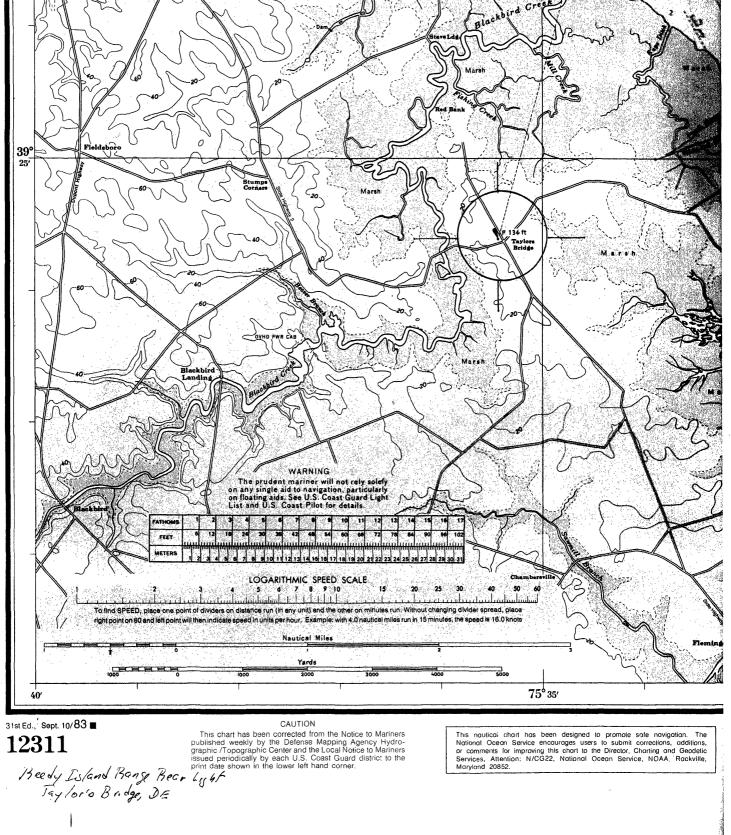
Nomination originally prepared by: Bruce Clouette and Matthew Roth of Historic Resource Consultants, 55 Van Dyke Avenue, Hartford, CT under contract in 1983 to the United States Coast Guard.

Nomination updated and edited by: Stephen G. Del Sordo, Historian,
Bureau of Archaeology and Historic Preservation.



Site Plan of
Reedy Island Range Rear Light





31st Ed., Sept. 10/83 ■

#### 12311

This nauticol chart has been designed to promote safe novigation. The National Ocean Service encourages users to submit corrections, additions, or comments for improving this chart to the Director, Charting and Geodetic Services, Attention: N/CG22, National Ocean Service, NOAA, Rackville, Maryland 20852.

#### National Register of Historic Places Continuation Sheet

National Register property file

SUPPLEMENTARY LISTING RECORD					
ction number Page					
NRIS Reference Number: 89000288	Date Listed:3/27	/89			
Reedy Island Range Rear Light	New Castle	DE			
Property Name	County	Stat			
Mad Linda Name					
Multiple Name					
This property is listed in the Nati Places in accordance with the attac subject to the following exceptions	hed nomination docum	entation			
notwithstanding the National Park Sin the nomination documentation.					
Patrick Andres	$\frac{3/a7/69}{\text{Date of Action}}$				
Signature of the Keeper	Date of Action	<del>M. ( interpresentation of the second of the</del>			
The nomination form has both building resource type. The data base can be the most appropriate. Steve DelSor the form is now officially amended.	ist only one - structors and with the DE SHPO	ture is			
the form is now officially amended					
	•				
	•				
DISTRIBUTION:					