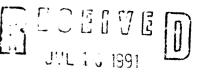
United States Department of the Interior National Park Service

National Register of Historic Places Registration Form



NATIONAL.

This form is for use in nominating or requesting determinations of eligibility for individual properties or districts. See **FigUSTERS** in *Guldelines* for Completing National Register Forms (National Register Bulletin 16). Complete each item by marking "x" in the appropriate box or by entering the requested information. If an item does not apply to the property being documented, enter "N/A" for "not applicable." For functions, styles, materials, and areas of significance, enter only the categories and subcategories listed in the instructions. For additional space use continuation sheets (Form 10-900a). Type all entries.

	,							
1. Nar	ne of Property							
historic	name	Fritz	Chape]	<u>l</u>				
other n	ames/site number							
P								
2. Loc						······································		
street & number Route 2				ruce Creek	Rd)		not for publication	
city, tou		Bellev						
state	Iowa	code	IA	county	Jackson	code 097	zip code 52031	
	ssification					····		
			Catago			Number of Doop	urage within Broparty	
	ship of Property			ory of Property			urces within Property	
X priv				lding(s)		Contributing	Noncontributing	
	lic-local			trict			buildings	
	lic-State		site	-			sites	
put	lic-Federal		<u>X</u> stru	ucture			_1 structures	
			🗌 obj	ect			objects	
						_1	<u>1</u> Total	
	of related multiple p						ibuting resources previously	
Limes	stone Architec	ture of i	Jackso	on County,	Iowa	listed in the Nati	onal Register <u>0</u>	
4. Sta	te/Federal Agend	cv Certifica	tion					
As the designated authority under the National Historic Preservation Act of 1966, as amended, I hereby certify that this nomination request for determination of eligibility meets the documentation standards for registering properties in the National Register of Historic Places and meets the procedural and professional requirements set forth in 36 CFR Part 60. In my epinion, the property regimeets does not meet the National Register criteria. See continuation sheet.								
	Jand	<u> </u>					112/11	
Sign	ature of certifying offic						Date	
	State Histori		ety of	lowa				
State	or Federal agency ar	nd bureau						
In m	y opinion, the prope	erty 🗌 meet	s 🗌 do	es not meet th	e National Reg	ister criteria. 🗌 See	continuation sheet.	
Sign	ature of commenting c	or other official					Date	
State	State or Federal agency and bureau							
5. Na	tional Park Service	ce Certifica	tion			Δ	······································	
I, herel	by, certify that this p	property is:		0		0 11		
det	ered in the National See continuation shee ermined eligible for gister. See contin- ermined not eligible ional Register.	Register. et. the National uation sheet.		Caro	els	hull	8-30-9/	
	noved from the Nationer, (explain:)							

listoric Functions (enter categories from instructions)	Current Functions (enter categories from instructions)		
RELIGION/religious_structure	RELIGION/religious structure		
7. Description			
Architectural Classification enter categories from instructions)	Materials (enter categories from instructions)		
	foundation <u>Limestone</u>		
Mid-19th century	walls Limestone		
Other: Luxembourgian	······································		
•	roof <u>Composition shingles</u>		
	other Wood		

Describe present and historic physical appearance.

This small limestone chapel, measuring 8'1"x 7'2", is located on the north side of the Spruce Creek Road, at the intersection of a farm lane. The chapel occupies a triangular plot of land, with four tall spruce trees along the west side, and a white picket fence enclosing the lawn in front of the chapel. The chapel consists of three stone walls, with an open facade on the south elevation. A set of iron gates featuring a cross pattern is located on this open facade. The interior is plastered, and furnished with a stone altar with a hand carved crucifix. The gabled roof is covered with composition shingles.

The stonework on this small chapel is of cut stones, most about $6"x \ 10"$, laid in courses. It appears that some repointing has been done within the past few years.

The site of this small structure, at the side of the road in this valley, is quite beautiful. Approaching from the east, you round a corner, and there is the chapel with its neat fence and trees, totally isolated, the only other man-made structure in sight being a bridge a half mile down the road.

8. Statement of Significance		
Certifying official has considered the significance of this prop	perty in relation to other properties:statewidelocally	
Applicable National Rogistor Critoria	ח	
Criteria Considerations (Exceptions)	D DE F G	
Areas of Significance (enter categories from instructions) Architecture	Period of Significance 1852	Significant Dates
	Cultural Affiliation	
Significant Person	Architect/Builder Mathias Fritz	

State significance of property, and justify criteria, criteria considerations, and areas and periods of significance noted above.

This small limestone chapel is significant under Criterion C as an example of vernacular limestone design from the mid-19th century.

In 1852 Matthias Fritz and his family emigrated to this country from Luxembourg. They ultimately settled here in Jackson County, in the valley of Spruce Creek. It is said that Fritz erected this chapel in thanksgiving for a safe voyage. Tradition has it that Fritz was a stone mason by profession, but he is not listed in any of the census records as such. No other buildings have been attributed to Fritz. A long-time resident remembers hearing stories about a number of stone masons who lived on small farms (40 acres) in the area, but traveled distances to work, often for a week at a time. Fritz may have been such a mason.

The Fritz family was one of many from Luxembourg to settle in Jackson County. Tete des Morts Twp., immediately north of Bellevue, had a large number of Luxembourgian families. Many were clustered in the area around St. Donatus, while others located on farms in the area, spreading into Bellevue and Prairie Springs townships as well. Fritz Chapel is located on the Bellevue/Tete des Morts township line. The Fritz family apparently was not a part of the Luxembourgian St. Donatus parish, as they are buried in St. Joseph's cemetery in Bellevue. It is very possible that they worshipped at the small "neighborhood" church of St. Nikolaus a mile east of the chapel that had been established by German Catholics (the Niemanns and Rolings).

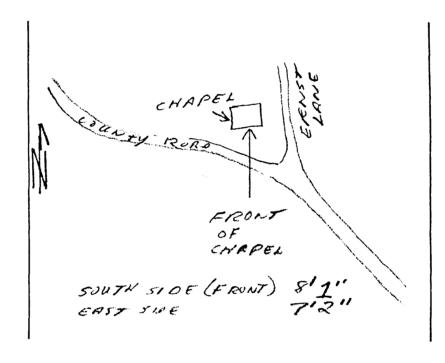
Atlas & Plat Book of Jackson County, Iowa. 1 History of Jackson County, Iowa. 1879; 1897. Unidentified, undated newspaper articles abou Interview with Ed Ernst conducted by Bel Tubk	it the chapel.
	See continuation sheet
Previous documentation on file (NPS):	
preliminary determination of individual listing (36 CFR 67)	Primary location of additional data:
has been requested	State historic preservation office
previously listed in the National Register	Other State agency
previously determined eligible by the National Register	Federal agency
designated a National Historic Landmark	X Local government
recorded by Historic American Buildings	University
Survey #	Other
recorded by Historic American Engineering	Specify repository:
Record #	
10. Geographical Data	
Acreage of property Less than one acre.	
UTM References: A [1, 5] [7] 0, 6] 5, 8, 0] [4, 6] 8, 5] 3, 4, 0] B	
Zone Easting Northing	Zone Easting Northing
	See continuation sheet
Verbal Boundary Description	
A parcel of land located on the north side o	f Spruce Creek Road where it intersects
with the Ernst private lane in T87N R4E Sec	
in shape, bounded by the lane on the east, th	e road on the south, and is enclosed by a
fence. It measures approx. 40'x80' followin	
the north beyond the chapel rear wall.	See continuation sheet
Boundary Justification	
	the sume historically approximated
This nomination includes the chapel and fenc with this resource.	e, the area historically associated
e de la construcción de la constru	
	See continuation sheet
11. Form Prepared By	
name/title Molly Myers Naumann, Consult	ant (515) 682-2743
organization Jackson County H.P.C.	dateMay 1991
street & number <u>J.C. Courthouse</u> , 201 W. Platt	
city or town <u>Maguoketa</u>	state IA zip code <u>52060</u>

United States Department of the Interior National Park Service

National Register of Historic Places Continuation Sheet

Section number ____7 Page ___2

CFN-259-1116

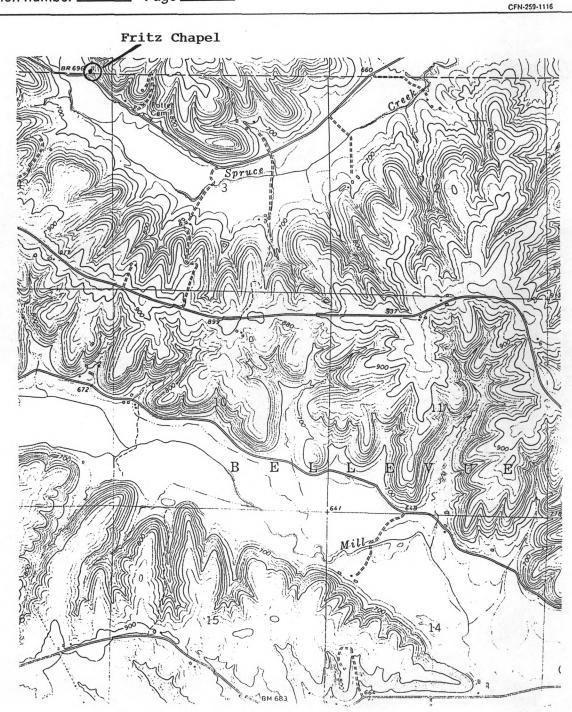


NPS Form 10-900-a (8-86)

United States Department of the Interior National Park Service

National Register of Historic Places Continuation Sheet

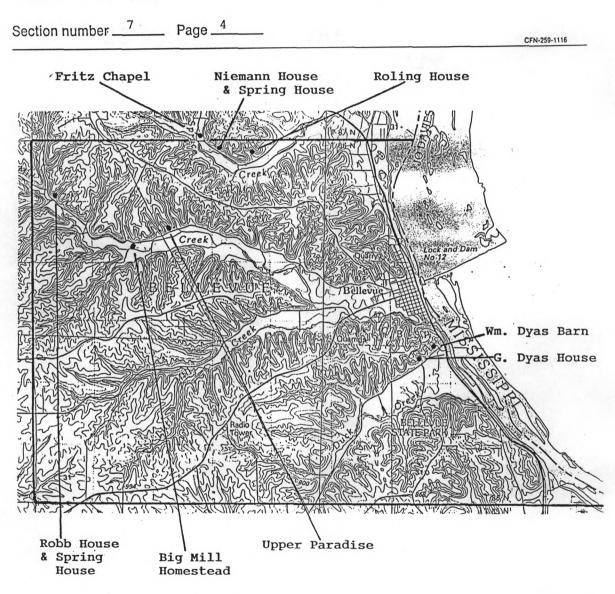
Section number 7 Page 3

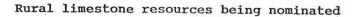


NPS Form 10-900-a (8-86)

United States Department of the Interior National Park Service

National Register of Historic Places Continuation Sheet





with this submission.

United States Department of the Interior National Park Service

National Register of Historic Places Continuation Sheet

Section number <u>8</u> Page <u>2</u>

CFN-259-1116

BRONZE PLAQUE ON ALTAR

Erected by Matthias Fritz 1819-1889 About 1852 in thanks to God for a safe voyage for his family from Luxembourg to America.

WOOD PLAQUE TO RIGHT OF CHAPEL

FRITZ CHAPEL

In the mid 1800s Mathias Fritz and his wife Maria Forrett and their six children left Luxembourg for the United States. The ship completed the arduous passage in 42 days. It was a dangerous adventure during which Mr. Fritz vowed to God that if he gave them a safe passage to America he would erect a chapel. They left New Orleans by boat up the Mississippi River ending their journey in Bellevue.

They bought 34 acres of land near here where they lived for the remainder of their lives.

Matthias, utilizing his skills as a stone mason and carver, built the chapel on land that was donated by a friend. He carved the walnut arches from a single piece of wood, and also carved the Christ figurine.

Mrs. Fritz was killed in 1884 by a runaway team of horses. Mr. Fritz made her tombstone, which is located in St. Joseph's cemetery in Bellevue. Matthias Fritz died in 1889.

Their children cared for the chapel until the last Fritz child, Johanna Fritz Meier, died in 1945. The responsibility was then taken over by her children.

The first Mass heard at the chapel was on June 24, 1952, on the 100th anniversary of the chapel's completion.

The first annual Fritz reunion at the chapel was held July 27, 1980.

Today an organization called the Matthias Fritz Chapel Fund, Inc. has the responsibility of its preservation and upkeep of the chapel and grounds.

CFN-259-1116

United States Department of the Interior National Park Service

National Register of Historic Places Continuation Sheet

Section number <u>Photo</u> Page ____

