

1. Greenlaw Addition Historic District Bounded roughly by Bethel, Thomas, Auction, and Second Memphis, Shelby County, Tennessee Photographer: Mary Baker Date: October 1983 Negative: Memphis Landmarks Comm. 701 N. Main Street, Memphis 274 Mill South elevation, facing north 1 of 38



2. Greenlaw Addition Historic District Bounded roughly by Bethel, Thomas, Auction, and Second Memphis, Shelby County, Tennessee Photographer: Mary Baker Date: October 1983 Negative: Memphis Landmarks Comm. 701 N. Main Street, Memphis 686 Seventh Girls Club North and west elevations, facing southeast 2 of 38



Greenlaw Addition Historic District 3. Bounded roughly by Bethel, Thomas, Auction, and Second Memphis, Shelby County, Tennessee Photographer: Mary Baker Date: October 1983 Negative: Memphis Landmarks Comm. 701 N. Main Street, Memphis 658 Kee] South elevation, facing north 3 of 38



Greenlaw Addition Historic District 4. Bounded roughly by Bethel, Thomas, Auction, and Second Memphis, Shelby County, Tennessee Photographer: Mary Baker Date: October 1983 Negative: Memphis Landmarks Comm. 701 N. Main Street, Memphis 274-76 Looney 4 of 38



5. Greenlaw Addition Historic District Bounded roughly by Bethel, Thomas, Auction, and Second Memphis, Shelby County, Tennessee Photographer: Mary Baker Date: February 1984 Negative: Memphis Landmarks Comm. 701 N. Main Street, Memphis 548 Fourth West elevation, facing east 5 of 38



6. Greenlaw Addition Historic District Bounded roughly by Bethel, Thomas, Auction, and Second Memphis, Shelby County, Tennessee Photographer:Mary Baker Date: October 1983 Negative: Memphis Landmarks Comm. 701 N. Main Street, Memphis 651 Fifth South and east elevations, facing north 6 of 38



7. Greenlaw Addition Historic District Bounded roughly by Bethel, Thomas, Auction, and Second Memphis, Shelby County, Tennessee Photographer: Mary Baker Date: February 1984 Negative: Memphis Landmarks Comm. 701 N. Main Street, Memphis 143 Mill North elevation, facing south 7 of 38



8. Greenlaw Addition Historic District Bounded roughly by Bethel, Thomas, Auction, and Second Memphis, Shelby County, Tennessee Photographer: Mary Baker Date: February 1984 Negative: Memphis Landmarks Comm. 701 N. Main Street, Memphis 157 Mill North elevation, facing south 8 of 38



Greenlaw Addition Historic District 9. Bounded roughly by Bethel, Thomas, Auction, and Second Memphis, Shelby County, Tennessee Photographer: Mary Baker Date: February 1984 Negative: Memphis Landmarks Comm. 701 N. Main Street, Memphis 279-285 Mill North elevations, facing southeast 9 of 38



10. Greenlaw Addition Historic District Bounded roughly by Bethel, Thomas, Auction, and Second Memphis, Shelby County, Tennessee Photographer: Mary Baker Date: February 1984 Negative: Memphis Landmarks Comm. 701 N. Main Street, Memphis 555 Sixth East elevation, facing west 10 of 38



11. Greenlaw Addition Historic District Bounded roughly by Bethel, Thomas, Auction, and Second Memphis, Shelby County, Tennessee Photographer: Mary Baker Date: February 1984 Negative: Memphis Landmarks Comm. 701 N. Main Street, Memphis 581 Third East elevation, facing west 11 of 38



12. Greenlaw Addition Historic District Bounded roughly by Bethel, Thomas, Auction, and Second Memphis, Shelby County, Tennessee Photographer: Mary Baker Date: February 1984 Negative: Memphis Landmarks Comm. 701 N. Main Street, Memphis 547-549 Third East elevation, facing west 12 of 38



13. Greenlaw Addition Historic District Bounded roughly by Bethel, Thomas, Auction, and Second Memphis, Shelby County, Tennessee Photographer: Mary Baker Date: October 1983 Negative: Memphis Landmarks Comm. 701 N. Main Street, Memphis 650 Keel South elevation, facing north 13 of 38



14. Greenlaw Addition Historic District Bounded roughly by Bethel, Thomas, Auction, and Second Memphis, Shelby County, Tennessee Photographer: Mary Baker Date: October 1983 Negative: Memphis Landmarks Comm. 701 N. Main Street. Memphis 654 Keel South elevation, facing north 14 of 38



15. Greenlaw Addition Historic District Bounded roughly by Bethel, Thomas, Auction, and Second Memphis, Shelby County, Tennessee Photographer: Mary Baker Date: October 1983 Negative: Memphis Landmarks Comm. 701 N. Main Street, Memphis 635-647 Looney North elevation, facing south 15 of 38



Greenlaw Addition Historic District Bounded roughly by Bethel, Thomas, Auction, and Second Memphis, Shelby County, Tennessee Photographer: Mary Baker Date: October 1983 Negative: Memphis Landmarks Comm. 701 N. Main Street, Memphis 640 Keel South elevation, facing north 16 of 38



17. Greenlaw Addition Historic District Bounded roughly by Bethel, Thomas, Auction, and Second Memphis, Shelby County, Tennessee Photographer: Mary Baker Date: February 1984 Negative: Memphis Landmarks Comm. 701 N. Main Street, Memphis 194-206 Looney South elevations, facing northwest 17 of 38



 Greenlaw Addition Historic District Bounded roughly by Bethel, Thomas, Auction, and Second Memphis. Shelby County, Tennessee Photographer: Mary Baker Date: February 1984 Negative: Memphis Landmarks Comm. 701 N. Main Street, Memphis 201-3 Mill North elevation, facing south 18 of 38



19. Greenlaw Addition Historic District Bounded roughly by Bethel, Thomas, Auction, and Second Memphis, Shelby County, Tennessee Photographer: Mary Baker Date: October 1983 Negative: Memphis Landmarks Comm. 701 N. Main Street, Memphis 622 Keel South elevation, facing north 19 of 38




20. Greenlaw Addition Historic District Bounded roughly by Bethel, Thomas, Auction, and Second Memphis, Shelby County, Tennessee Photographer: Mary Baker Date: October 1983 Negative: Memphis Landmarks Comm. 701 N. Main Street, Memphis 633 Keel North elevation, facing south 20 of 38



21. Greenlaw Addition Historic District Bounded roughly by Bethel, Thomas, Auction, and Second Memphis, Shelby County, Tennessee Photographer: Mary Baker Date: October 1983 Negative: Memphis Landmarks Comm. 701 N. Main Street, Memphis 700 Seventh West and south elevations, facing northeast 21 of 38




22. Greenlaw Addition Historic District Bounded roughly by Bethel, Thomas, Auction, and Second Memphis, Shelby County, Tennessee Photographer: Mary Baker Date: October 1983 Negative: Memphis Landmarks Comm. 701 N. Main Street, Memphis 592-94 Bethel South Elevation, facing north 22 of 38




23. Greenlaw Addition Historic District Bounded roughly by Bethel, Thomas, Auction, and Second Memphis, Shelby County, Tennessee Photographer: Mary Baker Date: February 1984 Negative: Memphis Landmarks Comm. 701 N. Main Street, Memphis 141 Mill (corner of Mill and Second) North elevation, facing south 23 of 38



24. Greenlaw Addition Historic District Bounded roughly by Bethel, Thomas, Auction, and Second Memphis, Shelby County, Tennessee Photographer: Mary Baker Date: October 1983 Negative: Memphis Landmarks Comm. 701 N. Main Street, Memphis 258 Bethel (corner of Bethel and Fifth) West and south elevations, facing northeast 24 of 38



25. Greenlaw Addition Historic District Bounded roughly by Bethel, Thomas, Auction, and Second Memphis, Shelby County, Tennessee Photographer: Mary Baker Date: February 1984 Negative: Memphis Landmarks Comm. 701 N. Main Street, Memphis 652 Third (corner of Third and Looney) West elevation, facing east 25 of 38



26. Greenlaw Addition Historic District Bounded roughly by Bethel, Thomas, Auction, and Second Memphis, Shelby County, Tennessee Photographer: Mary Baker Date: February 1984 Negative: Memphis Landmarks Comm. 701 N. Main Street, Memphis 534 Second (corner of Second and Mill) West and south elevations, facing north 26 of 38




27. Greenlaw Addition Historic District Bounded roughly by Bethel, Thomas. Auction, and Second Memphis, Shelby County, Tennessee Photographer: Mary Baker Date: February 1984 Negative: Memphis Landmarks Comm. 701 N. Main Street, Memphis 227 Keel Keel School North elevation, facing south 27 of 38



28. Greenlaw Addition Historic District Bounded roughly by Bethel, Thomas, Auction, and Second Memphis, Shelby County, Tennessee Photographer: Mary Baker Date: October 1983 Negative: Memphis Landmarks Comm. 701 N. Main Street, Memphis 299 Chelsea Third Presbyterian Church North elevation, facing south 28 of 38



29. Greenlaw Addition Historic District Bounded roughly by Bethel, Thomas, Auction, and Second Memphis, Shelby County, Tennessee Photographer: Mary Baker Date: October 1983 Negative: Memphis Landmarks Comm. 701 N. Main Street, Memphis 602 Looney (corner of Looney and Seventh) Harris Memorial Methodist Church West and south elevations, facing northeast 29 of 38



30. Greenlaw Addition Historic District Bounded roughly by Bethel, Thomas, Auction, and Second Memphis, Shelby County, Tennessee Photographer: Mary Baker Date: February 1984 Negative: Memphis Landmarks Comm. 701 N.Main Street, Memphis 500 Fourth First Baptist Church, Chelsea West elevation, facing east 30 of 38



31. Greenlaw Addition Historic District Bounded roughly by Bethel, Thomas, Auction, and Second Memphis, Shelby County, Tennessee Photographer: Mary Baker Date: February 1984 Negative: Memphis Landmarks Comm. 701 N. Main Street, Memphis 690 Fourth Former Third Christian Church North and west elevations, facing southeast 31 of 38




32. Greenlaw Addition Historic District Bounded roughly by Bethel, Thomas, Auction, and Second Memphis, Shelby County, Tennessee Photographer: Mary Baker Date: February 1984 Negative: Memphis Landmarks Comm. 701 N. Main Street, Memphis 508 Third St. Stephan's Baptist Church West elevation, facing east 32 of 38



33. Greenlaw Addition Historic District Bounded roughly by Bethel, Thomas, Auction, and Second Memphis, Shelby County, Tennessee Photographer: Mary Baker Date: February 1984 Negative: Memphis Landmarks Comm. 701 N. Main Street, Memphis 600 Fourth St. James AME Church West elevation, facing east 33 of 38



Greenlaw Addition Historic District 34. Bounded roughly by Bethel, Thomas, Auction, and Second Memphis, Shelby County, Tennessee Photographer: Mary Baker Date: October 1983 Negative: Memphis Landmarks Comm. 701 N. Main Street, Memphis 253 Auction Artesian Water Company Pumping Station (1890)North elevation, facing southeast 34 of 38



35. Greenlaw Addition Historic District Bounded roughly by Bethel, Thomas, Auction, and Second Memphis, Shelby County, Tennessee Photographer: Mary Baker Date: October 1983 Negative: Memphis Landmarks Comm. 701 N. Main Street, Memphis 237 Auction Artesian Water Company Pumping Station (1911)North elevation, facing southwest 35 of 38



36. Greenlaw Addition Historic District Bounded roughly by Bethel, Thomas, Auction, and Second Memphis, Shelby County, Tennedsee Photographer: Mary Baker Date: October 1983 Negative: Memphis Landmarks Comm. 701 N. Main St., Memphis 237 Auction Artesian Water Company Pumping Station (1911)East elevation, facing southwest 36 of 38



37. Greenlaw Addition Historic District Bounded roughly by Bethel, Thomas, Auction, and Second Memphis, Shelby County, Tennessee Photographer: Mary Baker Date: October 1983 Negative: Memphis Landmarks Comm. 701 N.Main St., Memphis 679 Sixth East and north elevations, facing west 37 of 38



38. Greenlaw Addition Historic District Bounded roughly by Bethel, Thomas, Auction, and Second Memphis, Shelby County, Tennessee Photographer: Mary Baker Date: October 1983 Negative: Memphis Landmarks Comm. 701 N. Main Street, Memphis North side of Auction between Third & Fourth Catfish Bay (Gayoso Bayou) Facing north 38 of 38