

Form No. 10-301a (Rev. 10-74)

UNITED STATES DEPARTMENT OF THE INTERIOR NATIONAL PARK SERVICE

NATIONAL REGISTER OF HISTORIC PLACES PROPERTY PHOTOGRAPH FORM

FOR NPS U	SE ONL	Y			
RECEIVED	JAN 2	8 19	75		
	*				
DATE ENTE	RED	TEB 2	5 197	5	


SEE INSTRUCTIONS IN HOW TO COMPLETE NATIONAL REGISTER FORMS TYPE ALL ENTRIES -- ENCLOSE WITH PHOTOGRAPH

1	N	٩M	E

HISTORIC Paramus Reformed Church Historic District

AND/OR COMMON

LOCATION					
CITY, TOWN Ridgewood	VICINITY OF	COUNT	Berg		ATE New Jersey
PHOTO REFERENCE					
PHOTO CREDIT Claire K. Tholl		DATE	OF PHOT	о 3-5-74	
NEGATIVE FILED AT 50 Rolling Ridge Upper Saddle River	Road, r, NJ PRO	PLATY OF		MATONAL	REGISTER
IDENTIFICATION					
DESCRIBE VIEW, DIRECTION, ETC. IF DISTRICT, GIV	E BUILDING NAME & STRE	ET	•		O NO.
Parsonage (John C. Bog northward. Shows earlie right. # 1 57 3	ert House). Eas est wing to the	t facades. I left and ma	ookin in un	~	2 .



Form No. 10-301a (Rev. 10-74)

UNITED STATES DEPARTMENT OF THE INTERIOR NATIONAL PARK SERVICE

NATIONAL REGISTER OF HISTORIC PLACES PROPERTY PHOTOGRAPH FORM

FOR NPS USE ON		107F		
RECEIVED JAN	28	19/5		
DATE ENTERED	FEB	2 5	1975	Ö.

SEE INSTRUCTIONS IN HOW TO COMPLETE NATIONAL REGISTER FORMS TYPE ALL ENTRIES -- ENCLOSE WITH PHOTOGRAPH


margh

1 NAME

HISTORIC Paramus Reformed Church Historic District

AND/OR COMMON

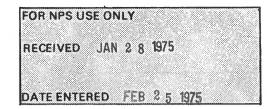
2	LOCAT	TION							
	CITY, TOWN	Ridgewood		VICIN	ITY OF	C	OUNTY	Bergen	STATE New Jersey
3	РНОТС	O REFERE	NCE						
	PHOTO CREDI	T Claire	K. Tholl				DATE O	^{- рното} 3-5-74	_
	NEGATIVE FIL	50 ROL			PROPERTY	OF	THE	NATIONAL	REGISTER
4	IDENT	IFICATIO	N						
	DESCRIBE VIE	W, DIRECTION, ETC	IF DISTRICT, GIVE BU	JILDING	S NAME & STREET				ΡΗΟΤΟ ΝΟ.
2 LOCATION CITY. TOWN Ridgewood	3.								
	+	203							



Form No. 10-301a (Rev. 10-74)

> UNITED STATES DEPARTMENT OF THE INTERIOR NATIONAL PARK SERVICE

NATIONAL REGISTER OF HISTORIC PLACES PROPERTY PHOTOGRAPH FORM



SEE INSTRUCTIONS IN HOW TO COMPLETE NATIONAL REGISTER FORMS TYPE ALL ENTRIES -- ENCLOSE WITH PHOTOGRAPH

NAME

HISTORIC Paramus Reformed Church Historic District

AND/OR COMMON

LOCATION				
CITY, TOWN Ridgewood	VICINITY OF	COUNTY Bergen	STATE New	Jerse
PHOTO REFERENC	CE			
PHOTO CREDIT Claire K. Th	ioll,	DATE OF PHOTO	3-5-74	
NEGATIVE FILED AT 50 Rolling	Ridge Road, Upper Saddl	e River, NJ		
IDENTIFICATION		NU7)		0
DESCRIBE VIEW, DIRECTION, ETC. IF D	STRICT, GIVE BUILDING NAME & STREET		PHOTO NO.	
Old Paramus	Church. East front, loo	king northwesterly	l	
+ 3 27 3	DRADERY (ME NATIONAL	RESTER	